# WAMBO COAL PTY LIMITED



# SOUTH BATES EXTENSION UNDERGROUND MINE

EXTRACTION PLAN LONGWALLS 17 TO 20

APPENDIX C
BIODIVERSITY MANAGEMENT PLAN





# WAMBO COAL BIODIVERSITY MANAGEMENT PLAN

Document No. WA-ENV-MNP-506 May 2019



# **Document Control**

Document No.	WA-ENV-MNP-506
Title	Biodiversity Management Plan
General Description	Management of biodiversity at WCPL
Document Owner	Environment & Community Manager

# **Revisions**

Rev No	Date	Description	Ву	Checked	Signature
0	June 2005	Original Draft	Resource Strategies	JT/TS	
1	22 June 2005	Final Draft	Resource Strategies	JT/TS	
2	August 2005	Final	Resource Strategies	TS	
3	Oct 2008	Revision	WCPL	SB	
4	Jan 2010	Revision	WCPL	SB	
5	Sept 2011	Revision	WCPL	LC	
6	March 2012	Revision	WCPL	LC/TF	
7	March 2013	Revision	WCPL	TF	
8	June 2014	Amendment A	WCPL	TF	
9	June 2016	Major revision. Renamed Biodiversity Management Plan. Format updated to be consistent with new MP format. Incorporates Conservation Agreement and Offset Strategy commitments	Palaris/ WCPL	SP	
10	August 2016	Clarification of Macroinvertebrate monitoring	WCPL	HE	
11	Sept 2016	Amendments to address OEH comments on Rev 9	Palaris/ WCPL	SP	
12	October 2016	Amendments to include SBU Longwalls 11 - 16	WCPL	HE	
13	July 2017	Addressing DP&E comments	WCPL	HE	
14	February 2018	Amendments to include SBX Longwalls 17 to 20	WCPL	PJ	
15	February 2019	Minor mine layout change to Longwalls 17 to 20	WCPL	PJ	
16	May 2019	Amendments to address OEH comments on Rev 15 and to incorporate details of nest boxes installed in 2018	WCPL	PJ/ND	



#### **CONTENTS**

1.0	INTRODUCTION	1
1.1	BACKGROUND	1
1.2	PURPOSE	4
1.3	SCOPE	4
1.4	RELATIONSHIP TO WCPL'S OTHER ENVIRONMENTAL MANAGEMENT PL	.ANS4
1.5	SUMMARY OF APPROVED SURFACE DISTURBANCE	5
2.0	STATUTORY REQUIREMENTS	7
2.1	STAKEHOLDER CONSULTATION	7
3.0	EXISTING ENVIRONMENT	9
3.1	LANDFORMS AND LANDUSE	9
3.2	CLIMATE	9
3.3	GEOLOGY	9
3.4	HYDROLOGY	10
3.5	SOILS AND RURAL LAND USE CAPABILITY	10
3.6	FLORISTIC AND FAUNA HABITAT	12
4.0	BIODIVERSITY MANAGEMENT DOMAINS	27
4.1	OVERVIEW	27
	MANA CEMENT DOMAING	00
4.2	MANAGEMENT DOMAINS	29
4.2 <b>5.0</b>	COMPLETION CRITERIA	
		35
5.0	COMPLETION CRITERIA	<b>35</b> 35
<b>5.0</b> 5.1	BIOMETRIC ASSESSMENT  CA REQUIREMENTS	35 35
<b>5.0</b> 5.1 5.2	BIOMETRIC ASSESSMENT  CA REQUIREMENTS	35 35 39
5.0 5.1 5.2 5.3	BIOMETRIC ASSESSMENT  CA REQUIREMENTS  LANDSCAPE FUNCTION ANALYSIS	35 35 39 40
5.0 5.1 5.2 5.3 5.4	BIOMETRIC ASSESSMENT	35 35 39 40
5.0 5.1 5.2 5.3 5.4 <b>6.0</b>	BIOMETRIC ASSESSMENT  CA REQUIREMENTS  LANDSCAPE FUNCTION ANALYSIS  SUBSIDENCE IMPACT PERFORMANCE MEASURES AND INDICATORS  BIODIVERSITY MANAGEMENT MEASURES AND STRATEGIES	35 39 40 43
5.0 5.1 5.2 5.3 5.4 6.0 6.1	BIOMETRIC ASSESSMENT  CA REQUIREMENTS  LANDSCAPE FUNCTION ANALYSIS  SUBSIDENCE IMPACT PERFORMANCE MEASURES AND INDICATORS  BIODIVERSITY MANAGEMENT MEASURES AND STRATEGIES  MANAGEMENT MEASURES FOR MANAGEMENT DOMAINS	3539404352
5.0 5.1 5.2 5.3 5.4 6.0 6.1 6.2	BIOMETRIC ASSESSMENT  CA REQUIREMENTS  LANDSCAPE FUNCTION ANALYSIS  SUBSIDENCE IMPACT PERFORMANCE MEASURES AND INDICATORS.  BIODIVERSITY MANAGEMENT MEASURES AND STRATEGIES  MANAGEMENT MEASURES FOR MANAGEMENT DOMAINS  SUBSIDENCE MANAGEMENT	3539404352
5.0 5.1 5.2 5.3 5.4 6.0 6.1 6.2 6.3	BIOMETRIC ASSESSMENT  CA REQUIREMENTS  LANDSCAPE FUNCTION ANALYSIS  SUBSIDENCE IMPACT PERFORMANCE MEASURES AND INDICATORS  BIODIVERSITY MANAGEMENT MEASURES AND STRATEGIES  MANAGEMENT MEASURES FOR MANAGEMENT DOMAINS  SUBSIDENCE MANAGEMENT  GENERAL LAND MANAGEMENT STRATEGIES	353940435253
5.0 5.1 5.2 5.3 5.4 6.0 6.1 6.2 6.3 6.4	BIOMETRIC ASSESSMENT  CA REQUIREMENTS  LANDSCAPE FUNCTION ANALYSIS  SUBSIDENCE IMPACT PERFORMANCE MEASURES AND INDICATORS  BIODIVERSITY MANAGEMENT MEASURES AND STRATEGIES  MANAGEMENT MEASURES FOR MANAGEMENT DOMAINS  SUBSIDENCE MANAGEMENT  GENERAL LAND MANAGEMENT STRATEGIES  THREE YEAR MANAGEMENT SCHEDULE	35394043525357
5.0 5.1 5.2 5.3 5.4 6.0 6.1 6.2 6.3 6.4 6.5	BIOMETRIC ASSESSMENT  CA REQUIREMENTS  LANDSCAPE FUNCTION ANALYSIS  SUBSIDENCE IMPACT PERFORMANCE MEASURES AND INDICATORS  BIODIVERSITY MANAGEMENT MEASURES AND STRATEGIES  MANAGEMENT MEASURES FOR MANAGEMENT DOMAINS  SUBSIDENCE MANAGEMENT  GENERAL LAND MANAGEMENT STRATEGIES  THREE YEAR MANAGEMENT SCHEDULE  MANAGEMENT PROTOCOLS	35394043525757
5.0 5.1 5.2 5.3 5.4 6.0 6.1 6.2 6.3 6.4 6.5 6.6	BIOMETRIC ASSESSMENT  CA REQUIREMENTS  LANDSCAPE FUNCTION ANALYSIS  SUBSIDENCE IMPACT PERFORMANCE MEASURES AND INDICATORS  BIODIVERSITY MANAGEMENT MEASURES AND STRATEGIES.  MANAGEMENT MEASURES FOR MANAGEMENT DOMAINS  SUBSIDENCE MANAGEMENT  GENERAL LAND MANAGEMENT STRATEGIES  THREE YEAR MANAGEMENT SCHEDULE  MANAGEMENT PROTOCOLS  INSPECTIONS	35394043525757



7.3	DATA MANAGEMENT AND REVIEW	74
8.0	CONTINGENCY PLANS AND INCIDENT RESPONSE	75
8.1	ADAPTIVE MANAGEMENT	75
8.2	TRIGGER ACTION RESPONSE PLANS	75
8.3	MANAGEMENT OF INCIDENTS AND NON-COMPLIANCES	
9.0	TRAINING AND AWARENESS	79
10.0	COMMUNITY COMPLAINT RESPONSE	80
11.0	REVIEW AND REPORTING	81
11.	REVIEW	81
11.2	2 ANNUAL REVIEW	81
11.3	CONSERVATION AREA MONITORING REPORT	82
11.4	INDEPENDENT AUDIT OF THE BIODIVERSITY OFFSET STRATEGY	82
11.5	5 INDEPENDENT ENVIRONMENTAL AUDIT	82
11.6	S WEBSITE UPDATES	83
11.7	REPORTABLE ENVIRONMENTAL INCIDENTS	83
12.0	RESPONSIBILITIES	85
13.0	REFERENCES	86
Table	S	
	1: Summary of the Approved Wambo Coal Mine	
	2: Soil Landscapes of the Mine Area	
	3: Vegetation Communities	
	5: Baseline LFA Results - Landscape Organisation Index	
Table	6: Baseline LFA Results – Stability Index	18
	7: Baseline LFA Results - Infiltration	
	3: Baseline LFA Results –Nutrient Index	
	9: Baseline Floristic Results for RWEAs	
	11: Description of Baseline Conditions at Photo Monitoring Points in RWEAs	
	12: Biodiversity Management Domain Areas	
Table	13: Flora Communities within RWEAs A - E and RWEA Rail	32
Table	14: Colour Ranking System for Floristic Attributes and Performance Targets	35
	15: Floristic Performance Criteria for Plant Community Types in RWEAs	
	16: Performance Targets for Older Woodland Areas and Rehabilitation Sites	
Table	17: Conservation Agreement Aims	39
	19: LFA Target Scores	
	20: Subsidence Impact Performance Measures and Indicators	
	21: Flora Species (from Appendix G) that are present in PCTs	
Table:	22: Nest Box Details	56
	23: Soil Surface Condition Indicators	
	24: Biometric Site Attributes and Measurement Parameters	
	25: Biodiversity Monitoring Program	
1 abic	-o. 1111 L. Timoritoring i rogiani recognicinolità	



	ng Photo Point Locations (Oct 2014)	
	Fauna and Aquatic Survey Methods	
	etation and Habitat Complexity (BioMetric) TARP oMetric TARP Management Measures	
Table 31: Landscape	Stability (LFA) TARP	77
	TARP	
Table 33: Blodiversity	Management Plan Responsibilities	85
Figures		
Figure 1: Wambo Coa	Il Regional Location	3
Figure 2: Approved W	ambo Coal Mine Layout	6
	nmunities	
	Organisation Index (Average) 2006-2015ex (Average) 2006-2015	
Figure 6: Infiltration (A	verage) 2006-2015	20
	ex (Average) 2006-2015	
	Management Domainsunities within the RWEAs	
Figure 10: Proposed E	Exploration Drill Pad Location	48
	ocations	
	d Habitat Monitoring Sites pring Locations	
	Riparian Monitoring Cross-Sections and Transects	
	oring Locations	
Figure 16: Freshwater	Macroinvertebrate Monitoring	68
LIST OF APPENDIC	res	
Appendix A	Biodiversity Management Plan Statutory Requirements	
Appendix B	Correspondence with Regulatory Authorities	
Appendix C	Baseline Data	
Appendix D	Vegetation Communities and Photo Point Monitoring Sites RWEAs A – D (Oct 2014) and RWEA E (March 2018)	within
Appendix E	Photo Point Monitoring Baseline Photos for RWEAs A - D (Oct	2014)
	and RWEA E (March 2018)	
Appendix F	Three Year Management Strategy (2016-2018)	
Appendix G	Species Lists for Rehabilitation (from WCPL MOP, 2015-2020)	
Appendix H	WCPL Surface Disturbance Permit	
Appendix I	Biometric Monitoring Data Sheet	
Appendix J	Vegetation Clearance Protocol	
Appendix K	Threatened Species Management Protocol	
Appendix L	Assessment of Potential Environmental Consequence for South Extension Underground Mine	Bates
Appendix M	Assessment of Potential Environmental Consequence for South Underground Mine	Bates



#### 1.0 Introduction

# 1.1 Background

The Wambo Coal Mine (the Mine) is situated approximately 15 kilometres west of Singleton, near the village of Warkworth, New South Wales (**Figure 1**). Wambo is owned and operated by Wambo Coal Pty Limited (WCPL), a subsidiary of Peabody Energy Australia Pty Limited.

A range of open cut and underground mine operations have been conducted at WCPL since mining operations commenced in 1969. Mining under the current Development Consent (DA305-7-2003) commenced in 2004 and permits both open cut, underground operations and associated activities to be conducted.

The approved run-of-mine (ROM) coal production rate is 14.7 million tonnes per annum and all product coal is transported from WCPL by rail. A summary of the approved Wambo Coal Mine is provided in **Table 1**.

WCPL prepared a Flora and Fauna Management Plan (FFMP) in accordance with Schedule 4 Condition 44 of DA305-7-2003 and Annexure 1 Paragraph 2 of EPBC 2003/1138. The Plan was approved by DPE and the Commonwealth Department of the Environment in 2005. A number of revisions have been made to the FFMP following modifications to WCPL's approvals.

This Biodiversity Management Plan (BMP) replaces WCPL's previous FFMP (Revision 8) and incorporates the Biodiversity Offset Management Strategy, required under Schedule 4 Condition 40 of DA305-7-2003. It also addresses the requirements within the draft Conservation Agreements prepared under Schedule 4 Condition 41(a) of DA305-7-2003, and the requirements of the *Environment Protection and Biodiversity Conservation (EPBC) Act* 1999 approvals (EPBC 2003/1138 and EPBC 2016/7636).

This BMP also addresses the requirements for a Biodiversity Management Plan under Schedule 4 Condition 22C of DA 305-7-2003 in support of the Extraction Plan for South Bates Underground Mine Longwalls 11 to 16 and in support of the Extraction Plan for South Bates Extension Underground Mine Longwalls 17 to 20.

The South Wambo Underground Mine Modification (DA 305-7-2003 MOD 12) was approved in December 2016. As part of this Modification, the biodiversity offset strategy was amended to include an additional Remnant Woodland Enhancement Area (RWEA), known as RWEA E. WCPL is required to secure RWEA E under a conservation agreement pursuant to section 69B of the *National Parks and Wildlife Act 1974* (or public positive covenant and/or restriction on the use of land) by 31 July 2018, or an alternate timeframe agreed with the Secretary of the Department of Planning and Environment (DPE).



Table 1: Summary of the Approved Wambo Coal Mine

Component	Approved Wambo Coal Mine <sup>1</sup>
Life of Mine	Until 31 December 2039 (approximately 35 years).
Open Cut Mining	Open cut mining at a rate of up to 8 Mtpa of ROM coal from the Whybrow, Redbank Creek, Wambo and Whynot Seams
	An estimated total open cut ROM coal reserve of 98 Mt
	Open cut mining operations under current approved MOP
Underground Mining	Underground mining of up to 9.75 Mtpa of ROM coal from the Whybrow, Wambo, Woodland Hill and Arrowfield Seams.
	Underground ROM coal reserves are estimated at 161.3 Mt.
Subsidence commitments and management.	The subsidence performance measures listed in Conditions 22 and 22A of the Development Consent (DA305-7-2003)
ROM Coal Production Rate	Up to 14.7 Mtpa of ROM coal
Total ROM Coal Mined	259.3 Mt.
Waste Rock Management	Waste rock deposited in open cut voids and in waste rock emplacements adjacent open cut operations
Total Waste Rock	640 million bank cubic metres (Mbcm)
Coal Washing	Coal handling and preparation plant (CHPP) capable of processing approximately 1,800 tonnes per hour (tph)
Product Coal	Production of up to 11.3 Mtpa of thermal coal predominantly for export
CHPP Reject Management	Coarse rejects and tailings would be incorporated, encapsulated and/or capped within open cut voids in accordance with existing Wambo management practices
Total CHPP Rejects	Approximately 40.3 Mt of coarse rejects and approximately 24.5 Mt of tailings
Water Supply	Make-up water demand to be met from runoff recovered from tailings storage areas, operational areas, dewatering, licensed extraction from Wollombi Brook and Hunter River
Mining Tenements	Coal Lease (CL) 365, CL374, CL397, Consolidated Coal Lease (CCL) 743, Mining Lease (ML) 1402, ML1572, ML1594, Authorisation (A) 444, Exploration Licence (EL) 7211
Conservation Agreements (CAs)	Two CAs have been executed by WCPL and the Chief Executive of the OEH, one for the Remnant Woodland Enhancement Areas (RWEAs) A, B, C, D & D Extension and one for the RWEA Wambo Coal Terminal.
	WCPL plans to vary the CA for the RWEAs A, B, C, D & D Extension to include RWEA E, which offsets the South Wambo Underground Mine Modification (DA 305-7-2003 MOD 12).
Biodiversity Conservation	Mine approval under Federal EPBC Act received on 23/11/2004. EPBC approval number 2003/1138
	South Wambo Underground Mine extension approval under Federal EPBC Act received on 30/04/2017. EPBC approval number 2016/7636
	Approval for South Bates Extension being sought under Federal EPBC Act. EPBC reference number 2016/7816.

Note: <sup>1</sup> Development Consent DA305-7-2003 (as modified and including MOD17)





Figure 1: Wambo Coal Regional Location



# 1.2 Purpose

The purpose of this BMP is to describe the management strategies, procedures, controls and monitoring programs required to manage flora and fauna at the Mine, including within the Remnant Woodland Enhancement Areas (RWEAs) and Open Cut Revegetation Areas.

This BMP has been developed to:

- Identify lands to be managed in accordance with this BMP;
- Provide a framework for the management of biodiversity in the RWEAs and Open Cut Revegetation Areas;
- Provide a clear, concise set of management actions and a schedule for the coordinated and effective delivery of biodiversity enhancement;
- Define realistic Completion Criteria for RWEAs and Open Cut Revegetation Areas that can be quantitatively evaluated through a seasonally based monitoring program;
- Define a seasonally based monitoring program suitable for determining management success (or otherwise);
- Provide suitable contingency measures and associated trigger action response plans (TARP) that adequately address any deviation from the Completion Criteria; and
- Define the responsibilities for implementing, reviewing and reporting on the BMP.

# 1.3 Scope

This BMP applies to all activities undertaken within WCPL's mining authorisations and approved mining areas (**Figure 2**) that may impact on biodiversity as well as biodiversity in WCPL's RWEAs and Open Cut Revegetation Areas (**Figure 8**, **Section 4.1**).

This BMP has been prepared to address the requirements detailed in WCPL's statutory approvals and Conservation Agreements (CAs) for biodiversity management and provides management actions for those areas identified in **Figure 8** (**Section 4.1**).

# 1.4 Relationship to WCPL's Other Environmental Management Plans

This BMP forms part of WCPL's Environmental Management System (EMS). Other environmental management plans relevant to biodiversity management at the Mine site include:

- Bushfire Management Plan;
- Water Management Plan: and
- Mining Operations Plan (MOP).

A detailed Bushfire Management Plan has been developed in consultation with the NSW Rural Fire Service (RFS) to specifically address bushfire management issues across WCPL landholdings, including the identification of assets, assessment of fire risk and identification of management strategies to reduce the risk of fire to people and property. This BMP includes specific information on bushfire management within the RWEAs, as detailed within WCPL's CAs.



Aquatic ecosystem monitoring and associated triggers are included in the various components of WCPL's Water Management Plan, to satisfy the relevant conditions of DA305-7-2003. Details of the aquatic ecosystem monitoring program are also included in this BMP, to satisfy the requirements of Schedule 4, Condition 48 of DA305-7-2003.

Detailed information on rehabilitation management and completion criteria is contained in the WCPL Mining Operations Plan (MOP). The MOP has been prepared to provide an efficient approach to the management of WCPL's mining operation whilst maintaining compliance with its regulatory approvals. The MOP also addresses WCPL's rehabilitation requirements, as identified by Schedule 4, Condition 94 of DA305-7-2003. WCPL's Open Cut Woodland Revegetation Areas are one of the management domains described in this BMP, and as such, details relating to baseline data, completion criteria, monitoring and management activities are also included in this BMP. These details are consistent with those contained within the MOP and are updated following any updates to the MOP.

# 1.5 Summary of Approved Surface Disturbance

Approved disturbance associated with the Mine includes mining operations with the existing/approved Surface Development Area shown on **Figure 2** as well as the following disturbance activities outside the Surface Development Area:

- A rail spur, rail loop, coal reclaim area, product coal conveyor, train load-out bin and rail spur underpass beneath the Golden Highway.
- Realignment of the intersection between Wallaby Scrub Road and the Golden Highway (if required).
- New access roads.
- Dewatering boreholes and gas drainage infrastructure for underground mining operations.
- Four ventilation shafts and associated ancillary infrastructure for the South Wambo Underground Mine (in addition to the approved ventilation shaft within the Surface Development Area).
- Exploration activities as approved by the MOP or under the conditions of exploration licences.

Dewatering boreholes and gas drainage infrastructure for underground mining operations would be constructed generally in accordance with the approval documents referenced in the Development Consent (DA 305-7-2003).



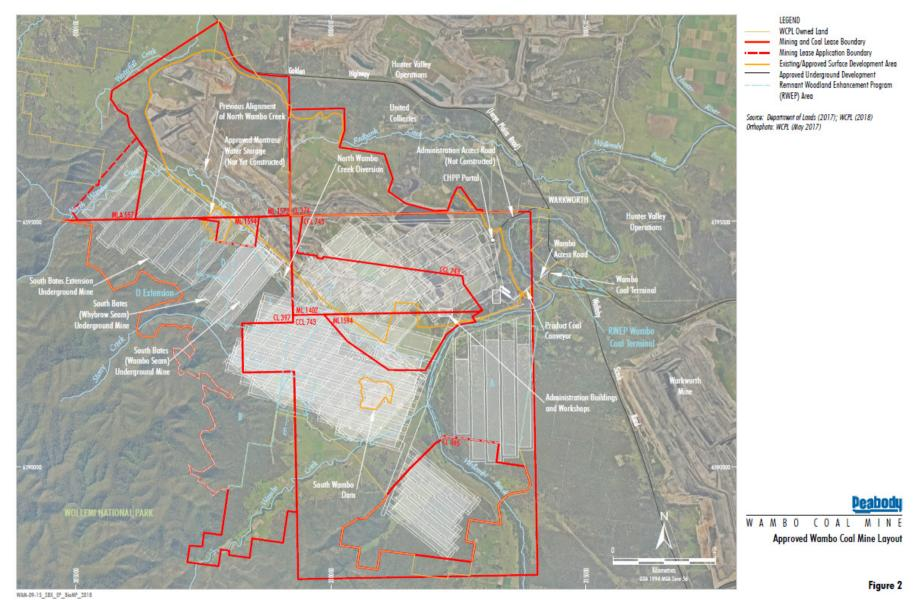


Figure 2: Approved Wambo Coal Mine Layout



# 2.0 Statutory Requirements

This BMP has been prepared to fulfil the requirements of WCPL's statutory approvals (**Appendix A**) where they relate to the management of flora and fauna.

Legislation and guidelines considered during the preparation of this BMP includes:

- Biodiversity Conservation Act 2016;
- Environmental Planning and Assessment Act 1979;
- Environment Protection and Biodiversity Conservation Act 1999;
- Mining Act 1992;
- Native Vegetation Act 2003;
- National Parks and Wildlife Act 1974;
- Threatened Species Conservation Act 1995;
- Fisheries Management Act 1994;
- Rural Fires Act 1997;
- Pesticides Act 1999:
- Rural Lands Protection Act 1998;
- Rural Fire Service Bush Fire Environmental Assessment Code for New South Wales, (RFS, February 2006); and
- Hunter Valley Coal Mines Best Practice Guidelines for Biodiversity Offset Management Plans (NSW Department of Environment and Planning (DPE), January 2014).

#### 2.1 Stakeholder Consultation

WCPL have undertaken consultation with NSW government agencies on the FFMP as part of the Extraction Plan (EP) application process for:

- North Wambo Underground (NWU) Longwalls (LWs) 7-8 (DPE, OEH, Division of Resources and Energy (DRE) and Department of Primary Industries (DPI) -Fisheries);
- NWU LWs 7-10 (DPE and OEH);
- NWU LWs 8-10A (DPE and OEH); and
- South Bates Underground (SBU) LWs 11-13 (DPE).

Consultation has also been undertaken with the OEH relating to the implementation of the CAs. The CAs have been executed by WCPL and the Chief Executive of the OEH and are awaiting registration on the land titles.

WCPL also consulted with the WCPL Community Consultative Committee (CCC) and a number of members of the local community as part of this EP consultation process. Any comments that were received during this consultation process were addressed by WCPL during the EP application process.

WCPL provided a copy of the BMP (Rev 10) to OEH and the Commonwealth Department of Environment and Energy (DoEE) in July 2016 for comment. DoEE approved Rev 10 of the BMP under Condition 5 of EPBC 2003/1138 on 17 November 2016.



Comments were received from OEH on 16 August 2016. Rev 11 of the BMP was provided to the OEH on 12 October 2016, with an explanation of the changes made to address comments received from the OEH. Rev 12 of the BMP was provided to the OEH on 28 October 2016 with updates to incorporate Longwalls 11 to 16 at the South Bates Underground Mine. OEH advised on 1 November 2016 that Rev 12 of the BMP incorporated the changes made to address the OEH's comments provided on 22 July 2016. OEH indicated it would not be providing additional comments on Rev 12 of the BMP.

Comments were received from DPE in June 2017. These comments were addressed in Revision 13 of the BMP, which was approved by DPE on 11 October 2017.

The BMP was amended in February 2018 (Revision14) to include South Bates Underground Extension Longwalls17 to 20. Revision 14 was approved 7 September 2018 for Longwall 17 and the Wambo Mining Complex.

Correspondence in relation to the BMP is attached as **Appendix B**.



# 3.0 Existing Environment

#### 3.1 Landforms and Landuse

Landforms of the Upper Hunter region are characterised by gently sloping flood plains associated with the Hunter River and the undulating foothills, ridges and escarpments of the Mount Royal Range and Great Dividing Range. Local elevations range from approximately 60 metres (m) Australian Height Datum (AHD) at Wollombi Brook to approximately 650 m AHD at Mount Wambo within the Wollemi National Park to the south west.

Within WCPL mining tenements elevations range from 60 m to 200 m AHD, while narrow ridges to the south-east of Waterfall Creek and along the lower slopes of the Wollemi National Park landforms rise to above 200 m AHD.

Land use in the vicinity of the Mine is characterised by a combination of coal mining operations, agricultural land uses, areas of remnant vegetation and rural residential development at Warkworth. WCPL controlled lands that are not subject to WCPL's operations are utilised for the agistment of stock (primarily cattle).

#### 3.2 Climate

A meteorological station that continuously records wind speed and direction, temperature, relative humidity, net solar radiation, rainfall and evaporation has operated at the Mine since March 1998. Long-term meteorological data recorded from the Jerrys Plains weather station is available from WCPL's database. The data indicates that regional temperatures are warmest from November through March and coolest from May through September. Average daily maximum temperatures peak in January at 31.7°C, while average daily minimum temperatures are lowest in July at 3.8°C.

The data also indicates that the regional rainfall is generally lowest from May through to September and highest December through March. The annual total rainfall is 645 mm for Jerrys Plains. The average annual evaporation recorded at Scone is 1,592 mm, with monthly evaporation highest in December (220 mm) and January (217 mm) and lowest in June (48 mm) and July (59 mm).

Wind roses for the WCPL meteorological station indicate that relatively strong winds from the west north-west are dominant during winter and spring, while winds for the south-east are more common during summer and autumn. Moderate south-easterly winds are common during the evening and night-time throughout spring, summer and autumn.

### 3.3 Geology

The Mine is situated within the Hunter Coalfield subdivision of the Sydney Basin, which forms the southern part of the Sydney-Gunnedah-Bowen Basin. The coal bearing rocks of the Sydney Basin are Permian in age (i.e. approximately 225 to 270 million years old) and are typically associated with low-lying gentle topography. The overlying rocks of Triassic age (i.e. approximately 180 to 225 million years old) cover large parts of the Sydney Basin and tend to form prominent escarpments where they outcrop.



#### 3.4 Hydrology

The Mine is located within the catchment of the Hunter River, which drains some 22,000 km of central-eastern NSW to the Pacific Ocean at Newcastle. At a local level, the Mine is situated adjacent to Wollombi Brook, south-west of its confluence with the Hunter River. Wollombi Brook drains an area of approximately 1,950 km² and joins the Hunter River some 5 km north-east of the Mine.

North Wambo Creek drains the mid and eastern sections of the North Wambo Underground Mine development area and flows south-east into Wollombi Brook, approximately 600 m south of the Mine. North Wambo Creek has been highly disturbed by historic and present grazing activities.

Stony Creek drains from Mount Wambo in a north-east direction and meanders across the western boundary of coal lease (CL) 397 near the south-western boundary of the North Wambo Underground Mine and passes in a south-easterly direction through the existing underground development area of WCPL to join Wambo Creek. Earthworks have been conducted to re-contour the stream channel and banks to remediate subsidence effects from previous underground mining operations at the Mine.

#### 3.5 Soils and Rural Land Use Capability

A soils, rural land capability and agricultural suitability assessment was conducted for the Project EIS and utilised information from previous soil surveys, the Department of Land and Water Conservation (DLWC) and NSW Agriculture mapping, aerial photography and field surveys.

Major soil types identified include alluvial soils along major drainage lines, siliceous sands to the east of Wollombi Brook, yellow podzolics and yellow solodic intergrades adjacent to the alluvials on lower slopes and undulating plains, soloths on moderately elevated slopes and lithosols along the eastern boundary of the Wollemi National Park.

A rural land capability assessment was conducted in accordance with the standard NSW eight class system (Cunningham et al., undated) which assesses biophysical soil properties and categorises land according to limitations such as erosion hazard, climate and slope. Seven of the eight classes were identified in the vicinity of the mine.

An agricultural suitability assessment was conducted in accordance with the five class system (Riddler, 1996), which classifies land according to its potential agricultural productivity. Based on the NSW Agriculture (2002) Agricultural Land Classification for the portion of the Singleton Local; Government Area (LGA) between Bulga and Jerrys Plains, Class 2, 3, 4 and 5 agricultural lands were identified within WCPL mining tenements.

The Soil Landscapes of the Singleton 1:250,000 Sheet (Kovac and Lawrie, 1991) identifies eight soil landscapes within the mine area e.g. Bulga, Benjang, Lees Pinch, Branxton, Jerrys Plains, Wollombi, Hunter and Warkworth. The landform characteristics, lithology, typical soils and limitations of these landscapes are summarised in **Table 2**.



Table 2: Soil Landscapes of the Mine Area

Landscape	Landform	Lithology	Dominant Soils	Limitations
Bulga	Smooth slopes forming undulating rises. Local relief is 20-40 m. Elevations range from 80-160 m. Slopes up to 10 %.	Narrabeen Group and Singleton Coal Measures.	Yellow soloths, Yellow solodic.	Minor to moderate sheet erosion. Low fertility. Moderate – high erosion hazard. High soil salinity. Moderate – high structural degradation hazard.
Benjang	Rolling hills, with large open valleys and some sandstone cliffs. Local relief is 80-120 m. Elevations 240-440 m. Slopes 10-25 %.	Singleton Coal Measures.	Yellow solodic, Red solodic.	Minor to severe sheet erosion on cleared hillslopes. Low fertility. High soil salinity. High to very high erosion hazard. High structural degradation hazard.
Lees Pinch	Rolling hills to steep mountains. Elevations range from 180- 800 m. Slopes to 90 %.	Narrabeen Group.	Siliceous sands.	Minor to moderate sheet and rill erosion where disturbed. High structural degradation hazard. Low fertility.
Branxton	Undulating rises to low hills and creek flats. Local relief is 10-40 m. Elevations range from 50-80 m. Slopes range from 3-5 %.	Branxton Formation and Singleton Coal Measures.	Yellow podzolic, Yellow soloths, Red podzolic, Alluvials.	High soil salinity. Tunnel and gully erosion risk. Low fertility. High structural degradation hazard.
Hunter	Level plains and river terraces. Local relief is less than 10 m. Slopes range from 0-3 %.	Quaternary Alluvium.	Alluvials, Yellow solodic, Brown soils.	Minor stream bank erosion occurs with minor sheet and gully erosion on terraces.  Moderate-high erosion hazard.  High structural degradation hazard.
Jerrys Plains	Undulating low hills. Relief to 60 m. Elevation 80-180 m. Slopes range from 2-10 %.	Jerrys Plains subgroup of the Whittingham Coal Measures.	Yellow soloths and solodic soils.	Poorly to imperfectly drained. Low fertility. High soil salinity. Up to very high erosion hazard.
Wollombi	Valley Flats. Relief to 20 m. Elevation 60-140 m. Slopes < 3 %.	Narrabeen Group and Quaternary alluvium.	Alluvial soils and Earthy sands.	Potential for salting hazard. Low fertility. Flood hazard. Erosion hazard.
Warkworth	Linear sand dunes 1-3 m high on old river terraces. Generally aligned north-west to south-west.	Tertiary gravel and sandstone and Quaternary alluvium.	Siliceous sands.	Moderate flood hazard. Low fertility. Moderate erosion hazard. High structural degradation hazard.

Source: Kovac and Lawrie (1991)



#### 3.6 Floristic and Fauna Habitat

#### 3.6.1 Flora

Flora surveys of the Mine site and RWEAs were undertaken in 2003 by Orchid Research as part of the 2003 EIS. Follow up surveys were completed as part of the South Wambo Underground, South Bates Underground and South Bates Extension Underground in 2015 and 2016 by Flora Search. The findings of these surveys have been compiled in **Table 3** and shown in **Figure 3** below.

**Table 3: Vegetation Communities** 

O. W. W. W.	Conservation Status				
Common Name	TSC Act	EPBC Act			
Bull Oak Grassy Woodland	No	No			
Coast Myall Shrubland	Yes	Yes			
Derived Grassland	No	No			
Escarpment Shrubland	No	No			
Forest Red Gum - Rough-barked Apple - River Sheoak Forest (Disturbed)	Yes	No			
Forest Red Gum Floodplain Forest	Yes	No			
Grey Box - Slaty Box Woodland	Yes	Yes			
Grey Box - Slaty Box Woodland (Disturbed)	Yes	Yes			
Melaleuca decora Low Forest	No	No			
Narrow-leaved Ironbark - Grey Box Woodland	Yes	Yes			
Narrow-leaved Ironbark - Grey Box Woodland (Disturbed)	Yes	Yes			
Native Quince - Rusty Fig Dry Rainforest	No	No			
River Oak Riparian Woodland	No	No			
Rough-barked Apple - Coast Banksia Woodland	Yes	Yes			
Sandstone Riparian Scrub	No	No			
Spotted Gum - Narrow-leaved Ironbark - Grey Box Woodland	Yes	Yes			
Weeping Myall Woodland		Yes			

Threatened flora species and populations that have been recorded or have the potential to occur on site include:

- Acacia pendula (population in the Hunter Catchment Endangered Population).
- Eucalyptus camaldulensis (population in the Hunter Catchment Endangered Population).
- Cymbidium canaliculatum (population in the Hunter Catchment Endangered Population).
- Eucalyptus glaucina (no actual record).
- Grevillea parviflora subsp. parviflora.



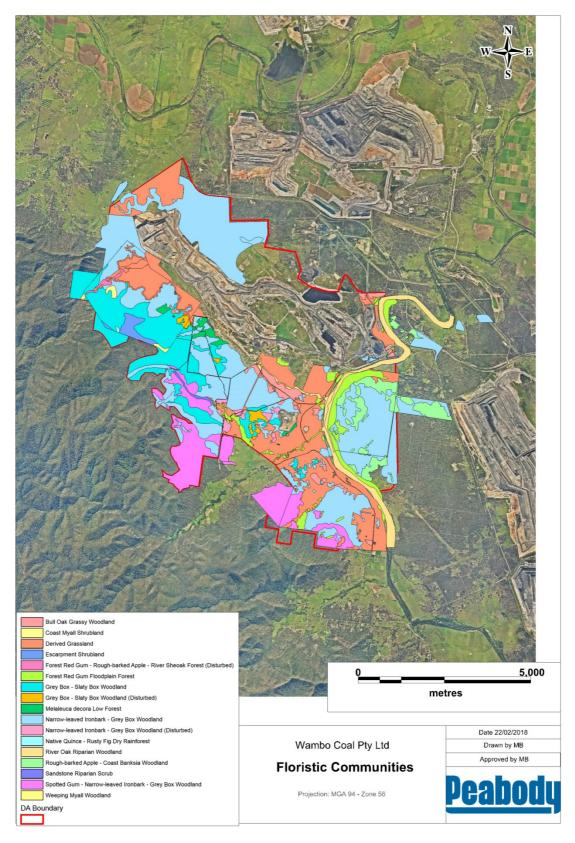


Figure 3: Floristic Communities



#### 3.6.2 Fauna

Avifauna, mammals, reptiles and amphibians were surveyed at the Mine in 2003 (Mount King Ecological Surveys, 2003; Greg Richards and Associates, 2003), 2009 (RPS Harper Somers O'Sullivan [RPS HSO], 2009), 2010 (Biosphere Environmental Consultants, 2012), 2011 (Niche Environment and Heritage, 2012), 2014 (Niche Environment and Heritage, 2014) and 2015 (Eco Logical Australia, 2015) and 2016 (Eco Logical Australia, 2016, 2017).

Threatened and migratory fauna species known to or considered to have the potential to occur in the vicinity of the mine have been summarised in **Table 4**.

Table 4: Threatened Fauna Species with Potential to Occur in the Vicinity of the Mine

	O	Conservat	ion Status¹
Scientific Name	Common Name	TSC Act	EPBC Act
Amphibians	'	_	
Litoria littlejohni <sup>2</sup>	Littlejohn's Tree Frog	V	V
Litoria aurea	Green and Golden Bell Frog	Е	V
Litoria booroolongensis	Booroolong Frog	Е	Е
Reptiles			
Aprasia parapulchella²	Pink-tailed Worm-lizard	V	V
Hoplocephalus bungarroides <sup>2</sup>	Broad-headed Snake	Е	V
Birds			
Artamus cyanopterus <sup>2</sup>	Dusky Woodswallow	V	-
Calidris ferruginea <sup>2</sup>	Curlew Sandpiper	E	CE
Falco subniger <sup>2</sup>	Black Falcon	V	-
Numenius madagascarensis <sup>2</sup>	Eastern Curlew	-	CE, M
Leipoa ocellata	Malleefowl	Е	V
Botaurus poiciloptilus	Australasian Bittern	Е	E
Ardea ibis	Cattle Egret	-	М
Ardea modesta	Eastern Great Egret	-	М
Pandion cristatus	Eastern Osprey	V	М
Lophoictinia isura	Square-tailed Kite	V	-
Circus assimilis	Spotted Harrier	V	-
Erythrotriorchis radiatus	Red Goshawk	CE	V
Hieraaetus morphnoides	Little Eagle	V	-
Rostratula australis	Australian Painted Snipe	Е	Е
Gallinago hardwickii	Latham's Snipe	-	М
Calyptorhynchus lathami	Glossy Black-cockatoo	V	-
Callocephalon fimbriatum	Gang-gang Cockatoo	V	-
Glossopsitta pusilla	Little Lorikeet	V	-
Neophema pulchella	Turquoise Parrot	V	-
Lathamus discolor	Swift Parrot	E	Е
Tyto tenebricosa	Sooty Owl	V	-
Tyto novaehollandiae	Masked Owl	V	-
Ninox strenua	Powerful Owl	V	-
Hirundapus caudacutus	White-throated Needletail	-	М
Apus pacificus	Fork-tailed Swift	-	М
Merops ornatus	Rainbow Bee-eater	-	M



	Conservation  Common Name		ion Status¹
Scientific Name	Common Name	TSC Act	EPBC Act
Climacteris picumnus victoriae	Brown Treecreeper (eastern subspecies)	V	-
Chthonicola saggitatus	Speckled Warbler	V	-
Melithreptus gularis gularis	Black-chinned Honeyeater (eastern subspecies)	V	-
Anthochaera phrygia	Regent Honeyeater	CE	CE
Grantiella picta	Painted Honeyeater	V	V
Melanodryas cucullata cucullata	Hooded Robin (south-eastern form)	V	-
Petroica phoenicea	Flame Robin	V	-
Petroica boodang	Scarlet Robin	V	-
Pomatostomus temporalis temporalis	Grey-crowned Babbler (eastern subspecies)	V	-
Daphoenositta chrysoptera	Varied Sittella	V	-
Pachycephala olivacea	Olive Whistler	V	-
Rhipidura rufifrons	Rufous Fantail	-	М
Monarcha melanopsis	Black-faced Monarch	-	М
Myiagra cyanoleuca	Satin Flycatcher	-	М
Stagonopleura guttata	Diamond Firetail	V	-
Mammals			
Petaurus australis²	Yellow-bellied Glider	V	-
Petaurus volans²	Greater Glider	-	V
Pseudomys oralis²	Hastings River Mouse	E	Е
Dasyurus maculatus maculatus	Spotted-tailed Quoll (SE mainland population)	V	Е
Phascolarctos cinereus	Koala	V	V
Phascogale tapoatafa	Brush-tailed Phascogale	V	-
Petaurus norfolcensis	Squirrel Glider	V	-
Petrogale penicillata	Brush-tailed Rock-wallaby	E	V
Pteropus poliocephalus	Grey-headed Flying-fox	V	V
Saccolaimus flaviventris	Yellow-bellied Sheathtail-bat	V	-
Mormopterus norfolkensis	Eastern Freetail-bat	V	-
Miniopterus australis	Little Bentwing-bat	V	-
Miniopterus schreibersii oceanensis	Eastern Bentwing-bat	V	-
Nyctophilus corbeni	Corben's Long-eared Bat (south- eastern form)	V	V
Chalinolobus dwyeri	Large-eared Pied Bat	V	V
Falsistrellus tasmaniensis	Eastern False Pipistrelle	V	-
Myotis macropus	Southern Myotis	V	-
Scoteanax rueppelli	Greater Broad-nosed Bat	V	_
Vespadelus troughtoni	Eastern Cave Bat	V	-
Pseudomys novaehollandiae	New Holland Mouse	-	V
-	he TSC Act and EPBC Act (Current at July 2015). V =	Vulnarable: F - Enda	1

<sup>1)</sup> Threatened species status listed under the TSC Act and EPBC Act (Current at July 2015). V = Vulnerable; E = Endangered; CE = Critically Endangered.

<sup>2)</sup> Conservation status listed under the BC Act and the EPBC Act, current at February 2018.



#### 3.6.3 Pest Fauna Species

Eleven introduced species were recorded by the 2003 EIS surveys, consisting of:

- House Sparrow (Passer domesticus)
- Common Starling (Sturnus vulgaris)
- Common Mynah (Sturnus tristis)
- House Mouse (Mus musculus)
- Black Rat (Rattus rattus)
- Cat (Felis catus)
- Dog (Canis familiaris)
- Red Fox (Vulpes vulpes)
- Brown Hare (Lepus capensis)
- European Rabbit (Oryctolagus cuniculus)
- Cattle (Bos taurus).

# 3.6.4 Aquatic Ecosystems

Aquatic macroinvertebrate, fish and water quality sampling was conducted for the Wambo Development Project EIS. The sampling sites displayed considerable variation in terms of stream structure (e.g. pool/run sequence or isolated pools), stream flow and the condition of the riparian zone. The sampling found North Wambo Creek to represent minimal fish habitat with two native and one introduced fish species recorded from North Wambo Creek during the sampling (Resource Strategies, 2003).

Currently Stony, Wambo, Waterfall, Wollombi Creeks and the North Wambo Creek Diversion are monitored as part of the annual monitoring program.

#### 3.6.5 Landscape Function Analysis

Landscape Function Analysis (LFA) is a monitoring procedure developed by the Commonwealth Scientific and Industrial Research Organisation (CSIRO) (Tongway and Hingley, 2004). It provides a rapid, reliable and easily applied method for assessing and monitoring landscape restoration or rehabilitation. It uses simple indicators that assess how well a landscape works as a system. Completion criteria has been developed for LFA assessment purposes (Section 5.3). Details of the monitoring methodology for LFA are provided in Section 7.1.1. The LFA monitoring program is described in Section 7.2 and shown on Figure 13.

Landscape Function Analysis (LFA) monitoring plots were established at the Mine in 2006, in areas of woodland and pasture rehabilitation. Monitoring plots were also established in riparian rehabilitation areas along the North Wambo Creek in 2008. Additional plots were added in 2015 in the North Wambo Creek Diversion and Wambo Creek.



Established plots were monitored on an annual basis using the method for Landscape Organisation Index and Soil Surface Assessment (SSA) (refer **Section 7.1.1** for details). Baseline LFA monitoring data for the period 2006 – 2015 is included in **Appendix C**. Averages for the monitored LFA monitoring program for selected plots are summarised in **Tables 5-8** and shown graphically in **Figures 4-7**. These averages are compared to the LFA completion criteria (**Section 5.3**) to compare rehabilitation and regeneration areas with reference sites throughout the course of the monitoring program (**Section 7.2**).

Table 5: Baseline LFA Results - Landscape Organisation Index

		rable 3. baseline El Artesults - Landscape Organisation index									
Vegetation						Year					
Community	2006	2007	2008	2009	2010	2011	2012	2013	2014	2015	
Woodland Reh	Woodland Rehabilitation										
Average	0.24	0.17	0.14	0.57	0.33	0.80	0.91	0.93	0.75	0.77	
Pasture Rehab	ilitation	•	•		•					•	
Average	0.54	0.58	0.76	0.85	0.94	0.97	1.00	0.79	0.98	0.84	
North Wambo	Creek Div	ersion/									
Average	-	-	0.22	0.90	0.86	0.96	0.89	0.96	0.73	0.56	
Wambo Creek	•										
Average	-	-	-	-	-	-	-	-	-	0.67	

<sup>\*</sup> New riparian rehabilitation monitoring site added in 2015

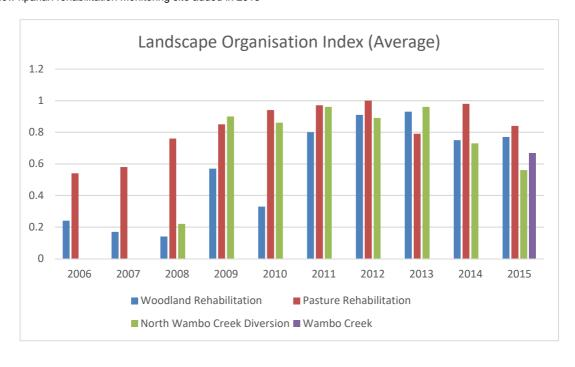


Figure 4: Landscape Organisation Index (Average) 2006-2015



The Landscape Organisation Index (LOI) value for woodland rehabilitation is considerably lower in the first three years of monitoring, being 0.24, 0.17 and 0.14 respectively. The Pasture Rehabilitation values for the first two years are approximately half that of subsequent years, being 0.54 and 0.58. Data was not collected in the first two years for the North Wambo Creek Diversion, however the 2008 data is significantly lower than that of subsequent years, being 0.22. Data for Wambo Creek was only collected in 2015 so no analysis on this can be drawn. For woodland, pasture and the North Wambo Creek Diversion, the trend has been a steady improvement in LOI followed by a plateau and then fluctuating values around the plateau.

As LOI refers to the percentage of transect covered by patches and the rehabilitation understory is considerably sparse with a covering of leaf litter, this may reflect the development of a leaf litter layer. However this should be incrementally increasing (unless leaf drop suddenly increased). A number of factors may be at play in the variation in data, including the use of multiple data collectors over time or climatic factors such as drought periods or large rainfall events.

Table 6: Baseline LFA Results - Stability Index

		•	abic o. Da	Sellile Li A	Results	otability in	ucx			
Vegetation					Ye	ar				
Community	2006	2007	2008	2009	2010	2011	2012	2013	2014	2015
Woodland Reh	abilitation	า								
Average	39.95	45.65	57.98	55.80	53.40	57.70	61.83	67.53	72.33	56.58
Pasture Rehab	ilitation									
Average	57.18	62.63	58.50	66.53	65.67	66.34	63.52	69.03	63.34	60.03
North Wambo	Creek Div	ersion								
Average	-	-	54	69.25	60.25	63.725	54.15	60.125	55.625	53.26
Wambo Creek	*									
Average	-	-	-	-	-	-	-	-	-	52.3

<sup>\*</sup> New riparian rehabilitation monitoring site added in 2015



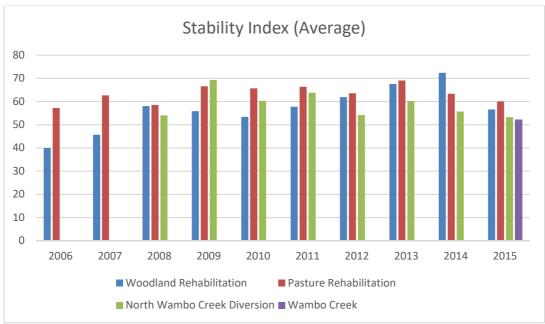


Figure 5: Stability Index (Average) 2006-2015

Overall there is not a huge amount of variation in the data collected over the ten year period. The Woodland Rehabilitation site was initially low, at 39.95 and 45.65, however the average over the following eight year period is 60.39. It is difficult to ascertain why there is this variation and as discussed previously could be attributed to a number of factors such as multiple data collectors over time or climatic factors such as drought periods or large rainfall events.

Table 7: Baseline LFA Results - Infiltration

	-		Table III	Juscillie El	TTTOOUTO	iiiiiiiiiiiiiiiiiiiiiiiiiiiiiiiiiiiiii	••				
Vegetation	Year										
Community	2006	2007	2008	2009	2010	2011	2012	2013	2014	2015	
Woodland Rehabilitation											
Average	23.73	22.88	29.78	31.26	34.53	33.88	29.08	37.40	47.00	40.43	
Pasture Rehab	ilitation										
Average	33.83	32.87	32.53	30.89	31.72	36.63	32.92	35.96	36.49	38.64	
North Wambo Creek Diversion											
Average	-	-	30.00	38.25	29.50	33.53	25.30	27.43	27.85	28.76	
Wambo Creek*											
Average	-	-	-	-	-	-	-	-	-	45.0	

<sup>\*</sup> New riparian rehabilitation monitoring site added in 2015



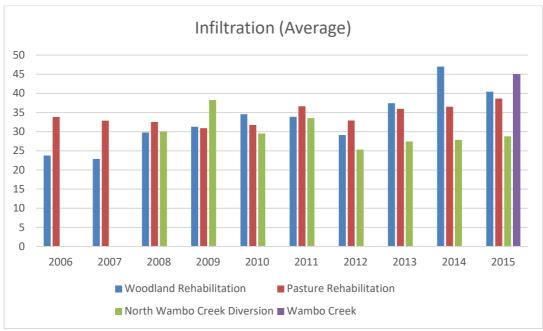


Figure 6: Infiltration (Average) 2006-2015

Pasture Rehabilitation sites are quite stable in terms of infiltration capacity and there has been little variation over time. This may be attributed to the high cover of pasture species that allows infiltration to occur consistently over this ten year period. There is variability in the infiltration capacity of the woodland sites, with the first two years sitting at 23.73 and 22.88, however this has increased over the following six years with a peak in 2014 of 47.00 and a decrease the following year to 40.43. The North Wambo Creek Diversion site has remained relatively consistent with a peak in 2009 of 38.25 and a decrease in 2012 to 25.30. Infiltration rates are likely to be affected by factors such as percentage of groundcover i.e. leaf litter, groundcover growth. No clear patterns can be drawn from the results and it is likely that variation in data, including the use of multiple data collectors over time or climatic factors such as drought periods or large rainfall events may be attributed to the variation in results.

Table 8: Baseline LFA Results -Nutrient Index

Vegetation	Year										
Community	2006	2007	2008	2009	2010	2011	2012	2013	2014	2015	
Woodland Rehabilitation											
Average	13.70	17.33	23.00	25.33	29.05	31.88	28.48	32.10	39.95	33.95	
Pasture Rehak	ilitation										
Average	24.55	30.45	26.40	28.70	30.57	36.59	33.62	31.76	31.49	31.86	
North Wambo	North Wambo Creek Diversion										
Average	-	-	11.5	27.8	20	25.18	19.68	18.3	17.1	19.34	
Wambo Creek*											
Average	-	-	-	-	-	-	-	-	-	29.6	

<sup>\*</sup> New riparian rehabilitation monitoring site added in 2015



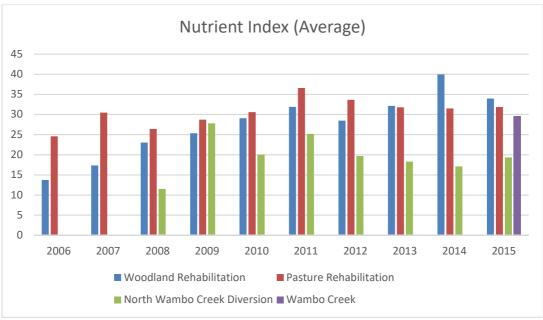


Figure 7: Nutrient Index (Average) 2006-2015

The nutrient index at Woodland Rehabilitation sites has seen consistently increasing results since 2006 with one slight decrease in 2012 and a peak in 2014. Overall the nutrient index of the woodland sites is improving and may be attributed to the development of a more complex natural system i.e. increased ground layer, leaf litter etc. The Pasture Rehabilitation sites have varying results with slight decreases and peaks occurring throughout the ten year period. Generally these are not large variations with the lowest score being 24.55 and the highest score 36.59 and an average of 30.59. There is large variability in the results for the North Wambo Creek Diversion sites with the lowest score being 11.5 and the highest score being 27.8 in the following year. Overall there is a trend of improvement in nutrient index, particularly with woodland and pasture rehabilitation sites, while the North Wambo Creek experienced an initial peak in improvement followed by a smaller reduction then has plateaued and remained fairly constant.

As discussed previously it is likely that variation in data, including the use of multiple data collectors over time or climatic factors such as drought periods or large rainfall events may be attributed to the variation in results.

#### 3.6.6 BioMetric Vegetation Monitoring

BioMetric is a terrestrial biodiversity Native Vegetation Assessment Tool that assesses losses of biodiversity from proposed clearing and calculates gains in biodiversity from proposed offsets (OEH, 2016). The BioMetric method (Gibbons et al 2009) is proposed as the model for determining meaningful, quantitative, biodiversity focused Completion Criteria (Section 5.1). BioMetric, a NSW Government endorsed biodiversity assessment method (developed for the NSW BioBanking Assessment Methodology), provides a useful decision making framework founded on a standardised repeatable measurement method readily applicable to a monitoring program. BioMetric is a quantitative method developed to comparatively assess the condition of vegetation and habitat values of native vegetation against pre-defined benchmarks (i.e. pre European settlement). Further detail on the methodology is included in Section 7.1.2.



Baseline biometric monitoring was undertaken in the RWEAs in October 2015, in accordance with the methods described in **Sections 5.1** and **7.1.2**. A total of 9.4mm of rain was recorded during the two week monitoring period (16-19<sup>th</sup> and 19-29<sup>th</sup> October) and the average temperature was 29-30°C. Data was collected from 34 locations previously surveyed by Niche (2014a) and RPS (2010). Baseline biometric monitoring data for this monitoring event is included in **Appendix C**, with average values for each Plant Community Type included in **Table 9**.

During November 2015, floristic data was collected from an additional four sites in woodland rehabilitation areas to measure biometric attributes in addition to Landscape Function Analysis (**Section 3.6.5**). Baseline biometric monitoring data for this monitoring event is included in **Appendix C**, with average values included in **Table 10**.



Table 9: Baseline Floristic Results for RWEAs

Vegetation Community	NPS <sup>1</sup>	NOS (%) <sup>2</sup>	NMS (%) <sup>3</sup>	NGCG⁴	NGCS <sup>5</sup>	NGCO <sup>6</sup>	EPC <sup>7</sup>	OR8	HBT <sup>9</sup>	FL <sup>10</sup>
PCT 42: River Red Gum / River Oak riparian woodland wetland in the Hunter Valley										
Average Values	14.3	15.3	14.5	28.9	1.1	6.9	38.3	1	0	14.9
PCT 1658: Rough barked Apple-Narrow	PCT 1658: Rough barked Apple–Narrow leaved Ironbark-Blakely's Red Gum-Bull Oak–Coast Banksia woodland on sands of the Warkworth area									
Average Values	27	11.8	10.8	19.5	3.5	31	10.4	1	1	13.9
PCT 1603: Narrow leaved Ironbark – Bull	Oak - Grey E	Box shrub- g	rass open fo	rest of the ce	entral and lov	wer Hunter				
Average Values	29	13.8	9.2	26	7.4	4	0.2	1	0.7	26.35
PCT1604: Narrow leaved Ironbark – Grey	Box - Spotte	ed Gum shru	b - grass of t	he central ar	nd lower Hun	iter				
Average Values	35	22.5	7.2	34	8	5.3	0	1	0	35.3
PCT1176: Slaty Box – Grey Gum shrubby	y woodland c	on footslopes	of the uppe	r Hunter Vall	ey, Sydney	Basin Bioreg	ion			
Average Values	31	12.1	11.6	23.5	3	6	0	1	0	26
PCT 1584: White Mahogany – Spotted Gu	PCT 1584: White Mahogany – Spotted Gum - Grey Myrtle semi-mesic shrubby open forest of the central and lower Hunter Valley									
Average Values	50	10.5	19	70	16	8	0	1	0	25
PCT 1603: Narrow-leaved Ironbark – Bull Oak - Grey Box shrub -grass open forest of the central and lower Hunter *										
Average Values	39	5.5	25.7	40.7	6.7	12.6	4	1	0	12.6

#### Notes:

- 1. Native Plant Species Richness (NPS)
- 2. Native Overstorey Cover (NOS)
- 3. Native Midstorey Cover (NMS)
- 4. Native Ground Cover grasses (NGCG)
- 5. Native Ground Cover shrubs (NGCS)
- 6. Native Ground Cover other (NGCO)
- 7. Exotic plant cover (EPC)
- 8. Proportion of native overstorey species regenerating (OR)
- 9. Hollow bearing trees
- 10. Fallen Log
- \*. Likely a derived community, resulting from the removal of overstorey species in Narrow-leaved Ironbark Bull Oak Grey Box shrub grass open forest and a dense regeneration of the shrub layer.



Table 10: Baseline Floristic Results for Woodland Rehabilitation Areas

	NPS <sup>1</sup>	NOS (%) <sup>2</sup>	NMS (%) <sup>3</sup>	NGCG	NGCS	NGCO	EPC <sup>4</sup>	OR	нвт	FL
Average Values	7	20.25	7.13	4	0	1.5	5.5	0	0	6.38 <sup>5</sup>

#### Notes:

- 1. Native to NSW
- Including E.cladocalyx
   Including A.saligna
   Exotic to Australia

- 5. Logs recorded in one site only



# 3.6.7 Photo Point Monitoring in RWEAs

A number of photo monitoring points were established in the RWEAs in October 2014 in accordance with the requirements of the Conservation Agreements and as part of WCPL's Biodiversity Monitoring Program (Section 7.0). Maps showing the Photo Monitoring Point locations are included in Appendix D Baseline photos of these monitoring points are included in Appendix E, along with notes describing the monitoring sites and dominant species present at each site. A description of baseline conditions at each of the sites is provided in Table 11 below.

Table 11: Description of Baseline Conditions at Photo Monitoring Points in RWEAs

	Table 11: Description of Baseline Conditions at Photo Monitoring Points in RWEAs									
RWEA	Photo Point	Baseline Condition								
A	A1	Vegetation is predominately River Red Gum Woodland on fertile sandy alluvial soils. The site is dominated by native tree and shrub species. However, the understorey has a high cover of introduced herbaceous species and accordingly is in 'low' condition. It is noted that native parrots nest at this site.								
	A2	Vegetation has been identified as Coast Banksia / Rough-barked Apple / Blakely's Red Gum Forest (Warkworth Sands Woodland EEC). The understorey is dense, with groundcover consisting predominately of Bracken Fern ( <i>Pteridium esculentum</i> ), typical of Warkworth Sands EEC, reaching a height of 1 m. The overstorey is dominated by Rough-barked Apple ( <i>Angophora floribunda</i> ) and Coast Banksia ( <i>Banksia integrifolia</i> ). Trees at this site are on average 6 m or higher in height. Flora species are mostly native, however, some exotic species (including Prickly Pear [ <i>Opuntia species</i> ], Flatweed [ <i>Senecio madagascariensis</i> ], and Greater Beggars Ticks [ <i>Bidens subalternans</i> ]), have been recorded.								
	А3	Vegetation is River Oak / Rough-barked Apple Forest on fertile sandy alluvial soils. Groundcover at this site consists mostly of Casuarina foliage, with some large woody debris. Trees at this site are on average 20 m or higher in height. Five exotic flora species have been noted at this site, with the most abundant exotic species being Wandering Jew ( <i>Tradescantia flumensis</i> ) and Panic Veldtgrass ( <i>Ehrharta erecta</i> ).								
	A4	Vegetation is predominately Narrow-leaf Ironbark / Grey Box / Bulloak / Honeymyrtle Forest. The groundcover consists mostly of leaf litter, small woody debris and large woody debris (fallen trees). The site is prone to waterlogging and is therefore subject to dieback as a result of extended wetness. However, a number of young Bulloak ( <i>Allocasuarina luehmannii</i> ) trees and a naturally sparse cover of foliage have been observed at this site, indicating healthy regeneration from historical disturbance. Trees at this site are on average 6 m or higher in height. Limited exotic flora species have been recorded at this site.								
В	B1	Vegetation is White Mahogany / Rough-barked Apple Forest, with shrubs reaching 2 m in height. Ground cover consists of short grasses and sparse tussock grasses. This site consists almost entirely of native flora species and very limited exotic flora has been identified at this site.								
	B2	Vegetation is Spotted Gum / Narrow-leaf Ironbark / Bulloak / Paperbark Forest. Groundcover consists mostly of leaf litter and woody debris. Active regeneration of eucalypts is present, and most trees at the site are 6 m or higher in height. Very limited exotic flora species has been recorded at this site.								
С	C1	Vegetation is Narrow-leaf Ironbark / Grey Box / Bulloak / Honeymyrtle Forest. Groundcover consists mostly of leaf litter and woody debris, with a very sparce cover of long grasses and small shrubs. Trees at this site are on average 6 m or higher in height. Very limited exotic flora species has been recorded at this site.								
	C2	Vegetation is Narrow-leaf Ironbark / Grey Box / Bulloak / Honeymyrtle Forest. Groundcover consists mostly of leaf litter and woody debris, with a very sparce cover of long grasses and small shrubs. Trees at this site are on average 6 m or higher in height. Tree hollows are present at this site, and evidence of fire has been recorded. Very limited exotic flora species has been recorded at this site.								



RWEA	Photo Point	Baseline Condition
D	D1	Vegetation is Slaty Gum / Narrow-leaf Ironbark / Bulloak / Paperbark Forest. There is this
		groundcover consisting of leaf litter, woody debris, rocks and live vegetation (small trees and
		shrubs). Very limited exotic flora has been recorded at this site.
Coal	CT1	Vegetation is a combination of Narrow-leaf Ironbark / Grey Box / Bulloak / Honeymyrtle
Terminal		Forest. This site has very little native or introduced ground cover owing to the dense Bulloak
		regeneration which suppresses ground cover development., with an understorey of tussock
		grasses. Trees at this site are on average 6 m or higher, however many young pine trees (1
		<ul> <li>2 m tall) have been recorded. Vegetation is predominately native flora, however, Creeping</li> </ul>
		Prickly Pear (Opuntia humifusa) and Fireweed (Senecio madagascariensis) have been
		recorded.
	CT2	The vegetation is Ironbark eucalypt dominated woodlands/forest, with a clear understorey.
		This site is transitional between Ironbark / Bulloak Forest and Warkworth Sands Woodland. It
		has shallow Aeolian sand deposited over Permian sediments. It is considered to be semi-
		cleared, and an old track runs through the site. A number of exotic flora species have been
		recorded at this site, namely including Creeping Pear ( <i>Opuntia humifusa</i> ), Blue Heliotrope
		(Heliotropium amplexicaule), Red Natal Grass (Melinis repens), Fireweed (Senecio
		madagascariensis) and Galenia (Galenia pubescens). Feral animals appear to be present at
		this site, as evidence of digging and scats, likely to be European Wild Rabbit (Oryctolagus
		cuniculus), has been recorded



# 4.0 Biodiversity Management Domains

#### 4.1 Overview

The term 'Management Domain' has been used to identify a management area for the purpose of management action implementation and monitoring. A description of each Management Domain is provided below.

The Management Domains described in this BMP are:

- 1. RWEA A, B, C, D and D Extension and RWEA Wambo Coal Terminal (RWEAs are also the designated Biodiversity Offset areas);
- 2. RWEA E (in the process of being secured);
- 3. Open Cut Woodland Revegetation Areas (land disturbed by mining);
- 4. North Wambo Creek Diversion Area (NWCD); and
- 5. Buffer/Grazing Areas.

**Table 12** provides the land area of the management domains and **Figure 8** illustrates the domain boundaries. Non-shaded areas in **Figure 8** are assumed to be mining related and not under a management regime. Revegetation Areas and Buffer/Grazing Areas are subject to continual change and will be managed in accordance with this BMP.

**Table 12: Biodiversity Management Domain Areas** 

Management Domain <sup>1</sup>	Area (ha)				
RWEA A	424				
RWEA B	454				
RWEA C	211				
RWEA D & D Extension	46 + 2				
RWEA Wambo Coal Terminal	15.52				
RWEA E	41.6				
Open Cut Woodland Revegetation Areas <sup>3</sup>	1570				
North Wambo Creek Diversion Area (Stage 2 & 3)	23				
Buffer/Grazing Areas <sup>4</sup>	1983				

<sup>1.</sup> Should the Secretary determine that an additional offset is required under Condition 22, WCPL will be required to provide this offset in addition to the specified offsets (RWEAs) in **Table 12**. The size of any additional offset required shall be determined in consultation with the NSW Office of Environment and Heritage (OEH) and to the satisfaction of the Secretary.

<sup>2.</sup> WCPL is required to secure RWEA E under a conservation agreement pursuant to section 69B of the National Parks and Wildlife Act 1974 (or public positive covenant and/or restriction on the use of land) by December 2017, or an alternate timeframe agreed with the Secretary of the DPE

<sup>3.</sup> This area is based on the establishment of 50% woodland within the mixed woodland/pasture areas shown in the EIS, and with the agreement of the Secretary, may vary depending on the shape of the final landform and the approved mine closure plan.

<sup>4.</sup> Includes all areas of WCPL managed land not contained within other Management Domains as of June 2016 i.e. Peabody pastoral land holdings.



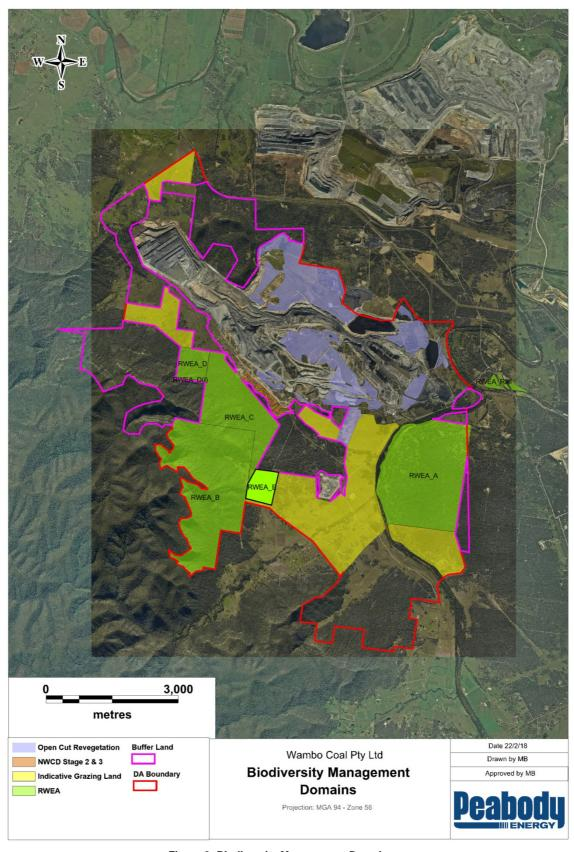


Figure 8: Biodiversity Management Domains



# 4.2 Management Domains

#### 4.2.1 Remnant Woodland Enhancement Areas

The RWEAs (A, B, C, D & D Extension and Wambo Coal Terminal) have been established on areas of WCPL-owned land containing 1153 ha of remnant vegetation, as shown on **Figure 8.** The RWEAs are currently the subject of CAs, in accordance Condition 41 of DA 305-7-2003, with the NSW Minister responsible for administering the *National Parks and Wildlife Act 1974*. The CAs provide for the enhancement and conservation of existing remnant vegetation. Ongoing management and monitoring of the RWEAs is required to be undertaken in accordance with this BMP. WCPL is in the process of varying the CA for RWEAs A, B, C D & D Extension to include RWEA E.

The objective of the RWEA program is to assist in the conservation of regional biodiversity, whilst enhancing the habitat available to flora and fauna. In accordance with EPBC approval 2003/1138, the RWEA program will provide a strategy that gives protection in perpetuity for RWEA A and long-term protection of RWEAs B, C and D & D extension. The five RWEAs are shown on **Figure 8.** The RWEA enhancement strategies are detailed in **Section 6.1.** 

A Biodiversity Offset Strategy has been developed and incorporated into Schedule 4 Condition 40 of DA 305-7-2003. The Strategy incorporates the RWEAs and Open Cut Revegetation Areas. Ongoing management and monitoring of these areas is required to be undertaken in accordance with this BMP.

Surveys of the ecological communities which comprise the RWEAs A – D were undertaken during 2015 by Flora Search as part of the South Wambo Underground Mine Modification EIS (FloraSearch, 2016). The identified communities are summarised in **Table 13** and shown on **Figure 9**.

The Acacia sp. in Community 15 was identified as *Acacia anuera* in the Wambo Development Project EIS and is referenced in Condition 47, Schedule 4 of the Development Consent (DA 305-7-2003). This stand was subsequently re-identified as *Acacia pendula* in early 2004 by Terry Tame and Travis Peak. This stand of *Acacia pendula* was undermined by North Wambo Underground Longwall 4 with no obvious detrimental effect (RPS, 2012). Other stands of *Acacia pendula* have been subsequently identified at the Mine.

WCPL has investigated the inclusion of "Community 15" (the *Acacia pendula* stand) and the areas south of the existing RWEAs in the program. The area of "Community 15" is outside of areas used for grazing activities, and other areas of *Acacia pendula* have been subsequently identified. The southern areas are subject to ongoing exploration and resource assessment. On this basis, WCPL does not propose to include these areas in the RWEAs at this stage.

#### 4.2.1.1 Conservation Values of RWEAs A-D

The following conservation values apply to RWEAs A-D:

- MU7 Narrabeen Footslopes Slaty Box Woodland, Biometric Vegetation Type HU618. Also recognised as Hunter Valley Footslopes Slaty Gum Woodland in the Sydney Basin Bioregion (listed as Vulnerable under the TSC Act and Critically Endangered under the EPBC Act);
- MU10 Central Hunter Box Ironbark Woodland, Biometric Vegetation Type HU551. Also recognised as Central Hunter Grey Box-Ironbark Woodland in the New South Wales North Coast and Sydney Basin Bioregions (listed as Endangered under the TSC Act and Critically Endangered under the EPBC Act);
- MU12 Southern Hunter Escarpment Spotted Gum Woodland;



- MU13 Hunter Floodplain Red Gum Woodland Complex, Biometric Vegetation Type HU599 95% cleared within the Hunter-Central Rivers CMA. Also recognised as Hunter Floodplain Red Gum Woodland in the NSW North Coast and Sydney Basin Bioregions (listed as Endangered under the TSC Act);
- MU14 Warkworth Sands Woodland (Warkworth Sands Woodland in the Sydney Basin Bioregion listed as an EEC under Schedule 1 of the TSC Act EEC and Critically Endangered under the EPBC Act);
- MU17 Central Hunter Paperbark Soak Woodland (HU564 Biometric Vegetation Type - 80% cleared within the Hunter-Central Rivers CMA);
- MU22 Wollombi Alluvial Red Gum Apple Forest;
- MU30 Hunter Valley River Oak Forest;
- 8 Native Olive-Scrub Wilga Woodland; and
- G Secondary Native Grassland.

The Conservation Area contains habitat suitable for fauna species listed as Endangered (seven species), Vulnerable (37 species) and Critically Endangered (two species), respectively under the TSC Act plus 10 species listed only under the EPBC Act (refer **Table 4**).

The Conservation Area contains extensive registered Aboriginal sites, including open artefact sites, grinding grooves, isolated finds and potential archaeological digs.

The Conservation Area is adjacent to remnant bushland areas (i.e. Wollemi National Park). Wollemi National Park is part of the Greater Blue Mountains World Heritage Area, which covers approximately 1 million ha and supports an exceptional number of threatened flora and fauna species.

#### 4.2.1.2 Conservation Values of RWEA E

The following conservation values apply to the RWEA E:

- The RWEA E contains:
  - Forest Redgum Lowland Forest. Also known as Hunter Lowland Redgum Forest in the Sydney Basin and New South Wales North Coast Bioregions (listed as Endangered under the TSC Act).
  - Spotted Gum Narrow-leaved Ironbark Grey Box Woodland. Also known as Central Hunter Grey Box—Ironbark Woodland in the New South Wales North Coast and Sydney Basin Bioregions (listed as Endangered under the TSC Act) and Central Hunter Valley Eucalypt Forest and Woodland (listed as Critically endangered under the EPBC Act).
  - Grey Box Slaty Box Woodland. Also known as Hunter Valley Footslopes Slaty Gum Woodland in the Sydney Basin Bioregion (listed as Vulnerable under the TSC Act) and as Central Hunter Valley Eucalypt Forest and Woodland (listed as Critically endangered under the EPBC Act).
- The Conservation Area contains habitat suitable for fauna species listed as Endangered (seven species), Vulnerable (37 species) and Critically Endangered (two species), respectively under the TSC Act plus 10 species listed only under the EPBC Act (refer **Table 4**).



- The RWEA E contains registered Aboriginal sites (three Isolated Finds [AHIMS 37-5-0656, AHIMS 37-5-0748 and AHIMS 37-5-0761] and one Scatter [AHIMS 37-5-0761]).
- RWEA E is adjacent to land already subject to Conservation Agreement and managed by WCPL.

#### 4.2.1.3 Conservation Values of RWEA Coal Terminal

The following conservation values apply to the RWEA Coal Terminal:

- The RWEA Coal Terminal contains:
  - MU10 Central Hunter Box Ironbark Woodland (Central Hunter Grey Box-Ironbark Woodland in the New South Wales North Coast and Sydney Basin Bioregions listed as an EEC under Schedule 1 of the TSC Act) and Critically Endangered under the EPBC Act) (also HU551 Biometric Vegetation Type);
  - MU14 Warkworth Sands Woodland (Warkworth Sands Woodland in the Sydney Basin Bioregion listed as an EEC under Schedule 1 of the TSC Act, also listed by the Commonwealth as CEEC; and
  - o G Secondary Native Grassland.
- The RWEA Coal Terminal contains habitat suitable for fauna species listed as Endangered (seven species), Vulnerable (37 species) and Critically Endangered (two species), respectively under Schedules 1, 1A and 2 of the TSC Act plus 10 species listed only under the EPBC Act (refer to **Table 4**).
- The RWEA Coal Terminal contains registered Aboriginal sites, (open artefact sites 37-6-1131 and 37-6-0594).
- The RWEA Coal Terminal is adjacent to remnant bushland areas (i.e. Wollemi National Park). Wollemi National Park is part of the Greater Blue Mountains World Heritage Area, which covers approximately 1 million ha and supports an exceptional number of threatened flora and fauna species.



Table 13: Flora Communities within RWEAs A - E and RWEA Rail

Offset Area	Community	EEC name	Threatened <sup>1</sup>
	River Oak Riparian Woodland	N/A	No
	Forest Red Gum Floodplain Forest	Hunter Floodplain Red Gum Woodland	Yes
RWEA A	Narrow-leaved Ironbark - Grey Box Woodland	Central Hunter Grey Box—Ironbark Woodland (part of Commonwealth listed Central Hunter Valley Eucalypt Forest and Woodland CEEC)	Yes
	Rough-barked Apple - Coast Banksia Woodland	Warkworth Sands Woodland (listed by Commonwealth as a Critically Endangered Ecological Community (CEEC))	Yes
	Derived Grassland	N/A	No
	Forest Red Gum Floodplain Forest	Hunter Lowland Redgum Forest	Yes
	Rusty Fig - Native Quince - Native Olive Dry Rainforest	N/A	No
	Spotted Gum - Narrow-leaved Ironbark - Grey Box Woodland	Central Hunter Ironbark—Spotted Gum—Grey Box Forest (part of Commonwealth listed Central Hunter Valley Eucalypt Forest and Woodland CEEC)	Yes
RWEA B	Narrow-leaved Ironbark - Grey Box Woodland	Central Hunter Grey Box—Ironbark Woodland (part of Commonwealth listed Central Hunter Valley Eucalypt Forest and Woodland CEEC)	Yes
	Narrow-leaved Ironbark - Grey Box Woodland (Disturbed)	Central Hunter Grey Box—Ironbark Woodland (part of Commonwealth listed Central Hunter Valley Eucalypt Forest and Woodland CEEC)	Yes
	Sandstone riparian scrub	N/A	No
	Grey Box - Slaty Box Woodland	Hunter Valley Footslopes Slaty Gum Woodland (part of Commonwealth listed Central Hunter Valley Eucalypt Forest and Woodland CEEC)	Yes
	Derived Grassland	N/A	No
	Forest Red Gum Floodplain Forest	Hunter Lowland Redgum Forest	Yes
	Narrow-leaved Ironbark - Grey Box Woodland	Central Hunter Grey Box—Ironbark Woodland (part of Commonwealth listed Central Hunter Valley Eucalypt Forest and Woodland CEEC)	Yes
	Bull Oak Grassy Woodland	N/A	No
RWEA C	Melaleuca decora Low Forest	N/A	No
	Grey Box - Slaty Box Woodland	Hunter Valley Footslopes Slaty Gum (part of Commonwealth listed Central Hunter Valley Eucalypt Forest and Woodland CEEC)	Yes
	Grey Box - Slaty Box Woodland (Disturbed)	Hunter Valley Footslopes Slaty Gum (part of Commonwealth listed Central Hunter Valley Eucalypt Forest and Woodland CEEC)	Yes
	Derived Grassland	N/A	No
	Narrow-leaved Ironbark - Grey Box Woodland	Central Hunter Grey Box—Ironbark Woodland (part of Commonwealth listed Central Hunter Valley Eucalypt Forest and Woodland CEEC)	Yes
	Grey Box - Slaty Box Woodland	Hunter Valley Footslopes Slaty Gum (part of Commonwealth listed Central Hunter Valley Eucalypt Forest and Woodland CEEC)	Yes
RWEA D	Grey Box - Slaty Box Woodland (Disturbed)	Hunter Valley Footslopes Slaty Gum (part of Commonwealth listed Central Hunter Valley Eucalypt Forest and Woodland CEEC)	Yes
	Derived Grassland	N/A	No
	Forest Red Gum Lowland Forest	Hunter Lowland Redgum Forest in the Sydney Basin and New South Wales North Coast Bioregions	Yes
RWEA E	Narrow-leaved Ironbark – Grey Box Woodland	Central Hunter Grey Box—Ironbark Woodland in the New South Wales North Coast and Sydney Basin Bioregions (part of the Commonwealth listed Central Hunter Valley Eucalypt Forest and Woodland CEEC)	Yes
	Grey Box – Slaty Box Woodland	Hunter Valley Footslopes Slaty Gum Woodland in the Sydney Basin Bioregion (part of the Commonwealth listed Central Hunter Valley Eucalypt Forest and Woodland CEEC)	Yes
	Narrow-leaved Ironbark - Grey Box Woodland	Central Hunter Grey Box—Ironbark Woodland (part of Commonwealth Central Hunter Valley Eucalypt Forest and Woodland CEEC)	Yes
RWEA Rail	Rough-barked Apple - Coast Banksia Woodland	Warkworth Sands Woodland(listed by Commonwealth as a Critically Endangered Ecological Community (CEEC))	Yes
	Secondary Native Grassland	N/A	No

# Note

<sup>1.</sup> Listed as a Threatened Ecological Community or Critically Endangered Ecological Community under the NSW Threatened Species Conservation Act 1995 or the Commonwealth Environmental Protection and Biodiversity Conservation Act 1999



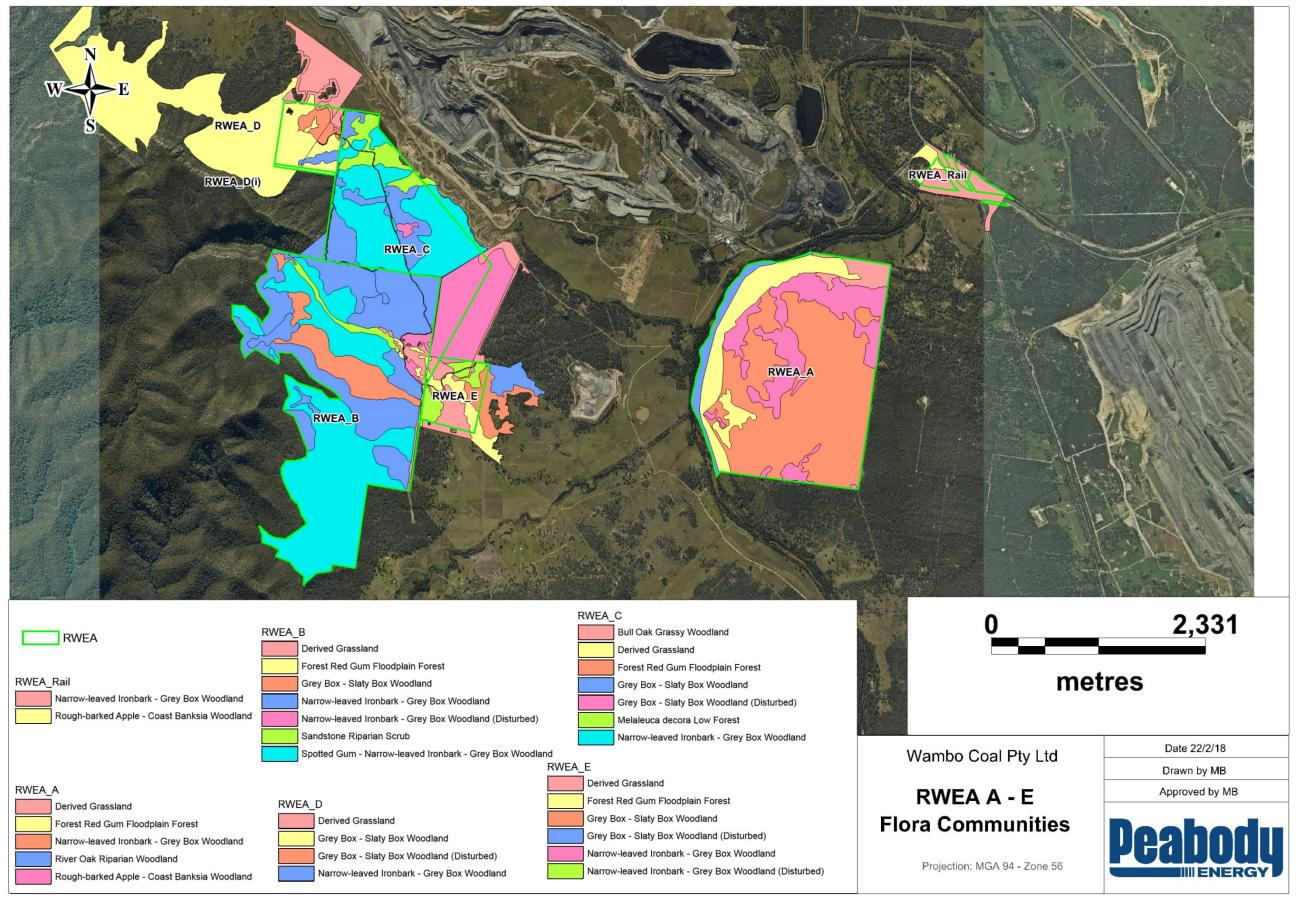


Figure 9: Flora Communities within the RWEAs



### 4.2.2 Open Cut Woodland Revegetation Areas

The approved disturbance area for the Mine includes active and future mining areas and infrastructure areas. Rehabilitation and revegetation of areas disturbed by mining and infrastructure are undertaken progressively in accordance with the approved Mining Operations Plan (MOP). The revegetation program for Project rehabilitation areas provides for a combination of woodland and pasture outcomes. Further detail on the establishment of suitable PCTs within woodland rehabilitation areas is provided in **Sections 5.1** and **6.1.2**.

As of the 31 December 2015 approximately 453.49ha of completed landforms have been rehabilitated (137.13 ha for grazing and 316.36ha for Woodland corridor).

#### 4.2.3 North Wambo Creek Diversion Area

The ephemeral North Wambo Creek has been diverted around the active Bates South Open Cut Pit. The North Wambo Creek Diversion (NWCD) is located adjacent to the finishing (i.e. north-eastern) ends of the proposed underground longwall panels SBU LWs 14-16 and is partially located above panels SBU LWs 11-13.

The NWCD has been constructed within the natural surface soils, with the heights of the banks typically ranging between 3 to 5 metres.

### 4.2.4 Buffer/Grazing Areas

Peabody pastoral land holdings are subject to individual farm management agreements and action plans, as well as this BMP. Refer to **Section 6.3** for general land management strategies applicable to buffer/grazing areas.



# 5.0 Completion Criteria

WCPL has developed measurable, quantitative Completion Criteria that will support the agreed final land use for the Mine. Completion Criteria have been developed to ensure that progress can be quantitatively assessed and that progress towards overall mine closure objectives is occurring. A monitoring program (**Section 7.0**) will be implemented to monitor the Mine's progress against the developed Completion Criteria.

WCPL's Completion Criteria and monitoring program has been developed based on the Biometric (Gibbons et al 2009) and LFA methodologies for assessing ecosystem function and landform establishment success respectively (**Section 7.1**).

### 5.1 Biometric Assessment

A green, yellow, orange and red colour system has been developed to rank each measured attribute according to the performance and management actions required. This colour ranking system is shown in **Table 14.** The number of hollow-bearing trees and length of fallen logs have been presented as a measure of fauna habitat attributes. However no performance criteria has been set for these attributes in remnant vegetation, as in some cases it may take many years (50+) for a suitable density of hollows and logs to form naturally.

Table 14: Colour Ranking System for Floristic Attributes and Performance Targets

Site Attribute	Red (needs greater improvement)	Orange (in need of improvement)	Yellow (Not meeting target but values still acceptable)	Green (Excellent – within target range)
Native Plant Species Richness (NPS)	0-10%	>10-<50% of target range	50-<100% of target range	target range
Native Overstorey Cover (NOS)	0-10% or >200% of target range	>10-<50% or >150-200% of target range	50-<100% or >100-150% of target range	Within target range
Native Midstorey Cover (NMS)	0-10% or >200% of target range	>10-<50% or >150-200% of target range	50-<100% or >100-150% of target range	Within target range
Native Ground Cover – grasses (NGCG)	0-10% or >200% of target range	>10-<50% or >150-200% of target range	50-<100% or >100-150% of target range	Within target range
Native Ground Cover – shrubs (NGCS)	0-10% or >200% of target range	>10-<50% or >150-200% of target range	50-<100% or >100-150% of target range	Within target range
Native Ground Cover – other (NGCO)	0-10% or >200% of target range	>10-<50% or >150-200% of target range	50-<100% or >100-150% of target range	Within target range
Proportion of native overstorey species regenerating (OR) in vegetation zone	0	0-0.5	0.5-1	1
Exotic plant cover (EPC)	>66%	33-66%	5-33%	0-5%



Completion criteria for seven Plant Community Types (PCT) present within the RWEAs has been developed considering both the baseline data collected during the 2014/2015 monitoring program (refer **Appendix C**) and OEH benchmark values for each PCT (**Section 3.6.6**). This criterion is included within **Table 15**, along with the average value calculated from the site value scores for each monitoring plot within the PCT (**Table 9**).

Community condition benchmarks (developed by OEH for each PCT) have been modified to provide realistic, ambitious but achievable performance criteria for each plant community. Monitoring results can then be compared to these performance criteria to determine if management actions are likely to be required.

The following PCTs are considered most appropriate for the establishment of woodland vegetation within rehabilitation areas at the Mine, given the post mining landscape and surrounding vegetation:

- PCT 1603: Narrow-leaved Ironbark Bull Oak Grey Box shrub grass open forest of the central and lower Hunter;
- PCT 1604: Narrow-leaved Ironbark Grey Box Spotted Gum shrub grass woodland of the central and lower Hunter; and
- PCT 1176: Slaty Box Grey Gum shrubby woodland on footslopes of the upper Hunter Valley, Sydney Basin Bioregion.

Based on the above, completion criteria have been developed for older woodland rehabilitation areas with a canopy of Sugar Gum and rehabilitated areas of Narrow-leaved Ironbark – Bull Oak - Grey Box open forest (**Table 16**).

As existing woodland rehabilitation areas have been designed and implemented applying old techniques that do not reflect the current best practice of utilising species of local provenance, performance criteria for these older rehabilitation areas has been developed by modifying condition benchmarks for Grey-Box-Slaty Box shrub-grass woodland on sandstone slopes of the upper Hunter and Sydney Basin, which is expected to have a similar vegetation structure, albeit different species composition, to the mature rehabilitated woodland community.



Table 15: Floristic Performance Criteria for Plant Community Types in RWEAs

	Table 15: Floristic Perform	iance Crite	ena ioi Fiai	it Commi	ility Types	SIIIKWEA	3				
Plant Community Type (PCT)		NPS	NOS (%)	NMS (%)	NGCG	NGCS	NGCO	EPC	OR	НВТ	FL
PCT 42: River Red Gum / River Oak riparian woodland wetland in the Hunter Valley	Average Value	14.3	15.3	14.5	28.9	1.1	6.9	38.3	1	0	14.9
woodiand wettand in the Fidnici valley	Benchmark Value	38	10-50	10-50	20-60	1-5	10-30	<5	1	0.1	10
	Completion Criteria	>20	10-50	10-50	20-60	1-5	5-30	<10	1	-	-
PCT 1658: Rough barked Apple–Narrow leaved Ironbark-Blakely's Red Gum-Bull Oak–	Average Value	27	11.8	10.8	19.5	3.5	31	10.4	1	1	13.9
Coast Banksia woodland on sands of the  Warkworth area	Benchmark Value	26	13-40	10-50	4-15	5-30	5-25	0	1	0.8	20
warkworth alea	Completion Criteria	>20	10-40	10-50	4-20	5-30	5-35	<10	1	-	-
PCT 1603: Narrow leaved Ironbark – Bull Oak - Grey Box shrub- grass open forest of the	Average Value	29	13.8	9.2	26	7.4	4	0.2	1	0.7	26.35
central and lower Hunter	Benchmark Value	41	15-40	5-10	30-50	5-10	20-40	<5	1	3	5
	Completion Criteria	>25	10-40	5-10	15-50	5-10	5-40	<5	1	-	-
PCT1604: Narrow leaved Ironbark – Grey Box - Spotted Gum shrub - grass of the central	Average Value	35	22.5	7.2	34	8	5.3	0	1	0	35.3
and lower Hunter	Benchmark Value	41	15-40	5-20	30-50	5-10	20-40	<5	1	3	5
	Completion Criteria	>35	15-40	5-20	30-50	5-15	5-40	<5	1	-	-
PCT1176: Slaty Box – Grey Gum shrubby	Average Value	31	12.1	11.6	23.5	3	6	0	1	0	26
woodland on footslopes of the upper Hunter Valley, Sydney Basin Bioregion	Benchmark Value	21	19-42	6-24	5-20	0-25	2-10	<5	1	1	30
	Completion Criteria	21	15-40	5-30	5-30	0-25	2-10	<5	1	-	-
PCT 1584: White Mahogany – Spotted Gum - Grey Myrtle semi-mesic shrubby open forest	Average Value	50	10.5	19	70	16	8	0	1	0	25
of the central and lower Hunter Valley	Benchmark Value	51	22-45	5-40	5-25	10-20	5-20	<5	1	1	20



Plant Community Type (PCT)		NPS	NOS (%)	NMS (%)	NGCG	NGCS	NGCO	EPC	OR	НВТ	FL
	Completion Criteria	>45	15-45	5-40	5-40	10-20	5-20	0	1	-	-
PCT 1603: Narrowleaved Ironbark – Bull Oak - Grey Box shrub -grass open forest of the central and lower Hunter *	Average Value	39	5.5	25.7	40.7	6.7	12.6	4	1	0	12.6
	Benchmark Value	41	15-40	5-10	30-50	5-10	20-40	<5	1	3	5
	Completion Criteria	>30	5-40	5-40	30-50	5-10	10-40	<b>&lt;</b> 5	1	-	-

<sup>\*</sup> Bench mark values for PCT 1603: Narrow-leaved Ironbark - Bull Oak - Grey Box shrub - grass open forest of the central and lower Hunter, however this vegetation may be derived from more than one community or from a transition zone between plant communities

Table 16: Performance Targets for Older Woodland Areas and Rehabilitation Sites

	NPS	NOS (%)	NMS (%)	NGCG	NGCS	NGCO	EPC	OR	FL
Older Woodland Rehabilitation on areas with a canopy of Sugar Gum	>15	15-40	5-40	5-15	5-10	5-15	<20	1	5
Rehabilitated areas of Narrow-leaved Ironbark – Bull Oak - Grey Box open forest	>20	10-40	5-10	15-50	5-10	5-40	<20	1	-



# 5.2 CA Requirements

Whilst specific criteria have not been established for the RWEAs in the CAs, Annexure C of the CAs (Item 1) requires that WCPL "aim" for an exotic plant cover within the Conservation Areas that does not exceed the percentages described in **Table 17** below.

**Table 17: Conservation Agreement Aims** 

RWEA	Aim	Timing
Coal Terminal	Exotic plant cover within the Conservation Area must not be permitted to exceed: - 5% of the foliage cover at monitoring site CT1*; and - 15% of the foliage cover at monitoring site CT2*.	In Year 1 and at the end of Year 5
RWEAs A,	Exotic plant cover within the Conservation Area must not be permitted to exceed:  - 70% of the foliage cover at monitoring site A1 within Area A; - 20% of the foliage cover at monitoring site A2 within Area A; - 30% of the foliage cover at monitoring site A3 within Area A; - 10% of the foliage cover at monitoring site A4 within Area A; - 5% of the foliage cover at monitoring site B1 within Area B; - 5% of the foliage cover at monitoring site B2 within Area B; - 5% of the foliage cover at monitoring site C1 within Area C; and - 5% of the foliage cover at monitoring site D1 within Area D,	In Year 1
B, C and D	Exotic plant cover within the Conservation Area must not be permitted to exceed:  - 60% of the foliage cover at monitoring site A1 within Area A; - 15% of the foliage cover at monitoring site A2 within Area A; - 20% of the foliage cover at monitoring site A3 within Area A; - 5% of the foliage cover at monitoring site A4 within Area A; - 5% of the foliage cover at monitoring site B1 within Area B; - 5% of the foliage cover at monitoring site B2 within Area B; - 5% of the foliage cover at monitoring site C1 within Area C; and - 5% of the foliage cover at monitoring site D1 within Area D,	Years 2-5

<sup>\*</sup> Monitoring locations are shown on Figure 12.

Actions to address the Conservation Area aims in **Table 17** are included in the Three Year Management Strategy (**Appendix F**).

## 5.3 Landscape Function Analysis

A colour system was devised to highlight the performance of each LFA site (**Table 18**). This was applied to the average score from all the LFA sites within each rehabilitation area.

Table 18: Colour system devised to highlight the performance of each LFA site

Table 10. Octobri System devised to mightight the performance of each Li A site								
Green	Yellow	Orange	Red					
Area is generally meeting or exceeding target values and values do not show trend of decline over time – where monitoring sites are meeting targets and values are relatively consistent, reduce monitoring to infrequent LFA when changes in landscape or management practices occur i.e. fire or grazing)	Area generally falls below target values but within 75% of targets or appears to be on a trajectory of improvement without the need for management intervention – further monitoring required	Area generally falls between 75% and 50% of target values or shows little sign of improvement over several monitoring events – further monitoring and possibly management actions required	Area falls below 50% of target and is unlikely to improve without management actions or shows trend of decline which is unlikely to improve without management actions					



Target scores were developed to provide quantitative measures that can be used to compare rehabilitation areas with reference sites throughout the course of the monitoring program (**Section 7.0**). These scores were developed using the baseline data (**Section 3.6.5**) and data from nearby sites within relatively undisturbed riparian habitat. Target scores are provided in **Table 19**, along with the average scores from the 2015 baseline monitoring program (showing the current condition).

**Table 19: LFA Target Scores** 

Site Type		LOI	SI	INFI	NI
Woodland	Average Score	0.77	56.58	40.43	33.95
Rehabilitation	Target Score	>0.87	>59	>43	>36
Pasture Rehabilitation	Average Score	0.84	60.03	38.64	31.86
	Target Score	>0.93	>61	>29	>25
North Wambo Creek	Average Score	0.56	53.26	28.76	19.34
Diversion	Target Score	>0.84	>62	>41	>37
Wamba Crook	Average Score	0.67	52.3	45.0	29.6
Wambo Creek	Target Score	>0.84	>62	>41	>37

The ongoing use of LFA will be result-based, with achievement of a self-sustaining stable landform no longer requiring further monitoring. Incremental improvement toward target scores is anticipated in each successive monitoring season. Failure to progress towards completion criteria for three consecutive years will trigger further investigation (**Section 8.0**).

### 5.4 Subsidence Impact Performance Measures and Indicators

Biodiversity performance measures and indicators have been developed to assess the impact of subsidence relating to longwall mining upon ecological communities located within the RWEAs. These performance measures and indicators are detailed in relevant longwall extraction plans and are outlined in **Table 20**.

WCPL will report on progress against these performance indicators in the Annual Review (**Section 11.2**). In the event that a complaint is received relating to biodiversity, it will be handled in accordance with the complaints management protocol (**Section 10.0**). Contingency plans for unpredicted biodiversity impacts are discussed in **Section 8.0**.



	Table 20: Subsidence Impact Performa	
Biodiversity	Performance Indicator <sup>1</sup>	Relevant Management and Contingency Measures
Wollemi National Park  Negligible subsidence impacts.  Negligible environmental consequences.	The performance indicators will be considered to have been exceeded if conventional vertical subsidence exceeds 20 millimetres (mm) or the limit of survey accuracy (whichever is greater) at the base of the Wollemi National Park escarpment.  The performance indicators will be considered to have been exceeded if visual inspections identify cliff or rock face instability at the Wollemi National Park escarpment.	Consider whether the performance measure has been exceeded.  If the performance measure has been exceeded, implement a Contingency Plan, which may include:   Implementation of erosion and sediment control measures and stabilisation techniques.  Scaling/dislodgement/removal of remaining loose rock.  Measures to improve the aesthetic values if cliff instability occurs (e.g. planting of endemic native vegetation at the base of the escarpment).  Additional monitoring (e.g. increase in monitoring frequency).  Consideration of changes to longwall extraction geometry in consultation with relevant regulatory authorities.  Offset in accordance with Condition 22, Schedule 4 of the Development Consent
Other threatened species, populations or communities listed under the Biodiversity Conservation Act 2016 or the Environment Protection and Biodiversity Conservation Act 1999  Minor cracking and ponding of the land surface or other impact.  Negligible environmental consequences.	The performance indicator will be considered to have been exceeded if annual monitoring at flora monitoring sites V6-B1c and V11-B1 or bird monitoring sites above Longwalls 11 to 16 indicate a statistically significant downward trend or change between monitoring periods not observed at analogue/reference sites.	Consider whether the performance measure has been exceeded.  If the performance measure has been exceeded, implement a Contingency Plan, which may include:  Filling of minor cracks with appropriate material (e.g. soil or mulch) to avoid the creation of drainage channels.  Re-grading of isolated depressions or highpoints and revegetation.  Re-grading of slopes to minimise the potential for erosion.  Remediation of creek beds to minimise bank and headwater erosion.  Revegetation with monitoring in accordance with the MOP.  Additional monitoring (e.g. increase in monitoring frequency).  Offset in accordance with Condition 22, Schedule 4 of the Development Consent (DA 305-7-2003).



Biodiversity	Performance Indicator¹ Re	elevant Management and Contingency Measures				
Central Hunter Valley Eucalypt Forest and Woodland Ecological Community Minor cracking and ponding of the land surface or other impact. Negligible environmental consequences.	The performance indicator will be considered to have been exceeded if annual monitoring at flora monitoring sites or bird monitoring sites above Longwalls 17 to 20 indicate a statistically significant downward trend or change between monitoring periods not observed at analogue/reference sites.	Consider whether the performance measure has been exceeded.  If the performance measure has been exceeded, implement a Contingency Plan, which may include:  Filling of minor cracks with appropriate material (e.g. soil or mulch) to avoid the creation of drainage channels.  Re-grading of isolated depressions or highpoints and revegetation.  Re-grading of slopes to minimise the potential for erosion.  Remediation of creek beds to minimise bank and headwater erosion.  Revegetation with monitoring in accordance with the MOP.  Additional monitoring (e.g. increase in monitoring frequency).  Offset in accordance with Condition 22, Schedule 4 of the Development Consent (DA 305-7-2003).				
Warkworth Sands Woodland Community  Minor cracking and ponding of the land surface or other impact.  Negligible environmental consequences.	Underground Mine area and the South Bate On this basis, monitoring of environmental of indicators and measures relating to the Wal not considered necessary for the South Bat Extension Underground Mine. Monitoring relevant to the Warkworth Sands	Warkworth Sands Woodland Community is absent from the South Bates erground Mine area and the South Bates Extension Underground Mine area. his basis, monitoring of environmental consequences against performance ators and measures relating to the Warkworth Sands Woodland Community are considered necessary for the South Bates Underground Mine or the South Bates insion Underground Mine. It is to the Warkworth Sands Woodland Community will be addressed in the revisions of the BMP prior to any extraction under the Warkworth Sands				
White Box, Yellow Box, Blakely's Red Gum Woodland/Grassy White Box Woodland Community Minor cracking and ponding of the land surface or other impact.  Negligible environmental consequences.	The White Box, Yellow Box, Blakely's Red (Woodland Community is absent from the So South Bates Extension Underground Mine at On this basis, monitoring of environmental cindicators and measures relating to the Whit Woodland/Grassy White Box Woodland Cothe South Bates Underground Mine or the South Bates Underground Mine or the South Box Woodland Cothe South Bates Underground Mine or the South Box Woodland Cothe South Box Woodland Cothe South Box Woodland Cothe Box Woodland Cothe Box Woodland Cothe Box Woodland Cothe Box Woodland/Grassy White Box Woodland Cothe Box Woodland/Grassy White Box Woodland Cothe Box Woodland/Grassy White Box Woodland Cothe Box	buth Bates Underground Mine area and the area.  consequences against performance te Box, Yellow Box, Blakely's Red Gum munity are not considered necessary for South Bates Extension Underground Mine.  v Box, Blakely's Red Gum munity will be addressed in future under the White Box, Yellow Box, Blakely's				

Excludes impacts and consequences of mining operations that occurred prior to 28 Feb 2011, in accordance with Condition 22, Schedule 4 of DA305-7-2003.



# 6.0 Biodiversity Management Measures and Strategies

### **6.1 Management Measures for Management Domains**

#### 6.1.1 Remnant Woodland Enhancement Area A – E and Rail Loop Strategies

The RWEA strategies include the conservation and enhancement of areas of remnant woodland adjacent to Wollemi National Park and Warkworth Sands. Conservation and enhancement of these areas will strengthen the linkages to be developed between Wollemi National Park, existing remnant woodland and woodland rehabilitation areas.

The CAs have been registered pursuant to section 69F of the National Parks and Wildlife Act 1974. Where OEH has advised in writing that it is of the view that any such offset area or part of such an area should not be subject to a CA for a period of time, then WCPL shall by the same date cause to be registered against the land title(s) of the area/s a public positive covenant and/or restriction on the use of the land, in favour of the Secretary, requiring WCPL to implement and observe all obligations under the conditions of DA305-7-2003 in relation to the management of these areas. The CA or the public positive covenant and/or restriction on the use of land, as the case may be, shall remain in force in perpetuity in relation to the area.

The management measures for the RWEAs were agreed with OEH as part of the development of the CAs. These enhancement measures were developed on the basis of a habitat assessment of the RWEAs, with the outcomes of the baseline habitat assessment documented in the Annexures to the CAs.

#### 6.1.1.1 Conservation Agreements

Condition 41, Schedule 4 of DA305-7-2003 requires WCPL to enter into CAs for the RWEAs pursuant to section 69B of the *National Parks and Wildlife Act 1974*. WCPL has two CAs covering all offset areas listed in Table 16 (Condition 40, Schedule 4) of DA305-7-2003 with the exception of RWEA E. These areas are listed in **Table 12** and shown on **Figure 8**.

Once finalised, the CAs will be registered pursuant to section 69F of the *National Parks and Wildlife Act 1974*. Where OEH has advised in writing that it is of the view that any such offset area or part of such an area should not be subject to a CA for a period of time, then WCPL shall by the same date cause to be registered against the land title(s) of the area/s a public positive covenant and/or restriction on the use of the land, in favour of the Secretary, requiring WCPL to implement and observe all obligations under the conditions of DA305-7-2003 in relation to the management of these areas. The CA or the public positive covenant and/or restriction on the use of land, as the case may be, shall remain in force in perpetuity in relation to the area.

Conditions of the CAs relevant to this BMP are included in **Appendix A.** The outcomes of the CAs will be reported in the Annual Review (**Section 11.2**).

#### 6.1.1.2 Non Permitted Activities

The following activities are not permitted within the RWEAs unless provided for under the CA (see **Section 6.1.1.3**) or with prior written consent of the Chief Executive (OEH):

- The sowing or planting of trees, grasses or other plants;
- The introduction of any non-indigenous plants or non-indigenous fauna;
- The entry of domestic animals including pets (except for the Owner's domestic pets, and only if kept under control/on a leash) and domestic livestock;
- The use or application of fertilizers or pesticides;



- The use of trail bikes, four wheel drive vehicles or any other vehicle off any formed road (except for management purposes, research, firefighting and/or any emergency requirements);
- Any works, especially any revegetation work, or any development which has the
  potential to adversely impact on any of the Conservation Values;
- The removal of any biological or inorganic component of the RWEAs;
- Any works which will adversely affect the natural flows of water;
- Grazing of domestic livestock;
- Any act or omission that may harm any native fauna, native plants, their habitats, cultural heritage or geo-heritage in the RWEAs or the Conservation Values;
- The construction of any new road, access track, trail, building or internal fencing; and
- Subdivide the RWEAs.

#### 6.1.1.3 Permitted Activities

WCPL will not undertake any mining operations (except approved underground mining operations) or other activities within RWEAs, other than:

- Activities approved in this BMP;
- Environmental management, environmental monitoring or other monitoring required by DA305-7-2003 or under an approved management plan or monitoring program; and
- Rehabilitation activities under an approved Extraction Plan (see Section 6.1.4).

#### 6.1.1.3.1 Control of Pests and Non-Indigenous Fauna

WCPL have implemented a pest control program in the RWEAs and adjacent grazing land to control the occurrence of pests. Depending upon annual requirements the pest control program may consist of the following:

- Monitoring:
  - o observations and/or hearing calls
  - the use of standard remote infra-red camera traps
  - the use of non-poisoned "bait stations"
  - scat counts
  - other quantitative techniques which can be designed in discussion with OEH or Local Land Services (LLS)
- Controls:
  - shooting
  - o trapping
  - use of poisonous baits consistent with advice from OEH and LLS.



All control methods must be identified as 'humane' as defined in the NSW Codes of Practice and Standard Operating Procedures for Humane Pest Vertebrate Control (Control Capture and Destruction of Feral Animals in Australia) as developed by the NSW Department of Primary Industries.

Additionally WCPL will participate in community pest animal control programs, and encourage neighbours to implement pest animal control programs.

## 6.1.1.3.2 Fencing, Tracks and Trails

Uncontrolled stock access to woodland vegetation can limit the regeneration of plants and reduce middle and understorey vegetation. The perimeters of the RWEAs are fenced to exclude livestock which will allow the natural regeneration of native flora species. WCPL will:

- Maintain all existing fences within the RWEAs;
- Maintain existing access tracks in the RWEAs to a maximum width of 2m;
- Maintain existing access trails in the RWEAs to a maximum width of 4m with 1m either side permissible for clearing; and
- Construction of any new internal fence, access track or trail only with prior written approval from OEH or DP&E (excluding cases of emergency, e.g. bushfire risk/control).

#### 6.1.1.3.3 Bushfire Management

A detailed Bushfire Management Plan has been developed in consultation with the NSW Rural Fire Service (RFS) to specifically address bushfire management issues across WCPL landholdings, including the identification of assets, assessment of fire risk and identification of management strategies to reduce the risk of fire to people and property.

A bushfire risk analyses has been undertaken for the RWEAs. Suitable fire access tracks are maintained within/around the RWEAs. The standard protocols outlined in the Bushfire Management Plan will be followed in the event of a bushfire, including contacting the NSW RFS regarding all fires at the Mine.

Fire management activities that are permitted in the RWEAs include:

Using fire hazard reduction burns and controlled burning which take into account the
recommended fire intervals given in the Bush Fire Environmental Assessment Code
for New South Wales (Rural Fire Service February 2006) and the guidelines
contained in the Threatened Species Hazard Reduction Lists for the Bush Fire
Environmental Assessment Code or equivalent replacements.

Current recommendations are:

- In the Warkworth Sands Woodland in the Sydney Basin Bioregion EEC, no fire more than once every 10 years and no slashing, trittering or tree removal relating to mechanical forms of hazard reduction.
- o In general, at least 50% of the EEC/CEEC within each LGA must exist in a state that has been burnt less frequently than the minimum fire interval.
- Both live and dead trees with hollows should be protected from burning to preserve nesting habitat for hollow dwelling animals.



- Lighting a fire, or causing a fire to be lit on the RWEA if it complies with the NSW Rural Fires Act 1997, and:
  - The lighting of the fire is for the purposes of controlled burning and is carried out in accordance with any fire guidelines for controlled burning as provided for in Annexure C to the CA; or
  - The lighting of the fire is a necessary component of bush fire hazard reduction work carried out in accordance with a notice served on the Owner under the NSW Rural Fires Act 1997 or other applicable legislation; or
  - Life or property is in immediate threat by bush fire and the lighting of the fire is reasonably necessary to protect life or property; or
  - The fire is a camp fire, subject to the compliance with the NSW Rural Fires Act 1997. or
  - The Chief-Executive (OEH) gives prior written consent to the lighting of the fire

WCPL will also implement one hazard reduction burn during low risk fire season in consultation with NSW Rural Fire Services. This burn must take into account the recommended fire intervals given in the *Bush Fire Environmental Assessment Code for New South Wales* (Rural Fire Service February 2006) and the guidelines contained in the *Threatened Species Hazard Reduction Lists for the Bush Fire Environmental Assessment Code* or equivalent replacements.

In the case of bushfire emergency and under the direction of the NSW RFS, emergency isolated clearing of vegetation may be required and undertaken within RWEAs.

### 6.1.1.3.4 Use of Timber

WCPL may harvest fallen non-hollow wood in amounts necessary for heating WCPL's dwellings on the Land and camp fires on the Conservation Area and for fencing the Conservation Area.

## 6.1.1.3.5 Threatened Species

WCPL is permitted to:

- Implement any measures included in recovery plans for any threatened species, population or ecological communities which are or may be found in the RWEAs; and
- Implement other specific management advice from OEH for any threatened species, populations or ecological communities which are or may be found in the RWEAs.

In addition to the above WCPL must follow current best practice advice regarding the management of threatened species when carrying out any activities within the Conservation area as advised. This advice may be provided by OEH, LLS or subsequent NSW authority.

#### 6.1.1.3.6 Restoration of Indigenous Vegetation

WCPL may restore native vegetation in the RWEAs using a preferred method of encouraging and retaining natural regeneration. Preferred methods include:

- Bush regeneration
- brush mulching; and/or
- direct seeding.



WCPL will undertake all revegetation using indigenous plants to maintain the vegetation structure in keeping with the identified vegetation community, using species produced from material sourced locally and without fertilisers, where the ability to regenerate naturally within a reasonable time frame has been lost, or to prevent soil erosion.

#### 6.1.1.3.7 Seed Collection

Collection of seed is permitted within the RWEAs provided it is for non-commercial use in accordance with the Guidelines and Codes of Practice as given in the Florabank guidelines (http://www.florabank.org.au), and the following limitations and permissions:

- Collect seed in the RWEAs only if seed of the particular species and genotype is not available elsewhere, or if the seed collected is intended for seedlings that will be planted within the RWEAs or adjacent to the RWEAs;
- Seeds may be collected from within endangered ecological communities;
- Seeds may not be collected from species individually listed in Schedules 1, 1A or 2 to the TSC Act without prior written approval from the Chief-Executive (OEH), or under a licence granted under section 132C of the NPW Act or section 91 of the TSC Act;
- Seeds may be collected from any protected species listed in Schedule 13 to the NPW Act; and
- Seeds may be collected from any other native species.

### 6.1.1.3.8 Approved Surface Disturbance

WCPL may undertake surface disturbance associated with underground mining within RWEA A - E only (up to 12.6 ha) including but not limited to surface gas drainage, exploration, dewatering boreholes and associated access tracks approved under the EP&A Act to be undertaken in areas to be determined in consultation with OEH and the Secretary of the Department of Planning and Environment, consistent with the requirements of this BMP.

In 2019, approximately 0.072 ha 0.09 ha of Grey Box-Slaty Box Woodland re-growth will be disturbed for exploration drilling of Gas18\_6 in RWEA B (refer to **Figure 10**), which will allow for the collection of further information on the gas content in the approved South Wambo Underground Mine areas. The site was cleared for exploration in approximately 2006, however the exploration did not proceed and regeneration has progressed since this time.

The site for Gas18\_6 was selected by WCPL in an area of previous disturbance to minimise the impacts of exploration activities in the RWEAs.

Existing access tracks will be utilised and no clearing will be required to access to Gas18\_6. Trimming of overhanging branches will be necessary to enable access by the drill rig. Part of the access track is located within Spotted Gum – Narrow-leaved Ironbark – Grey Box Woodland. Approximately 200 regenerated saplings which have established on the access track (<2 m high) will be removed for the exploration activity.

Gas18\_6 has been identified as a suitable location for future mine dewatering. The BMP will be updated as required if dewatering proceeds.



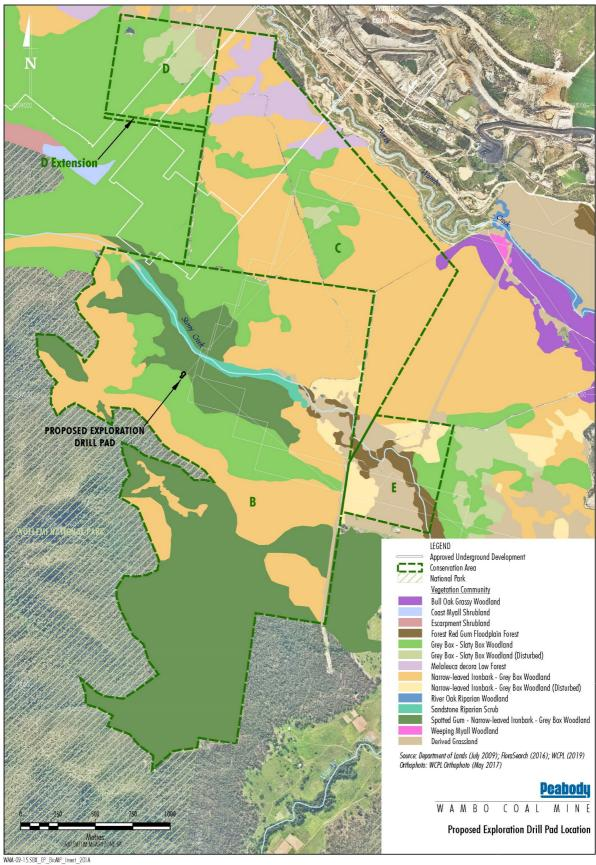


Figure 10: Proposed Exploration Drill Pad Location



If required WCPL will review and revise the BMP to include the following:

- Strategies to avoid clearing of Warkworth Sands Endangered Ecological Community and minimise the extent of clearing in other ecological communities for gas drainage infrastructure in the RWEAs prior to development of any gas drainage infrastructure in the RWEAs; and/or
- Strategies for the minimisation of impacts of exploration activity in the RWEAs, prior to any further disturbance for exploration activities in the RWEAs following June 2017 (i.e. in addition to Gas18\_6).

In accordance with Condition 1 of EPBC 2003/1138, WCPL will not undertake any clearance within RWEA A without the approval of the Commonwealth Minister for the Environment.

## 6.1.1.3.9 Thinning of Indigenous Vegetation

Thinning of regenerating indigenous species is permitted (with prior written approval from the Chief-Executive (OEH)), if the species is altering the structure of the vegetation in the RWEA and/or reducing the Conservation Values.

#### 6.1.1.3.10 Cultural Heritage

Recording and management of any newly identified Aboriginal Objects within the RWEAs will be undertaken in consultation with OEH (and the Aboriginal community where applicable).

#### 6.1.1.3.11 Visitation and Research

Visitation, research and community use is permitted in the RWEAs provided it does not adversely impact on the Conservation Values. Research projects will be discussed with OEH before being carried out.

### **6.1.1.3.12 Development**

Carrying out any development as described in the Conservation Agreement and maintaining development (including existing fire trails, access trails and infrastructure), with the following conditions:

- Clear a corridor not greater than 3 metres wide during construction or for maintenance for the installation of fences or other agreed rural structures;
- Construct and maintain fences to ensure they are stock proof;
- Move fallen timber and any other obstructions to maintain access;
- Undertake underground mining beneath the RWEA within CL 743 and ML 1594;
- Where clearing is necessary, undertake all works in a manner that minimises disturbance to soil and hydrological characteristics; and
- Remove old fences and close unwanted tracks within the RWEAs and facilitate restoration of native vegetation by allowing natural regeneration.



### 6.1.2 Open Cut Woodland Rehabilitation Areas

As per the approved Mining Operations Plan, WCPL will rehabilitate identified open cut mining areas in compliance with the Mixed Pasture/Woodland (Domain D) and Woodland Corridor (Domain E) rehabilitation objectives. These rehabilitation objectives are consistent with the establishment of appropriate PCTs across rehabilitation areas, given the post mining landscape and surrounding vegetation. PCTs considered most appropriate for the establishment of woodland vegetation within rehabilitation areas at the Mine are:

- PCT 1603: Narrow-leaved Ironbark Bull Oak Grey Box shrub grass open forest of the central and lower Hunter;
- PCT 1604: Narrow-leaved Ironbark Grey Box Spotted Gum shrub grass woodland of the central and lower Hunter; and
- PCT 1176: Slaty Box Grey Gum shrubby woodland on footslopes of the upper Hunter Valley, Sydney Basin Bioregion.

Management measures that will be implemented within these Domains to improve biodiversity values are discussed below.

#### 6.1.2.1 Woodland Corridor Revegetation

Rehabilitation initiatives will aim to increase the continuity of vegetation in the region through the establishment of woodland corridors. Accordingly, the rehabilitation program has been designed to establish linkages between the rehabilitation areas, existing remnant vegetation and Wollemi National Park.

Revegetation of woodland areas includes the use of endemic plant species which are characteristic of the vegetation communities to be disturbed within the open cut operations area. Where possible, seed collection and propagation activities will contribute to revegetation associated with the rehabilitation of WCPL disturbance areas.

Provisional revegetation species lists are presented in **Appendix G**. **Table 21** below provides an indication of the flora species (from **Appendix G**) that are present within each of the three PCTs mentioned above.



Table 21: Flora Species (from Appendix G) that are present in PCTs

PCT	Flora Species Present
1603: Narrow-leaved Ironbark - Bull Oak - Grey Box shrub - grass open forest of the central and lower Hunter	<ul> <li>Eucalyptus crebra</li> <li>Eucalyptus moluccana</li> <li>Allocasuarina luehmannii</li> <li>Cymbopogon refractus</li> <li>Lomandra multiflora</li> <li>Note: Aristida ramosa found in PCT, species list contains Aristida vagans which is</li> </ul>
1604: Narrow-leaved Ironbark - Grey Box - Spotted Gum shrub - grass woodland of the central and lower Hunter	considered equivalent.  • Eucalyptus crebra  • Eucalyptus moluccana  • Corymbia maculata  • Cymbopogon refractus  • Lomandra multiflora  • Austrodanthonia sp.
1176: Slaty Box - Grey Gum shrubby woodland on footslopes of the upper Hunter Valley, Sydney Basin Bioregion	Note: Aristida ramosa found in PCT, species list contains Aristida vagans which is considered equivalent.  • Eucalyptus dawsonii • Eucalyptus punctata • Eucalyptus moluccana • Eucalyptus crebra • Eucalyptus fibrosa • Brachychiton populneus • Allocasuarina luehmannii • Cymbopogon refractus • Lomandra multiflora  Note: Aristida ramosa found in PCT, species list contains Aristida vagans which is considered equivalent. A number of Acacia species present in this PCT include Acacia doratoxylon, A. linearifolia and A. salicina. A. Filicifolia, A. implexa, A. decora and A. decurrens are present within the species list and whilst not

#### 6.1.2.2 Grazing and Stock Management

Domestic stock may be introduced to rehabilitation area dependent on future monitoring results showing achievement of relevant completion criteria. In this instance ongoing monitoring and management will occur to ensure sustainable grazing practices are implemented.

#### 6.1.2.3 Habitat Augmentation

Habitat augmentation involves the establishment of habitat structures within Management Domains. This includes the relocation of surplus trees and rock removed from the Mine footprint for relocation as habitat structures within the Management Domains.

Procedures and recording requirements will be developed for the re-establishment of logs and rock within Management Domains.

### 6.1.2.4 Assisted Natural Regeneration

Natural regeneration is reliant upon seedlings germinating from seed naturally distributed from existing remnant vegetation. This approach will be utilised in areas where there is a viable seed bank of native species is present within the topsoil of cleared areas.



#### 6.1.2.5 Direct Seeding

Direct seeding will be utilised on freshly shaped or existing rehabilitation areas that are not believed to have an adequate natural seed bank within disturbed topsoil to meet LFA completion criteria.

Application of seed by hand or machinery will follow preparation of the surface which may consist of scarification and ameliorates to allow successful establishment of applied seed.

#### 6.1.2.6 Tubestock Planting

Tubestock planting will be utilised where it is considered natural regeneration of native species is unlikely to occur in a timely manner. This will be determined on a case by case basis. Species composition and rates for tubestock planting will be reflective of the adjacent and pre-clearing vegetation community type with seedlings propagated from local provenance seed stock where possible.

#### 6.1.3 North Wambo Creek Diversion Area

The North Wambo Creek Diversion (NWCD) was constructed in accordance with the approved North Wambo Creek Diversion Plan (WCPL, 2013). Ongoing management of the NWCD will be consistent with the Domain 7 management actions and objectives as outlined in the MOP.

The North Wambo Creek Diversion Plan also includes detailed management measures for the NWCD. Monitoring of riparian vegetation and creek bed stability along the NWCD is detailed in **Section 7.2.3.** 

### 6.1.4 Buffer/Grazing Areas

Aside from ongoing weed and pest management and maintenance of fencing, no active management is proposed in buffer/grazing areas.

## **6.2 Subsidence Management**

FloraSearch (2015a) recorded one endangered ecological community (EEC) listed under the NSW *Threatened Species Conservation Act, 1995* in the South Bates Underground Mine area, namely the Central Hunter Grey Box – Ironbark Woodland in the New South Wales North Coast and Sydney Basin Bioregions EEC.

FloraSearch (2017) recorded one critically endangered ecological community (CEEC) listed under the EPBC Act (Central Hunter Valley Eucalypt Forest and Woodland) and two endangered ecological communities (EECs) listed under the TSC Act (Central Hunter Grey Box – Ironbark Woodland in the New South Wales North Coast and Sydney Basin Bioregions and the Hunter Lowland Redgum Forest in the Sydney Basin and New South Wales North Coast Bioregions) above the South Bates Extension Underground Mine.



The impacts of subsidence monitoring within the RWEAs and along the Wollemi National Park Cliff line will be undertaken as part of the annual fauna and flora monitoring program as detailed in **Section 7.0**. Identified impacts will be assessed as detailed in **Section 5.4**. Measures to manage identified impacts may consist of:

- Species, Populations or Communities (including the Central Hunter Valley Eucalypt Forest and Woodland Community):
  - Filling of minor cracks with appropriate material (e.g. soil or mulch) to avoid the creation of drainage channels.
  - o Re-grading of isolated depressions or highpoints and revegetation.
  - o Re-grading of slopes to minimise the potential for erosion.
  - Remediation of creek beds to minimise bank and headwater erosion.
  - Revegetation with monitoring in accordance with Section 4.1 of the BMP.
  - Additional monitoring (e.g. increase in monitoring frequency).
  - o Offset in accordance with Condition 22, Schedule 4 of the Development Consent (DA 305-7-2003).

### Wollemi National Park:

- Implementation of erosion and sediment control measures and stabilisation techniques.
- Scaling/dislodgement/removal of remaining loose rock.
- o Measures to improve the aesthetic values if cliff instability occurs (e.g. planting of endemic native vegetation at the base of the escarpment).
- o Additional monitoring (e.g. increase in monitoring frequency).
- Consideration of changes to longwall extraction geometry in consultation with relevant regulatory authorities.
- o Offset in accordance with Condition 22, Schedule 4 of the Development Consent (DA 305-7-2003).

### 6.3 General Land Management Strategies

WCPL will implement a range of management actions throughout the various Management Domains. WCPL has identified those actions as being required and likely to be effective using risk management principles and with consideration to the practicality of implementing such actions.

#### 6.3.1 Fencing, Gates and Signage

Boundary fence integrity will be inspected quarterly and maintained during all management periods to exclude livestock and unauthorised human access from applicable areas.

New fencing erected within or on the boundary (including repairs to existing fence lines where required) of the RWEAs will use post and two or three strand non-barbed (plain) wire only. If required boundary fences to these areas may use a top barbed wire (or electric fencing) to protect the fence from neighbouring grazing cattle.

In order to reduce the risk of injury to native fauna, existing fencing within the boundaries of the Domains will be removed in areas where it is providing no benefit to revegetation outcomes.



### 6.3.2 Seed Collection and Propagation

WCPL has implemented a native seed collection and propagation program, to ensure that the genetic integrity, structure and composition of local vegetation types are maintained.

The collection of locally sourced native seed will be carried out annually by a licensed provider with the Florabank guidelines (Florabank 1999 and 2000) used to guide the seed collection process.

The seed collection program will take into account seasonality of seed availability and the specific target seed lists required to establish the various vegetation classes onsite.

#### 6.3.2.1 Progressive Rehabilitation

Rehabilitation of the mine waste rock emplacements and other areas of disturbance will be conducted progressively over the life of the mine and will be scheduled to minimise the disturbed area at any point in time.

Revegetation of open cut mining disturbed areas will be undertaken in accordance with the approved WCPL MOP (2015-2020).

#### 6.3.2.2 Weed Management

WCPL's weed management program will involve six monthly inspections of the RWEAs and Revegetation Areas. In addition to this, an annual routine weed management program will be implemented whereby herbaceous weed species are treated to prevent further spread. Treatment of all weeds will be undertaken by suitably qualified and experienced personnel.

### 6.3.2.3 Vertebrate Pest Management

A variety of vertebrate pest species have been identified within WCPLs RWEA and rehabilitation areas. These have primarily consisted of feral pigs, rabbits, foxes and dogs.

The WCPL operated pest control program, as detailed in **Section 6.1.1.3.1** is complemented by a year round WCPL agister-managed pest control program. The agister-managed program primarily targets feral pigs on grazing and buffer lands surrounding WCPLs open cut mine site.

The agister-managed program utilises WCPL-owned night vision cameras to monitor the movement of pet species. Humane trapping and shooting practices are employed to capture and euthanize targeted feral species.

### **6.3.3 Waste Management**

Routine inspections of the RWEAs and Revegetation Areas will include monitoring of potential waste management issues, including illegal dumping of waste, and removal of waste if/when required. All waste removed from these areas will be managed in accordance with WCPL's Waste Management Plan.

#### 6.3.4 Erosion, Sedimentation and Soil Management

Routine inspections of the RWEAs and Revegetation Areas will include monitoring of potential erosion, sedimentation and soil management issues. All erosion and sediment control works will be carried out in accordance with WCPL's Erosion and Sediment Control Plan.

#### 6.3.5 Nest Boxes

In response to recommendations made in the 2015 Independent Environmental Audit (Umwelt 2015), 50 nest boxes were installed at five locations across the Mine site in December 2018 (**Figure 11**). Details of the nest boxes installed (including target species) are provided in **Table 22**.






Figure 11: Nest Box Locations



**Table 22: Nest Box Details** 

	D		Table 22. Nest E					
Location	Box ID	Target Species	Tree Species	Height (m)	Aspect	Northing	Easting	
	1	Glider	Slaty Gum	3.5	NW	6394218	307696	
Q1	2	Small Parrot	Slaty Gum	3.5	W	6394231	307730	
	3	Small Parrot	Slaty Gum	3.5	SE	6394292	307785	
	4	Glider	Ironbark	4	NW	6394328	307746	
01	5	Microchiropteran Bat	Slaty Gum	4.5	S	6394277	307747	
QT	6	Microchiropteran Bat	Slaty Gum	5	N	6394217	307720	
	7	Galah	Slaty Gum	5	W	6394189	307726	
	8	Galah	Slaty Gum	4	NW	6394298	307752	
	9	Pygmy Possum	Ironbark	3	S	6394312	307822	
	10	Pygmy Possum	Slaty Gum	3	SW	6394195	307769	
	11	Small Parrot	Ironbark	3.5	NW	6393256	308564	
	12	Small Parrot	Ironbark	3.5	W	6393198	308596	
	13	Glider	Grey Box	3	Е	6393262	308624	
	14	Microchiropteran Bat	Ironbark	5	S	6393229	308601	
Q2	15	Microchiropteran Bat	Ironbark	5.5	W	6393278	308664	
QZ	16	Pygmy Possum	Grey Box	3	S	6393244	308689	
	17	Galah	Ironbark	5	W	6393205	308574	
	18	Pygmy Possum	Ironbark	3	W	6393204	308625	
	19	Galah	Ironbark	5.5	W	6393218	308640	
	20	Glider	Grey Box	3	Е	6393279	308587	
	21	Pygmy Possum	Ironbark	3	SW	6392720.144	308929.7535	
	22	Pygmy Possum	Ironbark	3	SW	6392677.618	308927.5625	
	23	Microchiropteran Bat	Ironbark	5	NW	6392628.078	308900.8082	
	24	Small Parrot	Ironbark	4.5	W	6392604.319	308870.7431	
Q3	25	Microchiropteran Bat	Ironbark	4.5	W	6392641.138	308928.2609	
QS	26	Glider	Ironbark	3.5	N	6392611.84	308852.1932	
	27	Glider	Ironbark	3.5	W	6392656.146	308831.53	
	28	Galah	Ironbark	5.5	W	6392690.699	308840.259	
	29	Galah	Ironbark	5	SW	6392727.757	308933.458	
	30	Small Parrot	Ironbark	5	S	6392717.479	308894.8705	
	31	Galah	Ironbark	5	NW	6392063.864	308729.8169	
	32	Galah	Ironbark	5	W	6392097.766	308675.6424	
	33	Pygmy Possum	Ironbark	3	W	6392077.009	308686.4636	
	34	Pygmy Possum	Grey Box	3	Е	6392126.496	308664.1049	
Q4	35	Small Parrot	Grey Box	4	SW	6392041.922	308632.579	
Q4	36	Small Parrot	Ironbark	4.5	Е	6392020.609	308735.9045	
	37	Microchiropteran Bat	Ironbark	5.5	W	6392018.259	308653.7852	
	38	Microchiropteran Bat	Ironbark	3	W	6392060.005	308702.0957	
	39	Glider	Spotted Gum	4	SW	6392024.782	308629.5272	
	40	Glider	Spotted Gum	4	NW	6392067.371	308629.2738	
	41	Microchiropteran Bat	Spotted Gum	5	Е	6390496.043	308641.5764	
	42	Microchiropteran Bat	Spotted Gum	5	SW	6390494.126	308587.9093	
	43	Galah	Grey Box	4	W	6390459.316	308571.5837	
	44	Galah	Spotted Gum	5	W	6390503.947	308602.5551	
OF	45	Pygmy Possum	Spotted Gum	3	W	6390438.016	308629.2639	
Q5	46	Pygmy Possum	Grey Box	3	SW	6390499.095	308684.988	
	47	Glider	Ironbark	3	SW	6390524.537	308617.7454	
	48	Glider	Spotted Gum	4.5	SW	6390493.483	308658.4315	
	49	Small Parrot	Ironbark	4	W	6390440.739	308609.3075	
	50	Small Parrot	Spotted Gum	5	W	6390478.191	308734.3984	



### 6.4 Three Year Management Schedule

WCPL have developed a detailed three year management schedule which aligns to the requirements of WCPL's Conservation Agreements for the RWEAs. The three year management schedule includes management strategies for weed and pest control, fire hazard reduction burns, vehicle access, fencing and annual reporting on the monitoring program. This schedule is included in **Appendix F.** 

### 6.5 Management Protocols

#### **6.5.1 Surface Disturbance Permit**

WCPL has implemented a Surface Disturbance Permit (SDP) procedure and checklist. The SDP is implemented and approved by WCPL's Environmental Department prior to any land disturbance activities on undisturbed or rehabilitated land taking place. The SDP applies to WCPL owned land, mining leases and privately owned land where an agreement with the landowner is in place

The SDP aims to identify and manage any environmental restraints such as cultural heritage sites, flora and fauna communities, surface drainage, threatened species and permitting required prior to disturbance. Example of management measures are:

- Erosion and sediment controls
- Cultural heritage salvage
- Disturbance delineation
- Timing of activities

Approved surface disturbance activities are summarised in **Section 1.5**.

The SDP procedure is an internal WCPL procedure that has not been reviewed by DPE. WCPL manages the SDP procedure in accordance with this BMP and generally in accordance with the activities approved by the Development Consent (DA 305-7-2003).

The SDP has been attached as Appendix H.

#### **6.5.2 Vegetation Clearance Protocol**

A Vegetation Clearance Protocol (VCP) has been developed to minimise impacts on both non-threatened and threatened flora and fauna (as listed under the TSC Act or the EPBC Act). The VCP is applicable across all WCPL managed land. The key components of the VCP are:

- Pre-clearance surveys
- Fauna management strategies
- Seed Collection
- Vegetation Clearance
- Salvage and re-use of materials

Procedures in relation to the salvage of Aboriginal sites prior to vegetation clearance are detailed in the Wambo Development Project – Aboriginal Heritage Research Design and Study Plan (incorporating Salvage Programme) (Navin Officer Heritage Consultants, 2005).



An updated VCP, which meets the requirements of DA305-7-2003 and DA177-8-2004, is included as **Appendix J.** 

## **6.5.3 Threatened Species Management Protocol**

A Threatened Species Management Protocol (TSMP) has been developed to facilitate implementation of threatened species management strategies to minimise the potential impacts on threatened flora and fauna species. The key components of the TSMP are:

- Site observations/surveys
- Threatened species management strategies
- RWEAs restrictions
- Threat abatement
- Capture and release
- Relocation
- Provision of habitat resources

An updated TSMP, which meets the requirements of DA305-7-2003 and DA177-8-2004, is included as **Appendix K**.

### 6.6 Inspections

Quarterly inspections of Domains will be undertaken by an Environmental Representative in accordance with the 3 Year Management Schedule (**Appendix F**). These inspections will identify potential fencing, access track, weed and pest management and maintenance requirements. Records of inspections will be maintained by the Environmental Representative and actions will be assigned to relevant personnel as required.

Monthly inspections will be undertaken for Rehabilitation Areas in accordance with the MOP.



# 7.0 Biodiversity Monitoring Program

# 7.1 Monitoring Methodologies

### 7.1.1 Landscape Function Analysis

The LFA component of the WCPL monitoring program focuses on monitoring and providing quantitative assessment of the success of newly rehabilitated landscape establishment. Two separate assessments consisting of a varieties of measured site attributes make contribute to LFA as provided in Tongway and Hindley (2004), these are:

- Landscape Organisation Index (LOI)
- Soil Surface Assessment

Landscape Organisation Index is the initial LFA data acquisition step and collects information at the hill slope scale. It relates to the proportion of the transect occupied by patches of landscape elements that are relatively permanent and provide stable, resource accumulating structures, such as grassy tussocks and other ground cover, leaf litter and logs. LOI can vary from 0.0 (a totally bare site) to 1.0 (a site totally covered by vegetation).

Soil Surface Assessment results provide an index on stability, infiltration and nutrient cycling for all patch and inter-patch types for the whole of landscape (transect). The combined score from each patch type provides a stability, infiltration and nutrient cycling index.

Eleven Soil Surface Condition Indicators (SSCIs) (**Table 23**), each focusing on specific biological and/or physical processes, are used to develop three LFA indices: Stability Index (SI), Soil Infiltration (INFI) and Nutrient Cycling (NI).

**Table 23: Soil Surface Condition Indicators** 

		Relevant LFA Index		
SSCI	Description	SI	INFI	NI
Soil Cover	Percentage cover of perennial vegetation to a height of 0.5 m. plus rocks > 2 cm and woody material > 1 cm in diameter or other long-lived, immoveable objects.	Х		
Perennial Vegetation Cover	Percentage perennial vegetation cover.		Х	Х
Litter Cover	Percentage cover of annual grasses and ephemeral herbage (both standing and detached) as well as detached leaves, stems, twigs, fruit, dung, etc.	Х	х	Х
Cryptogam Cover	Percentage cover of algae, fungi, lichens, mosses, liverworts and fruiting bodies of mycorrhizas.	Х		Х
Crust Brokenness	Categorises soil crusts from 0-4 where 0 refers to 'no crust present' and 4 refers to an 'intact and smooth' soil crust.	Х		
Erosion Type and Severity	Categorises the aerial extent and severity of various erosion types from 'Insignificant' to 'Severe'.	Х		
Deposited Materials	Categorises the extent and depth of deposited alluvial material.			
Surface Roughness	Categorises the depth of surface depressions from 'smooth' to 'deep depressions'.	Х	Х	Х
Surface Resistance to Disturbance	Categorises the soils capacity to resist disturbance based on the soils 'hardness' or 'brittleness'.	Х	х	
Slake Test	Categorises the soils stability when exposed to water.		Х	
Soil Texture	Categorises the soils water infiltration capacity from 'very slow' to 'high'.		Х	



### 7.1.2 Biometric Vegetation Assessment

The BioMetric method (Gibbons et al 2009) is proposed as the model for determining meaningful, quantitative, biodiversity focused Completion Criteria. BioMetric, a NSW Government endorsed biodiversity assessment method (developed for the NSW BioBanking Assessment Methodology), provides a useful decision making framework founded on a standardised repeatable measurement method readily applicable to a monitoring program.

Management measures can be performance tested through the BioMetric process, thereby providing an appropriate evidence-based mechanism for optimising future management decisions. Evidence-based adjustments made to a predefined management regime are central to maximising the likelihood of a successful outcome.

BioMetric is a quantitative method developed to comparatively assess the condition of vegetation and habitat values of native vegetation against pre-defined benchmarks (i.e. pre European settlement). Vegetation and habitat condition is quantitatively evaluated by ten readily measurable 'site attributes' considered to reflect the relative health or level of disturbance of a specific vegetation class. These site attributes when measured against relative performance criteria provide meaningful ecological information used to inform management decisions. Site attributes measured in a BioMetric assessment are listed in **Table 24.** 

**Table 24: Biometric Site Attributes and Measurement Parameters** 

Site Attribute	Measurement parameter			
Native Plant Species Richness (NPS)	Number of native plant Species within 400 m <sup>2</sup> plot (count)			
Native Over-storey Cover (NOS)	Projected foliage cover above 10 m height along a 50 m transect (%) – measured every 5 m			
Native Mid-storey Cover (NMS)	Projected foliage cover between 1 and 10 m height along a 50 m transect (%) – measured every 5 m			
Native Ground Cover (grasses) (NGCG)	Cover below 1 m along a 50 m transect (%) – measured every metre			
Native Ground Cover (shrubs) (NGCS)	Cover below 1 m along a 50 m transect (%) – measured every metre			
Native Ground Cover (other) (NGCO)	Cover below 1 m along a 50 m transect (%) – measured every metre			
Exotic Plant Cover (EPC)	Cover along a 50 m transect (%) – measured every metre			
Over-storey Regeneration (OR) within vegetation zone	Overstorey canopy species <5 cm diameter at breast height (DBH) within a 1,000 m² plot (score 0 to 1)			
Number Of Trees With Hollows (HBT)	Number of trees containing hollows within a 1,000 m <sup>2</sup> plot (count)			
Total Length of Fallen Logs (FL)	Log length touching ground >10 cm diameter and >0.5 m in length within a 1,000 m <sup>2</sup> plot (metres)			

### **7.2 Monitoring Program**

A summary of WCPL's Biodiversity Monitoring Program is provided in **Table 25**. Monitoring locations are shown on **Figures 11-15**. Details on the monitoring program requirements and timing are provided in the following sections.

Implementation of the monitoring program is the responsibility of the Environmental Advisor (**Section 12.0**).



**Table 25: Biodiversity Monitoring Program** 

Monitoring Type	Area	Table 25: Biodiversity Mo	Monitoring Frequency and Timing	Details	
	RWEA A	V1-B1, V1-B2, V1-B3, V2-B1, V2-B2, V3-B1, V5-B1, V5-B2, V5-B3, V6-B1, V6-B2, V6-B3			
	RWEA B	V9-B1, V9-B2, V10-B1, V13-B1, V14-B1, V14-B2	Annually (Spring)	A number of permanent BioMetric quadrats have been established in the RWEAs and in rehabilitation areas to obtain quantitative data	
	RWEA C	V6-A1c, V6-B1c, V6-B2c, V11-B1, V11-B2		on plant species diversity and abundance and habitat values.	
	RWEA D	V10-A1, V10-B3		BioMetric data will be collected at each of the quadrat monitoring sites.	
Biometric	RWEA E	V14-A1			
	Rail Loop	V5-B4, V6-B4	1	Note: Biometric monitoring in the Woodland Rehabilitation Areas will be undertaken at the same time as the LFA monitoring in the Woodland Rehabilitation Areas	
	Reference Sites	V1-A1, V1-A2, V2-A1, V6-A3, V9-A1, V10-A2, V14-A1			
	Woodland Rehabilitation	3R, 4R, 6R & 8R			
LFA	Woodland Rehabilitation	3R, 4R, 6R & 8R		LFA consists of a number of permanent transects being established in areas of revegetation, along with corresponding transects in adjacent undisturbed areas to provide reference/ analogue sites. LFA transects are monitored annually either in autumn or spring following the commencement of revegetation	
	Pasture Rehabilitation	1R, 2R, 5R, 7R, 9R, 10R, 16R, 33R & 34R	Annually (Autumn or		
	NWCD	17R, 19R, 21R, 23R, 25R, 26R, 27R & 28R	Spring)		
	Wambo Creek	14R			
	RWEA A	BP1, BP2, BP3, BP4, BP5, BP6, BP17, BP18			
	RWEA B	BP7, BP8, BP9, BP10, BP11, BP12			
	RWEA C	BP13, BP14, BP16, BP19, BP20, BP21, BP22	Annually	Avifauna surveys are undertaken in spring each year, using sites established for the terrestrial fauna surveys.  Additional avifauna surveys are undertaken in winter (alternate years) to target the Swift Parrot ( <i>Lathamus discolor</i> ) and the Regent Honeyeater ( <i>Xanthomyza phrygia</i> ).	
Birds	RWEA D	BP25, BP26	(Spring) Alternate		
240	Rail Loop	BP23, BP24	Years		
	Reference Sites	BP15	(Winter)		
	Woodland Rehabilitation	-		-3	
Riparian Vegetation	North Wambo Creek (Diversion)	8A, 9A, 10A, 11A, 12A, 13A, 14A, 15A	Annually	Rapid Appraisal of Riparian Condition (RARC) index is made up five sub-indices, each with a number of indicators:	
	South Wambo Creek	1B, 2B, 3B, 4B, 5B		<ul><li>Habitat continuity and extent</li><li>Vegetation cover and structure</li></ul>	



Monitoring Type	Area	Site	Monitoring Frequency and Timing	Details	
	Stony Creek	1C, 2C, 3C, 4C, 5C		<ul> <li>Dominance of natives versus exotics</li> <li>Standing dead trees, hollows, fallen logs and leaf litter</li> <li>Indicative features</li> <li>Visual assessment of the impact of erosion and subsidence will also be included as part of an ongoing photographic record.</li> </ul>	
	North Wambo Creek	1D, 2D, 3D, 12D	Every 5		
Freshwater	South Wambo	4D, 5D, 13D	years	Including assessment of SIGNAL A values. Water quality data to	
Macroinvertebrate Monitoring	Waterfall Creek	6D	(2016, 2021, 2026	(EC, pH and temperature) to be sourced from scheduled surface water monitoring.	
	Wollombi Brook	7D, 8D, 9D, 10D, 11D,	etc.)		
		A1 (SE bearing)			
	RWEA A	A2 (SSE bearing)	Annually	A photo is required to be taken at a number of photo monitoring points within the RWEAs every year. Photos must be taken from the exact location and bearing to allow subsequent comparison and assessment.	
		A3 (NE bearing)			
		A4 (NW bearing)			
	RWEA B	B1 (SW bearing)			
Photo Point		B2 (W bearing)			
Photo Point	RWEA C	C1 (NE bearing)			
		C2 (E bearing)			
	RWEA D	A D D1 (SW bearing)			
	RWEA E	E1 (E bearing)			
	Coal Terminal/Rail Loop	CT1 (NE bearing)			
		CT2 (W bearing)			
Creek Bed and Bank Stability	North Wambo Creek, South Wambo Creek and Stony Creek	Various Cross Sections	Annually	Bed and bank stability monitoring is undertaken by surveying consultants who undertake replicate surveys of the three creeks to measure areas of significant erosion and identify changes related to creek bed condition and water flow.	
Walk Through Assessment/	All RWEAs	NA	Annually	A walk through assessment will be undertaken during the monitoring event to record opportunistic sightings within the	



Monitoring Type	Area	Site	Monitoring Frequency and Timing	Details
Specific Enhancement Initiatives				<ul> <li>RWEAs including:</li> <li>Fire events or management;</li> <li>Weeds (including compiling a list of exotic species and recording new weed infestations including location and extent);</li> <li>Pest animals (species and location must be recorded, including evidence of pest animals such as burrows, scats or disturbance);</li> <li>Visitor impact and vehicle access (including evidence of any recent usage, and the presence of any new access tracks);</li> <li>Rubbish dumping;</li> <li>Natural regeneration of previously disturbed areas; and</li> <li>Sightings of threatened species.</li> </ul>
Visual Monitoring	All Rehabilitation Areas	NA	Annually	Visual monitoring of revegetation will be undertaken to ensure vegetation is establishing and to determine the need for any maintenance and/or contingency measures (such as the requirement for supplementary plantings, erosion control and weed and animal pest control). Visual assessments allow for the rapid application of remedial actions where necessary.
Subsidence Inspection	Areas overlying existing underground workings or proposed underground mining areas	Those areas identified as being affected by subsidence	Annually	Areas overlying existing underground workings or proposed underground mining areas are subject to annual subsidence monitoring inspections. These inspections:  Identify any isolated surface disturbances; Assess the level of disturbance to native vegetation and the condition of the vegetation (e.g. health and vigour of species and communities); and Assess any changes in drainage lines or watercourses (that may be attributable to subsidence).



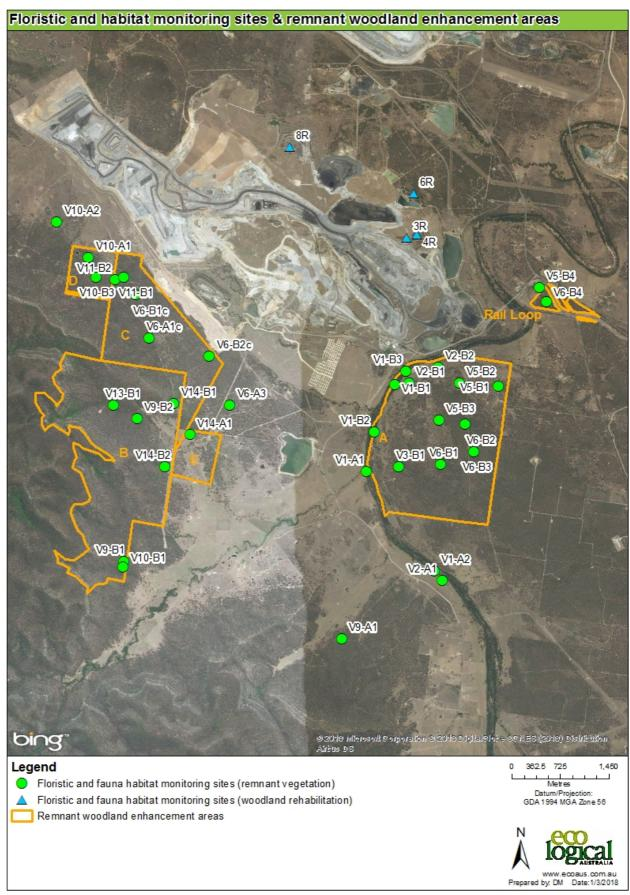


Figure 12: Floristic and Habitat Monitoring Sites






Figure 13: LFA Monitoring Locations



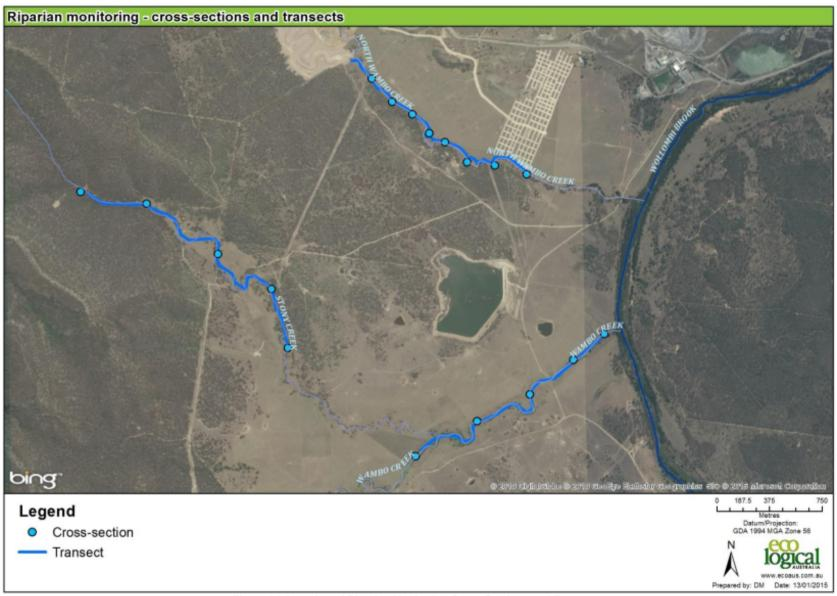


Figure 14: Location of Riparian Monitoring Cross-Sections and Transects



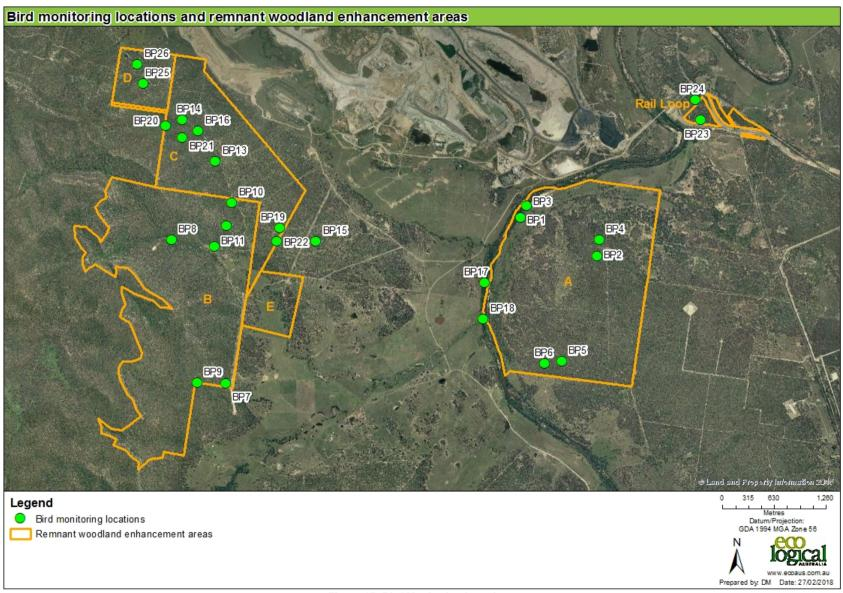


Figure 15: Bird Monitoring Locations



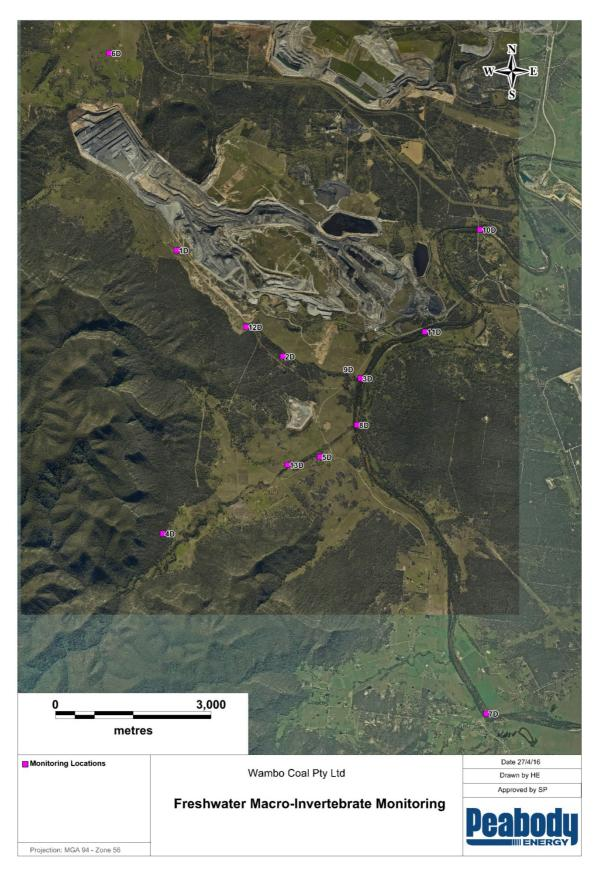


Figure 16: Freshwater Macroinvertebrate Monitoring



## **7.2.1 RWEAs**

Monitoring of biodiversity in the RWEAs will be undertaken in accordance with the requirements of the CAs and DA305-7-2003 (Schedule 4, Condition 48(b)). These requirements are summarised in **Table 26** and further detail provided in the following sections.

**Table 26: RWEA Monitoring Program Requirements** 

		Table 26. RWEA Monitoring Program Requirements	
Instrument	Monitoring Component	Monitoring Description	BMP Section
CAs	Photo	A photo is required to be taken at a number of photo monitoring points within the RWEAs. Photos must be taken from the exact location and bearing to allow subsequent comparison and assessment.	7.2.1.1
CAs	Walk Through Assessment	A walk through assessment must be undertaken to record opportunistic sightings within the RWEAs e.g. for weed and pest management etc	7.2.1.2
CAs	Quadrat (Biometric)	Quadrat data must be collected at floristic quadrat monitoring sites within the RWEAs. Results must be compared to baseline and benchmark quadrat data.	7.2.1.3
DA305-7- 2003	Flora	A number of permanent flora survey quadrats (of varying sizes to survey tree, shrubs and ground cover) should be established in woodland enhancement areas to obtain quantitative data on plant species diversity and abundance.	7.2.1.3
DA305-7- 2003	Habitat Complexity	Habitat complexity should be monitored using a number of permanent transects established within woodland enhancement areas. Habitat complexity parameters such as canopy cover, shrub cover, ground vegetation cover, the amount of litter, fallen logs and rocks should be surveyed.	7.2.1.3
DA305-7- 2003	Specific Enhancement Initiatives	Monitoring of specific enhancement initiatives (e.g. the provision of nesting/ roosting boxes, weed control or feral animal control).	7.2.1.4
DA305-7- 2003	Terrestrial Fauna	Terrestrial fauna surveys should be conducted to monitor the usage of enhancement areas by vertebrate fauna. Monitoring may include fauna species diversity and abundance or, alternatively, the use of indicator species to measure the effectiveness of enhancement measures.	7.2.1.5
DA305-7- 2003	Aquatic Fauna	Freshwater macro-invertebrate monitoring, including an assessment of SIGNAL A values and water quality (e.g. temperature, pH, and salinity).	7.2.1.5

In compliance with the CAs a qualified ecologist will be engaged to undertake the monitoring in the RWEAs each year. A monitoring report on the RWEAs will be produced by WCPL's ecologist each year and submitted to the Chief-Executive (OEH) within 14 days of it being received by WCPL (**Section 11.3**).

## 7.2.1.1 Photo Monitoring

Photo monitoring points have been established in each of the RWEAs (**Table 27** and **Appendix D**). A photo will be taken at each photo point (exact location and bearing) annually during each monitoring event, to allow subsequent comparison and assessment. Baseline photographs are provided in **Appendix E**.



Table 27: CA Monitoring Photo Point Locations (Oct 2014)

	Table 27: CA Monitoring Photo Point Locations (Oct 2014)					
RWEA	Photo Point	Easting	Northing	Bearing	Vegetation Community  Represented	
Wambo Coal	CT1	314587	6393774	NE	Narrow-leaf Ironbark / Grey Box / Bulloak / Honeymyrtle Forest	
Terminal	CT2	314556	6393925	W	Ironbark eucalypt dominated woodlands/forest	
	A1	312525	6392578	SE	River Red Gum Woodland	
RWEA A	A2	313850	6392523	SSE	Coast Banksia / Rough-barked Apple / Blakely's Red Gum Forest (Warkworth Sands Woodland EEC)	
	А3	312012	6391818	NE	River Oak / Rough-barked Apple Forest	
	A4	313004	6391327	NW	Narrow-leaf Ironbark / Grey Box / Bulloak / Honeymyrtle Forest	
RWEA B	B1	308525	6392151	SW	White Mahogany / Rough-barked Apple Forest	
RWEAD	B2	308274	6389887	W	Spotted Gum / Narrow-leaf Ironbark / Bulloak / Paperbark Forest	
RWEA C	C1	308272	6394148	NE	Narrow-leaf Ironbark / Grey Box / Bulloak / Honeymyrtle Forest	
RWEAC	C2	308254	6394144	E	Narrow-leaf Ironbark / Grey Box / Bulloak / Honeymyrtle Forest	
RWEA D	D1	307836	6394168	SW	Slaty Gum / Narrow-leaf Ironbark / Bulloak / Paperbark Forest	
RWEA E	E1	309235	6391793	E	Narrow-leaf Ironbark / Grey Box / Bulloak / Honeymyrtle Forest	

## 7.2.1.2 Walk Through Assessment

A walk through assessment will be undertaken during the monitoring event to record opportunistic sightings within the RWEAs including:

- Fire events or management;
- Weeds (including compiling a list of exotic species and recording new weed infestations including location and extent);
- Pest animals (species and location must be recorded, including evidence of pest animals such as burrows, scats or disturbance);
- Visitor impact and vehicle access (including evidence of any recent usage, and the presence of any new access tracks);
- Rubbish dumping;
- Natural regeneration of previously disturbed areas; and
- Sightings of threatened species.



## 7.2.1.3 Quadrat Monitoring (Biometric)

A number of permanent BioMetric quadrats have been established in the RWEAs and in rehabilitation areas to obtain quantitative data on plant species diversity and abundance and habitat values (**Figure 12**). BioMetric data will be collected at each of the quadrat monitoring sites listed in **Table 25**. Results will be compared to baseline and benchmark quadrat data (**Table 9** and **Table 10**) and reported in the Annual Review.

The Monitoring Data Sheet in **Appendix I** will be used to record the Biometric Monitoring Data.

## 7.2.1.4 Specific Enhancement Initiatives

The RWEA enhancement strategies (**Section 6.1**) are monitored for their effectiveness. These enhancement strategies include fencing, weed and pest control, and where necessary the provision of nesting/roosting boxes. This monitoring will be undertaken as part of the walk through assessment (**Section 7.2.1.2**).

## 7.2.1.5 Terrestrial Fauna

The monitoring of indicator species will be used to qualitatively validate BioMetric and LFA monitoring results (i.e. self-sustaining stable landforms and vegetation structure have been successfully recreated or reintroduced and are being inhabited or frequented by local fauna).

Avifauna (as an indicator species) will be monitored to assess the effectiveness of management measures in maintaining species richness and increase the relative abundance of woodland birds within Management Domains (except grazing). Systematic surveys at a selection of representative sites already established for Biometric monitoring will be utilised (**Table 25**).

Survey sites have been established in each major habitat type present within each RWEA (**Figure 15**). These habitats include:

- Creek line and riparian habitats;
- Woodland/open forest on steep hills; and
- Woodland, including scattered trees, on undulating and level land.

Corresponding survey sites have also been established in areas of equivalent habitat type adjacent to the Management Domains to provide reference sites. Reference sites provide comparative data so that the long-term progress of the Management Domains can be determined.

Fauna species diversity and abundance will be monitored annually in spring. Additional avifauna monitoring undertaken in winter during alternate years (starting 2016) will target the Swift Parrot (*Lathamus discolor*) and the Regent Honeyeater (*Xanthomyza phrygia*). The actual total period over which monitoring will occur will be dependent on the ultimate mine life.

Survey techniques are described in Table 28.



Table 28: Overview of Fauna and Aquatic Survey Methods

Survey Technique	Description
Bird Surveys	Diurnal bird censuses will be undertaken within each survey site on two separate days. The census will survey avifauna species diversity, relative abundance and behaviour (e.g. breeding/nesting activities).
Opportunistic observations	Opportunistic observations for vertebrate fauna, particularly threatened species, will be noted during the survey.
Aquatic Fauna	A visual assessment of aquatic habitat is conducted using the AUSRIVAS (Australian River Assessment System) proforma.  Water quality is measured and macroinvertebrate sampling is conducted using AUSRIVAS protocol

## 7.2.2 Monitoring of Revegetation of Disturbance Areas

WCPL will revegetate areas of the Mine to woodland, pasture and/or riparian vegetation, as described in the WCPL MOP (2015-2020). A number of techniques, such as visual monitoring, LFA and Biometric monitoring will be utilised to monitor the progress of the revegetation of disturbance areas.

## 7.2.2.1 Visual Monitoring

Visual monitoring of revegetation will be undertaken to ensure vegetation is establishing and to determine the need for any maintenance and/or contingency measures (such as the requirement for supplementary plantings, erosion control and weed and animal pest control). Visual assessments allow for the rapid application of remedial actions where necessary.

## 7.2.2.2 Landscape Function Analysis (LFA) and Biometric Monitoring

LFA and Biometric Monitoring will be adopted as the primary monitoring methodologies to assess revegetated landscape stability and progress towards quantitative completion criteria targets.

Monitoring will be undertaken annually as per the locations detailed in **Table 25** and **Figure 13**, and consistent with the methodology outlined in **Section 7.1**.

Areas that have progressed beyond the landform establishment phase will transition to Biometric monitoring as described in **Section 6.1.3.** 

## 7.2.3 Aquatic Monitoring

Localised bed and bank instability is a natural phenomenon in alluvial creeks, which contributes to the dynamic geomorphology of fluvial systems. Creek beds are also susceptible to subsidence induced erosion, due to the variable depth of subsidence associated with underground longwall mining.

The Baseline Riparian Vegetation and Bed Bank Stability Monitoring Program commenced in October 2006 to monitor for potential subsidence impacts. The program aims to distinguish natural erosion from mine subsidence associated instability, through pre-mining and post-mining survey of North Wambo Creek, NWCD, South Wambo Creek and Stony Creeks.

Freshwater macro-invertebrate monitoring including an assessment of SIGNAL A values and water quality (temperature, pH and salinity) is also undertaken to determine the effectiveness of rehabilitation efforts and enhancement initiatives.



Two types of monitoring are undertaken as part of the program:

- Freshwater Macro-Invertebrate Monitoring including SIGNAL A assessment;
- Bed and Bank Stability Monitoring; and
- Riparian Vegetation Monitoring.

## 7.2.3.1 Bed and Bank Stability Monitoring

Bed and bank stability monitoring is undertaken by surveying consultants who undertake replicate surveys of the three creeks to measure areas of significant erosion and identify changes related to creek bed condition and water flow. A written assessment is completed, detailing any areas of significant erosion, bare soil and subsidence along each creek line.

## 7.2.3.2 Riparian Vegetation Monitoring

Two types of transect are assessed for sections of the three creeks, consisting of:

- Cross sectional A marked single line transect across the width of the stream from bank to bank, also referred to as 'transects'; and
- Longitudinal An unmarked transect along the length of the creek between two transects, also referred to as 'sections'.

Transect and section locations are established along those sections of the three creeks situated above underground workings, plus at least one site beyond each end of the underground workings.

The effects of subsidence and erosion on riparian vegetation are monitored by repetitive sampling of established permanent transects by assessing:

- The current erosion status of transects and sections:
- Photographing each transect site & any areas of significant erosion or subsidence impacts; and
- Quantifying vegetative structure and species composition for each transect.

Assessment of riparian vegetation characteristics is also undertaken using a standardised RARC methodology as developed by Jensen et.al (2005). The methodology is made up of five sub-indices, each with a number of indicators:

- Habitat continuity and extent
- Vegetation cover and structure
- Dominance of natives versus exotics
- Standing dead trees, hollows, fallen logs and leaf litter
- Indicative features

Visual assessment of the impact of erosion and subsidence will also be included as part of an ongoing photographic record.

The location of riparian monitoring cross-sections and transects is shown on **Figure 14.** The location and number of transects is subject to annual review.



## 7.2.3.3 Riparian Vegetation Monitoring

Freshwater macro-invertebrate monitoring is undertaken at identified monitoring locations targeting critical creek lines.

Assessment of SIGNAL A values are completed at these sites to assist in determining the anthropogenic impacts of mine site activities and the success of enhancement and rehabilitation efforts.

## 7.2.4 Subsidence Impacts

Areas overlying existing underground workings or proposed underground mining areas are subject to annual subsidence monitoring inspections. These inspections:

- Identify any isolated surface disturbances;
- Assess the level of disturbance to native vegetation and the condition of the vegetation (e.g. health and vigour of species and communities); and
- Assess any changes in drainage lines or watercourses (that may be attributable to subsidence).

Details regarding the remediation of subsidence impacts are provided in the relevant Extraction Plans.

## 7.3 Data Management and Review

Monitoring results will be collated after each monitoring round and compared against the Completion Criteria and Performance Targets in **Section 5.0**. If monitoring results show that targets are not being met, the TARPs in **Section 8.0** will be implemented.

All monitoring results are filed by the Manager Environment and Community (ECM) and/or Environmental Representative within the document control system and maintained at the Mine for <u>at least</u> four years after the monitoring or event to which they relate took place, as required by law. All records are kept in a legible form, or in a form that can readily be reduced to a legible form.

Monitoring results for the annual biodiversity monitoring program are included in WCPL's Annual Review reports, which are publically available on WCPL's website (refer **Sections 11.2** and **11.6**). Where relevant, statistical analysis (including any underlying assumptions) will also be included in the Annual Review reports.

Page 74



# 8.0 Contingency Plans and Incident Response

## 8.1 Adaptive Management

WCPL will assess and manage project-related risks to ensure that there are no exceedances of the criteria and/or performance measures in **Section 5.0.** Any exceedance of these criteria and/or performance measures constitutes a breach of the conditions of DA305-7-2003 and may be subject to penalty or offence provisions under the EP&A Act or EP&A Regulation.

Where any exceedance of these criteria and/or performance measures has occurred, WCPL will, at the earliest opportunity:

- Take all reasonable and feasible steps to ensure that the exceedance ceases and does not recur;
- Consider all reasonable and feasible options for remediation (where relevant) and submit a report to the Department describing those options and any preferred remediation measures or other course of action; and
- Implement remediation measures as directed by the Secretary, to the satisfaction of the Secretary.

WCPL will notify the Chief-Executive (OEH) in writing as soon as possible after becoming aware of the deterioration of any of the Conservation Values, or of any threat to the Conservation Values.

## 8.2 Trigger Action Response Plans

WCPL has developed TARPs for both Biometric and LFA sites

TARPs are provided in **Table 29** (Biometric), **Table 31** (LFA) and **Table 32** (Subsidence). Additional TARPs are included in the MOP for rehabilitated areas. Potential biometric TARP management measures are provided in **Table 30**.

Table 29: Native Vegetation and Habitat Complexity (BioMetric) TARP

	TARP
Trigger	Score obtained during annual monitoring round has stagnated or is retreating from completion target range for three consecutive years.
Action	<ul> <li>Notify the WCPL ECM.</li> <li>Check and validate the data to ensure correct/accurate.</li> <li>Review site attribute scores to determine which attributes are contributing to the lower than expected score</li> <li>Review management actions undertaken during previous 12 months to determine if actions have contributed to the lower than expected score</li> <li>Review previous monitoring scores and climatic conditions to establish whether external factors could be contributing to the lower than expected score</li> </ul>
Response	<ul> <li>Site Attribute Classification - Green (within target range):</li> <li>Maintain monitoring for three years and seek DRE sign off if no significant decline observed (exclude reference sites).</li> <li>Site Attribute Classification - Yellow (not meeting target but still acceptable):</li> <li>Review monitoring data against seasonal variations and existing management actions</li> <li>Increase/adopt management effort to address identified lagging site attribute scores.</li> <li>Maintain monitoring until all site attributes classifications are Green (within target ranges).</li> <li>Site Attribute Classification - Orange (in need of improvement):</li> </ul>



#### **TARP**

- Review monitoring data against seasonal variations and existing management actions
- Increase/adopt management effort to address identified lagging site attribute score.
- Refer to LFA results to determine if there are other causal factors.
- Maintain monitoring until all site attributes classifications are Yellow (not meeting targets but still acceptable).

Site Attribute Classification – Red (needs greater improvement):

- · Review monitoring data against seasonal variations and existing management actions.
- Increase/adopt management effort to address identified lagging site attribute score.
- Treat surface as if rehabilitation is establishing. Use management actions to improve condition.
- Refer to LFA results to determine if there are other causal factors
- Maintain monitoring until all site attributes classifications are Orange (in need of improvement).

Site value score declines from expected performance target range to a preceding range:

- Analyse data for potential reasons for decline.
- Develop remedial actions to address declining biodiversity values.
- Review LFA monitoring to examine for potential casual factors OR start LFA monitoring if landform instability is detected.

Plan

- Review and revise the Management Schedule, targeting the specific site attribute/s contributing to the lower score.
- Report monitoring results and management actions in the Annual Review.

Table 30: Potential BioMetric TARP Management Measures

Site Attribute	Red (needs greater improvement)	Orange (in need of improvement)	Yellow (Not meeting target but values still acceptable)	Green (Excellent – within target range)
Native Plant Species Richness (NPS)	Review LFA monitoring data	Review of climactic trends to determine		
Native Overstorey Cover (NOS)	Review of climactic trends to determine	potential influence		
Native Midstorey Cover (NMS) Native Ground Cover – grasses (NGCG)	potential influence Sample and analysis of soil characteristics	Sample and analysis of soil characteristics  Application of soil	Review of climactic trends to determine potential influence	Ongoing monitoring
Native Ground Cover – shrubs (NGCS)	Application of soil ameliorates	ameliorates  Targeted	watering regime or infrastructure	Seek DRE sign off
Native Ground Cover – other (NGCO)	Targeted planting/seeding	planting/seeding  Establishment of	Ongoing monitoring	
Proportion of native overstorey species regenerating (OR)	Establishment of watering regime or infrastructure	watering regime or infrastructure		
Exotic plant cover (EPC)	Weed control management measures	Weed control management measures	Weed control management measures	Continue monitoring until
	Planting of select species to prevent recolonisation of removed weeds	Planting of select species to prevent recolonisation of removed weeds	Ongoing monitoring	DRE sign off



Table 31: Landscape Stability (LFA) TARP

	TARP
Trigger	<5% annual improvement or significant decline in LFA Score (from previous monitoring round)
Action	<ul> <li>Notify the WCPL ECM.</li> <li>Check and validate the data to ensure correct/accurate.</li> <li>Review individual SSCI and LFA Index results to determine which SSCI or index result is contributing to the lower than expected score</li> <li>Review management actions undertaken during previous 12 months (applicable to relevant Management Period) to determine if actions have contributed to the lower than expected score</li> <li>Review previous monitoring scores and climatic conditions to establish whether external factors could be contributing to the lower than expected score</li> </ul>
Response	<ul> <li>Develop remedial actions to address stagnant or declining landscape stability, if stagnant or declining score not caused by external factors.</li> <li>Maintain monitoring of affected site until first LFA score 50 (i.e. stable landform) and</li> <li>Review monitoring program and consider expanding to include additional treatment and reference sites.</li> </ul>
Plan	<ul> <li>Review and revise the Management Schedule, targeting the specific SSCI and LFA indices contributing to the lower score.</li> <li>Report monitoring results and management actions in the Annual Review.</li> </ul>

Table 32: Subsidence TARP

	TARP
Trigger	Biodiversity performance measure in Section 5.4 has been exceeded, or is likely to be exceeded.
Action	Notify WCPL ECM and GM.
	Notify DP&E, DRE and OEH (National Parks and Wildlife).
	Conduct an investigation to identify/evaluate contributing factors, including:
	<ul> <li>Re-survey of relevant subsidence monitoring lines.</li> </ul>
	<ul> <li>Analysis of measured versus predicted subsidence parameters.</li> </ul>
	<ul> <li>Ecological and/or geotechnical review of the observed consequences.</li> </ul>
Response	Develop an appropriate course of action in consultation with relevant agencies, including:
	<ul> <li>Proposed contingency measures (see Sections 5.4 and 6.2).</li> </ul>
	<ul> <li>Program to review the effectiveness of the contingency measures.</li> </ul>
	<ul> <li>Consideration of adaptive management (see Section 8.1).</li> </ul>
	DP&E to approve the course of action.
	Implement the approved course of action to the satisfaction of the DP&E.
Plan	Review of this BMP and the performance indicators to adequately manage future potential impacts within the limits of the Development Consent.
	<ul> <li>Review of the subsidence monitoring program and update of the program where appropriate.</li> </ul>
	Report monitoring results and management actions in the Annual Review.



# 8.3 Management of Incidents and Non-compliances

Environmental incidents are managed and reported in accordance with the requirements detailed in **Section 11.7.** 

If a non-compliance of any approval condition is identified, WCPL will investigate the non-compliance and implement corrective actions as required. Reporting of non-compliances will be undertaken in accordance with WCPL's statutory requirements.

A review of the effectiveness of the corrective or preventative action will be undertaken within one month of the occurrence of the incident and the relevant procedures will be updated as required.



# 9.0 Training and Awareness

Training forms an integral part of environmental management at WCPL. All personnel and contractors at the Mine undergo General Induction Training before being allowed to commence work at the Mine. This includes specific training in flora and fauna risks, the location of Domains, Vegetation Clearance Protocols (including Surface Disturbance Permits), cultural heritage and rehabilitation. Competency assessments are completed as part of this training.

Employees and permanent full-time contractors also undergo specific training undertaken as tool-box talks. This type of training is provided on an as-needed basis, for example, when introducing a new procedure such as the Surface Disturbance Permit process, or following identification of a new environmental risk, relevant changes in legislation or a change in operations. The Environmental Representative in consultation with the Environment and Community Manager (ECM) undertakes the identification of environmental training needs of personnel and the delivery method, including source material as appropriate.



# 10.0 Community Complaint Response

All biodiversity related community complaints received by WCPL will be recorded within the Community Complaints Register. The E&C Manager will investigate the complaint, which will include, where possible, contacting the complainant within 24 hours to discuss the complaint. A review of the effectiveness of the corrective or preventative actions will be conducted within a month of the complaint and the relevant work procedures updated if required.

Preliminary investigations will commence as soon as practicable upon receipt of a complaint to establish if WCPL is responsible. All efforts will be made to determine the likely causes contributing to the complainant's concerns.

WCPL will attempt to address the complainants concerns such that a mutually acceptable outcome is achieved. However, if required, the Independent Dispute Resolution Process in DA305-7-2003 would be referred to.

WCPL will retain a copy of the Community Complaints Register for at least four years. The ECM will ensure the latest Community Complaints Register is posted on the WCPL website.



# 11.0 Review and Reporting

## 11.1 Review

The performance of the biodiversity monitoring program (**Section 7.0**) will be reviewed annually by the E&C Manager. A complete review of the BMP will occur:

- Every two years;
- When there are changes to consent or licence conditions relating to biodiversity;
- Prior to new underground mining areas being developed;
- Following significant biodiversity related incidents at WCPL;
- Following continual exceedance of completion criteria;
- Following an independent environmental audit which requires BMP review; or
- If there is a relevant change in technology, practice or legislation.

The revised BMP will be re-submitted to the Secretary of DPE for approval as required by Condition 44, Schedule 4 of DA305-7-2003. A copy will also be submitted to the Federal Minister for Environment for approval, in accordance with Condition 5 of EPBC approval 2003/1138.

If the Federal Minister for Environment believes that it is necessary or desirable for the better protection of the listed threatened and migratory species to do so, the Minister may request that WCPL make specified revisions to the BMP approved and submit the revised plan for the Minister's approval.

The RWEA Monitoring Program (**Section 7.0**) may be reviewed 5 years after the date of the CAs. If the parties determine to vary the Monitoring Program, the parties may vary the CA under section 69D of the NPW Act to give effect to any agreed variation to the Monitoring Program.

## 11.2 Annual Review

Prior to the end of March each year, WCPL will review the environmental performance of the Mine and submit an Annual Review report to the DPE. This report will:

- Describe the development (including any rehabilitation) that was carried out in the past year, and the development that is proposed to be carried out over the next year;
- Include a comprehensive review of the monitoring results (including any statistical analysis and associated underlying assumptions) and complaints records of the Project over the past year, which includes a comparison of these results against the:
  - Relevant statutory requirements, limits or performance measures/criteria
  - Monitoring results of previous years; and
  - Relevant predictions in the EA:
- Identify any non-compliance over the last year, and describe what actions were (or are being) taken to ensure compliance;
- Identify any trends in the monitoring data over the life of the Project;
- Identify any discrepancies between the predicted and actual impacts of the Project, and analyse the potential cause of any significant discrepancies; and



 Describe what measures will be implemented over the next year to improve the environmental performance of the Project.

A copy of the Annual Review will be forwarded to other relevant government agencies, including OEH.

## 11.3 Conservation Area Monitoring Report

After each Monitoring Event, WCPL's Ecologist will produce a monitoring report on the Conservation Area by 1 March of each year.

The Monitoring Report must include:

- A description of all completed management actions undertaken in the previous 12 month period;
- Copies of all receipts from third party contractors engaged by WCPL to undertake management actions listed in **Appendix F**;
- Completed monitoring data sheets (including photographs) using the template provided in **Appendix I**;
- A discussion of the changes recorded at monitoring points and quadrats;
- A discussion of the condition of conservation values (as described in Sections 4.2.1.1 and 4.2.1.2);
- A discussion of effectiveness of any management actions implemented; and
- Recommendations and proposed management actions to be performed in following year.

The Monitoring Report will be submitted to the Chief-Executive (OEH) within 14 days of it being received by WCPL.

## 11.4 Independent Audit of the Biodiversity Offset Strategy

Every 5 years, unless the Secretary of DPE directs otherwise, WCPL will commission an Independent Audit of the biodiversity offset strategy. This audit will:

- Be conducted by a suitably qualified, experienced, and independent person whose appointment has been endorsed by the Secretary of DPE;
- Assess the performance of the offset strategy and compliance with the conditions of approval (EPBC 2003/1138);
- Review the adequacy of this BMP; and, if necessary,
- Recommend actions or measures to improve the performance of the offset strategy, and the adequacy of this BMP.

The last independent audit of the biodiversity offset strategy was undertaken by Umwelt in February 2015. Relevant recommendations from this audit have been considered in the development of this BMP.

## 11.5 Independent Environmental Audit

Every 3 years, unless the Secretary of DPE directs otherwise, WCPL will commission an Independent Environmental Audit of the Mine. This audit will:

- Be conducted by a suitably qualified, experienced and independent team of experts whose appointment has been endorsed by the Secretary of DPE;
- Include consultation with the relevant agencies;



- Assess the environmental performance of the development and assess whether it is complying with the requirements in the development approvals and any relevant EPL or Mining Lease (including any assessment, plan or program required under these consents/approvals);
- Review the adequacy of strategies, plans or programs required under the abovementioned consents/approvals; and
- Recommend appropriate measures or actions to improve the environmental performance of the development, and/or any assessment, plan or program required under the abovementioned consents.

The last independent environmental audit of the Mine was undertaken by Hansen Bailey in November 2014. Relevant recommendations from this audit have been considered in the development of this BMP.

## 11.6 Website Updates

A comprehensive summary of the biodiversity monitoring results will be made publicly available at WCPL's website:

http://www.peabodyenergy.com/content/404/australia-mining/new-south-wales/wambo-mine)

Information on the website will be updated regularly as required by DA305-7-2003.

WCPL will also ensure that any information relevant to biodiversity monitoring is uploaded to the website (and kept up to date). This includes:

- Current statutory approvals;
- Approved strategies, plans or programs required under the DA305-7-2003;
- A community complaints register;
- Minutes of Community Consultative Committee (CCC) meetings;
- Annual Reviews:
- A copy of any Independent Audits and WCPL's response to any recommendations in any audit; and
- Any other matter required by the Secretary.

## 11.7 Reportable Environmental Incidents

All reportable incidents will be reported via the EPA's Environmental Line on **131 555** by the E&C Manager in accordance with WCPL's Pollution Incident Response Management Plan (PIRMP).

In accordance with the PIRMP, WCPL must notify all relevant authorities of incidents causing or threatening material harm to the environment immediately after the person becomes aware of the incident in accordance with the requirements of *Part 5.7* of the *POEO Act*.

For all other incidents that do not cause threatening material harm to the environment associated with the Project, WCPL will notify the Secretary and any other relevant agencies as soon as practicable after WCPL becomes aware of the incident.



Within 7 days of the date of the incident, WCPL will provide the Secretary and any relevant agencies with a detailed report on the incident to include:

- The cause, time and duration of the event;
- Where possible the type, volume and concentration of every pollutant discharged as a result of the event;
- The name, address and business hours telephone number of employees or agents of the licensee who witnessed the event;
- The name, address and business hours telephone number of every other person (of whom the licensee is aware) who witnessed the event, unless the licensee has been unable to obtain that information after making reasonable effort;
- Action taken by the licensee in relation to the event, including any follow-up contact with any complainants;
- Implement remediation measures as directed by the Secretary, to the satisfaction of the Secretary;
- Details of any measure taken or proposed to be taken to prevent or mitigate against a recurrence of such an event; and
- Any other relevant matters.



# 12.0 Responsibilities

**Table 33** below summarises responsibilities documented in the BMP. Responsibilities may be delegated as required.

Table 33: Biodiversity Management Plan Responsibilities

No	Task	Responsibility	Timing
1	Ensure biodiversity monitoring is undertaken in accordance with <b>Section 7.0</b>	Environmental Advisor	As required (refer <b>Section 7.0</b> )
2	Assess monitoring data against relevant completion criteria and interim performance indicators listed in <b>Section 5.0</b>	Environmental Advisor	Annually
3	Review BMP in accordance with <b>Section 11.0</b> .	Environmental Advisor	Annually
4	Notify government departments if an incident occurs in accordance with <b>Section 11.7</b>	E&C Manager	As required
5	Submit updated BMP to DPE and Department of the Environment and Energy.	E&C Manager	As required
6	Biodiversity related complaints to be responded to in accordance with <b>Section 10.0</b>	E&C Manager	As required
7	Annual Review to include biodiversity monitoring results, complaints, mitigation measures undertaken and a review of the monitoring undertaken	E&C Manager	Annually
8	Regulator review to be undertaken of the BMP	E&C Manager	As required
9	Prepare investigation reports and implementation of corrective actions in accordance with <b>Section 11.7</b>	E&C Manager	As required
10	Liaise with government authorities to establish conservation agreements/bonds for RWEAs	E&C Manager	By Dec 2017
11	Ensure Three Year Management Strategy is implemented	E&C Manager	As required (refer <b>Appendix F</b> ).



## 13.0 References

- Advisian (2016). South Bates Extension Modification Surface Water Assessment. Report prepared for Wambo Coal Pty Limited.
- Development Consent (DA177-8-2004)
- Development Consent (DA305-7-2003)
- Draft Conservation Agreements for Remnant Woodland Enhancement Areas (RWEAs)
   A, B, C, D & D Extension and RWEA Wambo Coal Terminal. 20 April 2016
- Eco Logical Australia (2015) South Bates (Wambo Seam) Underground Mine Modification Fauna Assessment. Report prepared for Wambo Coal Pty Limited.
- Eco Logical Australia (2016) South Wambo Underground Mine Modification Fauna Assessment. Report prepared for Wambo Coal Pty Limited.
- Eco Logical Australia (2017) South Bates Extension Modification Fauna Assessment. Report prepared for Wambo Coal Pty Limited.
- Environment Protection and Biodiversity Conservation Act 1999
- Environmental Planning and Assessment Act 1979
- EPBC 2003/1138
- Fisheries Management Act 1994
- Florabank (1999 and 2000) Guidelines and Code of Practices for seed collection and use.
- FloraSearch (2015) South Bates (Wambo Seam) Underground Mine Modification Environmental Assessment – Flora Assessment. Report prepared for Wambo Coal Pty Limited.
- FloraSearch (2016). South Wambo Underground Mine Modification Flora Assessment. Prepared for Wambo Coal Pty Ltd. March 2016.
- FloraSearch (2017). South Bates Extension Modification Flora Assessment. Prepared for Wambo Coal Pty Ltd. January 2017.
- Gibbons, P, Briggs, S, Ayers, D et al (2009), An operational method to assess impacts of land clearing on terrestrial biodiversity. *Ecological Indicat*ors, vol. 9, pp. 26-40.
- Kovac, M. and Lawrie, J.W. (1991) Soil Landscapes of the Singleton 1:250,000 Sheet.
   Soil Conservation Service of NSW.
- Mine Subsidence Engineering Consultants (2017a) South Bates Underground Mine Subsidence Assessment – Subsidence Predictions and Impact Assessments for the Natural and Built Features in Support of the Extraction Plan for WYLW11 to WYLW13 in the Whybrow Seam and WMLW14 to WMLW16 in the Wambo Seam. Report prepared for Wambo Coal Pty Limited.
- Mine Subsidence Engineering Consultants (2017b) Addendum to South Bates
   Underground Mine Subsidence Assessment The Effects of the Modified Commencing
   End of Longwalls 14 to 16 on the Subsidence Predictions and Impacts Assessments for
   the Natural and Built Features in Support of an Application to Amend the Extraction
   Plan. Report Prepared for Wambo Coal Pty Limited.
- Mine Subsidence Engineering Consultants (2018). South Bates Extension Subsidence Assessment – Subsidence Predictions and Impact Assessments for the Natural and Built Features in Support of the Extraction Plan Application for the South Bates Extension WYLW17 to WYLW20.



- Mine Subsidence Engineering Consultants (2019) South Bates Extension Subsidence Assessment – The Effects of the Modified Finishing Ends of Whybrow Longwalls 17 to 20 on the Subsidence Predictions and Impact Assessments for the Natural and Built Features in Support of an Application to Amend the Extraction Plan. Report prepared for Wambo Coal Pty Limited.
- Mining Act 1992
- Mount King Ecological Services (2003) Terrestrial Fauna Assessment. Report prepared for Wambo Coal Pty Limited. Appendix HB of WCPL (2003) Wambo Development Project Environmental Impact Statement.
- National Parks and Wildlife Act 1974
- Native Vegetation Act 2003
- Navin Officer Heritage Consultants (2005) Wambo Development Project Aboriginal Heritage Research Design and Study Plan (incorporating Salvage Programme).
   Attachment 3 of Wambo Coal Pty Limited, Navin Officer Heritage Consultants (2005) Application for Permit under Section 87 and Consent under Section 90 of the National Parks and Wildlife Act, 1974 in relation to the Wambo Development Project.
- Niche (2016). Annual Environmental Reporting 2016 Annual Ecosystem Monitoring.
   Report prepared for Wambo Coal Pty Limited.
- NSW Agriculture (2002) Agricultural Land Classification
- NSW Department of Planning and Environment (DPE) (2014), Hunter Valley Coal Mines
   Best Practice Guidelines for Biodiversity Offset Management Plans, January 2014.
- Orchid Research (2003) Wambo Development Project Flora Assessment.
- Pesticides Act 1999
- Resource Strategies Pty Ltd (2003) Wambo Coal Mine Project Environmental Impact Statement. Report prepared for Wambo Coal Pty Ltd
- Riddler, A.M.H. (1996) Agricultural Suitability Maps Uses and Limitations. Agfact AC.9.
   3rd Edn. NSW Agriculture, NSW.
- Rural Fire Service (RFS) (2006) Bush Fire Environmental Assessment Code for New South Wales, February 2006.
- Rural Fires Act 1997
- Rural Lands Protection Act 1998
- Threatened Species Conservation Act 1995
- Tongway, D.J. and Hindley, N.L. (2004) Landscape function analysis. Procedures for monitoring and assessing landscapes. CSIRO Sustainable Ecosystems, Canberra.
- Umwelt (Australia) Pty Limited (2015) Wambo Coal Independent Environmental Compliance Audit – EPBC Act Approval, Development Consent Conditions 40 – 50, Flora and Fauna Management Plan.
- Wambo Coal Pty Limited (2003) Wambo Development Project Environmental Impact Statement.
- Wambo Coal Pty Limited (2015) South Bates (Wambo Seam) Underground Mine Modification Environmental Assessment.
- Wambo Environment Protection Licence (529)
- WCPL Mining Operations Plan (2015-2020).



# APPENDIX A BIODIVERSITY MANAGEMENT PLAN STATUTORY REQUIREMENTS



Approval	Condition	Requirement		Section
DA305-7-2003	Schedule 4 Condition 22	SUBSIDENCE - Subsidence Management Plan Performance Measures – Natural and Heritage Feature The Applicant shall ensure that the development does resatisfaction of the Secretary.  Table 14A: Subsidence Impact Performance Measures	not cause any exceedances of the performance measures in Table 14A, to	5.4 the
		Biodiversity		
		Wollombi National Park	Negligible subsidence impacts. Negligible environmental consequences.	
		Warkworth Sands Woodland Community	Minor cracking and ponding of the land surface or other impact. Negligible environmental consequences	
		White Box, Yellow Box, Blakely's Red Gum, Woodland/ Grassy White Box Woodland Community	Minor cracking and ponding of the land surface or other impact.  Negligible environmental consequences	
		Central Hunter Valley Eucalypt Forest and Woodland Ecological Community	Minor cracking and ponding of the land surface or other impact.  Negligible environmental consequence.	
		Other species, populations or communities listed under the <i>Biodiversity Conservation Act 2016</i> or the <i>Environment Protection and Biodiversity Conservation Act 1999</i>	Minor cracking and ponding of the land surface or other impact.  Negligible environmental consequence.	
		measures in the various management plans that are re	niled performance indicators for each of these performance equired under this consent (see condition 22C below). to the impacts and consequences of mining operations ion 9.	
			pact or environmental consequences; or icant have failed to satisfactorily remediate the impact or t provide a suitable offset to compensate for the impact or	
		Note: An offset required under this condition must environmental consequence.	be proportionate with the significance of the impact or	



DA305-7-2003 Schedule 4 Condition 22C(h)  DA305-7-2003 Schedule 4 Condition 40  DA305-7-2003 Schedule 4 Cond	Approval	Condition	Requirement		Section
Biodiversity Management Plan, which has been prepared in consultation with the OEH, which provides for the management of the potential impacts and/or environmental consequences of the proposed second workings on flora and fauna; The Applicant must implement the approved management plan as approved from time to time by the Secretary. Notes:  1. An SMP approved by DRG prior to 30 July 2011 is taken to satisfy the requirements of this condition for the workings covered by this plan.  2. Management plans prepared under condition 22C(h) should address all potential impacts of proposed underground coal extraction on the relevant features. Other similar management plans required under this consent (eg under conditions 30 - 35 and 44 - 48) are not required to duplicate these plans or to otherwise address the impacts associated with underground coal extraction.  The Applicant must ensure that the management plans required under this consent (eg under conditions 30 - 35 and 44 - 48) are not required to duplicate these plans or to otherwise address the impacts associated with underground coal extraction.  The Applicant must ensure that the management plans required under toxic consent (eg under conditions 30 - 35 and 44 - 48) are not required to duplicate these plans or to otherwise address the impacts associated with underground coal extraction.  The Applicant must ensure that the management plans required under condition 22C(h) above include:  (a) an assessment of the potential environmental consequences of the Extraction Plan, incorporating any relevant information that has been obtained since this consent;  (b) a detailed description of the measures that would be implemented to remediate predicted impacts; and  (c) a contingency plan that expressably provides for adaptive management.  Flora and Fauna – Offset Strategy  Table 16: Broad Targets for Offset Strategy  Table 16: Bro	DA305-7-2003	Condition	Secretary. Each Extraction Plan must:	second workings within each seam to be mined to the satisfaction o	specific Extraction
potential impacts and/or environmental consequences of the proposed second workings on flora and fauna;  The Applicant must implement the approved management plan as approved from time to time by the Secretary.  Notes:  1. An SMP approved by DRG prior to 30 July 2011 is taken to satisfy the requirements of this condition for the workings covered by this plan.  2. Management plans prepared under condition 22C(h) should address all potential impacts of proposed underground coal extraction on the relevant features. Other similar management plans required under this consent (eg under conditions 30 - 35 and 44 - 48) are not required to duplicate these plans or to otherwise address the impacts associated with underground coal extraction.  The Applicant must ensure that the management plans required under condition 22C(h) above include:  (a) an assessment of the potential environmental consequences of the Extraction Plan, incorporating any relevant information that has been obtained since this consent;  (b) a detailed description of the measures that would be implemented to remediate predicted impacts; and  (c) a contingency plan that expressly provides for adaptive management.  (c) a contingency plan that expressly provides for adaptive management.  (d) a contingency plan that expressly provides for adaptive management.  For and Fauna — Offset Strategy  Within the limits of current technology and best practice flora and fauna management, the Applicant must implement the biodiversity offset strategy summarised in Table 16 (including any subsequent revisions approved in writing by the Secretary), to the satisfaction of the Secretary.  Table 16: Broad Targets for Offset Strategy  Area  Remnant Woodland Enhancement Area A  Remnant Woodland Enhancement Area C  211ha  Open Cut Woodland Revegetation  Permant Woodland Enhancement Area E  Remnant Woodland Enhancement Area E  R			(II) Include a.		
The Applicant must implement the approved management plan as approved from time to time by the Secretary.  Notes:  1. An SMP approved by DRG prior to 30 July 2011 is taken to satisfy the requirements of this condition for the workings covered by this plan.  2. Management plans prepared under condition 22C(h) should address all potential impacts of proposed underground coal extraction on the relevant features. Other similar management plans required under this consent (eg under conditions 30 - 35 and 44 - 48) are not required to duplicate these plans or to otherwise address the impacts associated with underground coal extraction.  The Applicant must ensure that the management plans required under condition 22C(h) above include:  (a) an assessment of the potential environmental consequences of the Extraction Plan, incorporating any relevant information that has been obtained since this consent;  (b) a detailed description of the measures that would be implemented to remediate predicted impacts; and  (c) a contingency plan that expressly provides for adaptive management.  Flora and Fauna – Offset Strategy  Within the limits of current technology and best practice flora and fauna management, the Applicant must implement the biodiversity of the Secretary.  Table 16: Broad Targets for Offset Strategy  Area  Remnant Woodland Enhancement Area A  Remnant Woodland Enhancement Area B  Remnant Woodland Enhancement Area B  Remnant Woodland Enhancement Area B  Remnant Woodland Enhancement Area D  Qopen Cut Woodland Enhancement Area D  Qopen Cut Woodland Enhancement Area D  Remnant Woodland					ent of the
Notes:  1. An SMP approved by DRG prior to 30 July 2011 is taken to satisfy the requirements of this condition for the workings covered by this plan.  2. Management plans prepared under condition 22C(h) should address all potential impacts of proposed underground coal extraction on the relevant features. Other similar management plans required under this consent (eg under conditions 30 - 35 and 44 - 48) are not required to duplicate these plans or to otherwise address the impacts associated with underground coal extraction.  The Applicant must ensure that the management plans required under condition 22C(h) above include: (a) an assessment of the potential environmental consequences of the Extraction Plan, incorporating any relevant information that has been obtained since this consent; (b) a detailed description of the measures that would be implemented to remediate predicted impacts; and (c) a contingency plan that expressly provides for adaptive management.  Flora and Fauna – Offset Strategy  Whith the limits of current technology and best practice flora and fauna management, the Applicant must implement the biodiversity offset strategy summarised in Table 16 (including any subsequent revisions approved in writing by the Secretary), to the satisfaction of the Secretary.  Table 16: Broad Targets for Offset Strategy  Area  Remnant Woodland Enhancement Area A  Remnant Woodland Enhancement Area B  Remnant Woodland Enhancement Area C  211ha  Open Cut Woodland Enhancement Area D  Remnant Woodland Enhancement Area D					
1. An SMP approved by DRG prior to 30 July 2011 is taken to satisfy the requirements of this condition for the workings covered by this plan.  2. Management plans prepared under condition 22C(h) should address all potential impacts of proposed underground coal extraction on the relevant features. Other similar management plans required under this consent (eg under conditions 30 - 35 and 44 - 48) are not required to duplicate these plans or to otherwise address the impacts associated with underground coal extraction.  The Applicant must ensure that the management plans required under condition 22C(h) above include:  (a) an assessment of the potential environmental consequences of the Extraction Plan, incorporating any relevant information that has been obtained since this consent;  (b) a detailed description of the measures that would be implemented to remediate predicted impacts; and  (c) a contingency plan that expressly provides for adaptive management.  Flora and Fauna – Offset Strategy  Within the limits of current technology and best practice flora and fauna management, the Applicant must implement the biodiversity offset strategy summarised in Table 16 (including any subsequent revisions approved in writing by the Secretary), to the satisfaction of the Secretary.  Table 16: Broad Targets for Offset Strategy  Area  Remnant Woodland Enhancement Area A  424ha  Remnant Woodland Enhancement Area B  454ha  Remnant Woodland Enhancement Area B  454ha  Remnant Woodland Enhancement Area D  Open Cut Woodland Revegetation  1,570ha  Remnant Woodland Enhancement Area D  A6ha				ent plan as approved from time to time by the Secretary.	
on the relevant features. Other similar management plans required under this consent (eg under conditions 30 - 35 and 44 - 48) are not required to duplicate these plans or to otherwise address the impacts associated with underground coal extraction.  The Applicant must ensure that the management plans required under condition 22C(h) above include: (a) an assessment of the potential environmental consequences of the Extraction Plan, incorporating any relevant information that has been obtained since this consent; (b) a detailed description of the measures that would be implemented to remediate predicted impacts; and (c) a contingency plan that expressly provides for adaptive management.  Flora and Fauna – Offset Strategy Within the limits of current technology and best practice flora and fauna management, the Applicant must implement the biodiversity offset strategy summarised in Table 16 (including any subsequent revisions approved in writing by the Secretary), to the satisfaction of the Secretary.  Table 16: Broad Targets for Offset Strategy  Table 16: Broad Targets for Offset Strategy  Remnant Woodland Enhancement Area A Remnant Woodland Enhancement Area B Remnant Woodland Enhancement Area C 1,570ha Remnant Woodland Enhancement Area D Remnat Woodland Enhancement Area D Remnatement Area D Remnatement Are			1. An SMP approved by DRG prior to 30 July 2011 is ta	ken to satisfy the requirements of this condition for the workings co	overed by this
DA305-7-2003  DA305-7-2003  DA305-7-2003  Schedule 4 Condition 22D  Condition 40  Cond			on the relevant features. Other similar management pla	ns required under this consent (eg under conditions 30 - 35 and 44	
Condition 22D Co	DA305-7-2003	Schedule 4	The Applicant must ensure that the management plans	required under condition 22C(h) above include:	62.82
(c) a contingency plan that expressly provides for adaptive management.  DA305-7-2003  Schedule 4 Condition 40  Flora and Fauna – Offset Strategy Within the limits of current technology and best practice flora and fauna management, the Applicant must implement the biodiversity offset strategy summarised in Table 16 (including any subsequent revisions approved in writing by the Secretary), to the satisfaction of the Secretary.  Table 16: Broad Targets for Offset Strategy  Area Remnant Woodland Enhancement Area A Remnant Woodland Enhancement Area B Remnant Woodland Enhancement Area C 211ha Open Cut Woodland Enhancement Area D Afen A Remnant Woodland Enhancement Area D Afen A	DA000-1-2000			quences of the Extraction Plan, incorporating any relevant information	tion that has Appendix L
DA305-7-2003  Schedule 4 Condition 40  Schedule 4 Condition 40  Flora and Fauna — Offset Strategy Within the limits of current technology and best practice flora and fauna management, the Applicant must implement the biodiversity offset strategy summarised in Table 16 (including any subsequent revisions approved in writing by the Secretary), to the satisfaction of the Secretary.  Table 16: Broad Targets for Offset Strategy  Area Remnant Woodland Enhancement Area A Remnant Woodland Enhancement Area B Remnant Woodland Enhancement Area C Open Cut Woodland Revegetation Remnant Woodland Enhancement Area D			(b) a detailed description of the measures that would be	implemented to remediate predicted impacts; and	
Within the limits of current technology and best practice flora and fauna management, the Applicant must implement the biodiversity offset strategy summarised in Table 16 (including any subsequent revisions approved in writing by the Secretary), to the satisfaction of the Secretary.  Table 16: Broad Targets for Offset Strategy  Area Remnant Woodland Enhancement Area A Remnant Woodland Enhancement Area B Remnant Woodland Enhancement Area C Open Cut Woodland Revegetation Remnant Woodland Enhancement Area D			(c) a contingency plan that expressly provides for adapt	ive management.	
Area Size  Remnant Woodland Enhancement Area A 424ha  Remnant Woodland Enhancement Area B 454ha  Remnant Woodland Enhancement Area C 211ha  Open Cut Woodland Revegetation 1,570ha  Remnant Woodland Enhancement Area D 46ha  Remnant Woodland Enhancement Area E 46.1 ha  Remnant Woodland Enhancement Area D 2ha	DA305-7-2003		Within the limits of current technology and best practice offset strategy summarised in Table 16 (including any s		iodiversity
Remnant Woodland Enhancement Area A 424ha Remnant Woodland Enhancement Area B 454ha Remnant Woodland Enhancement Area C 211ha Open Cut Woodland Revegetation 1,570ha Remnant Woodland Enhancement Area D 46ha Remnant Woodland Enhancement Area E 46.1 ha Remnant Woodland Enhancement Area D 2ha			Table 16: Broad Targets for Offset Strategy		
Remnant Woodland Enhancement Area B 454ha Remnant Woodland Enhancement Area C 211ha Open Cut Woodland Revegetation 1,570ha Remnant Woodland Enhancement Area D 46ha Remnant Woodland Enhancement Area E 46.1 ha Remnant Woodland Enhancement Area D 2ha					
Remnant Woodland Enhancement Area C 211ha  Open Cut Woodland Revegetation 1,570ha  Remnant Woodland Enhancement Area D 46ha  Remnant Woodland Enhancement Area E 46.1 ha  Remnant Woodland Enhancement Area D 2ha					
Open Cut Woodland Revegetation 1,570ha Remnant Woodland Enhancement Area D 46ha Remnant Woodland Enhancement Area E 46.1 ha Remnant Woodland Enhancement Area D 2ha					
Remnant Woodland Enhancement Area D 46ha Remnant Woodland Enhancement Area E 46.1 ha Remnant Woodland Enhancement Area D 2ha					
Remnant Woodland Enhancement Area E 46.1 ha Remnant Woodland Enhancement Area D 2ha				,	
Remnant Woodland Enhancement Area D 2ha					
			Extension	ZIIG	



Approval	Condition	Requirement		Section
		Remnant Woodland Enhancement Area for the Wambo Coal Terminal	As shown in Appendix 4	
		Other Areas	As identified under Condition 47(b) and/or as required under Condition 22	
		Notes:  (a) The areas specified in table 16 are shown in Apper (b) The area of Open Cut Woodland Revegetation woodland within the mixed woodland/pasture areas Secretary, may vary depending on the shape of the fin (c) Should the Secretary determine that an additiona will be required to provide this offset in addition to additional offset required must be determined in consecretary.	in Table 16 is based on the establishment of 50% shown in the EIS, and with the agreement of the nal landform and the approved mine closure plan.  I offset is required under Condition 22, the Applicant	
DA305-7-2003	Schedule 4	Conservation Agreement		6.1.1.1
	Condition 41	By the end of December 2017, unless otherwise agreed	by the Secretary, the Applicant must:	
		listed in Table 16 (see condition 40) and which records	ection 69B of the National Parks and Wildlife Act 1974 covering all offset are the Applicant's obligations under the conditions of this consent in relation to nt/s pursuant to section 69F of the National Parks and Wildlife Act 1974; or	
		conservation agreement for a period of time, then the A the area/s a public positive covenant and/or restriction of	by that any such offset area or part of such an area should not be subject to applicant must by the same date cause to be registered against the land title (so the use of the land, in favour of the Secretary, requiring the Applicant to ons of this consent in relation to the management of these areas.	
		The conservation agreement or the public positive cove force in perpetuity in relation to the area.	nant and/or restriction on the use of land, as the case may be, must remain	'n
		Note: Should the Secretary determine that the specified an alternative conservation mechanism to satisfy this co	I conservation mechanism is no longer appropriate, the Secretary may appropriate, in consultation with OEH.	ve
DA305-7-2003	Schedule 4	Offset Conservation		6.1.1.2 and
	Condition 41a	The Applicant must not undertake any mining operation offset areas listed in Table 16, other than:	s (except approved underground mining operations) or other activities within	the 6.1.1.3
		(a) activities under an approved Biodiversity Manageme	ent Plan, Flora & Fauna Management Plan or Heritage Management Plan;	
		(b) environmental management, environmental monitori management plan or monitoring program; and	ing or other monitoring required under this consent or under an approved	
		(c) rehabilitation activities under an approved Extraction	Plan.	



Approval	Condition	Requirement	Section
DA305-7-2003	Schedule 4 Condition 43	Strategic Study Contribution (when established).  If, during the development, the Department commissions a strategic study into the regional vegetation corridor stretching from the Wollemi National park to the Barrington Tops National Park, then the Applicant must contribute a reasonable amount, up to \$20,000, towards the completion of this study.	NA to this Plan
DA305-7-2003	Schedule 4	Flora & Fauna Management Plan	This plan
	Condition 44	Before carrying out any development, the Applicant must prepare a Flora and Fauna Management Plan for the development, in consultation with the Hunter Coalfield Flora and Fauna Advisory Committee (when established), and to the satisfaction of the Secretary. This plan must include:	
		(a) a Vegetation Clearance Protocol;	6.5.2
		(b) a Threatened Species Management Protocol;	6.5.3
		(c) a Remnant Woodland Enhancement Program;	6.1.1
		(d) a Flora and Fauna Monitoring Program;	7.0
		(e) strategies to manage any subsidence impacts in the Remnant Woodland Enhancement Areas;	6.2
		(f) strategies to avoid clearing of Warkworth Sands Endangered Ecological Community and minimise the extent of clearing in other ecological communities for gas drainage infrastructure in the Remnant Woodland Enhancement Areas, to the satisfaction of the Secretary;	6.1.1.3.8
		(g) strategies for the minimisation of impacts of exploration activity in the Remnant Woodland Enhancement Areas; and	6.1.1.3.8
		(h) a description of who would be responsible for monitoring, reviewing, and implementing the plan.	12.0
		By the end of March 2013, the applicant must revise the Flora and Fauna Management Plan for the development to the satisfaction of the Secretary.	
		The Applicant must implement the approved management plan as approved from time to time by the Secretary.	
DA305-7-2003	Schedule 4 Condition 45	The Vegetation Clearance Protocol must include:  (a) the delineation of areas of remnant vegetation to be cleared;  (b) progressive clearing;  (c) pre-clearance surveys;  (d) identification of fauna management strategies;  (e) collection of seed from the local area;  (f) salvage and reuse of material from the site; and  (g) control of weeds during clearing activities	6.5.2 and Appendix J
DA305-7-2003	Schedule 4 Condition 46	The key components of the Threatened Species Management Protocol must include:  (a) observations/surveys for threatened species (facilitated by the vegetation clearance surveys and Flora and Fauna Monitoring Program);  (b) consultation with regulatory authorities; and  (c) threatened species management strategies and reporting.	6.5.3 and Appendix K



Approval	Condition	Requirement		Section
DA305-7-2003	Schedule 4 Condition 47	<ul> <li>(a) a habitat assessment of all of each area;</li> <li>(b) investigation of other areas Southern Area;</li> <li>(c) appropriate enhancement southern areas the fencing of remnants control measures to minimal limiting vehicular traffic;</li> </ul>	areas listed in Table 16, to obtain additional information on existing habitat resources and characteristics to be included in the Program, including the Acacia anuera Community (Community 15) and the strategies to be implemented based on the habitat assessment including: to exclude livestock; imise the occurrence of weeds; imise the occurrence of feral pests; we vegetation; and the provision of roosting/nesting resources for fauna.	6.1.1
DA305-7-2003	Schedule 4 Condition 48	The Flora and Fauna Monitorin  (a) a program to monitor re  visual monitoring to det monitoring of the quality assessment of landscape fund	rog Program must include:  vegetation of disturbance areas including: termine the need for maintenance and/or contingency measures; and by of rehabilitation using Ecosystem Function Analysis (or a similar systems based approach) through the estion, vegetation dynamics and habitat complexity; and the effectiveness of offset strategy in accordance with the description in Table 17.  Toring Program  Monitoring Description  A number of permanent flora survey quadrats (of varying sizes to survey tree, shrubs and ground cover) should be established in woodland enhancement areas to obtain quantitative data on plant species diversity	7.0
		Habitat Complexity	and abundance.  Habitat complexity should be monitored using a number of permanent transects established within woodland enhancement areas. Habitat complexity parameters such as canopy cover, shrub cover, ground vegetation cover, the amount of litter, fallen logs and rocks should be surveyed.	
		Terrestrial Fauna	Terrestrial fauna surveys should be conducted to monitor the usage of enhancement areas by vertebrate fauna. Monitoring may include fauna species diversity and abundance or, alternatively, the use of indicator species to measure the effectiveness of enhancement measures.	
		Aquatic Fauna Specific Enhancement	Freshwater macro-invertebrate monitoring, including an assessment of SIGNAL A values and water quality (e.g. temperature, pH, and salinity).  Monitoring of specific enhancement initiatives (e.g. the provision of nesting/	
				1



Approval	Condition	Requirement	Section
DA305-7-2003	Schedule 4 Condition 49	Annual Review The Applicant must: (a) review the performance of the Flora and Fauna Management Plan annually, in consultation with the Hunter Coalfield Flora & Fauna Advisory Committee (when established); and (b) revise the document as necessary to take into account any recommendations from the annual review.	11.2
DA305-7-2003	Schedule 4 Condition 50	Independent Audit Within 5 years of the date of this consent, and every 5 years thereafter, unless the Secretary directs otherwise, the Applicant must commission, and pay the full cost of, an Independent Audit of the offset strategy. This audit must:  (a) be conducted by a suitably qualified, experienced, and independent person whose appointment has been endorsed by the Secretary;  (b) assess the performance of the offset strategy;  (c) review the adequacy of the Flora & Fauna Management Plan; and, if necessary,  (d) recommend actions or measures to improve the performance of the offset strategy, and the adequacy of the Flora & Fauna Management Plan.	11.4
DA305-7-2003	Schedule 6 Condition 3	Adaptive Management  The Applicant must assess and manage project-related risks to ensure that there are no exceedances of the criteria and/or performance measures in schedule 4. Any exceedance of these criteria and/or performance measures constitutes a breach of this consent and may be subject to penalty or offence provisions under the EP&A Act or EP&A Regulation.  Where any exceedance of these criteria and/or performance measures has occurred, the Applicant must, at the earliest opportunity: (a) take all reasonable and feasible steps to ensure that the exceedance ceases and does not recur; (b) consider all reasonable and feasible options for remediation (where relevant) and submit a report to the Department describing those options and any preferred remediation measures or other course of action; and (c) implement remediation measures as directed by the Secretary, to the satisfaction of the Secretary.	8.1
DA305-7-2003	Schedule 6 Condition 4	Management Plan Requirements  The Applicant must ensure that the management plans required under this consent are prepared in accordance with any relevant guidelines, and include:  (a) detailed baseline data; (b) a description of:  the relevant statutory requirements (including any relevant consent, licence or lease conditions);  any relevant limits or performance measures/criteria;  the specific performance indicators that are proposed to be used to judge the performance of, or guide the implementation of, the project or any management measures; (c) a description of the measures that would be implemented to comply with the relevant statutory requirements, limits, or performance measures/criteria; (d) a program to monitor and report on the:  impacts and environmental performance of the Wambo Mining Complex;  effectiveness of any management measures (see c above); (e) a contingency plan to manage any unpredicted impacts and their consequences; (f) a program to investigate and implement ways to improve the environmental performance of the Wambo Mining Complex over time;	3.0 2.0 and this Appendix 5.0 5.0 6.0 7.0 and 11.2



Approval	Condition	Requirement	Section
		<ul> <li>(g) a protocol for managing and reporting any:</li> <li>incidents;</li> <li>complaints;</li> <li>non-compliances with statutory requirements; and</li> <li>exceedances of the impact assessment criteria and/or performance criteria; and</li> <li>(h) a protocol for periodic review of the plan.</li> </ul>	and 11.5 11.7 10.0 8.3 8.3 11.1
DA305-7-2003	Schedule 6 Condition 5	Annual Review  By the end of March each year, the Applicant must submit a report to the Department reviewing the environmental performance of the development to the satisfaction of the Secretary. This review must:  (a) describe the development (including any rehabilitation) that was carried out in the previous calendar year, and the development that is proposed to be carried out over the current calendar year;  (b) include a comprehensive review of the monitoring results and complaints records of the development over the previous calendar year, which includes a comparison of these results against:  the relevant statutory requirements, limits or performance measures/criteria;  the monitoring results of previous years; and  the relevant predictions in the EIS;  (c) identify any non-compliance over the previous calendar year, and describe what actions were (or are being) taken to ensure compliance;  (d) identify any trends in the monitoring data over the life of the development;  (e) identify any discrepancies between the predicted and actual impacts of the development, and analyse the potential cause of any significant discrepancies; and  (f) describe what measures will be implemented over the current calendar year to improve the environmental performance of the development.	11.2
DA305-7-2003	Schedule 6 Condition 6	Revision of Strategies, Plans and Programs Within 3 months of:  (a) the submission of an annual review under Condition 5 above; (b) the submission of an audit report under Condition 7 below; (c) the submission of an incident report under Condition 10 below; or (d) any modification to the conditions of this consent, (unless the conditions require otherwise), the Applicant must review, and if necessary revise, the strategies, plans, and programs required under this consent to the satisfaction of the Secretary.  Note: This is to ensure the strategies, plans and programs are updated on a regular basis, and incorporate any recommended measures to improve the environmental performance of the development.	11.1
DA305-7-2003	Schedule 6 Condition 7	Independent Environmental Audit  Every 3 years, unless the Secretary directs otherwise, the Applicant must commission and pay the full cost of an Independent Environmental Audit of the development. This audit must:  (a) be conducted by a suitably qualified, experienced and independent team of experts whose appointment has been endorsed by the Secretary;	11.5



Approval	Condition	Requirement	Section
		(b) include consultation with the relevant agencies;	
		(c) assess the environmental performance of the development and assess whether it is complying with the requirements in this consent and any relevant EPL or Mining Lease (including any assessment, plan or program required under these consents/approvals);	
		(d) review the adequacy of strategies, plans or programs required under the abovementioned consents/approvals;	
		(e) recommend appropriate measures or actions to improve the environmental performance of the development, and/or any assessment, plan or program required under the abovementioned consents; and	
		(f) be conducted and reported to the satisfaction of the Secretary.	
		Note: This audit team must be led by a suitably qualified auditor and include experts in any field specified by the Secretary.	
		Within 12 weeks of commencing this audit, or as otherwise agreed by the Secretary, the Applicant must submit a copy of the audit report to the Secretary, together with its response to any recommendations contained in the audit report.	
DA305-7-2003	Schedule 6 Condition 10	Incident Reporting The Applicant shall notify at the earliest opportunity, the Secretary and any other relevant agencies of any incident that has caused, or threatens to cause, material harm to the environment. For any other incident associated with the project, the Applicant shall notify the Secretary and any other relevant agencies as soon as practicable after the Applicant becomes aware of the incident. Within 7 days of the date of the incident, the Applicant shall provide the Secretary and any relevant agencies with a detailed report on the incident, and such further reports as may be requested.	11.7
DA305-7-2003	Schedule 6 Condition 11	Regular Reporting  The Applicant shall provide regular reporting on the environmental performance of the development on its website, in accordance with the reporting arrangements in any plans or programs approved under the conditions of this consent.	11.6
DA305-7-2003	Schedule 6 Condition 12	Access to Information From the end of June 2011, the Applicant shall:  (a) make copies of the following publicly available on its website:  the documents referred to in Condition 2 of Schedule 3;  all current statutory consents for the development;  all approved strategies, plans and programs required under the conditions of this consent;  a comprehensive summary of the monitoring results of the development, reported in accordance with the specifications in any conditions of this consent, or any approved plans and programs;  a complaints register, updated on a monthly basis;  minutes of CCC meetings;  the annual reviews of the development;  any independent environmental audit of the development, and the Applicant's response to the recommendations in any audit;  any other matter required by the Secretary; and  (b) keep this information up-to-date, to the satisfaction of the Secretary.	11.6
DA177-8-2004	Schedule 4 Condition 31	FLORA & FAUNA	6.5.2
DA177-8-2004	Schedule 4 Condition 32	The Applicant shall take all practicable measures to minimise vegetation clearing during the development.  Before carrying out the development, the Applicant shall prepare, and then subsequently implement, a Flora and Fauna Management Plan for the development to the satisfaction of the Director-General.	This BMP



Approval	Condition	Requirement	Section
		This plan must include:	
		(a) a Vegetation Clearance Protocol; and	6.5.2 and
			Appendix J
		(b) Revegetation and Landscaping Plan for the area marked on the map in Appendix 3.	N/A – refer
DA177-8-2004	Schedule 4	The Vegetation Clearance Protocol shall include:	C34 below 6.5.2 and
DA177-6-2004	Condition 33	(a) the delineation of areas of remnant vegetation to be cleared;	Appendix J
	Condition 33	(a) the defineation of areas of remnant vegetation to be cleared,  (b) progressive clearing;	Appendix 3
		(c) the identification of fauna management strategies;	
		(e) the collection of seed from the local areas;	
		(f) the salvage and reuse of material from the site; and	
		(g) the control of weeds during clearing activities.	
DA177-8-2004	Schedule 4	The Revegetation and Landscaping Plan shall:	N/A -
	Condition 34	(a) describe the measures that would be implemented to revegetate the area marked on the map in Appendix 3, including:	revegetation
		· measures to control the occurrence of weeds;	and
		measures to minimise the occurrence of feral pests;	landscaping
		selective planting of native vegetation;	complete and
		<ul> <li>the provision of roosting/nesting resources for fauna; and</li> </ul>	well
		describe the measures that would be implemented to:	established.
		· landscape the new Walllaby Scrub Road/Golden Highway intersection; and	Maintenance
		maintain this landscaping during the life of the development;	undertaken
		(b) include a program to monitor the effectiveness of the plan during the development.	as required.
DA177-8-2004	Schedule 6	Annual reporting	11.2
	Condition 4	Within 1 year of the date of this consent, and annually thereafter, the Applicant shall submit an Annual Review on the development to	
		the Director-General and relevant agencies. This report must:	
		(a) identify the standards and performance measures that apply to the development;	
		(b) include a summary of the complaints received during the last year, and compare this to the complaints received in previous years;	
		(c) include a summary of the monitoring results on the development during the last year; (d) include an accurate record of the amount of product coal transported on the development over the last year on a weekly basis;	
		(a) include an analysis of these monitoring results against the relevant:	
		impact assessment criteria;	
		monitoring results from previous years; and	
		• predictions in the SEE;	
		(f) identify any trends in the monitoring over the life of the development;	
		(g) identify any non-compliance during the last year; and, if necessary,	
		(h) describe what actions were, or are being taken, to ensure compliance.	
DA177-8-2004	Schedule 6	Incident Reporting	11.7
	Condition 5	The Applicant shall notify the Director-General and any other relevant agencies of any incident that has caused, or has the potential to	
		cause, significant risk of material harm to the environment, at the earliest opportunity. For any other incident associated with the	
		development, the Applicant shall notify the Director-General and any other relevant agencies as soon as practicable after the Applicant	



Approval	Condition	Requirement	Section
		becomes aware of the incident. Within 7 days of the date of the incident, the Applicant shall provide the Director-General and any relevant agencies with a detailed report on the incident, and such further reports as may be requested.	
DA177-8-2004	Schedule 6 Condition 6	Regular Reporting  The Applicant shall provide regular reporting on the environmental performance of the development on its website, in accordance with the reporting arrangements in any condition of this consent.	11.6
DA177-8-2004	Schedule 6 Condition 7	Independent Environmental Audit The Applicant shall ensure that the development is included in the Independent Environmental Audit of the Wambo Mining Complex.	11.5
DA177-8-2004	Schedule 6 Condition 8	Access to Information  From 31 May 2012, the Applicant shall: (a) make copies of the following publicly available on its website:  the SEE, SEE (Mod 1) and EA (Mod 2);  all current statutory approvals for the development;  approved strategies, plans and programs required under the conditions of this consent;  a comprehensive summary of the monitoring results of the development, which have been reported in accordance with the various plans and programs approved under the conditions of this consent;  a complaints register, which is to be updated on a monthly basis;  the annual reviews (over the last 5 years);  any independent environmental audit, and the Applicant's response to the recommendations in any audit;  any other matter required by the Director-General; and (b) keep this information up to date, to the satisfaction of the Director-General.	11.6
EPBC 2003/1138	Condition 1	The person taking the action must not clear any vegetation in the area designated as Remnant Woodland Enhancement Area A without the prior written agreement of the Minister.	6.1.1.3
EPBC 2003/1138	Condition 2	Prior to the commencement of the mine expansion, the person taking the action must submit for the Minister's approval a plan for managing the impacts of the mine expansion on listed threatened and migratory species.  The plan must include measures to:  (a) define and implement an offsets strategy that provides:	This BMP
		<ul> <li>protection in perpetuity for Remnant Woodland Enhancement Area A; and</li> <li>long-term protection of Remnant Woodland Enhancement Areas B and C;</li> <li>(b) define and implement a Remnant Woodland Enhancement Program that includes the fencing of remnants to exclude livestock, weed and feral animal management, restrictions on site access, and bushfire management</li> </ul>	6.1.1 6.1.1 6.1.1
		(c) define and implement a Vegetation Clearance Protocol that includes the delineation of areas of remnant vegetation to be cleared, progressive clearing and the salvage and reuse of materials	6.5.2
		(d) define and implement a Threatened Species Management Protocol that includes surveys for threatened species, the implementation of threatened species management strategies, and the development and implementation of a Flora and Fauna Monitoring Program	6.5.3
		<ul> <li>(e) define and implement a Project Area Rehabilitation Programme that includes progressive rehabilitation, erosion and sediment control, revegetation, and maintenance and monitoring</li> <li>(f) a process to review and report annually on this plan and the offsets strategy</li> <li>(g) outline a process for stakeholder consultation</li> </ul>	Refer to WCPL MOP 11.2 2.1



Approval	Condition	Requirement	Section
		The mine expansion must not commence until the plan has been approved. The approved plan must be implemented.	
EPBC 2003/1138	Condition 3	Within three months of the date of this approval, the person taking the action must submit for the Minister's approval a plan for managing the impacts of the rail spur on listed threatened and migratory species.  The plan must include measures for:	This BMP
		<ul><li>(a) the permanent protection and ongoing management of woodland areas in the vicinity of the rail spur;</li><li>(b) defining and implementing a Vegetation Clearance Protocol;</li></ul>	6.1.1 6.5.2
		(c) a revegetation and landscaping plan that includes the fencing of woodland remnants to exclude livestock, weed and feral animal management, restrictions on site access, and bushfire management; and	6.1.1 and Appendix F
		(d) a process to review and report annually on this plan  Construction of the rail spur must not commence until the plan has been approved. The approved plan must be implemented.	11.2
EPBC 2003/1138	Condition 4	Within five years of the commencement of this action, and every subsequent five years,, the person taking the action must ensure that an independent audit of compliance with the conditions of approval is conducted and a report submitted to the Minister. The independent auditor must be approved by the Minister prior to the commencement of the audit. Audit criteria must be agreed to by the Minister and the audit report must address the criteria to the satisfaction of the Minister.	11.4
EPBC 2003/1138	Condition 5	If the person taking the action wishes to carry out any activity otherwise than in accordance with the plans referred to in paragraphs 2 and 3, the person taking the action may submit for the Minister's approval a revised version of any such plan. If the Minister approves such a revised plan, that plan must be implemented in place of the plan originally approved.	11.1
EPBC 2003/1138	Condition 6	If the Minister believes that it is necessary or desirable for the better protection of the listed threatened and migratory species to do so, the Minister may request that the person taking the action make specified revisions to the plans approved pursuant to paragraphs 2 and 3 and submit the revised plan for the Minister's approval. The person taking the action must comply with any such request. The revised approved plan must be implemented	11.1
CAs – Wambo Coal Terminal RWEP and RWEAs	Condition 5	Use of the Conservation Area  The Owner must not undertake, consent to or permit the following activities on or in the Conservation Area, unless provided for under the Conservation Agreement or with prior written consent of the Chief-Executive:  (a) the sowing or planting of trees, grasses or other plants; (b) the introduction of any non-indigenous plants or non-indigenous fauna; (c) the entry of domestic animals including pets (except for the Owner's domestic pets, and only if kept under control/on a leash) and domestic livestock; (d) the use or application of fertilizers or pesticides; (e) the use of trail bikes, four wheel drive vehicles or any other vehicle off any formed road (except for management purposes, research, firefighting and/or any emergency requirements); (f) any works, especially any revegetation work, or any development which has the potential to adversely impact on any of the Conservation Values; (g) the removal of any biological or inorganic component of the Conservation Area; (h) any works which will adversely affect the natural flows of water; (i) grazing of domestic livestock; (j) any act or omission that may harm any native fauna, native plants, their habitats, cultural heritage or geo-heritage in the Conservation Area or the Conservation Values; (k) the construction of any new road, access track, trail, building or internal fencing; and	6.1.1.2



Approval	Condition	Requirement	Section
CAs – Wambo Coal Terminal RWEP and	Condition 6	Management of the Conservation Area  1. The Owner must undertake the management activities listed in Item 1 of Annexure C to the Conservation Agreement on or in the Conservation Area, at the times specified in Item 1 of Annexure C to the Conservation Agreement, for a minimum period of 10 years	Appendix F
RWEAs		from the Commencement date.  2. The Owner must undertake the management activities listed in Item 2 of Annexure C to the Conservation Agreement on or in the Conservation Area, from Year 11 for the duration of the Conservation Agreement.  3. The Owner may undertake the management activities listed in Item 3 of Annexure C to the Conservation Agreement on or in the Conservation Area, if carried out in the manner prescribed in Item 3 of Annexure C to the Conservation Agreement.  4. The Owner must notify the Chief-Executive in writing as soon as possible after becoming aware of the deterioration of any of the Conservation Values, or of any threat to the Conservation Values.	Noted – not included in this version of the BMP (will be included in future versions) 6.1.1.3
CAs – Wambo	Condition 7	Monitoring	
Coal Terminal RWEP and		The Owner must engage a suitably qualified ecologist to undertake the monitoring program as set out in Annexure D to the Conservation Area (Monitoring Program).	7.2
RWEAs		2. The Monitoring Program must be undertaken, beginning in 2016, for a minimum period of 10 years.	7.2
		3. The Monitoring Program may be reviewed and updated throughout the duration of the Conservation Agreement with prior written approval from OEH.	11.1
CAs – Wambo Coal Terminal RWEP and RWEAs	Condition 8	Reporting Obligations Following completion of the Monitoring Program the Owner should from time to time (i.e. as part of the Annual Environmental Management Report/Annual Review), complete a monitoring report, including photo-point photos, noting changes occurring in the Conservation Area. This will form the basis for decisions about ongoing management actions for the Conservation Area. A copy of all	11.2 and 11.3
		monitoring reports should be forwarded to OEH.	
CAs – Wambo Coal Terminal RWEP and RWEAs	Condition 13	Non-compliance In the event that the Owner fails to comply with the Conservation Agreement, including, without limitation, damaging or causing damage to the Conservation Area, OEH may issue a written notice to the Owner requiring the Owner to remedy the non-compliance or damage within a specified time period. This clause does not affect any rights of the parties under section 69G of the NPW Act.	Noted
CA – Wambo Coal Terminal RWEP	Annexure B	Conservation Values The Owner and the Minister recognise that the Conservation Area contains the following conservation values:	4.2.1.2
		The Conservation Area contains:	
		<ul> <li>MU10 Central Hunter Box – Ironbark Woodland (Central Hunter Grey Box-Ironbark Woodland in the New South Wales North Coast and Sydney Basin Bioregions listed as an Endangered Ecological Community under Schedule 1 of the TSC Act and Critically Endangered under the EPBC Act) (also HU551 Biometric Vegetation Type);</li> </ul>	
		<ul> <li>MU14 – Warkworth Sands Woodland (Warkworth Sands Woodland in the Sydney Basin Bioregion listed as an Endangered Ecological Community under Schedule 1 of the TSC Act EEC); and</li> </ul>	



Approval	Condition	Requirement	Section
		G - Secondary Native Grassland.	
		The Conservation Area contains habitat suitable for fauna species listed as Endangered (seven species), Vulnerable (37 species) and Critically Endangered (two species), respectively under Schedules 1, 1A and 2 of the TSC Act plus 10 species listed only under the EPBC Act (refer to table 1 Annexure B).	
		The Conservation Area contains registered Aboriginal sites (open artefact sites 37-6-1131 and 37-6-0594).	
		The Conservation Area is adjacent to remnant bushland areas (i.e. Wollemi National Park [Figure 1]). Wollemi National Park is part of the Greater Blue Mountains World Heritage Area, which covers approximately 1 million ha and supports an exceptional number of threatened flora and fauna species.	
CA – RWEAs	Annexure B	Conservation Values The following conservation values apply to RWEAs A-D:	4.2.1.1
		<ul> <li>MU7 - Narrabeen Footslopes Slaty Box Woodland, Biometric Vegetation Type HU618. Also recognised as Hunter Valley Footslopes Slaty Gum Woodland in the Sydney Basin Bioregion (listed as Vulnerable under the TSC Act and Critically Endangered under the EPBC Act);</li> </ul>	
		<ul> <li>MU10 - Central Hunter Box – Ironbark Woodland, Biometric Vegetation Type HU551. Also recognised as Central Hunter Grey Box-Ironbark Woodland in the New South Wales North Coast and Sydney Basin Bioregions (listed as Endangered under the TSC Act and Critically Endangered under the EPBC Act);</li> </ul>	
		MU12 - Southern Hunter Escarpment Spotted Gum Woodland;	
		<ul> <li>MU13 - Hunter Floodplain Red Gum Woodland Complex, Biometric Vegetation Type HU599 95% cleared within the Hunter-Central Rivers CMA. Also recognised as Hunter Floodplain Red Gum Woodland in the NSW North Coast and Sydney Basin Bioregions (listed as Endangered under the TSC Act);</li> </ul>	
		MU14 - Warkworth Sands Woodland (Warkworth Sands Woodland in the Sydney Basin Bioregion listed as an Endangered Ecological Community under Schedule 1 of the TSC Act EEC);	
		MU17 - Central Hunter Paperbark Soak Woodland (HU564 Biometric Vegetation Type - 80% cleared within the Hunter-Central Rivers CMA);	
		MU22 - Wollombi Alluvial Red Gum – Apple Forest;	
		MU30 - Hunter Valley River Oak Forest;	
		8 - Native Olive-Scrub Wilga Woodland; and	
		G - Secondary Native Grassland.	
		The Conservation Area contains habitat suitable for fauna species listed as Endangered (seven species), Vulnerable (37 species) and Critically Endangered (two species), respectively under the TSC Act plus 10 species listed only under the EPBC Act (refer <b>Table 4</b> ).	
		The Conservation Area contains extensive registered Aboriginal sites, including open artefact sites, grinding grooves, isolated finds and	



Approval	Condition	Requirement	Section
		potential archaeological digs.	
		The Conservation Area is adjacent to remnant bushland areas (i.e. Wollemi National Park). Wollemi National Park is part of the Greater Blue Mountains World Heritage Area, which covers approximately 1 million ha and supports an exceptional number of threatened flora and fauna species.	
CAs – Wambo Coal Terminal RWEP and RWEAs	Annexure C	Item 1: Management actions for a minimum period of 10 years Refer to Annexure C, Item 1 of the Conservation Agreements.	Appendix F
CAs – Wambo Coal Terminal RWEP and RWEAs	Annexure C	Item 2: Management actions for the Conservation Agreements from Year 11 onwards Refer to Annexure C, Item 2 of the Conservation Agreements.	Noted – not included in this version of the BMP (will be included in future versions)
CAs – Wambo Coal Terminal RWEP and RWEAs	Annexure C	Item 3: Permitted Activities  Control of pest animals and non-indigenous fauna (in addition to pest animal control management actions in Items 1 and 2 of Annexure C to the Conservation Agreement)  a) Participate in community pest animal control programs, and encourage neighbours to implement pest animal control programs. Contact your local National Parks and Wildlife Service Area office to find out where community control programs are occurring.	6.1.1.3.1
CAs – Wambo Coal Terminal RWEP and RWEAs	Annexure C	Fencing, tracks and trails b) Maintaining all existing fences within the Conservation Area. c) Maintaining existing access tracks in the Conservation Area to a maximum width of 2m. d) Maintaining existing access trails in the Conservation Area to a maximum width of 4m with 1m either side permissible for clearing. e) Construction of any new internal fence, access track or trail only with prior written approval from OEH or DPE (excluding cases of emergency, e.g. bushfire risk/control).	6.1.1.3.2
CAs – Wambo Coal Terminal RWEP and RWEAs	Annexure C	Fire management (in addition to fire management actions in Item 1 of Annexure C to the Conservation Agreement) f) Using fire hazard reduction burns and controlled burning which take into account the recommended fire intervals given in the Bush Fire Environmental Assessment Code for New South Wales (Rural Fire Service February 2006) and the guidelines contained in the Threatened Species Hazard Reduction Lists for the Bush Fire Environmental Assessment Code or equivalent replacements. Current recommendations are: • in the Warkworth Sands Woodland in the Sydney Basin Bioregion EEC, no fire more than once every 10 years and no slashing, trittering or tree removal relating to mechanical forms of hazard reduction. • in general, at least 50% of the EEC/CEEC within each LGA must exist in a state that has been burnt less frequently than the minimum fire interval. • both live and dead trees with hollows should be protected from burning to preserve nesting habitat for hollow dwelling animals. g) lighting a fire, or causing a fire to be lit on the Conservation Area if it complies with the Rural Fires Act 1997 (NSW), and:	6.1.1.3.3



Approval	Condition	Requirement	Section
		<ul> <li>the lighting of the fire is for the purposes of controlled burning and is carried out in accordance with any fire guidelines for controlled burning as provided for in Annexure C to the Conservation Agreement; or</li> <li>the lighting of the fire is a necessary component of bush fire hazard reduction work carried out in accordance with a notice served on the Owner under the Rural Fires Act 1997 (NSW) or other applicable legislation; or</li> <li>life or property is in immediate threat by bush fire and the lighting of the fire is reasonably necessary to protect life or property; or</li> <li>the fire is a camp fire, subject to the compliance with the Rural Fires Act 1997 (NSW), or</li> <li>the Chief-Executive gives prior written consent to the lighting of the fire.</li> </ul>	
CAs – Wambo Coal Terminal RWEP and RWEAs	Annexure C	Use of timber h) Harvesting of fallen non-hollow wood in amounts necessary for heating the Owner's dwelling on the Land and camp fires on the Conservation Area and for fencing the Conservation Area.	6.1.1.3.4
CAs – Wambo Coal Terminal RWEP and RWEAs	Annexure C	Threatened species (in addition to management actions in Item 2 of Annexure C to the Conservation Agreement) i) Implementing any measures included in recovery plans for any threatened species, population or ecological communities which are or may be found in the Conservation Area. j) Implementing other specific management advice from OEH for any threatened species, populations or ecological communities which are or may be found in the Conservation Area.	6.1.1.3.5
CAs – Wambo Coal Terminal RWEP and RWEAs	Annexure C	Restoration of indigenous vegetation k) Restoration of native vegetation on the Conservation Area using a preferred method of encouraging and retaining natural regeneration. Preferred methods include: i) bush regeneration ii) brush mulching; and/or iii) direct seeding. l) Revegetation to establish indigenous plants to maintain the vegetation structure in keeping with the identified vegetation community, using species produced from material sourced locally and without fertilisers, where the ability to regenerate naturally within a reasonable time frame has been lost, or to prevent soil erosion.	6.1.1.3.6
CAs – Wambo Coal Terminal RWEP and RWEAs	Annexure C	Seed collection m) Collection of seed on the Conservation Area for non-commercial use in accordance with Guidelines and Codes of Practice as given in the Florabank guidelines (http://www.florabank.org.au), and the following limitations and permissions: i) Collect seed in the Conservation Area only if seed of the particular species and genotype is not available elsewhere, or if the seed collected is intended for seedlings that will be planted within the Conservation Area or adjacent to the Conservation Area. ii) Seeds may be collected from within endangered ecological communities. iii) Seeds may not be collected from species individually listed in Schedules 1, 1A or 2 to the TSC Act without prior written approval from the Chief-Executive, or under a licence granted under section 132C of the NPW Act or section 91 of the TSC Act. iv) Seeds may be collected from any protected species listed in Schedule 13 to the NPW Act. v) Seeds may be collected from any other native species.	6.1.1.3.7
CAs – Wambo Coal Terminal RWEP and RWEAs	Annexure C	Cultural heritage  o) Recording and management of any newly identified Aboriginal Objects, in consultation with OEH (and the Aboriginal community where applicable).	6.1.1.3.10
CAs – Wambo	Annexure C	Visitation and research	6.1.1.3.11



Approval	Condition	Requirement	Section
Coal Terminal RWEP and RWEAs		p) Visitation, research and community use at a level that does not adversely impact on the Conservation Values or the amenity of the Owner. Research projects must be discussed with OEH before being carried out.	
CAs – Wambo Coal Terminal RWEP and RWEAs	Annexure C	Development q) Carrying out any development as described in the Conservation Agreement and maintaining development (including existing fire trails, access trails and infrastructure), with the following conditions: i) clear a corridor not greater than 3 metres wide during construction or for maintenance for the installation of fences or other agreed rural structures; ii) construct and maintain fences to ensure they are stockproof; iii) move fallen timber and any other obstructions to maintain access; iv) where clearing is necessary, undertake all works in a manner that minimises disturbance to soil and hydrological characteristics; and v) remove old fences and close unwanted tracks within the Conservation Area and facilitate restoration of native vegetation by allowing natural regeneration.	6.1.1.3.12
CAs – Wambo Coal Terminal RWEP and RWEAs	Annexure D	Monitoring Program  (a) The Owner must instruct a suitably qualified ecologist (Ecologist) to undertake a monitoring event in each year, beginning in 2015 (Monitoring Event).	7.2
CAs – Wambo Coal Terminal RWEP and RWEAs	Annexure D	(b) Each Monitoring Event must include: i) photo monitoring - a photo is required to be taken at each of the two monitoring photo points. Photos must be taken from the exact location and bearing to allow subsequent comparison and assessment. Photo point locations are provided in Table 1 of Annexure D to the Conservation Agreement (below). Baseline photographs are provided in Annexure A to the Conservation Agreement; ii) quadrant monitoring – quadrant data must be collected at each of the two floristic quadrat monitoring sites. Quadrant locations and baseline quadrat scores in October 2015 are shown in tables 1 and 2 of Annexure D. Results must be compared to baseline and benchmark quadrat. iii) a walk through assessment to record opportunistic sightings within the Conservation Area including: i. fire events or management ii. weeds (including compiling a list of exotic species and recording new weed infestations including location and extent) iii. pest animals (species and location must be recorded, including evidence of pest animals such as burrows, scats or disturbance) iv. visitor impact and vehicle access (including evidence of any recent usage, and the presence of any new access tracks) v. rubbish dumping vi. natural regeneration of previously disturbed areas; and vii. sightings of threatened species.	7.2
CAs – Wambo Coal Terminal RWEP and RWEAs	Annexure D	<ul> <li>(c) After each Monitoring Event, the Ecologist must produce a monitoring report on the Conservation Area of each year, beginning in [2016] (Monitoring Report).</li> <li>The Monitoring Report must include:</li> <li>1. a description of all completed management actions undertaken in the previous 12 month period;</li> <li>2. copies of all receipts from third party contractors engaged by the Owner to undertake management actions listed in items 1 and 2 of Annexure C to the Conservation Agreement;</li> <li>3. completed monitoring data sheets (including photographs) using the template provided in Table 4 of Annexure D to the Conservation Agreement;</li> </ul>	11.3



Approval	Condition	Requirement	Section
		<ul> <li>4. a discussion of the changes recorded at monitoring points and quadrats;</li> <li>5. a discussion of the condition of Conservation Values;</li> <li>6. a discussion of effectiveness of any management actions implemented; and</li> <li>7. recommendations and proposed management actions to be performed in following year.</li> <li>The Monitoring Report must be submitted to OEH within 14 days of it being received by the Owner.</li> </ul>	



APPENDIX B CORRESPONDENCE WITH REGULATORY AUTHORITIES





DOC19/198692-20 DA 305-7-2003 MOD 17

> Ms Melanie Hollis Senior Planning Officer Resource Assessments & Planning Services Department of Planning & Environment melanie.hollis@planning.nsw.gov.au

#### Dear Melanie

#### Wambo South Bates Extension - Amended Extraction Plan for Longwalls 17 to 20

I refer to your e-mail dated 8 March 2019 from the Department of Planning and Environment inviting the Office of Environment and Heritage (OEH) to comment on Wambo's amended *South Bates Extraction Plan for Longwalls 17 to 20.* The plan has been updated to accommodate the shortened longwall panels that will finish 25 to 210 metres earlier in their northern ends than was originally planned. The change will reduce the subsidence impact of those longwall panels.

OEH reviewed the updated *Biodiversity Management Plan* (BMP) (Version 15: Dated February 2019) and *Heritage Management Plan* (Version 6: Dated February 2019) for longwalls 17 to 20. OEH's recommendations are provided in **Attachment A** and detailed comments are provided in **Attachment B**. If you require any further information regarding this matter, please contact Robert Gibson, Regional Biodiversity Conservation Officer, on 4927 3154 or via email at rog.hcc@environment.nsw.gov.au.

Yours sincerely

1 April 2019

STEVEN COX Senior Team Leader Planning Hunter Central Coast Branch Conservation and Regional Delivery Division

Contact officer: ROBERT GIBSON

02 4927 3154

Enclosure: Attachments A and B

Locked Bag 1002 Dangar NSW 2309 Level 4, 26 Honeysuckle Drive Newcastle NSW 2300 ABN 30 841 387 271 www.environment.nsw.gov.au



Page 2

#### Attachment A

# **OEH's recommendations**

# Wambo South Bates Extension – amended extraction plan for longwalls 17 to 20

- OEH recommends that Kikuyu is not planted within 50 metres of woodland restoration areas to enable plantings of woodland species to become established, and that this is noted when the Mine Operation Plan is next reviewed.
- OEH recommends that the lists of native plant species include additional indigenous species to help with nitrogen-fixation and increase species and structural diversity in rehabilitated woodland corridors and rehabilitated native pastures.
- 3. OEH recommends that the figures in the approved South Bates Extension Underground Mine Extraction Plan Longwalls 17 to 20 Appendix D Heritage Management Plan (Peabody 2019) should be updated to show the proposed mine layout changes for Longwalls 17 to 20.



Page 3

Attachment B

#### **OEH's detailed comments**

# Wambo South Bates Extension – amended extraction plan for longwalls 17 to 20

## **Biodiversity**

 Kikuyu adjacent to woodland revegetation areas will hamper woodland plant establishment

Most of OEH's recommendations from our letter dated 16 August 2016 (presented in Appendix B of the revised Biodiversity Management Plan (BMP)) have been implemented. However, the plant species mixes for revegetation given in Appendix G of the BMP have not changed since the 2016 version. OEH notes that this list comes from the *Mine Operation Plan 2015-2020*. The 'Cover Crop and Pasture Species List' (on the un-numbered page that is page 155 of the 188-page document) includes Kikuyu (*Cenchrus clandestinus*). Kikuyu is an aggressive exotic grass that can outcompete woody plants. OEH recommends that it is not included in the pasture mix within 50 metres of woodland revegetation areas to enable woodland plants to become established

#### Recommendation 1

OEH recommends that Kikuyu is not planted within 50 metres of woodland restoration areas to enable plantings of woodland species to become established, and that this is noted when the Mine Operation Plan is next reviewed.

2. Native Woodland corridor and native grassland revegetation planting mixes requires more plant diversity

The 'Provisional Species List for Woodland Corridors' in Appendix G of the BMP (on an unnumbered page that is page 154 out of the 188-page report) has a short list of four native herbs in the planting mix. OEH recommends that a greater diversity of herbs is added to the species list, such as small native nitrogen fixers like species of *Glycine*, *Desmodium*, *Kennedia*, *Chorizema*, etc. are included to help boost nutrient recycling and soil amelioration. Similarly, the 'Provisional Species List for Pastures' given on page 155 of the 188-page document, contains only grasses, and would benefit from the inclusion of native herb species, such as *Glycine* and *Desmodium* to help with Nitrogen-enrichment, and forbs, like species of *Vittadinia* or *Chrysocephalum* to make the grasslands more floristically and structurally diverse.

#### Recommendation 2

OEH recommends that the lists of native plant species include additional indigenous species to help with nitrogen-fixation and increase species and structural diversity in rehabilitated woodland corridors and rehabilitated native pastures.

#### Aboriginal cultural heritage

3. The approved extraction plan figures for Longwall 17 to 20 should be updated

OEH is satisfied that the proposed reduction in extraction area and shortening of Longwall Panels 17 to 20 will generally reduce the subsidence impacts in areas no longer proposed for extraction above the previous finishing ends of the longwalls. The predicted subsidence impacts to Artefact Scatter Site 231 will therefore be reduced. There is no change to the predicted subsidence impacts to previously recorded rock shelter with PAD sites, scarred tree sites or other artefact sites within the South Bates Extension Underground Mine Project Area. OEH considers that the proposed variation to Extraction Plan Longwall Panels 17 to 20 is unlikely to adversely affect



Page 4

Aboriginal cultural heritage within the South Bates Extension Underground Mine Longwalls 17 to 20

The figures in the approved South Bates Extension Underground Mine Extraction Plan Longwalls 17 to 20, Appendix D Heritage Management Plan (Peabody 2019) should be updated to show the mine layout changes for Longwalls 17 to 20.

# Recommendation 3

OEH recommends that the figures in the approved *South Bates Extension Underground Mine Extraction Plan Longwalls 17 to 20, Appendix D Heritage Management Plan* (Peabody 2019) should be updated to show the proposed mine layout changes for Longwalls 17 to 20.



Planning Services
Resource Assessments

Contact: Megan Dawson Phone: 9274 6391

Email:

megan dawson@planning.nsw.gov.au

Mr Steven Peart Environment & Community Manager Wambo Coal Pty Ltd PMB 1 SINGLETON NSW 2330

Steve Dear Mr Peart

# South Bates Underground Mine Extraction Plan Longwalls 11 to 16 - Approval

I refer to your correspondence of 21 July 2017 submitting a revised Extraction Plan (dated July 2017) and sub-plans for Longwalls 11 to 16 at the South Bates Underground Mine, submitted in accordance with conditions 22C and 22D of Schedule 4 of the Wambo Coal Mine development consent (DA 305-7-2003). I note that the Extraction Plan has been revised to address the issues raised in the Department's conditional approval of 16 May 2017.

The Department notes that this revised Extraction Plan includes a modified layout for Longwalls 14 to 16 compared to the original Extraction Plan and the layout presented in the *South Bates (Wambo Seam) Underground Mine Modification Environmental Assessment* (EA), dated August 2015 for Modification 15, due to geological and operational constraints. The Department and the Division of Resources and Geoscience (DRG) have reviewed the modified layout and are satisfied that the changes are appropriate considering the constraints. The impacts would result in similar or lessened subsidence-related impacts than those assessed and can be characterised as being "generally in accordance" with the EA and the development consent.

The Department has also reviewed the revised Extraction Plan and its sub-plans and is satisfied that they generally meet the requirements of the development consent, with the exception of the site-wide water management sub-plans (WMPs) in Appendix A that were also prepared to address conditions 32 to 35 of Schedule 4. These WMPs are unable to be approved until they are updated following consultation with DPI-Water. In the interim, Wambo Coal must continue to operate under its currently approved WMPs (dated October 2015).

The Department also acknowledges that DRG has confirmed it is satisfied with the revised Extraction Plan in accordance with condition 22C(g) of Schedule 4. Accordingly, the Secretary approves the revised Extraction Plan, including the modified layout, under conditions 22C and 22D of Schedule 4 and the site-wide Biodiversity Management Plan in Appendix C under condition 44 of Schedule 4, but excluding the WMPs in Appendix A.

If you wish to discuss this matter further, please contact Megan Dawson at the details listed above.

Yours sincerely

Howard Reed

11.10-17

**Director Resource Assessments** 

as the Secretary's nominee

Howard Reed



Summary of Comments Received on the BMP from DPE

Comment	Consideration of Comment
Department of Planning and Environment – 5 J	ulv 2017
Please clarify how WCPL has addressed OEH's comments in Appendix B.	Further details on consultation have been provided in Section 2.1.
Please also include details of the consultation undertaken with OEH in November 2016.	Correspondence to OEH on 12 October 2016 and from OEH on 1 November 2016 have been provided in Appendix B.
	OEH advised on 1 November 2016 that Rev 12 of the BMP incorporated the changes made to address the OEH's comments provided on 22 July 2016.
Exploration is not specifically described in 6.1.1.3.8.	Section 6.1.1.3.8 has been revised to make it clearer that the BMP would require revision prior to any future exploration activities in the RWEAs.
	There are no current planned exploration activities within the RWEAs, and therefore WCPL is seeking to stage this component of the plan.
BMP should be updated to reflect the October 2016 modification.	The BMP has been revised to incorporate MOD 12 (approved in December 2016) (e.g. in Table 1 and Figure 2).
References to internal procedures must be caveated with a statement of assurance.	Description of the Surface Disturbance Protocol (SDP) procedure in Section 6.5.1 has been revised to reflect this is an internal procedure.
Review and revise the BMP to ensure the language of the management plan is clear about what will be done, why, when it is going to be done and who is going to do it.	The BMP has been reviewed so that tasks are clearly defined. Section 12.0 includes a list of responsibilities for key tasks.
Section 1 would benefit from a summary of all approved surface disturbance areas.	An additional section (Section 1.5) has been included to describe approved surface disturbance activities.
Section 6.5 would benefit from a figure showing locations of approved surface disturbance (consistent with the MOD 12 EA) and sensitive areas (e.g. RWEAs).	Section 6.5 has been revised to refer back to the new section (Section 1.5) included in the BMP.
Within the VCP and TSMP it is unclear when WCPL will consider relocating the works to avoid direct impacts (as stated in the EA).	Section 3.2.2 of the TSMP has been revised to include additional detail.
Please also clarify how will WCPL use the outcomes of the VCP and TSMP to 'minimise impacts on both non-threatened and threatened flora and fauna (Section 6.5.2)'	
Section 6.0 of the Vegetation Clearance Protocol states that where weed coverage exceeds the approved completion criteria management measures will be implemented to reduce infestation level. However, control of weeds specifically during clearance activities is not described.	Section 6.0 of the VCP has been revised to include additional detail.



Comment	Consideration of Comment
Figure 10 shows "floristic and habitat monitoring sites" but there is no description of habitat monitoring.	BioMetric monitoring assesses both the condition of vegetation and habitat values. Monitoring parameters that reflect habitat values include the number of trees with hollows (HBT), length of fallen logs (FL) and vegetation cover.
	The habitat component of BioMetric monitoring is described in Section 7.1.2. Table 25 and Section 7.2.1.3 of the BMP has been revised to also note the habitat component of BioMetric monitoring.
Investigation of other areas to be included in the Program, including the <i>Acacia anuera</i> Community (Community 15) and the Southern Area is not described in the BMP.	Further detail has been included in Section 4.2.1.
Section 6.1.1 describes enhancement activities (fencing, native vegetation restoration etc), however they do not appear to be specifically based on a habitat assessment as required by the consent condition.	Section 6.1.1 has been revised to describe that the enhancement measures in the CAs were developed on the basis of a habitat assessment of the RWEAs.
Section 6.1.1 requires more clarity regarding the difference between "permitted" and "non-permitted" activities within the RWEAs. For example, non-permitted activities include "Any act or omission that may harm any native fauna, native plants, their habitats" and permitted activities includes "approved surface disturbance" (which has not been clearly defined), "thinning of indigenous vegetation" and hazard reduction burns. Also, section 6.1.1.3.4 "Use of Timber" states that "WCPL may harvest fallen non-hollow wood in amounts necessary for heating WCPL's dwellings on the Land and camp fires on the Conservation Area and for fencing the Conservation Area" which is inconsistent with non-permitted activities including "the removal of any biological or inorganic component of the RWEAs".	Section 6.1.1.2 provides a list of activities not permitted within the RWEAs <u>unless provided for under the CA</u> .  Therefore, approved surface disturbance, hazard reduction burns, thinning of indigenous vegetation and collection of timber is permissible within the RWEAs as these activities are explicitly identified in the CA. This has been clarified in Section 6.1.1.2 by including a reference to Section 6.1.1.3.
Please update the BMP to include RWEA E.	The BMP has been revised to include reference to RWEA E. WCPL is in the process of securing RWEA E as required under Condition 41, Schedule 4 of the Development Consent (DA 305-7-2003). The BMP will be revised with further detail on the management of RWEA E, once it has been agreed with the OEH.

Mr Steven Peart Manager: Environment and Community Peabody Energy Private Mail Bag 1 SINGLETON NSW 2330

# Wambo Coal Mine Extension (EPBC 2003/1138)

#### Dear Mr Peart

Thank you for your email dated 25 July 2016 to the Department, seeking approval of the *Wambo Coal Biodiversity Management Plan* – WA-ENV-MNP-506 – *Rev 10, June 2016*, in accordance with condition 2 and 3 of the approval decision dated 23 November 2004.

Officers of this Department have reviewed and advised me on the *Wambo Coal Biodiversity Management Plan* – WA-ENV-MNP-506 – *Rev 10, June 2016.* On this basis, and as a delegate of the Minister for the Environment and Energy, I have decided to approve the *Wambo Coal Biodiversity Management Plan* – WA-ENV-MNP-506 – *Rev 10, June 2016.* As I have approved a revised version of the plan, you are now required to implement the plan.

In accordance with EPBC 2003/1138 condition 5, if the approval holder wants to act other than in accordance with this approved plan, the approval holder may submit a revised plan for approval. Until the Minister or his delegate has approved the revised plan, the approved version of the plan must continue to be implemented.

Should you require any further information please contact Alexandra Cooper, on 02 6274 1028 or by email: post.approvals@environment.gov.au.

Yours sincerely

Monica Collins

**Assistant Secretary** 

Compliance & Enforcement Branch

November 2016

Morin

**Environment Standards Division** 

#### Subject:

RE: Wambo Coal Pty. Ltd. Biodiversity Management Plan (Rev 12)

From: Richard Bath [mailto:Richard.Bath@environment.nsw.gov.au]

Sent: Tuesday, 1 November 2016 2:46 PM

To: Egan, Harry D.

Subject: RE: Wambo Coal Pty. Ltd. Biodiversity Management Plan (Rev 12)

#### Hi Harry

Thank you for providing the latest revision of the Biodiversity Management Plan. It is noted that this revision of the BMP incorporates the changes made to address the OEH's

comments provided on 22 July 2016 and includes additional changes to the description of subsidence management and monitoring. Due to current workloads OEH will not be providing additional comments on this latest version of the plan.

#### Regards

Richard Bath

Senior Team Leader Planning
Hunter Central Coast Region
Regional Operations Group
Office of Environment and Heritage
Locked Bag 1002 Dangar NSW 2309
(Level 4/26 Honeysuckle Drive Newcastle)
T: 4927 3152

M: 0408 266 986

W: www.environment.nsw.gov.au

From: Steve Lewer

Sent: Friday, 28 October 2016 3:00 PM

To: Richard Bath < Richard.Bath@environment.nsw.gov.au>

Subject: FW: Wambo Coal Pty. Ltd. Biodiversity Management Plan (Rev 12)

From: Egan, Harry D. [mailto:HEgan@peabodyenergy.com]

Sent: Friday, 28 October 2016 2:20 PM

To: Steve Lewer <<u>Steve.Lewer@environment.nsw.gov.au</u>>

Cc: Peart, Steven D <SPeart@peabodyenergy.com>

Subject: Wambo Coal Pty. Ltd. Biodiversity Management Plan (Rev 12)

Steve,

Please find attached the Wambo Coal Pty. Ltd. Biodiversity Management Plan (Rev 12) for the Office of Environment and Heritage's review and comment.

If you have any queries with the attached please contact Steve Peart (Manager: Environment and Community) on 6570 2209.

# **Harry Egan**

Environmental Advisor - Peabody Energy

**Wambo Coal** 

Jerry's Plain Rd, Warkworth Via Singleton, NSW, 2330

Office: +61 (0)2 6570 2217 | Mobile: +61 (0)439 219 552 | hegan@peabodyenergy.com



# 12 October 2016

**WAMBO COAL PTY LTD** 

ABN: 13 000 668 057

Level 13, BOQ Centre 259 Queen Street Brisbane, Queensland 4000 PMB 1 Singleton, NSW 2330 Australia Tel + 61 (0) 2 6570 2200 Fax + 61 (0) 2 6570 2290

Mr. Steve Lewer A/Senior Team Leader Planning Hunter Central Coast Region Office of Environment and Heritage Level 4/26 Honey Suckle Drive Singleton NSW 2300

# **RE: WCPL Biodiversity Management Plan (Rev 10)**

Dear Steve.

Thank you for your recent feedback on the WCPL Biodiversity Management Plan (BMP) Revision 10, which was submitted to the Office of Environment and Heritage (OEH) on the 22 July 2016.

WCPL has updated the BMP to address OEH's comments in relation to the proposed outcomes of the BMP and recommendations for minor amendments to the document. A table summarising WCPL's response is attached (**Table 1**) along with a copy of the revised draft BMP (Rev 11) (**Attachment A**).

The Department of the Environment and Energy (DEE) is also currently reviewing the WCPL BMP (Rev 10). Consolidation of both OEH and DEE comments will be made prior to submitting the BMP (Rev 11) for approval to the Department of Planning and Environment. A copy of this revision will be provided to both OEH and DEE.

Should you have any further queries or wish to discuss any of the changes, please don't hesitate to contact me on (02) 6570 2209.

Kind Regards

Steven Peart

Manager: Environment & Community

Wambo Coal Pty Ltd (02) 6570 2209 Mob: 0448 082 987

speart@peabodyenergy.com

Table 1: Response to OEH Comments on the BMP (Rev 10)

Comment	Response
Section 1.2 and 1.3 Purpose and Scope	A new section has been included in the BMP detailing the relationship with
OEH requested that clarification be provided on how the BMP fits with	WCPL's other environmental management plans (see Section 1.4).
Wambo's other management plans pertaining to biodiversity on the mine	
site.	
Section 3.6 Flora and Fauna Habitat	The colours used on Figures 3 and 5 have been changed to make it easier for
OEH recommended that the colour ramp used in Figure 3 and Figure 5 be	readers to understand the different mapped vegetation communities.
changed to make it easier for readers to understand the different mapped	
vegetation communities.	
Section 3.6.1 Threatened Flora and Endangered Plant Populations	Table 3 (Flora Species Surveyed) has been updated to include threatened flora
OEH recommended adding a section on threatened flora species	species found within the mapped PCTs on the mine site.
(including endangered populations) on the mine site.	
Section 3.6.5 Landscape Function Analysis (LFA)	An introductory paragraph on LFA has been included in Section 3.6.5, describing
OEH requested adding the following:	what LFA is and why is has been used.
<ul> <li>Clarification on why LFA was chosen;</li> </ul>	
<ul> <li>Further discussion of the results presented in Tables 6-9;</li> </ul>	Further discussion of the results presented in Tables 6-9 has been included in
Additional cross referencing in the text; and	Section 3.6.5, along with figures showing these results graphically (Figures 4-7).
Citation of Tongway and Hingley (2004).	
	Additional cross referencing (to other sections of the BMP relevant to LFA) and
	citing of Tongway and Hingley (2004) has also been added.
Section 3.6.6 Biometric Vegetation Monitoring	An introductory paragraph on BioMetric has been included in Section 3.6.6,
OEH recommended adding the following:	describing what BioMetric is and why is has been used.
Further information on why biometric vegetation monitoring was	
chosen and citing background papers on the methodology;	The number of vegetation quadrats (plots) established for each PCT is included
A table showing how many vegetation quadrats were established	in Appendix C (refer Baseline Floristic Results for RWEAs table and Baseline

Comment	Response
in each Plant Community Type (PCT);	Floristic Results for Woodland Rehabilitation Areas table).
The inclusion of benchmark values and what is the intended	
PCT(s) for the post-mine rehabilitation;	Section 5.1 describes the development of completion criteria for biometric
Presenting the lowest and highest values measured in the	assessment at the Mine. This completion criteria was developed using OEH's benchmark values and WCPL's baseline data. Benchmark values have been
quadrats (rather than averages);	
Details on timing and environmental conditions present when	added to Table 16 and text has been added to this section to clarify the
quadrats were taken; and	development of the completion criteria and the intended PCTs for the post-mine rehabilitation. Additional text has also been added to Section 6.1.2 regarding
<ul> <li>Copies of the raw completed field sheets (e.g. as an appendix).</li> </ul>	WCPL's intent to re-establish appropriate PCTs in woodland rehabilitation areas.
	WCFL's intent to re-establish appropriate FCTs in woodiand renabilitation areas.
	The highest and lowest values measured in each quadrat are provided in the
	baseline data tables in Appendix C.
	sassimo data tasiss in rippondix e.
	Details of the timing and climatic conditions present during the 2015 baseline
	monitoring have been included in Section 3.6.6.
	Copies of the raw completed field sheets from the biodiversity monitoring
	program will be provided in the appendices of WCPL's Annual Review reports.
Section 3.6.7 Photo Point Monitoring in RWEAs	The "Notes" section on the Photo Monitoring Point Baseline Photos in Appendix
OEH requested that the main species in each photo be identified.	E has been updated to include the main species identified in each photo.
Section 4.2 Biodiversity Management Domains	Noted. The management actions contained within Section 4.2.1 of the BMP for
OEH commented on the importance of ensuring consistency between the	RWEAs are consistent with the conditions of the draft CAs and therefore will be
management actions in the BMP (particularly those outlined in Section 6)	consistent with the individual management plans to be attached to the CAs.
and the individual management plans for the Conservation Agreements	
(CAs).	Note: WCPL has removed the fifth domain "Buffer Areas" from the bullet points in
	Section 4.1 as buffer areas are combined with grazing areas in one domain i.e.

Comment	Response
	"Buffer/Grazing Areas".
Section 4.2.2 Open Cut Woodland Revegetation Areas	Clarification on the intended PCTs for rehabilitation areas has been included in
OEH requested clarification on what PCTs are intended to be recreated	Sections 5.1 and 6.1.2.
on the post-mine landscape and where they are planned to occur.	
Section 5.1 Biometric Assessment	It is noted that the title of Table 15 (Rev10) was incorrect i.e. "Site Value Scores
OEH requested clarification on where the classification of site value	and Condition States". The title should read "Colour Ranking System for Floristic
scores and condition states (Table 15) and the completion criteria targets	Attributes and Performance Targets" - this has been amended in Rev11.
(Table 17) come from and what they are based on.	
	Table 15 in the WCPL Biodiversity Management Plan (BMP) is a modified
OEH also noted the effects that local factors, such as when surveys are	version of Table 2 Scoring and weighting of the site attributes from the
undertaken and local soil moisture conditions, can play on the results of	BioBanking Assessment Methodology 2014 (BBAM). The key modifications
some site attribute scores.	were the removal of fallen logs and the number of hollow bearing trees site
	attributes. These attributes were removed as they are considered unlikely to
	change significantly on a year to year basis from baseline conditions. Site
	attribute scores as outlined in BBAM range from 0 (low) to 3 (high) and for Table
	15 in the BMP, these scores were graded from 0 (Red - needs greater
	improvement) to 3 (Green - excellent within target range).
	De Table 47 as suisting was allowed as behiltering assess hower beauty decisioned and
	Re Table 17, as existing woodland rehabilitation areas have been designed and
	implemented applying old techniques that do not reflect the current best practice
	of utilising species of local provenance, performance criteria for these older
	rehabilitation areas has been developed by modifying condition benchmarks for
	Grey-Box-Slaty Box shrub-grass woodland on sandstone slopes of the upper Hunter and Sydney Basin, which is expected to have a similar vegetation
	structure, albeit different species composition, to the mature rehabilitated
	woodland community.
	woodiand community.

Comment	Response
Section 7.0 Biodiversity Monitoring Program	Avifauna surveys are undertaken in spring each year, using sites established for
OEH recommended that Wambo commit to undertaking additional	the terrestrial fauna surveys. Additional avifauna surveys are undertaken in
targeted searches for Swift Parrots and Regent Honeyeaters during any	winter (alternate years) to target the Swift Parrot and the Regent Honeyeater.
times of local influxes to the Hunter Valley and/or during the flowering of	This is consistent with WCPL's currently approved FFMP – no change is
key eucalypt species in the region such as Spotted Gums.	proposed in the BMP. No additional targeted searches are proposed as part of
	the annual biodiversity monitoring program.
Section 7.3 Data Management Review	By law, WCPL must maintain monitoring records onsite for at least 4 years
OEH questioned the period of time monitoring records are to be retained	however monitoring results are stored and used for as long as is required to
onsite and recommended that records are retained on site or provided in	enable WCPL to report on WCPL's ongoing performance against its statutory
full on Wambo's website in accordance with the conditions of consent.	requirements. Monitoring results for the annual biodiversity monitoring program
	are included in WCPL's Annual Review reports, which are publically available on
OEH recommended that the review of monitoring data include appropriate	WCPL's website. Where relevant, statistical analysis (including any underlying
statistical analysis e.g. the Analysis of Similarity (ANOSIM) and that the	assumptions) will also be included in the Annual Review reports. Text has been
results of any monitoring, analysis and underlying assumptions are made	added to Section 7.3 to this effect.
publically available.	
Section 11.2 and 11.3 Annual Review and Conservation Area	Any statistical analysis and associated underlying assumptions will be included in
Monitoring Report	WCPL's Annual Review reports. Text has been added to Section 11.2 to this
OEH recommended that the raw monitoring data, any statistical analysis	effect.
and the assumptions behind them, be included in the above mentioned	
reports and be made publically available on Wambo's website.	WCPL's Conservation Area Monitoring Reports will include any relevant
	information to satisfy the requirements of Annexure D of WCPL's Conservation
	Agreements.
Appendix G Species List for Rehabilitation	Kikuyu is not included in the WCPL MOP 2015 – 2020 Amendment C Table 17:
OEH recommended against the inclusion of Kikuyu where it is likely to	Provision Species List for Woodland Corridors. Kikuyu is included in the WCPL
invade adjacent woodland restoration areas. OEH also suggested the	pasture mix due to its suitability for landform stabilisation and grazing purposes.
addition of some small native nitrogen fixers and daisies.	Its inclusion in rehabilitation adjacent to woodland corridors is currently being

Comment	Response				
	reassessed in light of OEH comments.				
	WCPL notes OEH recommendation for the inclusion of small native nitrogen fixers and daisies and will consider their inclusion during the next MOP review.				
Definitions					
OEH suggested rewording some statements throughout the document to	WCPL has reviewed the document and reworded some statements where				
make them more prescriptive and measurable.	appropriate.				
Conclusions					
OEH suggested that the BMP could be strengthened by:	Refer to responses above.				
<ul> <li>Clarifying or enhancing the rational for some monitoring techniques; and</li> </ul>					
<ul> <li>Including additional cross referencing to link related sections of the BMP</li> </ul>					



DOC16/386436-1 DA 305-7-2003

Mr Steven Peart
Manager: Environment & Community
Wambo Coal Pty Limited
speart@peabodyenergy.com

Dear Mr Peart

#### RE: REVIEW OF WAMBO COAL PTY LIMITED 2016 BIODIVERSITY MANAGEMENT PLAN

I refer to your letter dated 22 July 2016 requesting review and comment on the Biodiversity Management Plan (BMP) for the Wambo Mine. The Office of Environment and Heritage (OEH) understands that this BMP has been prepared to comply with Schedule 4 Conditions 44 to 48 of the Wambo Coal Pty Limited Development Consent (DA 305-7-2003) that was reissued by Department of Planning and Environment in October 2014 (MOD 15).

The Office of Environment and Heritage (OEH) encourages the development of such plans to ensure that proponents have determined how they will meet their statutory obligations and designated environmental objectives. However, OEH does not approve or endorse these documents as our role is to set environmental objectives for environmental/conservation management, not to be directly involved in the development of strategies to achieve those objectives. In this instance, OEH provides some advice in relation to proposed outcomes of the Biodiversity Management Plan and also recommends that some details are updated. These comments are provided in **Attachment 1**.

If you require any further information regarding this matter please contact Robert Gibson, Regional Biodiversity Conservation Officer, on 4927 3154.

Yours sincerely

STEVE LEWER

A/Senior Team Leader Planning, Hunter Central Coast Region

1 6 AUG 2016

**Regional Operations** 

Enclosure: Attachment 1

# ATTACHMENT 1: OEH REVIEW OF WAMBO COAL PTY LIMITED'S 2016 BIODIVERSITY MANAGEMENT PLAN

The Office of Environment and Heritage (OEH) has reviewed the 2016 'Biodiversity Management Plan' (BMP) for the Wambo mine site. OEH understands that this document replaces the 'Flora and Fauna Management Plan' that was originally required under Schedule 4 Consent Conditions 44 to 50 inclusive. Comments on the BMP are provided below:

# **BIODIVERSITY MANAGEMENT PLAN 2016**

#### Section 1.2 and 1.3 Purpose and Scope

The Wambo BMP is one of several management plans that pertain to biodiversity on the Wambo Mine Site (e.g. Bushfire Management Plan, Wambo Mine Operation Plan and Rehabilitation Management Plan, WCPL's Water Management Plan). It is not clear how the BMP fits with those plans and whether there are any gaps or conflicts.

#### Section 3.6 Flora and Fauna Habitat

The colour ramp used in Figure 3 'Floristic Communities' (and Figure 5) included some very similar colours, e.g. shades of pink and purple for 'Bulloak Grassy Woodland', 'River Oak Riparian Woodland' and 'Spotted Gum – Narrow-leaved Ironbark - Grey Box Woodland' that are weakly discernible in the legend, but when placed in a different context on the map there is ambiguity in differentiating these vegetation communities. OEH recommends that the colour ramp of the vegetation maps in the BMP are changed, perhaps to include some non-solid polygon fill, such as stripes of differing spacing and orientation, or perhaps stippling, or both in order to make it easier for any reader of the report to be able to understand which vegetation community has been mapped where.

# Section 3.6.5 Landscape Function Analysis

Why was Landscape Function Analysis (LFA) chosen? A sentence or two to state the objective of this approach would be useful (and cross-references to Sections 5.3 and 7.1.1). Also, a cross-reference in this section to Figure 7 (the map showing the location of LFA plots) would help in this section. There appears to be no discussion on the LFA results presented in Tables 6, 7 and 8 – what do the numbers mean? It is clear that they change in time and space, but what does that mean? The citation of 'Tongway and Hingley (2004)' in this section would also help link this text to the key reference for this approach which is given in the References section on page 75.

# Section 3.6.1 Threatened Flora and Endangered Plant Populations

The BMP is missing a section on threatened flora species (including Endangered Populations) on the Wambo Mine Site. OEH recommends that this is added to the final document, for several species have been recorded in the Remnant Woodland Enhancement Areas (RWEAs), such as Tiger Orchid (Cymbidium canaliculatum), River Red Gum (Eucalyptus camaldulensis endangered population), Slaty Gum (Eucalyptus glaucina) and Small-flower Grevillea (Grevillea parviflora subsp. parviflora), all of which will require consideration in how those areas are managed, and thus how harm to those species or populations can be avoided. OEH therefore recommends that such a section is added to the BMP.

# Section 3.6.6 Biometric Vegetation Monitoring

The section on Biometric Vegetation Monitoring is too brief to glean the value of the work done to date. For starters, a sentence or two in the introductory paragraph on why Biometric Vegetation Monitoring was chosen, along with a citation to background papers on this methodology would help set the scene for the reader on what is being measured and why it is being measured (this could include copy and pasting some text from Section 7.1.2 which does not appear to be cross-referenced with Section 3.6.6). Additionally the following information would help put the results presented in Tables 10 and 11 in context:

- A table showing how many vegetation quadrats were established in each Plant Community Types (PCT) would help demonstrate sampling density and provide context to the range of values obtained for each site variable;
- b. The inclusion of the benchmark values (and what is the intended PCT or suite of PCTs planned for the post-mine rehabilitation?) would also help show how the sampled vegetation compares with what are considered to be site variables of vegetation in 'good to moderate' condition;

- c. Presenting the lowest and highest values measured in the quadrats, rather than presented in Tables 10 and 11 would help paint a clearer picture of what may be going on on-site which are not at all clear from the provision of averages alone;
- d. Details of when were the quadrats were undertaken and under what conditions would also be helpful? Seasonal and soil moisture factors play a large role in the growth rate, amount of biomass and therefore cover of groundcover plants, and ability to identify plants on site (e.g. tussock grasses) during plant survey, and all of these influence several of the site variable scores measured by using Biometric; and
- e. Provision of copies of the raw completed field sheets would present the clearest picture of what is occurring on site, including which species (rather than just tallies) have been recorded to paint a picture of the species that are doing well, and those that are not persisting and require more specialised management to assist their re-establishment. The raw field sheets could be provided as an appendix.

# Section 3.6.7 Photo Point Monitoring in RWEAs

The information presented here (and in appendix E) is good and would be improved if the 'notes' part of the description given for each photo also identified the main species in the photo (or the Section 3.6.7 included a cross-reference to where that information may be available).

# Section 4.2 Biodiversity Management Domains

Schedule 4, Condition 41 requires that the RWEAs will be secured by Conservation Agreements (CAs) under Section 69B of the *National Parks and Wildlife Act 1974*. No distinction is made in the consent for the duration of the CAs for those areas. OEH understands that the two draft Conservation Agreements for the Wambo biodiversity offset lands are nearing completion. Each of these Conservation Agreements will have their own management plans which will be placed on title of the lots covered. Therefore, it is important that the management actions in the BMP (particularly those outlined in Section 6) are consistent with the management plans for the Conservation Agreements as these will be part of the agreement listed on title in perpetuity.

# Section 4.2.2 Open Cut Woodland Revegetation Areas

The BMP is not explicit in PCTs that are intended to be recreated on the post-mine landscape on the Wambo Mine Site. OEH notes that "Provision Species Lists for Woodland Corridors" (in Appendix G) comprise species that locally dominant components of woodland vegetation in the central Hunter Valley and include species that very rarely occur together, such as White Box (*Eucalyptus albens*) and Slaty Box (*E. dawsonii*). In addition, if 'Narrow-leaved Ironbark – Bull Oak - Grey Box open forest' (in Table 17) is the only or primary native vegetation intended to be recreated (Sugar Gum (*E. cladocalyx*) is not native to New South Wales) this seems at odds with the species lists in Appendix G. Therefore it would be helpful to know what PCTs are intended to be recreated on the post-mine landscape, and where they are planned to occur.

#### Section 5.1 Biometric Assessment

It is unclear in the BMP where the classification of site value scores and condition states (Table 15) and the completion criteria targets (Table 17) come from or on what they are based. Also, as described in response to Section 3.6.6 (above), local factors such as when surveys were undertaken (season) and local soil moisture conditions (drought verses wet period) can play a large role in the results of some site attribute scores, particularly in relation to the groundcover.

# Section 7.0 Biodiversity Monitoring Program

OEH notes that the monitoring frequency and timing for birds in Table 24 is currently "Annually (Spring)" with additional surveys to target Swift Parrots and Regent Honeyeaters in "Alternate Years (Winter)". In relation to regent honeyeaters, the dramatic decline in numbers of this species across Australia means that detecting individuals these days is more about undertaking targeted searches rather than surveys in order to try and detect them. As such it is recommended that in addition to the annual spring and alternate year winter surveys it would be beneficial to include a commitment to "targeted searches for the species during any times of local influxes to the Hunter Valley and/or during the flowering of key eucalypt species in the region such as Spotted Gums (Corymbia maculata)". The Australian Government also has survey guidelines for threatened birds which may be helpful. These can be

downloaded at www.environment.gov.au/resource/survey-guidelines-australias-threatened-birds-guidelines-detecting-birds-listed-threatened

# Section 7.3 Data Management Review

In relation to the review of monitoring data OEH recommends that this includes appropriate statistical analysis as this will help identify trends before they necessarily become obvious on the ground, and can allow for early implementation of adaptive management. For example, the Analysis of Similarity ('ANOSIM') has often been used to assess changes in plant species composition in space and time (e.g. Brown, 2006; Wevill and Florentine, 2014; and Wilkins *et al.*, 2003). OEH recommends consideration of this type of analysis in the monitoring project; if appropriate in relation to the type of data gathered, the questions being asked and underlying assumptions. Further, OEH recommends that the results of any such monitoring, analysis and underlying assumptions are made publically available to allow more efficient sharing of lessons learnt that may be applied to other projects.

It is not clear why monitoring results are intended to be kept for only 4 years. OEH instead recommends that they are retained on site, or provided in full on its website in line with consent conditions 11 and 12 in Schedule 6 of the consent. The planned discarding of monitoring results seems at odds with the intent of monitoring to track progress towards planned objectives, and also in being able to apply adaptive management to ensure that lessons are not needed to be relearnt, and thus potentially reducing the resources needed to achieve specific outcomes (as is the objective of Section 8.0 of the BMP).

# Section 11.2 & 11.3 Annual Review and Conservation Area Monitoring Report

OEH supports the provision of monitoring data in the Annual Review report and the Conservation Area Monitoring Report. OEH recommends that the raw monitoring data, any statistical analysis and the assumptions behind them are included in these reports and are also available on the company's webpage where they are publically accessible.

# Appendix G Species List for Rehabilitation

OEH notes that the Provisional Species Lists for Pasture" for the grassland areas (page 119) includes Kikuyu (*Pennisetum clandestinum*). OEH recommends against the inclusion of this species where they are likely to invade adjacent woodland restoration areas. The addition of some small native Nitrogen fixers like *Glycine*, *Desmodium*, *Chorizema* spp., etc. could be useful. In relation to native pastures, some native daisies (Asteraceae) like *Vittadinia* spp. are readily available too and would make the grasslands more diverse. Mr Bill Baxter from Rio Tinto may be able to provide some additional advice here based on his experience with grassland rehabilitation.

## **Definitions**

Throughout the document there are examples where ambiguous descriptors are used. It would be beneficial if these were reworded to become prescriptive and measureable to improve future outcomes and accountability of the BMP. For example, Section 6.1.2 (page 43) states "Management measures that may be implemented within these Domains to improve biodiversity values are discussed below" and Section 6.1.2.6 states "Tubestock planting will be utilised where it is considered natural regeneration of native species is unlikely to occur in a timely manner". The BMP could be strengthened if statements such as these throughout the document were written in a more prescriptive manner to make it easier for these commitments to be assessed and accountable as the BMP is implemented.

#### Conclusions

The draft BMP provides some useful guidance to the management and monitoring of the Remnant Woodland Enhancement Areas and areas of post-mined landscape rehabilitation, however the rational for some techniques are not clear (particularly in the introductory sections of the document), and others could be enhanced for greater return on efforts. The current structure makes it difficult to see the big picture of the use of some techniques, e.g. Landscape Function Analysis, which could be better helped by more cross-referencing to link related section of the report together.

#### References:

Brown K. (2006) Control of Bulbil Watsonia, *Watsonia meriana* var. *meriana* invading a Banksia Woodland: effectiveness of 2,2-DPA and its impacts on native flora. *Ecological Management & Restoration* **7**, 69–71.

Wevill, T. and Florentine, S.K. (2014) An assessment of riparian restoration outcomes in two rural catchments in south-western Victoria: Focusing on tree and shrub species richness, structure and recruitment characteristics. *Ecological Management & Restoration* 15(2): 133-139

Wilkins, S., Keith, D.A. and Adams, P. (2003) Measuring success: Evaluating the restoration of a Grassy Eucalypt Woodland on the Cumberland Plain, Sydney, Australia. *Restoration Ecology* **11**(4): 498-503



Contact: Scott Brooks Phone: 6575 3401 Fax: 6575 3415

Email: scott.brooks@planning.nsw.gv.au

Our ref: 305-7-2003

The General Manager Wambo Mine PMB 1 SINGLETON NSW 2330

Attention: Troy Favell

**Dear Troy** 

# Wambo Coal – Approval of Management Plan

Thank you for forwarding the Flora & Fauna Management Plan Amendment A required under project approval DA 305-7-2003 for the Department's consideration. This amendment was required as an outcome of the Biodiversity Review conducted on the Wambo Mine in 2013.

The Department has reviewed this plan, and relevant attachments, and is satisfied that they generally address the requirements set out in the relevant conditions of the project approval, and outcomes of the Biodiversity Review. Consequently, I would like to advise you that the Secretary has approved the plan.

As agreed in the development of this amended plan, we are aware it does not follow the current draft guideline, but this will be addressed in the next revision of the plan in 2017.

Should you have any enquiries on this matter please contact Scott Brooks on (02) 6575 3401.

Yours sincerely

**Scott Brooks** 

Investigations (Lead), Compliance

As nominee for the Secretary, Planning & Environment

Singleton Office: P.O. Box 3145, Suite 14, Level 1, 1 Civic Avenue Singleton NSW 2330

Website: www.planning.nsw.gov.au



# APPENDIX C BASELINE DATA



**Baseline LFA Results - Landscape Organisation Index** 

Baseline LFA Results - Landscape Organisation Index										
LFA Monitoring Plot	2006	2007	2008	2009	2010	2011	2012	2013	2014	2015
Woodland Rel	nabilitatio	n								
3R	0.04	0.03	0.07	0.45	0.36	1	1	1	1	0.72
4R	0.08	0.22	0.26	0.52	0.56	0.68	0.73	0.81	0.59	0.82
6R	0.77	0.37	0.17	0.84	0.17	1	0.89	0.91	0.86	0.90
8R	0.05	0.05	0.04	0.45	0.23	0.51	1	1	0.56	0.65
Average	0.24	0.17	0.14	0.57	0.33	0.80	0.91	0.93	0.75	0.77
Pasture Rehal	oilitation									
1R	0.69	0.74	0.94	0.9	0.9	1	1	0.86	1	0.83
2R	0.57	0.45	0.89	0.89	1	1	1	0.86	0.94	0.68
5R	0.29	0.52	0.68	0.72	0.94	1	1	0.7	0.91	0.70
7R				0.94	1	1	1	0.85	0.99	0.97
9R				0.56	0.83	0.72	1	0.55	1	0.68
10R	0.6	0.62	0.85	0.91	0.89	1	1	0.67		0.89
16R	0.69	0.74	0.94	0.9	0.9	1	1	0.86	1	0.96
33R					1	1	1	0.77	0.98	0.98
34R					0.9	1	1	0.94	1	0.84
Average	0.54	0.58	0.76	0.85	0.94	0.97	1.00	0.79	0.98	0.84
North Wambo	Creek Div	ersion							•	•
17R	-	-	-	1	1	1	0.86	0.92	0.97	0.93
19R	-	-	0.25	1	1	1	1	1	0.69	0.71
21R	-	-	0.18	1	0.81	1	0.86	1.07	0.54	0.66
23R	-	-		0.6	0.63	0.85	0.84	0.84	0.7	0.41
25R*	-	-	-	-	-	-	-	-	-	0.45
26R*	-	-	-	-	-	-	-	-	-	0.55
27R*	-	-	-	-	-	-	-	-	-	0.35
28R*	-	-	-	-	-	-	-	-	-	0.43
Average			0.22	0.90	0.86	0.96	0.89	0.96	0.73	0.56
Wambo Creek										
14R*	-	-	-	-	-	-	-	-	-	0.67
* Now ringrion ro			·	l in 2015	1		1		Į.	

<sup>\*</sup> New riparian rehabilitation monitoring site added in 2015.



Baseline LFA Results - Stability Index

	_		Baselin	ne LFA Res	ults – Stab	ility Index				
LFA Monitoring Plot	2006	2007	2008	2009	2010	2011	2012	2013	2014	2015
Woodland Re	habilitatio	n								
3R	40.4	41.9	61.5	53.7	52.91	48	64.2	73.6	100.4	54.80
4R	48.8	50.3	61.5	52.5	52.39	54.2	66.2	70	61.5	60.50
6R	24.7	47.2	59.3	58.3	57.39	72.2	55.4	67.7	67.6	55.30
8R	45.9	43.2	49.6	58.7	50.91	56.4	61.5	58.8	59.8	55.7
Average	39.95	45.65	57.98	55.80	53.40	57.70	61.83	67.53	72.33	56.58
Pasture Reha	bilitation	1			•	•		•	•	
1R	52.7	65	66.1	65.68	66.44	65.6	53.9	70.3	71.7	58.1
2R	58	69.7	62.8	70.05	66.1	65.5	51.9	64.8	62.4	55.2
5R	57.3	57.4	52.6	64.84	61.95	62	66.4	59.1	61	57.40
7R				65.94	67.78	69.4	70	67.4	70.1	58.00
9R				50.2	57.91	55.8	50.9	65.4	61.3	59.80
10R	60.7	58.4	67	70.52	70.65	73.3	63.7	79.7		67.10
16R			44	78.47	67.22	72.2	71.1	78.6	68.9	61.80
33R					68.89	65	70.6	67.1	68.8	63.30
34R					64.13	68.3	73.2	68.9	42.5	59.60
Average	57.18	62.63	58.50	66.53	65.67	66.34	63.52	69.03	63.34	60.03
North Wambo	Creek Div	ersion								
17R	-	-	-	79	70	71.3	56.1	74.5	64	60.1
19R	-	-	53	71	61	65.6	57	54.3	55.1	53.8
21R	-	-	56	75	62	65.4	58.6	65.8	53.4	56.5
23R	-	-	53	52	48	52.6	44.9	45.9	50	51.4
25R*	-	-	-	-	-	-	-	-	-	52.1
26R*	-	-	-	-	-	-	-	-	-	54.2
27R*	-	-	-	-	-	-	-	-	-	52.1
28R*	-	-	-	-	-	-	-	-	-	45.9
Average		-	54	69.25	60.25	63.725	54.15	60.125	55.625	53.26
Wambo Creek	(									
14R*	-	-	-	-	-	-	-	-	-	52.3
* Now ringrion re	habilitation .		ita addad i	·						

<sup>\*</sup> New riparian rehabilitation monitoring site added in 2015.



# **Baseline LFA Results - Infiltration**

Baseline LFA Results - Infiltration													
LFA Monitoring Plot	2006	2007	2008	2009	2010	2011	2012	2013	2014	2015			
Woodland Rel	nabilitatio	n											
3R	25.8	20.7	29.4	28.23	24.74	28.2	28.5	26.6	63.3	37.6			
4R	30.4	23.9	29.8	25.85	30.32	35.5	35.1	43.2	38.5	42.5			
6R	16.3	30.9	31.7	43.38	56.66	44.5	27.3	46.2	49.3	48.3			
8R	22.4	16	28.2	27.58	26.4	27.3	25.4	33.6	36.9	33.3			
Average	23.73	22.88	29.78	31.26	34.53	33.88	29.08	37.40	47.00	40.43			
Pasture Rehabilitation													
1R	29.7	34.8	36.5	36.74	34.22	39.8	37.1	40.4	39.7	39.2			
2R	35	32.2	38.5	34.96	34.96	35.6	25.8	32.4	36	32.6			
5R	36.8	31.6	25.8	30.04	31.93	33.6	30.6	27.9	29.3	34.10			
7R	-	-	-	31.32	33.65	44.2	41.3	34.7	38.4	39.90			
9R	-	-	-	22.16	24.69	23.7	20.7	29.9	30.1	33.00			
10R	-	-	-	22.16	24.69	23.7	20.7	44.5		42.90			
16R	-	-	29.3	38.86	30.77	44.5	38.6	38.7	41.7	45.90			
33R	-	-	-	-	35.05	44.1	40.8	33.4	37.4	46.30			
34R	-	-	-	-	35.52	40.5	40.7	41.7	39.3	33.90			
Average	33.83	32.87	32.53	30.89	31.72	36.63	32.92	35.96	36.49	38.64			
North Wambo	Creek Div	ersion											
17R	-	-	-	37	36	41.2	27.7	38.4	38.4	37.6			
19R	-	-	27	42	33	30.7	25.1	19.6	23.1	27.7			
21R	-	-	33	47	23	33.2	30	28.4	24.2	33.70			
23R	-	-	30	27	26	29	18.4	23.3	25.7	30.1			
25R*	-	-	-	-	-	-	-	-	-	23.9			
26R*	-	-	-	-	-	-	-	-	-	28.1			
27R*	-	-	-	-	-	-	-	-	-	22.9			
28R*	-	-	-	-	-	-	-	-	-	26.1			
Average			30.00	38.25	29.50	33.53	25.30	27.43	27.85	28.76			
Wambo Creek													
14R*	-	-	-	-	-	-	-	-	-	45.0			

<sup>\*</sup> New riparian rehabilitation monitoring site added in 2015.



#### Baseline LFA Results -Nutrient Index

Baseline LFA Results –Nutrient Index												
LFA Monitoring Plot	2006	2007	2008	2009	2010	2011	2012	2013	2014	2015		
Woodland Ref	abilitatio	ı										
3R	12	15.2	24.4	20.66	22.51	25.7	25.8	20.1	55.5	29.2		
4R	15.6	15.9	24.9	20.65	23.12	34.1	34.5	41.2	30.7	39.6		
6R	12.1	24.9	27.6	37.76	47.28	42.7	26.6	40.5	44.3	37.8		
8R	15.1	13.3	15.1	22.23	23.27	25	27	26.6	29.3	29.2		
Average	13.70	17.33	23.00	25.33	29.05	31.88	28.48	32.10	39.95	33.95		
Pasture Rehabilitation												
1R	20.1	33.6	33.7	31.65	29.26	36.7	36.2	32.1	36.4	30		
2R	24.6	28.8	27.2	30.1	34.35	38.5	21.7	28.2	30.2	22.4		
5R	26.5	31.3	20.5	26.72	27.77	34.5	31	22.9	20.5	23.60		
7R	-	-	-	28.97	32.98	39.7	43.2	31.2	37.4	34.80		
9R	-	-	-	15.71	21.52	20.1	15.9	26	25	26.00		
10R	27	28.1	36.4	27.33	37.21	41.4	30	43.5		37.80		
16R	-	-	14.2	40.43	25.35	42.7	39.5	35.1	36.4	39.60		
33R	-	-	-	-	32.51	39.5	41.5	29.4	34.5	42.20		
34R	-	-	-	-	34.14	36.2	43.6	37.4		30.30		
Average	24.55	30.45	26.40	28.70	30.57	36.59	33.62	31.76	31.49	31.86		
North Wambo	Creek Div	ersion										
17R	-	-	-	39	30	40.1	28.2	34.6	30.2	28.3		
19R	-	-	15	38	30	30.8	25.1	15.2	18.4	20		
21R	-	-	17	44	21	30.5	29.7	26.1	19.5	24.60		
23R	-	-	14	18	19	24.5	15.4	15.6	17.4	17.2		
25R*	-	-	-	-	-	-	-	-	-	16.2		
26R*	-	-	-	-	-	-	-	-	-	18.5		
27R*	-	-	-	-	-	-	-	-	-	13.9		
28R*	-	-	-	-	-	-	-	-	-	16		
Average			11.5	27.8	20	25.18	19.68	18.3	17.1	19.34		
Wambo Creek												
14R*	-	-	-	-	-	-	-	-	-	29.6		

<sup>\*</sup> New riparian rehabilitation monitoring site added in 2015.



#### Baseline Floristic Results for RWEAs

	Baseline Floristic Results for RWEAs												
Vegetation Community	RWEA	Plot Name	NPS	NOS (%)	NMS (%)	NGCG	NGCS	NGCO	EPC	OR	нвт	FL	
PCT 42: River Re	ed Gum / Riv	ver Oak ripar	ian woodlan	d wetland in	the Hunter V	alley							
River Oak/Rough	-	V1-A1	5	35	0	6	0	0	8		0	23	
Barked Apple Forest	-	V1-A2	13	8.5	34	70	2	4	50		0	49	
Torost	А	V1-B1	14	15.5	15.5	12	0	10	50		0	0	
	А	V1-B2	17	14.5	12.5	46	2	2	52.5		0	2.5	
	А	V1-B3	10	0.5	34	14	2	0	24		0	12	
River Red Gum	-	V2-A1	18	8.5	0	18	2	4	54	1	0	7	
Woodland -	А	V2-B1	15	27	19	14	0	2	52	'	0	6	
	А	V2-B2	18	14.5	15.5	64	2	2	54		0	0	
Yellow Box / Blakely's Red Gum / Rough barked Apple Forest	A	V3-B1	19	14	0	16	0	38	0		0	35	
Aver	age Values	1	14.3	15.3	14.5	28.9	1.1	6.9	38.3	1	0	14.9	
PCT 1658: Rough	h barked A <sub>l</sub>	pple-Narrow	leaved Ironi	oark-Blakely's	s Red Gum-E	Bull Oak–Coa	st Banksia w	voodland on	sands of the	Warkworth a	area		
Coast Banksia/	Α	V5-B1	23	11.5	10.5	28	2	18	9.5	4	0	4	
Rough barked	А	V5-B2	28	15.0	5.5	24	4	60	0	1	1	4.5	
		1		1		1							



Vegetation Community	RWEA	Plot Name	NPS	NOS (%)	NMS (%)	NGCG	NGCS	NGCO	EPC	OR	нвт	FL
Apple /Blakely's	А	V5-B3	31	3.5	17.5	10	4	32	0		2	34
RedGum Forest	Rail Loop	V5-B4	25	17	10	16	4	14	32		1	13
Ave	rage Values		27	11.8	10.8	19.5	3.5	31	10.4	1	1	13.9
PCT 1603: Narro	ow leaved Iro	nbark – Bull	Oak - Grey	Box shrub- g	rass open fo	rest of the ce	entral and lov	ver Hunter				
Narrow-leaf	С	V6-A1c	36	12.5	9	50	4	6	0		2	44
Ironbark / Grey Box	-	V6-A3	26	16	13	30	0	4	0		0	10
/ Bulloak / Honeymyrtle	А	V6-B1	29	13.5	7	8	2	4	0		3	42
Forest	С	V6-B1c	35	11	13	26	12	2	0		0	13
	А	V6-B2	27	13.5	12.5	12	12	2	0		0	60
	С	V6-B2c	28	7	4	38	4	0	0	1	0	28
	А	V6-B3	31	9.5	9	4	4	2	2		1	35
	Rail Loop	V6-B4	12	16	0	12	2	0	0		0	4
Grey Gum /	С	V11-B1	26	16	10.5	24	30	2	0		0	21
Narrow-leaf / Ironbark / Bulloak / Honeymyrtle Forest	С	V11-B2	41	22.5	14	56	4	18	0		1	6.5
Ave	rage Values	<u> </u>	29	13.8	9.2	26	7.4	4	0.2	1	0.7	26.35



Vegetation Community	RWEA	Plot Name	NPS	NOS (%)	NMS (%)	NGCG	NGCS	NGCO	EPC	OR	НВТ	FL
PCT1604: Narrov	v leaved Iro	nbark – Grey	Box - Spott	ed Gum shru	b - grass of t	he central ar	nd lower Hun	iter				
Spotted Gum /	-	V9-A1	27	29	6	26	2	8	0		0	21
Narrow-leaf Ironbark/	В	V9-B1	42	23	8	24	16	8	0	1	0	45
Bulloak /Paperbark Forest	В	V9-B2	37	15.5	7.5	52	6	0	0	'	0	40
Aver	age Values		35	22.5	7.2	34	8	5.3	0	1	0	35.3
PCT1176: Slaty E	Box – Grey	Gum shrubby	woodland	on footslopes	of the upper	r Hunter Vall	ey, Sydney	Basin Bioreg	ion	1	-	-
Slaty Gum /	D	V10-A1	27	12	13.5	6	0	0	0		0	17
Narrow-leaf Ironbark /	-	V10-A2	29	9.5	10.5	30	4	6	0		0	9
Bulloak / Paperbark	В	V10-B1	36	14.5	12	22	6	12	0	1	0	38
Forest	D	V10-B3	33	12.5	10.5	36	2	6	0		0	40
Aver	age Values		31	12.1	11.6	23.5	3	6	0	1	0	26
PCT 1584: White	Mahogany	- Spotted Gu	m - Grey M	yrtle semi-me	sic shrubby	open forest	of the centra	l and lower H	lunter Valley	'		'
White Mahogany / Rough-barked Apple Forest	В	V13-B1	50	10.5	19	70	16	8	0	1	0	25



Vegetation Community	RWEA	Plot Name	NPS	NOS (%)	NMS (%)	NGCG	NGCS	NGCO	EPC	OR	нвт	FL
Brush	E	V14-A1	41	1	50	24	0	8	10		0	7
Wilga/Native Olive	В	V14-B1	30	6.5	10.1	46	4	8	0	1	0	25
Shrubland	В	V14-B2	47	9	17	52	16	22	2		0	6
Ave	Average Values		39	5.5	25.7	40.7	6.7	12.6	4	1	0	12.6

#### **Baseline Floristic Results for Woodland Rehabilitation Areas**

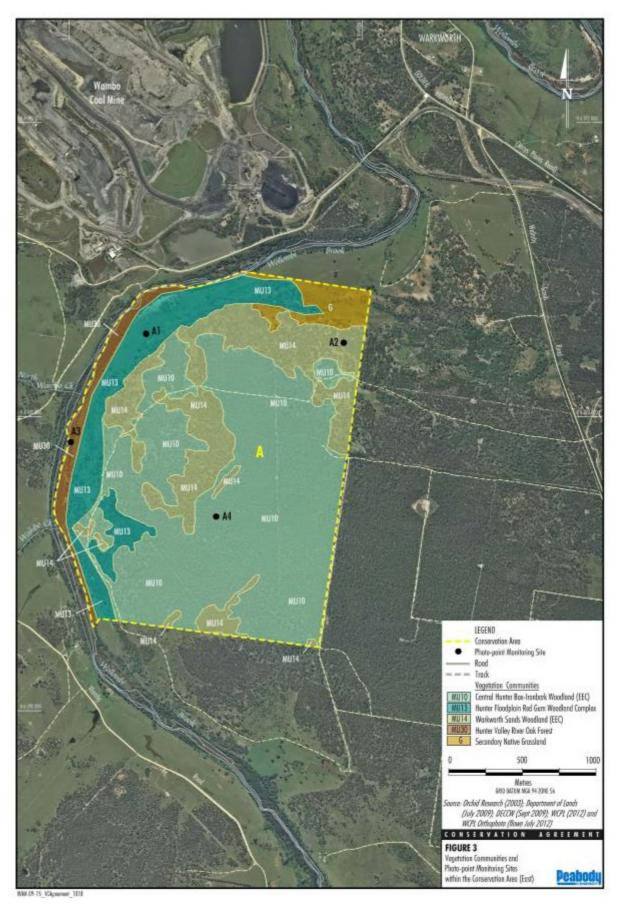
Plot Name	NPS <sup>1</sup>	NOS (%) <sup>2</sup>	NMS (%) <sup>3</sup>	NGCG	NGCS	NGCO	EPC⁴	OR	нвт	FL
3R	3	24.5	2	0	0	4	0		0	0
4R	4	4	14	0	0	0	0	Planted	0	0
6R	16	37.5	6.5	12	0	0	18	Planted	0	25.5
8R	5	18	6	4	0	2	4		0	0
Average Values	7	20.25	7.13	4	0	1.5	5.5	0	0	6.38 <sup>5</sup>

- 1. Native to NSW
- Including *E.cladocalyx* Including *A.saligna*
- 4. Exotic to Australia
- 5. Logs recorded in one site only

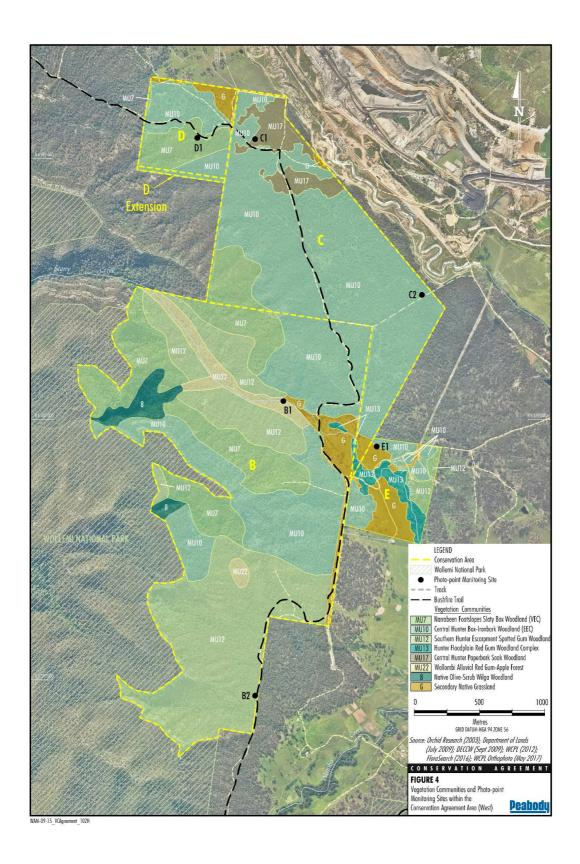


APPENDIX D VEGETATION COMMUNITIES AND PHOTO POINT MONITORING SITES WITHIN RWEAS A – D (OCT 2014) AND RWEA E (MARCH 2018)

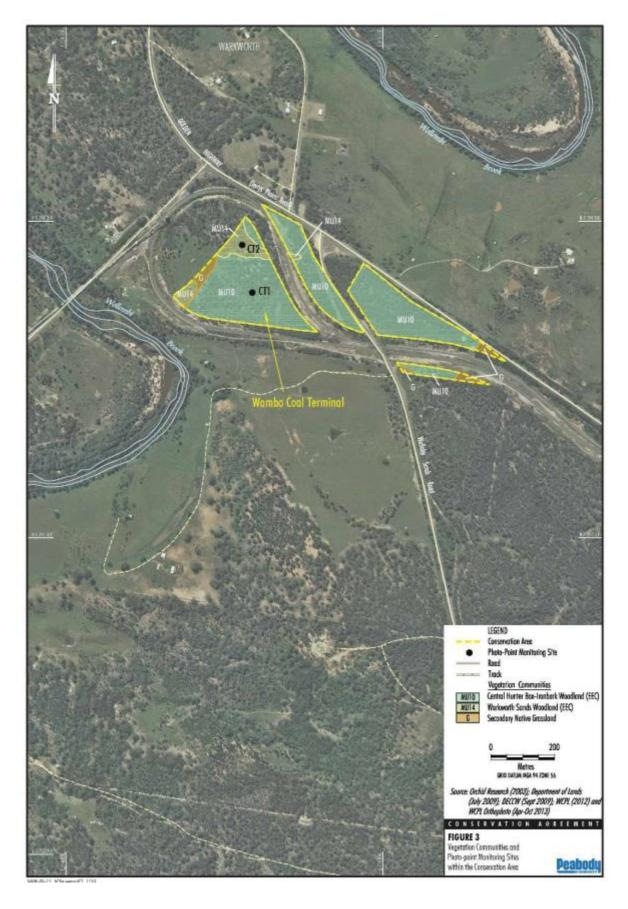














APPENDIX E
PHOTO POINT MONITORING BASELINE PHOTOS FOR
RWEAS A – D (OCT 2014) AND RWEA E (MARCH 2018)





Site A1	
Location	
Easting	Northing
312525	6392578

Date and Time: 15/10/13 – 1.15 pm.

Weather Conditions: Fine and warm, approximately 25°C.

Direction of Photo: SE.

#### Notes:

Dominant canopy species include *Acacia sp.* and groundcover includes native and exotic herbaceous and grass species.



Site A2	
Location	
Easting	Northing
313850	6392523

#### MGA 94 Zone 56

Date and Time: 15/10/13 – 1.00 pm.

Weather Conditions: Fine and warm, approximately 25°C.

Direction of Photo: SSE.

#### Notes:

Prickly Pear present.
Dominant canopy
species include Roughbarked Apple
(Angophora floribunda)
and Coast Banksia
(Banksia integrifolia).
Bracken Fern (Pteridium
esculentum) is the
dominant groundcover.





Site A3	
Location	
Easting	Northing
312012	6391818

Date and Time: 15/10/13 – 1.22 pm.

Weather Conditions: Fine and warm, approximately 25°C.

Direction of Photo:

NE.

#### Notes:

Unidentified soft weed present. The dominant canopy species is River Oak (Casuarina cunninghamiana) and dominant groundcover is Panic Veldtgrass (Ehrharta erecta).



Site A4	
Location	
Easting	Northing
313004	6391327

#### MGA 94 Zone 56

Date and Time: 15/10/13 – 1.40 pm.

Weather Conditions: Fine and warm, approximately 25°C.

Direction of Photo: NW.

#### Notes:

Dominant canopy species include juvenile Narrow-leaf Ironbark (*Eucalyptus crebra*) and juvenile Grey Box (*E. moluccana*).





Site B1	
Location	
Easting	Northing
308525	6392151

Date and Time: 15/10/13 – 11.00 am.

Weather Conditions: Fine and warm, approximately 25°C.

Direction of Photo: SW.

Notes:

Some erosion along stream bank. Dominant vegetation comprises juvenile Rough-barked Apple (*Angophora floribunda*) and groundcovers include *Lomandra sp.* and native grasses.



Site B2	
Location	
Easting	Northing
308274	6389887

#### MGA 94 Zone 56

Date and Time: 15/10/13 – 10.45 am. Weather Conditions: Fine and warm, approximately 25°C.

Direction of Photo:

W.

Notes:

The dominant canopy species is Spotted gum (*Corymbia maculata*).





Site C1	
Location	
Easting	Northing
308272	6394148.7

Date and Time: 15/10/13 – 11.45 am.

Weather Conditions: Fine and warm, approximately 25°C.

Direction of Photo:

NE.

#### Notes:

A little water erosion present. Prickly Pear present. Dominant canopy species include juvenile Narrow-leaf Ironbark (E. crebra) and juvenile Grey Box (E. moluccana).



Site C2	
Location	
Easting	Northing
308254	6394144

#### MGA 94 Zone 56

Date and Time: 15/10/13 – 12.07 pm

Weather Conditions: Fine and warm, approximately 25°C.

Direction of Photo:

E.

#### Notes:

Some erosion present. Deep hole (approx. 1 m deep and 20 cm diameter) noted. Fire evidence on logs. Dominant canopy species include juvenile Narrow-leaf Ironbark (*E. crebra*)





Site D1	
Location	
Easting	Northing
307836	6394168

Date and Time:

15/10/13 - 11.30 am.

Weather Conditions:

Fine and warm, approximately 25°C.

Direction of Photo:

SW.

#### Notes:

Erosion around walking track.
Dominant canopy species include
Narrow-leaf Ironbark
(E. crebra) and
Bulloak (Allocasuarina luehmannii).



1	Site CT1	
į	Location	
į	Easting	Northing
	314587.5	6393774.6

#### MGA 94 Zone 56

Date and Time: 16/10/13 – 9.15 am.

Weather Conditions:

Fine and warm, approximately 25°C.

Direction of Photo: NE towards the

ne towards the picket.

#### Notes:

Prickly Pear noted. The dominant canopy species is Bulloak (A. luehmannii).





Site CT2	
Location	
Easting	Northing
314556	6393925

Date and Time: 29/08/14 – 1.30 pm.

Weather Conditions:

Mild, sunny with
overcast periods,
approximately 16°C.

Direction of Photo:

W.

Notes:

Evidence of pests (most likely rabbits). Creeping Pear and Galenia noted. Narrow-leaf Ironbark (*E. crebra*) comprise the dominant canopy.



Site E1	
Location	
Easting	Northing
309235	6391793

#### MGA 94 Zone 56

Date and Time: 06/03/18 – 9.00 am.

Weather Conditions: 19°C, cloudy and light rain.

Direction of Photo:

E.

Notes:

Monitoring point located midslope. No erosion present and minimal weeds.



APPENDIX F
THREE YEAR MANAGEMENT STRATEGY (2016-2018)



Management Strategy	Aim				Year 1 (2016)	Year 2 (2017)	Year 3 (2018)		
Weed Control	Exotic plant co Area must not				Primary weed control, consisting of bush regeneration by qualified bush regeneration contractor, applying a range	Follow up weed control, consisting of bush  As per Year 2.			
	Monitoring Foliage Cover (%)  Year 1 Year 2- 3		Cover		of techniques including:         Removal of weeds ensuring that all plant parts which can reproduce are removed and that soils do not become prone to erosion.	regeneration by qualified bush regeneration contractor, applying a range of techniques as			
			Use of carefully selected herbicide according to label directions and/or current off label permit, ensuring minimal off target damage.	described for Year 1.  Targets for exotic weed cover will be reviewed					
	A1	70	60	-	Use of appropriate control measures as recommended in the <i>Department of Primary</i>	annually with the aim of them being reduced,			
	A2	20	15		Industries Noxious and Environmental Weed Control Handbook 5th Edition 2011 or equivalent	based on the performance of weed management documented within the annual report for the monitoring program.			
	A3	30	20		replacements for control of weeds, ensuring minimal off target damage.  • Use of forestry mulching or slashing machinery only with prior written permission from OEH.  • Ensure control programs are commenced when timing and extent of weed removal will minimise adverse effects on wildlife (weeds may provide protection or habitat for native fauna). Dense thickets of lantana should be removed in gradually mosaic patterns to minimise disturbance to the				
	CT2	15	15						
	A4	10	5						
	B1, B2, C1, D1, CT1	5	5						
	E1	_1	_1		habitat of native animals.				
	2018 (Year 3). E	Site E1 was not part of a Conservation Area until 2018 (Year 3). Exotic plant foliage cover targets will be developed for E1 when this plan is updated.			Contact OEH if any uncertainty exists regarding weed control methods.  Other weed control methods may be undertaken with prior written permission of OEH.				
					Management Effort Required:				
					RWEAs A-D: between approximately 300 and 500 hours up to a maximum of \$30,000/year (depending on contract rate and chemical requirement).				
					RWEA Coal terminal: between approximately 100 and 167 hours up to a maximum of \$10,000/year (depending on contract rate and chemical requirement).				
Pest Control	Liaise with LLS and OEH annually and participate in coordinated pest animal control				Pest animal control activities to be determined based on density and species of pest animals. Methods for	As per Year 1	As per Year 1		



Management Strategy	Aim	Year 1 (2016)	Year 2 (2017)	Year 3 (2018)		
onatogy	activities as required.	monitoring pest animal activity may include:  observations and/or hearing calls,				
		the use of standard remote infra-red camera traps,				
		the use of non-poisoned "bait stations",				
		scat counts, and				
		<ul> <li>other quantitative techniques which can be designed in discussion with OEH or Local Land Services (LLS).</li> </ul>				
		Methods for pest animal control can include; shooting, trapping and use of poisonous baits consistent with advice from OEH and LLS. Use control methods identified as 'humane' as defined in the NSW Codes of Practice and Standard Operating Procedures for Humane Pest Vertebrate Control (Control Capture and Destruction of Feral Animals in Australia) as developed by the NSW Department of Primary Industries.				
Fire hazard reduction	Operate with NSW Rural Fire Service or fire management contractor to implement hazard	Implement 1 hazard reduction burn during low risk fire season. Must take into account the recommended fire				
burn <sup>1</sup>	reduction burn. Liaise with RFS and NPWS regarding appropriate timing.	February 2006) and the guidelines contained in the <i>Threatened Species Hazard Reduction Lists for the Bush Fire Environmental Assessment Code</i> or equivalent replacements.				
Vehicle Access to RWEAs	Maintain vehicle access to RWEAs for visitor management, fire management, weed and fencing management.	Repair existing tracks/trails and fire breaks.	Maintain existing tracks/trails and fire breaks as required.	Maintain existing tracks/trails and fire breaks as required.		
Fencing	Erect/repair and maintain stock proof fencing on boundaries of RWEAs.	RWEAs A-D: Erect 2450 metres stock proof fence on boundary of RWEAs and repair 2.1 km of existing fence on other boundaries of the RWEAs as required.	Maintain fences as required.	Maintain fences as required.		
		RWEA Coal terminal: Erect 340 metres stock proof fence on boundary of RWEA and repair 3.82 km of existing fence on other boundaries of the RWEA as required.				
		RWEA E: Erect fencing on the boundary of the RWEA and/or repair existing fencing as required,				
		The fencing must have plain wire on the top and bottom strands to minimise harm to fauna.				
Annual Reports for	Annual reports to be prepared in accordance with requirements detailed in <b>Section 11.3.</b>	Prepare and submit Annual Report for Monitoring Program.	Prepare and submit Annual Report for	Prepare and submit Annual Report for		



Management Strategy	Aim	Year 1 (2016)	Year 2 (2017)	Year 3 (2018)
Monitoring Program			Monitoring Program.	Monitoring Program.

<sup>1.</sup> WCPL's Conservation Agreements require a fire hazard reduction burn to occur within the RWEAs between Year 1-10. It is assumed that one fire hazard reduction burn will take place across the RWEAs during the 3 year management strategy period, however the timing of these burns will be determined in consultation with RFS and NPWS. The cost of the burn has been included in the total cost of this 3 year strategy.



APPENDIX G SPECIES LISTS FOR REHABILITATION (FROM WCPL MOP, 2015-2020)



Provisional Species	Lists for Woodland Corridors				
Scientific Name Common Name					
Trees*					
Allocasuarina luehmanii	Bulloak				
Allocasuarina verticillata	Drooping Sheoak				
Angophora floribunda^	Rough-barked Apple				
Brachychiton populneum	Kurrajong				
Casuarina glauca	Swamp Oak				
Corymbia maculata	Spotted Gum				
Eualyptus albens	White Box				
Eualyptus crebra	Narrow-leaved Ironbark				
Eucalyptus dawsonii	Slaty Gum				
Eucalyptus fibrosa	Red Ironbark				
Eucalyptus moluccana	Grey Box				
Eucalyptus punctata	Grey Gum				
Eucalyptus teretitornis^	Forest Red Gum				
Melaleuca decora	A Honeymyrtle				
Notelaea microcarpa	Native Olive				
Geijera salicifolia	Brush Wilga				
Shrubs*					
Acacia filicifolia^	Fern-leaf Wattle				
Acacia implexa^	Hickory Wattle				
Acacia amblygona	Fan Wattle				
Acacia falcate	Sickle Wattle				
Acacia decora	Western Silver Wattle				
Acacia decurrens	Green Wattle				
Acacia parvifolia^	-				
Grevillea montana	A Grevillea				
Hibbertia linearis	-				
Cassinia quinquefaria	A Cough Bush				
Grasses and Herbs*	1 0				
Dianella revoluta	Blue Flax Lily				
Lomandra multiflora	Many-flowered Matrush				
Chloris venticosa	Tall Windmill Grass				
Laxmannia gracilis	Wire Lily				
Gahnia aspera	Rough Saw-sedge				
Aristida vagans	Threeawn Speargrass				
Austrodanthonia sp.	A Wallaby Grass				
Austrostipa scabra ssp. falcata	Speargrass				
Cymbopogon refractus	Barbwire Grass				
Glycine tabacina	Glycine				
Desmodium gyroides	Bush Lucerne				
Kennedia prostrata	Running Postman				
Chorizema cordatum	Heart-leaf Flame Pea				

Note: ^ Species identified for the Montrose Tree Screening project. \* Sowing rates for tree and shrub species, pasture species will be in consultation with WCPL rehabilitation specialist.



Provisional Species Lists							
Scientific Name	Common Name						
Native Species List*							
Austrodanthonia sp.	Bunderra Wallaby Grass						
Austrodanthonia caespitosa	Ringed Wallaby Grass						
Austrodanthonia richardsonii cv. Hume	Hume Wallaby Grass						
Austrodanthonia richardsonii cv. Taranna	Taranna Wallaby Grass						
Austrodanthonia setacea	Smallflower Wallaby Grass						
Austrostipa aristiglumis or Austrostipa bigeniculata	Plains Grass						
Austrostipa scabra	Speargrass						
Austrostipa verticillata	Slender Bamboo Grass						
Dichelachne micrantha	Shorthair Plumegrass						
Elymus scaber	Common Wheatgrass						
Lachnagrostis filiformis	Blown Grass						
Aristida ramosa	Wiregrass						
Bothriochloa macra/decipiens	Redgrass/Pitted Bluegrass						
Chloris truncata	Windmill Grass						
Chloris ventricosa	Tall Windmill Grass						
Cymbopogon refractus	Barbed Wire Grass						
Dichanthium sericeum	Queensland Bluegrass						
Digitaria brownii	Cotton Panic Grass						
Digitaria divaricatissima	Umbrella Grass						
Eriochloa pseudoacrotricha	Early Spring Grass						
Panicum decompositum	Native Millet						
Panicum effusum	Hairy Panic						
Glycine tabacina	Glycine						
Desmodium gyroides	Bush Lucerne						
Vittadinia gracilis	Woolly New Holland Daisy						
Chrysocephalum apiculatum	Yellow Buttons						
Cover Crop and Pasture	Species List						
Common Name	Rate (kg/ha)						
Green Panic	0 - 4						
Digit Grass	0 - 3						
Setaria	0 - 3						
Couch	2 - 4						
Kikuyu <sup>1</sup>	0 - 4						
Lucerne	4 - 8						
White Clover	2 - 3						
Medic	0 - 4						
Annual Ryegrass	0 - 8						
Perennial Ryegrass	0 - 6						
Subterranean Clover	0 - 5						
Tall Fescue	0 - 5						
Phalaris	0 - 5						
Cocksfoot	0 - 4						
Woolly Pod vetch	0 - 5						
Cover Crop Specie							
Common Name	Rate (kg/ha)						
Oats	0 - 20						
Japanese Millet	0 - 10						

**Notes:**. \*Sowing rates for native pasture species will be subject to availability, sowing time, seasonal conditions and landscape, and will be determined in consultation with the WCPL rehabilitation specialist.

As recommended by OEH, Kikuyu would not be planted within 50 metres of woodland restoration areas to enable woodland plants to become established.



Provisional Species List for Riparian Zones							
Scientific Name	Scientific Name Common Name						
Trees*	•						
Allocasuarina verticillata	Drooping Sheoak						
Angophora floribunda	Rough-barked Apple						
Casuarina glauca	Swamp Oak						
Eucalyptus dawsonii	Slaty Gum						
Eucalyptus moluccana	Grey Box						
Eucalyptus teretitornis	Forest Red Gum						
Melaleuca decora	A Honeymyrtle						
Shrubs*							
Acacia decora	Western Silver Wattle						
Acacia decurrens	Green Wattle						
Acacia falcata	Sickle Wattle						
Acacia filicifolia	Fern-leaf Wattle						
Acacia implexa	Hickory Wattle						
Bursaria spinosa	Blackthorn						
Grasses and Herbs*	•						
Austrodanthonia sp.	Wallaby Grass						
Aristida ramosa	Wiregrass						
Chloris truncata	Windmill grass						
Chloris venticosa	Tall Windmill Grass						
Cyperus exaltatus	Giant Sedge						
Dianella revoluta	Blue Flax Lily						
Gahnia aspera	Rough Saw-sedge						
Glycine tabacina	Glycine						
Glycine clandestina	Twining Glycine						
Imperata cylindrica	Blady Grass						
Juncus usitatus	Common sedge						
Juncus prismocarpus	Branching Rush						
Paspalidium jubiflorum	Warrego Grass						
Lomandra multiflora	Many-flowered Matrush						
Lomandra filiformis	Mat rush						
Microleana stipoides	Weeping Grass						
Poa labillardierei	White tussock						
Poa sieberiana	Tussock						
Themeda triandra	Kangaroo Grass						

**Notes:** \*Sowing rates will be subject to availability, sowing time, seasonal conditions and landscape, and will be determined in consultation with the WCPL rehabilitation specialist.



# APPENDIX H WCPL SURFACE DISTURBANCE PERMIT

#### WA-SAH-PER-305.22 SURFACE DISTURBANCE PERMIT



The Surface Disturbance Permit is to be used when assessing and approving mine related activities requiring ground disturbance within exploration and mining leases							
	Statutory Area Manager:						
	Project Finish:						
Easting:		Northing:					
	ground disturbance wining leases	ground disturbance within exploration and ining leases  Statutory Area Manager:  Project Finish:	ground disturbance within exploration and ining leases  Statutory Area Manager:  Project Finish:				

ALL PERMITS REQUIRE A FIGURE SHOWING RELEVANT: ABORIGINAL ARCHAEOLOGY, THREATENED ECOLOGICAL COMMUNITIES, MONITORING LOCATIONS, DEVELOPMENT CONSENT, MOP, MINING/EXPLORATION LEASE, LAND OWNERSHIP AND EPL BOUNDARIES

Approvals and Constraints	Y	N	N/A	Boundaries and Conditions		N	N/A
Regulatory approvals/notifications required?				Is the proposed activity <i>inconsistent</i> with any of the following boundaries or conditions:			of
Landholder notification/access agreement required?				Wambo's land ownership			
Flora/fauna or archaeological constraints?				AHIP			
Erosion and Sediment Control Implementation Plan (ESCIP) required?				EPL 529			
Will any infrastructure be impacted? (e.g. access tracks, pipelines, monitoring)				MOP			
Dust, noise, or lighting impacts?				Mining and Exploration Leases			
Does the SDP boundary require fencing?				Development Consents			
Topsoil resource identification and an appropriate stockpile location required?				Environmental Management Plans			
Activity within 40m of a riparian zone?				Relevant regulation and planning policies			
Has pit inrush or inundation been considered in project risk assessment							

IF YES WAS ANSWERED TO ANY OF THE ABOVE; FURTHER APPROVALS, CONTROLS OR DUE DILIGENCE ASSESSMENTS MAY BE REQUIRED. ATTACH COPIES OF ALL ADDITIONAL WORKS

### WA-SAH-PER-305.22 SURFACE DISTURBANCE PERMIT



Comments and Conditions							
SDP Approval							
Role	Name	Signature	Date				
Responsible Person							
Environment and Community Manager							
TOPSOIL REPLA	ACED AND SEEDED. A	LL UNECESSARY INF	REA IS TO BE REHABILITATED WITH RASTRUCTURE, EQUIPMENT AND IN A CLEAN AND TIDY MANNER.				
SDP Completion Sign	n Off						
Role	Name	Signature	Date				
Responsible Person							
Environment and Community Manager							



# APPENDIX I BIOMETRIC MONITORING DATA SHEET



Monitoring Data Sheet							
Monitoring Point Number			Date				
Vegetation Communit	зу						
1. Site Photo(s)Taken							
2. Floristic BioMetric	attributes						
Native cover							
Overstorey:							
Midstorey:							
Groundcover(grass):							
Groundcover (shrub):							
Groundcover (other):							
Native species richness	S:						
Proportion of canopy sp	oecies regenera	ting					
Exotic cover							
3. Opportunistic observations	GPS coordinates	Photo number	Observations				
Natural regeneration of disturbed areas							
Threatened species sightings							
Fire event/fuel							
Weeds							
Pest animals							
Visitor impact/vehicles							
Rubbish dumping							



# APPENDIX J VEGETATION CLEARANCE PROTOCOL



## WAMBO COAL VEGETATION CLEARANCE PROTOCOL

Document No. WA-ENV-PRO-506.1 July 2017



#### **Document Control**

Document No.	WA-ENV-PRO-506.
Title	Vegetation Clearance Protocol
General Description	Vegetation Clearance Protocol at WCPL
Document Owner	Environment & Community Manager

#### **Revisions**

Rev No	Date	Description	Ву	Checked	Signature
1	June 2016	Original as part of Biodiversity Management Plan	Harry Egan	Steve Peart	
2	July 2017	Response to DPE comments	Harry Egan	Steve Peart	



#### 1.0 Purpose

The purpose of this Vegetation Clearance Protocol (VCP) is to outline the approved procedure for the disturbance and removal of vegetation on Wambo Coal Pty Ltd (WCPL) owned land.

Implementation of this protocol will minimise impacts on both non-threatened and threatened flora and fauna as listed under the Threatened Species Conservation Act 1995 (TSC Act) or the Environment Protection and Biodiversity Conservation Act 1999 (EPBC Act).

#### 2.0 Scope

This VCP relates to all clearing activities undertaken at WCPL. The VCP forms part of WCPL's Biodiversity Management Plan and has been developed in accordance with DA 305-7-2003.

#### 3.0 Procedure

The VCP consists of the following steps:

- Delineation of Disturbance Area
- Pre-Clearance Surveys
- Clearing Process and Fauna Management Strategies
- Habitat Feature Salvage
- Weed Control

#### 3.1 Delineation of Disturbance Area

The proposed disturbance area will be identified by the project manager in consultation with the Environmental Department as part of the Surface Disturbance Permit process. The extent of disturbance will be selected to minimise or prevent impact to adjacent flora and archaeological sites.

The extent of disturbance will be demarcated by GPS and made visible using temporary fencing, marking tape or GPS guided dozer dependant on the particular project.

#### 3.2 Pre Clearance Surveys

Pre-clearance surveys undertaken by the Environmental Advisor or ecological consultant involve the inspection of flora communities located within proposed disturbance areas. The survey aims to identify habitat features and threatened or endangered fauna and flora as listed under the TSC or EPBC Acts.

Habitat features generally consist of hollow bearing trees or other features (fallen logs and rock features) which may provide habitat to birds, mammals and reptiles.

In the event that any threatened flora or fauna species are observed during the habitat assessment the WA-ENV-PRO-506.2 Threatened Species Management Protocol is initiated.



#### 3.3 Clearing Process and Fauna Management Strategies

A two stage vegetation clearing process has been adopted at WCPL to mitigate harm to fauna. The steps have been developed to mitigate harm to fauna occupying habitat features and consist of the following steps:

- Potential habitat features are identified during a pre clearance survey and are marked with either an 'H' or marking tape in consultation with the project manager and operator;
- Surrounding trees are felled and the habitat tree is disturbed (nudged) with equipment to encourage relocation;
- The habitat tree is left for 24 hours overnight to promote self-relocation of fauna and then soft felled the following day; and
- The habitat tree is either mulched or stored for use on rehabilitation sites.

The location of habitat features and above procedure is to be communicated to operators by the project manager prior to the commencement of clearing activities.

Long term fauna management strategies such as the placement of nesting or roosting boxes will be implemented as detailed in the Biodiversity Management Plan.

#### 3.4 Habitat Feature Salvage

Habitat features from disturbed areas such as rocks or hollow bearing trees and logs may be stored in designated areas for relocation onto rehabilitation areas where possible. These features will provide habitat for ground dwelling native fauna.

#### 4.0 Seed Collection

Seed collection will be on-going over the life of the mine the timing of which will be determined by WCPL's Environmental Department.

Seed collection will be sourced from onsite ecological communities identified across WCPL mine and Remnant Woodland Enhancement Areas. Where seed is required and not available from onsite sources in adequate volumes supplies may be supplemented from external providers.

#### 5.0 Progressive Clearing

Land disturbance and rehabilitation will occur progressively as detailed in the 2003 EIS and the WCPL Open Cut Mining Operations Plan. The amount of disturbed land at any one time will primarily be associated with the advancing open pit and active mine waste rock emplacement areas.

#### 6.0 Control of Weeds

Surveys of weed coverage within rehabilitation and Remnant Woodland Enhancement Areas are undertaken as part of the annual Biodiversity Monitoring Program.

Where weed coverage exceeds the approved completion criteria management measures will be implemented to reduce infestation levels and minimise the spread of weeds. The type



and timing of the adopted control measures will be appropriate for the weed species identified for example, application of approved herbicide/s to stripped topsoil.

#### 7.0 Responsibilities

Responsibilities under the Vegetation Clearance Protocol are details below in Table 1.

Table 1: Vegetation Clearance Protocol Responsibilities

No	Task	Responsibility
1	Delineation of Disturbance Area	Project Manager
2	Pre Clearance Survey	Environmental Advisor
3	Seed Collection	Environmental Advisor
4	Clearing Process	Environmental Advisor and Project Manager
5	Habitat Feature Salvage	Environmental Advisor and Project Manager
6	Weed Control	Environmental Advisor and Project Manager



APPENDIX K
THREATENED SPECIES MANAGEMENT PROTOCOL

Page K-1



## WAMBO COAL THREATENED SPECIES MANAGEMENT PROTOCOL

Document No. WA-ENV-PRO-506.2 July 2017



#### **Document Control**

Document No.	WA-ENV-PRO-506.2	
Title	Threatened Species Management Protocol	
General Description	Threatened Species Management at WCPL	
Document Owner	Environment & Community Manager	

#### Revisions

Rev No	Date	Description	Ву	Checked	Signature
1	July 2016	Original as part of Biodiversity Management Plan	Harry Egan	Steve Peart	
2	July 2017	Responses to DPE comments	Harry Egan	Steve Peart	



#### 1.0 Purpose

The purpose of this Threatened Species Management Protocol (TSMP) is to outline the approved procedure for the management of threatened or endangered fauna and flora species within Wambo Coal Pty Ltd (WCPL) owned land.

Implementation of this protocol will minimise impacts on both non-threatened and threatened flora and fauna as listed under the Threatened Species Conservation Act 1995 (TSC Act) or the Environment Protection and Biodiversity Conservation Act 1999 (EPBC Act).

#### 2.0 Scope

This TSMP is triggered by the discovery of threatened or endangered flora and fauna as part of pre-clearance inspection completed as part of the WCPL *WA-ENV-PRO-506.1 Vegetation Clearance Protocol* (VCP). The TSMP dictates the required management measures to be undertaken for the management of threatened or endangered communities. The TSMP forms part of WCPL's Biodiversity Management Plan and has been developed in accordance with DA 305-7-2003.

#### 3.0 Procedure

The TSMP consists of the following steps:

- Observation/Surveys for Threatened Species
- Threatened species management strategies
  - Avoiding Remnant Woodland Enhancement Areas
  - Threat Abatement
  - o Capture and Release
- Consultation and Reporting

#### 3.1 Observation/Surveys for Threatened Species

Pre-clearance surveys of proposed disturbance areas will be undertaken as part of the VCP by a suitably qualified ecologist or the WCPL Environmental Advisor. Surveys of rehabilitation and offset areas are also undertaken annually as part of the WCPL annual rehabilitation monitoring program.

#### 3.2 Threatened Species Management Strategies

Management strategies to mitigate or prevent impacts to identified threatened species will be determined on a case by case basis. Some examples of possible management strategies are provided below.

#### 3.2.1 Avoiding Remnant Woodland Enhancement Areas

As per Schedule 4, Condition 41A of DA 305-7-2003, WCPL shall not undertake any activities within the RWEA other than the following:

- Approved underground mining operations
- Activities under an approved Biodiversity Management Plan, Flora & Fauna Management Plan or Heritage Management Plan



- Environmental management, environmental monitoring or other monitoring required under this consent or under an approved management plan or monitoring program
- Rehabilitation activities under an approved Extraction Plan

Prior to any disturbance within the RWEA WCPL will seek approval from:

- The Federal Minster of the Department of the Environment for any proposed disturbance activities in RWEA A
- The Director General for Department of Planning and Environment for any proposed disturbance activities in all RWEA Areas
- Ensure that proposed activities are conducted in accordance with conditions 40,41 and 41A of DA 305-7-2003

#### 3.2.2 Threat Abatement

Threat abatement is the implementation of management strategies at the site to alleviate threatening processes. Actions may include:

- Activity modification to reduce or prevent impacts
- Scheduling of vegetation clearance activities
- Relocation of identified species

Strategies will be dependent on the degree of flexibility provided by mine planning and practicality of available options. Where there is some flexibility in the location of the disturbance (for example some access tracks and exploration drill holes) and the extent of the threatened species or its habitat is limited, WCPL will relocate the disturbance to avoid impacts

#### 3.2.3 Capture and Release

Capture and relocation of identified threatened fauna will be attempted where conditions allow utilising accepted trapping techniques. Captured fauna will be released into suitable habitat as identified by a qualified ecologist. All capture and relocation activities will be undertaken by a suitably qualified and licensed ecologist.

#### 3.3 Consultation and Reporting

The activities conducted as a result of the TSMP will be undertaken under the guidance of the supervising ecologist in consultation with WCPL Environment and Community Manager (E&C Manager) or delegate. The results of actions undertaken as part of the TSMP will be reported in the Annual Review.

Regulatory authorities will be consulted with as required in compliance with the Biodiversity Management Plan and DA 305-7-2003.

#### 4.0 Responsibilities

Responsibilities under the TSMP are detailed below in **Table 1**.



#### Table 1: TSMP Responsibilities

No	Task	Responsibility
1	Vegetation Clearance Protocol	Environmental Advisor
2	Threatened Species Management Strategies	Environmental Advisor and Environmental and Community Manager
3	Consultation and Reporting	Environmental Advisor and Environmental and Community Manager



APPENDIX L
ASSESSMENT OF POTENTIAL ENVIRONMENTAL
CONSEQUENCE FOR SOUTH BATES EXTENSION
UNDERGROUND MINE



### ASSESSMENT OF POTENTIAL ENVIRONMENTAL CONSEQUENCES FOR SOUTH BATES EXTENSION UNDERGROUND MINE

#### L.1 Longwalls 17 to 20

In accordance with Schedule 4 Condition 22D of Development Consent (DA 305-7-2003), this appendix presents an assessment of the potential environmental consequences of the Longwalls 17 to 20 Extraction Plan in relation to biodiversity, incorporating any relevant information that has been obtained since the consent for these longwalls.

Longwalls 17 to 20 are shown on Figure L-1.

#### L.2 Flora

FloraSearch (2017) recorded one critically endangered ecological community (CEEC) listed under the EPBC Act (Central Hunter Valley Eucalypt Forest and Woodland) and two endangered ecological communities (EECs) listed under the TSC Act (Central Hunter Grey Box – Ironbark Woodland in the New South Wales North Coast and Sydney Basin Bioregions and the Hunter Lowland Redgum Forest in the Sydney Basin and New South Wales North Coast Bioregions) above the South Bates Extension Underground Mine. The Hunter Lowland Redgum Forest in the Sydney Basin and New South Wales North Coast Bioregions does not overly Longwalls 17 to 20 and is not expected to experience any impacts as a result of the extraction of these longwalls.

In the South Bates Extension Underground Mine, the Central Hunter Grey Box – Ironbark Woodland in the New South Wales North Coast and Sydney Basin Bioregions EEC is equivalent to the Central Hunter Valley Eucalypt Forest and Woodland CEEC (listed under the EPBC Act) and is collectively referred to as the Central Hunter Grey Box – Ironbark Woodland EEC/CEEC.

In regard to potential environmental consequences on flora, FloraSearch (2017) stated:

Mine subsidence effects on the surface associated with the Modification, are expected to vary slightly according to the depth of cover above the coal seam and surface features such as steep narrow ridge lines. Surface cracking of soils may potentially occur over most of the lower flat areas within the Modification, however would likely be less prevalent as depth of cover increases towards the southern escarpment.

...

The Subsidence Assessment prepared for the Modification indicates an increase in the area of 'topographic depressions' would occur (generally in areas of Derived Grasslands), potentially leading to increased ponding of water on the surface which may result in vegetation death in ponded areas. Increased ponding is also expected to occur on North Wambo Creek which may adversely impact riparian vegetation.

Based on the previous layout of Longwalls 17 to 20, there was a predicted increase in the area of topographic depressions, potentially leading to increased ponding of water on the surface (and subsequently resulting in vegetation death in ponded areas). The only location predicted to experience increased topographic depressions as a result of the updated layout (shortened finishing ends) coincides with an existing farm dam (MSEC, 2019). It is not anticipated, therefore, that increased ponding would occur based on this layout.



Overall, FloraSearch (2017) considered it to be unlikely that vegetation above the South Bates Extension Underground Mine would be adversely affected by soil cracking due to mine subsidence. However, some woodland areas may be affected by ponding and minor effects to riparian vegetation may occur along the upper reaches of North Wambo Creek (FloraSearch, 2017). It should be noted that the natural section of North Wambo Creek is located at a minimum distance of more than 400 m to the north-west of the finishing end of Longwall 20. MSEC (2018) concluded that at this distance, the creek is predicted to experience less than 20 mm of vertical subsidence and would be unlikely to experience measurable tilts, curvatures or strains as a result of Longwalls 17 to 20.

Further, MSEC (2018; 2019) predict the subsidence parameters for Longwalls 17 to 20 will be the same as or less than the maxima previously provided in the South Bates Extension Underground Mine Modification Environmental Assessment (WCPL, 2017). As such, environmental consequences on flora are expected to be generally consistent with those presented in the South Bates Extension Underground Mine Modification Environmental Assessment (WCPL, 2017).

# L.2.1 Warkworth Sands Woodland Endangered Ecological Community

The Development Consent (DA 305-7-2003) includes performance measures specific to the Warkworth Sands Woodland EEC.

Mapping of the Warkworth Sands Woodland EEC by Orchid Research (2003) indicates that the community has a patchy, yet extensive distribution on lands to the east of Wollombi Brook around Warkworth and between Wollombi Brook and Wallaby Scrub Road. The closest occurrence of Warkworth Sands Woodland EEC is more than 4 km away from the South Bates Extension Underground Mine area.

MSEC (2018) predicts that far-field horizontal movements resulting from the extraction of Longwalls 17 to 20 are not expected to be associated with any significant strains.

Given the absence of the Warkworth Sands Woodland EEC from the South Bates Extension Underground Mine area, the Warkworth Sands Woodland EEC is not expected to experience impacts resulting from the extraction of Longwalls 17 to 20.

# L.2.2 White Box, Yellow Box, Blakely's Red Gum Woodland/Grassy White Box Woodland Endangered Ecological Community/Critically Endangered Ecological Community

The Development Consent (DA 305-7-2003) includes performance measures specific to the White Box, Yellow Box, Blakely's Red Gum Woodland/Grassy White Box Woodland EEC/CEEC.

Mapping of the White Box, Yellow Box, Blakely's Red Gum Woodland/Grassy White Box Woodland EEC/CEEC by Orchid Research (2003) indicates that the community is represented by scattered occurrences of Yellow Box (*Eucalyptus melliodora*) in small isolated groups and individuals along both sides of Wollombi Brook, and near the North Wambo Creek Diversion.

Revised vegetation mapping by FloraSearch (2017) indicates that occurrences of Yellow Box and Blakely's Red Gum within or close to the South Bates Extension Underground Mine area are generally considered to be components of other communities. FloraSearch (2017) concludes that there is no White Box, Yellow Box, Blakely's Red Gum Woodland/Grassy White Box Woodland EEC/CEEC within the South Bates Extension Underground Mine area.



MSEC (2018) predicts that far-field horizontal movements resulting from the extraction of Longwalls 17 to 20 are not expected to be associated with any significant strains.

Given the absence of the White Box, Yellow Box, Blakely's Red Gum Woodland/Grassy White Box Woodland EEC/CEEC from the South Bates Extension Underground Mine area, the White Box, Yellow Box, Blakely's Red Gum Woodland/Grassy White Box Woodland EEC/CEEC is not expected to experience impacts resulting from the extraction of Longwalls 17 to 20.

### L.2.3 Central Hunter Valley Eucalypt Forest and Woodland

The Development Consent (DA 305-7-2003) includes performance measures specific to the Central Hunter Valley Eucalypt Forest and Woodland EEC/CEEC.

Mapping by FloraSearch (2017) indicates that the community occurs within the South Bates Extension Underground Mine area.

FloraSearch (2017) considered it unlikely that vegetation would be adversely affected by soil cracking caused by subsidence. This conclusion is supported by inspection of previously undermined areas above the North Wambo Underground Mine, which showed that despite evidence of surface cracking of the soil, the condition of the vegetation on the undermined area was not noticeably different from that on adjacent similar unmined areas and showed no signs of dieback (FloraSearch, 2017). FloraSearch (2017) also noted that the South Bates Extension Underground Mine may result in some potential impacts to a small area of woodland vegetation (0.25 ha) associated with the potential for surface ponding. The majority of this area is associated with the natural section of North Wambo Creek, more than 400 m from Longwall 20.

MSEC (2018; 2019) have reviewed the subsidence predictions for Longwalls 17 to 20 and concluded that the maximum predicted subsidence parameters are the same as for or lower than the South Bates Extension Underground Mine. FloraSearch (2017) concluded that the South Bates Extension Underground Mine, including Longwalls 17 to 20, is unlikely to have a significant impact on threatened flora species, populations, ecological communities or critical habitat.

Monitoring of environmental consequences against performance indicators and measures relating to threatened ecological communities within the Longwalls 17 to 20 Application Area is discussed in Section 5.4 of the BMP.

### L.2.4 Other Threatened Ecological Communities

The Development Consent (DA 305-7-2003) includes performance measures for other threatened ecological communities.

Vegetation mapping has not identified any other threatened ecological communities at the South Bates Extension Underground Mine in addition to those described above.

Monitoring of environmental consequences against performance indicators and measures relating to threatened ecological communities within the Longwalls 17 to 20 Application Area is discussed in Section 5.4 of the BMP.



### L.2.5 Threatened Populations

No flora populations listed in the schedules of the TSC Act or EPBC Act have been found in targeted searches or other sampling conducted over the South Bates Extension Underground Mine area (FloraSearch, 2017).

Any disturbance in the South Bates Extension Underground Mine area (e.g. for remediation) will be conducted in accordance with the VCP and TSMP, which includes procedures in the event that threatened flora populations are identified.

# L.2.6 Threatened Flora Species

No flora species listed in the schedules of the EPBC Act or the TSC Act have been found in targeted searches or other sampling conducted over the South Bates Extension Underground Mine area (FloraSearch, 2017).

Assessments of Significance were undertaken by FloraSearch (2017) to determine the impacts of the South Bates Extension Underground Mine on five potentially occurring threatened flora species, including the:

- White-flowered Wax Plant (Cynanchum elegans);
- Slaty Red Gum (Eucalyptus glaucina);
- Brown Pomaderris (Pomaderris brunnea);
- Small-flower Grevillea (Grevillea parviflora subsp. Parviflora); and
- Illawarra Greenhood (Pterostylis gibbosa).

The assessment indicated that the South Bates Extension Underground Mine is unlikely to have a significant adverse impact on the species, if they were present (FloraSearch, 2017).

Any disturbance in the South Bates Extension Underground Mine area (e.g. for remediation) will be conducted in accordance with the VCP and TSMP, which includes procedures in the event that threatened flora species are identified.

### L.3 Fauna

Eco Logical (2017) concluded that the potential impacts from the South Bates Extension Underground Mine on threatened fauna species are not considered to be significant due to the minor extent of predicted subsidence and the limited area of grassland vegetation to be cleared.

Any disturbance in the South Bates Extension Underground Mine area (e.g. for remediation) will be conducted in accordance with the VCP and TSMP.



## L.4 Aquatic Ecosystems

North Wambo Creek is an ephemeral creek, with surface water flow only occurring during, and for short periods of time after, rainfall events. An assessment of the stream and riparian biota in North Wambo Creek in 2003 (Resource Strategies, 2003) made the following observations:

North Wambo Creek is an intermittent stream. At the time of sampling, North Wambo Creek was characterised by a flowing pool-riffle or pool-run sequence near the confluence with Wollombi Brook; a series of isolated pools in the middle reaches and a dry channel in the upper reaches.

...

North Wambo Creek has been highly disturbed by historic and present grazing activities. The adjacent land use along North Wambo Creek consists of pasture for cattle grazing. Stock access has led to areas of bank destabilisation and erosion, trampling of riparian and aquatic vegetation and the introduction of cattle wastes into flowing and standing water bodies. These impacts were particularly evident around larger water bodies such as the large pool at site NW7 (Figure HD-3). They were however also evident at smaller pools such as those found in the middle reaches of North Wambo Creek. The impacts of cattle were noticeably absent near the confluence of North Wambo Creek with Wollombi Brook due to fencing, steep slopes and lack of pasture.

. . .

The SIGNAL A values for North Wambo Creek sites ranged from 4.6 to 5.6 and from 4.5 to 5.5 for Wambo Creek sites. The individual values suggest the water quality at these sites is "possibly mildly polluted" to "probably moderately polluted" (Chessman, 1995; Chessman et. al., 1997). The SIGNAL A values calculated for the pooled stream data (i.e. stream value) for North Wambo Creek and Wambo Creek were 5.4 and 5.3, respectively. The water quality results for North Wambo Creek and Wambo Creek indicate both streams had similar water quality characteristics at the time of sampling and support the SIGNAL A assessment (refer Section HD4.4).

A more recent assessment of North Wambo Creek and the North Wambo Creek Diversion concluded the following (Niche, 2016):

The ephemeral nature of this stream (i.e. the natural variation in flow) is the controlling factor determining the invertebrates found at this location, however sedimentation from previous land use and input from the stream diversion, is likely to exert some influence on community composition. North Wambo sites below the diversion scored in Band B and C, while within the diversion Site 1 Stage 2 and Site 12 (Stage 3) scored in Band D. Considering the catchment condition, it is reasonable to expect a stream health below reference quality (particularly within the stream diversion), with realistic long term expectations of aquatic health likely to be aligned with Band B.

The communities present particularly within the diversion consisted predominately of adult Hemiptera, Coleopterans, and Dipteran larvae. Poor stream health is expected for a recently established drainage channel, however it is encouraging that water is being retained and providing some habitat for pioneering invertebrates. It is expected that recovery of stream health will be a slow process and take a minimum of ten years to recover to a level comparable to pre- realignment condition.

There are no permanent pools along North Wambo Creek above the South Bates Extension Underground Mine. There are shallow pools that occur after flow and typically dry up within a few weeks due to evaporation and seepage. The natural section of North Wambo Creek is located at a minimum distance of more than 400 m to the north-west of the finishing end of Longwall 20. MSEC (2018) concluded that at this distance, the creek is predicted to experience less than 20 mm of vertical subsidence and would be unlikely to experience measurable tilts, curvatures or strains.



Subsidence associated with the South Bates Extension Underground Mine may result in temporary changes in surface flow and water quality prior to remediation activities. There is not expected to be significant additional impacts on habitat availability for aquatic biota or water supplies for riparian zone vegetation and other biota with the implementation of the proposed remediation measures.

Advisian (2016) concluded that any effect of the reduction in total flow would not be detectable from the current variation in the flow regime. Advisian (2016) also concluded there is not expected to be any measurable change in the range of total suspended solids concentrations downstream of the South Bates Extension Underground Mine once any scour protection works have been implemented.

Therefore, there is not expected to be significant impacts on habitat availability for aquatic biota, instream organic matter processing rates or water supplies for riparian zone vegetation and other biota.

The North Wambo Creek Diversion is located partially above Longwall 17 and adjacent to the finishing ends of Longwalls 18 to 20 (MSEC, 2018; 2019). Potential impacts to the North Wambo Creek Diversion include increased ponding (where it crosses over Longwall 17), cracking in the stream bed and fracturing of bedrock. MSEC (2018; 2019) concluded that it would be necessary to remediate the larger surface cracking within the alignment of the North Wambo Creek Diversion after the extraction of the longwalls directly beneath them.

Given the restricted aquatic habitat present in North Wambo Creek and North Wambo Creek Diversion, it is expected that environmental consequences on aquatic ecosystems would be consistent with the South Bates Extension Underground Mine Modification Environmental Assessment (WCPL, 2017).

### L.5 Wollemi National Park

The visual landscape in the vicinity of the Wambo Coal Mine is dominated by the Wollemi National Park escarpment and the forested landforms that rise behind the escarpment. The escarpment rises above 600 metres (m) Australian Height Datum (AHD) and peaks at Mount Wambo (approximately 650 m AHD). Cliffs associated with the Wollemi National Park escarpment are shown in **Figures L-1 and L-2**.

Other cliffs in the vicinity of South Bates Extension Underground Mine are addressed in the Land Management Plan for Longwalls 17 to 20.

The Development Consent (DA 305-7-2003) includes performance measures specific to the Wollemi National Park.

In regard to potential environmental consequences on the Wollemi National Park escarpment, the South Bates Extension Underground Mine Environmental Assessment (WCPL, 2017) stated:

These cliffs are located outside of the 26.5° angle of draw associated with the Modification longwalls. MSEC (Appendix A) concludes these cliffs are not predicted to experience any significant conventional tilts, curvatures or strains. While these cliffs associated with the Wollemi National Park escarpment could experience low level far-field horizontal movements, it is unlikely that the cliffs would be adversely impacted (Appendix A).



## MSEC (2018) predicts the following for Longwalls 17 to 20:

The predicted vertical subsidence for the Cliffs Associated with the Wollemi Escarpment are less than 20 mm ... Whilst these cliffs could experience very low-levels of vertical subsidence, they are unlikely to experience measurable conventional tilts, curvatures or strains, even if the predicted vertical subsidence were exceeded by a factor of 2 times.

...

The Cliffs Associated with the Wollemi Escarpment are located at a minimum distance of 290 m from these completed WYLW11 to WYLW13 and WMLW14. There were no adverse impacts observed due to the extraction of these longwalls.

...

...it is not expected that there would be adverse impacts on the Cliffs Associated with the Wollemi Escarpment ... resulting from the extraction of WYLW17 to WYLW20.

MSEC (2019) concluded the following with regards to the updated layout for Longwalls 17 to 20:

The Wollemi Escarpment is located south-west of WYLW17 to WYLW20. The cliffs associated with the escarpment and the nearby intermediate level cliffs are more than 1.5 km from the modified finishing ends of the longwalls. The low level cliffs (i.e. not associated with the escarpment) are located directly above the south-western end of WYLW20. These cliffs are more than 1.0 km from the modified longwall finishing ends.

At these distances, the predictions and assessed levels of potential impact for the cliffs do not change due to the proposed modifications to the finishing ends of WYLW17 to WYLW20.

Given the sensitivity of the escarpment and associated cliffs, performance indicators and a monitoring program have been developed for the Wollemi National Park escarpment as summarised in Section 5.4 of the BMP.



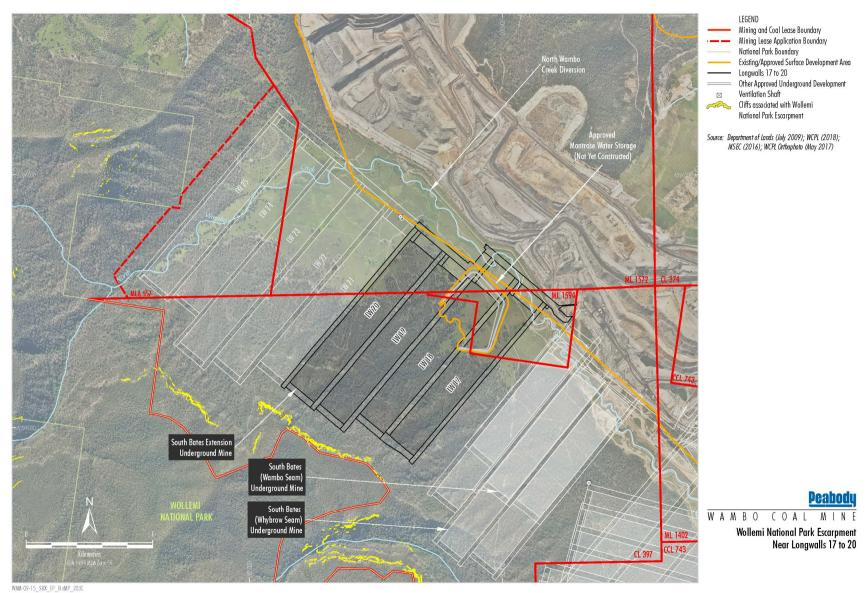


Figure L-1 - Wollemi National Park Escarpment Near Longwalls 17 to 20



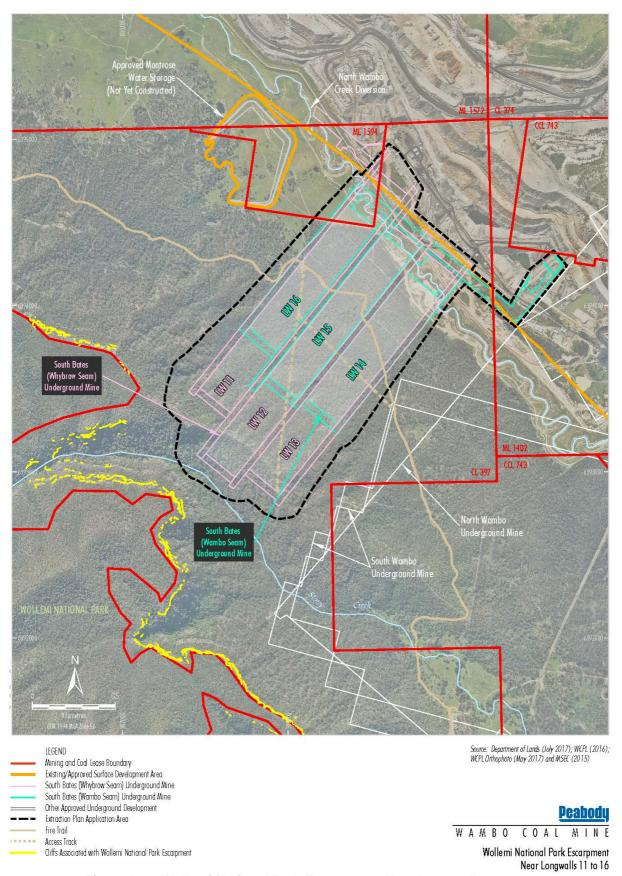


Figure L-2 - Wollemi National Park Escarpment Near Longwalls 11 to 16



APPENDIX M
ASSESSMENT OF POTENTIAL ENVIRONMENTAL
CONSEQUENCE FOR SOUTH BATES UNDERGROUND
MINE



# ASSESSMENT OF POTENTIAL ENVIRONMENTAL CONSEQUENCES FOR SOUTH BATES UNDERGROUND MINE

In accordance with Schedule 4 Condition 22D of DA 305-7-2003, this appendix presents an assessment of the potential environmental consequences of the Extraction Plan, incorporating any relevant information that has been obtained since this consent.

### M.1 Flora

FloraSearch (2015) recorded two threatened ecological communities listed under the TSC Act above South Bates Underground Mine, namely the Central Hunter Grey Box – Ironbark Woodland in the New South Wales North Coast and Sydney Basin Bioregions EEC and the Hunter Valley Footslopes Slaty Box Woodland in the Sydney Basin Bioregion Vulnerable Ecological Community (Hunter Valley Footslopes Slaty Gum Woodland VEC)<sup>1</sup>.

In the South Bates Underground Mine, the Central Hunter Grey Box – Ironbark Woodland in the New South Wales North Coast and Sydney Basin Bioregions EEC is equivalent to Central Hunter Valley Eucalypt Forest and Woodland CEEC (listed under the EPBC Act)<sup>2</sup> and is collectively referred to as the Central Hunter Grey Box – Ironbark Woodland EEC/CEEC.

In regard to potential environmental consequences on flora, FloraSearch (2015) stated:

It is noted that the majority of land within the Study area is currently approved for subsidence impacts associated with mining of Longwalls 11 to 13 in the Whybrow Seam.

Mine subsidence effects on the surface associated with the Modification, are expected to vary slightly according to the depth of cover above the coal seam and surface features such as steep narrow ridge lines. Surface cracking of soils may potentially occur over most of the lower flat areas within the Modification, however would likely be less prevalent as depth of cover increases towards the southern escarpment. Surface cracking can be expected to occur across the crest of the narrow ridge line on the north side of Stony Creek.

...

The Subsidence Assessment prepared for the Modification concluded that there is only minor potential for increased ponding as a result of the Modification and that it would be restricted to the constructed North Wambo Creek diversion (MSEC 2015).

FloraSearch (2015) concluded it is unlikely that vegetation above South Bates Underground Mine would be adversely affected by soil cracking or surface ponding due to mine subsidence, although some minor effects to riparian vegetation may occur along Stony Creek.

As a result of further mine planning and gas monitoring results, the commencing ends of Longwalls 12, 13 and 14 have been shortened and no longer directly undermine Stony Creek. Therefore, Mine Subsidence Engineering Consultants (MSEC) (2017a) predicts it is unlikely that there would be any adverse changes to the levels of ponding along Stony Creek.

Biodiversity Management Plan WA-ENV-MNP-506 Version: 16

Under section 5D of the EP&A Act, reference to threatened species, populations and ecological communities does not include a reference to any VEC. Therefore the Hunter Valley Footslopes Slaty Gum Woodland VEC is not discussed further in this BMP.

The Wambo Development Project is undertaken in accordance with Approval Decision (EPBC 2003/1138) granted on 23 November 2004 under the EPBC Act. The Central Hunter Valley Eucalypt Forest and Woodland was listed as critically endangered under the EPBC Act on 7 May 2015. This listing does not apply to the approved Wambo Development Project pursuant to section 158A of the EPBC Act.



Further, MSEC (2017a; 2017b) predict the subsidence parameters for Longwalls 11 to 16 will be the same as the maxima previously provided in the *South Bates (Wambo Seam) Underground Mine Modification Environmental Assessment* (WCPL, 2015). As such, environmental consequences on flora are expected to be generally consistent with those presented in the South Bates (Wambo Seam) Underground Mine Modification Environmental Assessment (WCPL, 2015).

### M.1.1 Warkworth Sands Woodland Endangered Ecological Community

The Development Consent (DA 305-7-2003) includes performance measures specific to the Warkworth Sands Woodland EEC.

Mapping of the Warkworth Sands Woodland EEC by Orchid Research (2003) indicates that the community has a patchy, yet extensive distribution on lands to the east of Wollombi Brook around Warkworth and between Wollombi Brook and Wallaby Scrub Road. The closest occurrence of the Warkworth Sands Woodland EEC is more than 4 km east of the South Bates Underground Mine.

MSEC (2017a) predicts that far-field horizontal movements resulting from the extraction of Longwalls 11 to 16 are not expected to be associated with any significant strains.

Given the absence of the Warkworth Sands Woodland EEC from the South Bates Underground Mine area, the Warkworth Sands Woodland EEC is not expected to experience impacts resulting from the extraction of Longwalls 11 to 16.

# M.1.2 White Box, Yellow Box, Blakely's Red Gum Woodland/Grassy White Box Woodland Endangered Ecological Community/Critically Endangered Ecological Community

The Development Consent (DA 305-7-2003) includes performance measures specific to the White Box, Yellow Box, Blakely's Red Gum Woodland/Grassy White Box Woodland EEC/CEEC.

Mapping of the White Box, Yellow Box, Blakely's Red Gum Woodland/Grassy White Box Woodland EEC/CEEC by Orchid Research (2003) indicates that the community is represented by scattered occurrences of Yellow Box (Eucalyptus melliodora) in small isolated groups and individuals along both sides of Wollombi Brook, and near the North Wambo Creek Diversion.

Revised vegetation mapping by FloraSearch (2015) shows there is no White Box, Yellow Box, Blakely's Red Gum Woodland/Grassy White Box Woodland EEC/CEEC within the South Bates Underground Mine area.

MSEC (2017a) predicts that far-field horizontal movements resulting from the extraction of Longwalls 11 to 16 are not expected to be associated with any significant strains.

Given the absence of the White Box, Yellow Box, Blakely's Red Gum Woodland/Grassy White Box Woodland EEC/CEEC from the South Bates Underground Mine area, the White Box, Yellow Box, Blakely's Red Gum Woodland/Grassy White Box Woodland EEC/CEEC is not expected to experience impacts resulting from the extraction of Longwalls 11 to 16.



### M.1.3 Other Threatened Ecological Communities

The Central Hunter Grey Box – Ironbark Woodland EEC/CEEC has been recorded in the vicinity of the Longwalls 11 to 16 Application Area by FloraSearch (2015).

The South Bates (Wambo Seam) Underground Mine Modification Environmental Assessment – Flora Assessment (FloraSearch, 2015) provided updated vegetation community mapping and additional flora survey data for the South Bates Underground Mine area.

FloraSearch (2015) concluded Longwalls 11 to 16 are unlikely to significantly impact on the Central Hunter Grey Box – Ironbark Woodland EEC/CEEC.

Monitoring of environmental consequences against performance indicators and measures relating to the Central Hunter Grey Box – Ironbark Woodland EEC/CEEC within the Longwalls 11 to 16 Application Area is discussed in Section 5.4 of the BMP.

# M.1.4 Threatened Populations

No flora populations listed in the schedules of the TSC Act or EPBC Act have been found in targeted searches or other sampling conducted over the South Bates Underground Mine area (FloraSearch, 2015).

Although not recorded in targeted surveys, FloraSearch (2015) considers that two endangered populations, *Acacia pendula population in the Hunter Catchment* and *Cymbidium canaliculatum population in the Hunter Catchment*, may have the potential to occur in small numbers within the Longwalls 11 to 16 Application Area.

FloraSearch (2015) concluded Longwalls 11 to 16 are unlikely to significantly impact on the *Acacia pendula population in the Hunter Catchment* or the *Cymbidium canaliculatum population in the Hunter Catchment*, if they were to occur above the South Bates Underground Mine area.

Any disturbance in the South Bates Underground Mine area (e.g. for remediation) will be conducted in accordance with the VCP and TSMP, which includes procedures in the event that threatened flora populations are identified.

### M.1.5 Threatened Flora Species

No flora species listed in the schedules of the EPBC Act or the TSC Act have been found in targeted searches or other sampling conducted over the South Bates Underground Mine area (FloraSearch, 2015).

FloraSearch (2015) considers that two species would, if present, have any potential to be adversely affected by Longwalls 11 to 16:

- Illawarra Greenhood (Pterostylis gibbosa); and
- White-flowered Wax Plant (Cynanchum elegans).

FloraSearch (2015) concluded Longwalls 11 to 16 are unlikely to significantly impact on threatened flora species if they were to occur above the South Bates Underground Mine area.

Page M-4



Any disturbance in the South Bates Underground Mine area (e.g. for remediation) will be conducted in accordance with the VCP and TSMP, which includes procedures in the event that threatened flora species are identified.

### M.2 Fauna

FloraSearch (2015) concluded it is unlikely that vegetation above the South Bates Underground Mine area would be adversely affected by soil cracking or surface ponding due to mine subsidence.

Given there is unlikely to be any significant adverse effect on flora and subsidence impacts on fauna are expected to be generally consistent with those presented in the *Wambo Development Project Environmental Impact Statement* (Wambo Development Project EIS) and *South Bates (Wambo Seam) Underground Mine Modification Environmental Assessment* (WCPL, 2015), it is expected that environmental consequences on fauna would be generally consistent with those presented in the Wambo Development Project EIS and *South Bates (Wambo Seam) Underground Mine Modification Environmental Assessment* (WCPL, 2015).

## M.3 Aquatic Ecosystems

Stony Creek is the only named natural drainage line in the South Bates Underground Mine area. At the time of sampling, the entire length of Stony Creek was dry and no macroinvertebrate, fish or water quality samples were collected from Stony Creek.

The South Bates (Wambo Seam) Underground Mine Modification Fauna Assessment (Eco Logical, 2015) notes that any potential impacts on Stony Creek are unlikely to be significant.

As a result of further mine planning and gas monitoring results, the commencing ends of Longwalls 12, 13 and 14 have been shortened and no longer directly undermine Stony Creek. Therefore, the maximum predicted subsidence parameters and the potential for environmental consequences for Stony Creek have reduced (MSEC, 2017a).

Given the restricted aquatic habitat present in Stony Creek and the reduction in predicted subsidence effects, it is expected that environmental consequences on aquatic ecosystems would be generally consistent with or less than those presented in the *South Bates (Wambo Seam) Underground Mine Modification Environmental Assessment* (WCPL, 2015).

### M.4 Wollemi National Park

The visual landscape in the vicinity of the Wambo Coal Mine is dominated by the Wollemi National Park escarpment and the forested landforms that rise behind the escarpment. The escarpment rises above 600 metres (m) Australian Height Datum (AHD) and peaks at Mount Wambo (approximately 650 m AHD). Cliffs associated with the Wollemi National Park escarpment are shown in **Figure M-1**.

Other cliffs in the vicinity of South Bates Underground Mine are addressed in the Land Management Plan for Longwalls 11 to 16.

The Development Consent (DA 305-7-2003) includes performance measures specific to the Wollemi National Park.



In regard to potential environmental consequences on the Wollemi National Park escarpment, Section 4.2 of the Wambo Development Project EIS stated:

The Wollemi National Park escarpment would not be subsided by the extraction of Project longwall panels (Appendix O).

MSEC (2017a) predicts the following for Longwalls 11 to 16:

The predicted vertical subsidence for the Cliffs Associated with the Wollemi Escarpment are all less than 20 mm. These cliffs are not predicted to experience any significant conventional tilts, curvatures or strains, even if the predicted vertical subsidence were exceeded by a factor of 2 times.

...

WYLW11 commenced in February 2016 and was completed in July 2016. This longwall is located at a minimum distance of 580 m from the Cliffs Associated with the Wollemi Escarpment. There have been no reported impacts on these cliffs as a result of mining WYLW11.

...

...it is not expected that there would be any adverse impacts on the Cliffs Associated with the Wollemi Escarpment resulting from the extraction of WYLW12, WYLW13 and WMLW14 to WMLW16.

Given the sensitivity of the escarpment and associated cliffs, performance indicators and a monitoring program have been developed for the Wollemi National Park escarpment as summarised in Section 5.4 of the BMP.



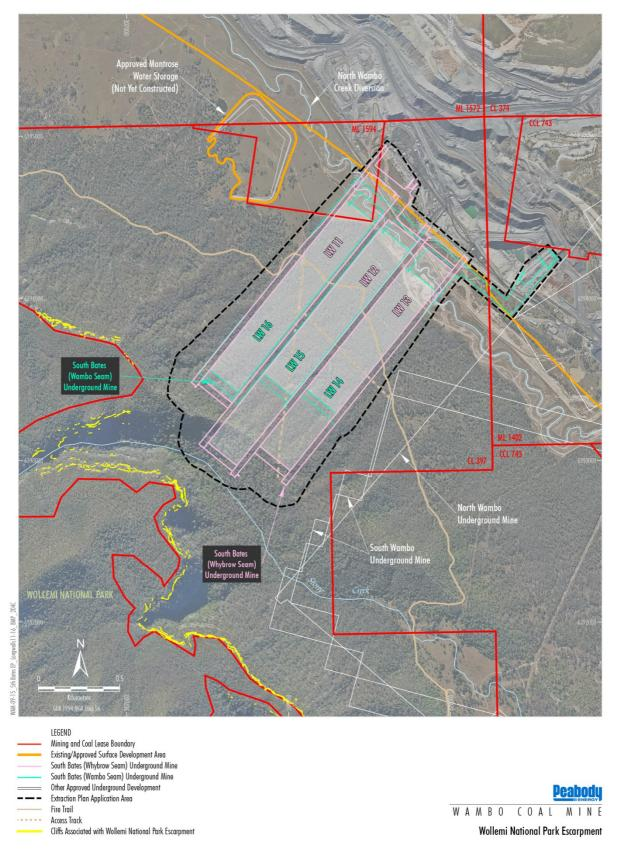


Figure M-1 - Wollemi National Park Escarpment Near Longwalls 11 to 16