# *Wambo Coal Mine and Rail Spur*

Environmental Noise Monitoring January 2020

Prepared for Wambo Coal Pty Limited



Noise and Vibration Analysis and Solutions

Global Acoustics Pty Ltd PO Box 3115 | Thornton NSW 2322 Telephone +61 2 4966 4333 Email global@globalacoustics.com.au ABN 94 094 985 734

# Wambo Coal Mine and Rail Spur

# Environmental Noise Monitoring January 2019

Reference: 20012\_R01

Report date: 12 March 2020

#### **Prepared** for

Wambo Coal Pty Limited PMB 1 Singleton NSW 2330

## Prepared by

Global Acoustics Pty Ltd PO Box 3115 Thornton NSW 2322

Prepared:

Cam LeMessurier

Lemessurier

Consultant

QA Review:

Robert Kirwan

Consultant

Global Acoustics Pty Ltd ~ Environmental noise modelling and impact assessment ~ Sound power testing ~ Noise control advice ~ Noise and vibration monitoring ~ OHS noise monitoring and advice ~ Expert evidence in Land and Environment and Compensation Courts ~ Architectural acoustics ~ Blasting assessments and monitoring ~ Noise management plans (NMP) ~ Sound level meter and noise logger sales and hire

# **Table of Contents**

1 INTRODUCTION	1
1.1 Background	1
1.2 Monitoring Locations & Frequency	
1.3 Terminology & Abbreviations	
2 REGULATOR REQUIREMENTS AND NOISE CRITERIA	
2.1 WCM Development Consent	5
2.2 WCRS Development Consent	5
2.3 Environment Protection Licence	Ę
2.4 Noise Management Plan	
2.5 Noise Criteria	
2.6 Meteorological Conditions	
2.7 Modifying Factors	
2.7.1 Tonality and Intermittent Noise	7
2.7.2 Low-Frequency Noise	8
3 METHODOLOGY	10
3.1 Overview	10
3.2 Attended Noise Monitoring	10
3.3 Meteorological Data	
3.4 Modifying Factors	11
3.5 Attended Noise Monitoring Equipment	12
4 RESULTS	13
4.1 Plant Locations	13
4.2 Total Measured Noise Levels	14
4.3 Modifying Factors	15
4.4 Attended Noise Monitoring	16
4.4.1 Development Consent Weather Conditions	16
4.4.2 EPL Weather Conditions	18
4.5 Atmospheric Conditions	20

<b>5</b> ]	DISCUSSION	21
	5.1 Noted Noise Sources	21
	5.1.1 N01	22
	5.1.2 N03	23
	5.1.3 N16	24
	5.1.4 N20A	25
	5.1.5 N21	26
	5.1.6 N26	
6	SUMMARY	28
<b>Ар</b> А	ppendices  REGULATOR DOCUMENTS	29
В	CALIBRATION CERTIFICATES	39

## 1 INTRODUCTION

# 1.1 Background

Global Acoustics was engaged by Wambo Coal (WC) to conduct a monthly noise survey of operations at Wambo Coal Mine (WCM) and Wambo Coal Rail Spur (WCRS). WCM and WCRS operate under separate development consents and have been monitored separately, while reporting has been combined. The purpose of the survey is to quantify and describe the existing acoustic environment around WCM and WCRS, and compare results with relevant limits.

WC operates both open cut and underground mining operations from their mine at Warkworth, NSW. The open cut operations include use of heavy mobile equipment in open cut pits, on haul roads, and on waste rock emplacements. The underground operations have surface facilities. Both operations utilise a coal handling and preparation plant (CHPP) including conveyors, bins and other material-handling infrastructure.

The WCRS is located between Mt Thorley and Warkworth Village and includes the following components:

- a product coal stockpile and reclaim area, product coal conveyor, train load-out bin, rail loop and a rail spur from the WCM to Mount Thorley;
- rail transport of product coal to the market, an intermittent activity that can take place at any time;
   and
- a locomotive refuelling facility.

Attended environmental noise monitoring described in this report was undertaken during the night of 20/21 January 2020 at a total of six monitoring locations for WCM and WCRS.

# 1.2 Monitoring Locations & Frequency

Monitoring locations, type, and frequency are detailed in Table 1.1 and shown in Figure 1. It should be noted that Figure 1 shows the actual monitoring position, not the location of residences.

Table 1.1: WAMBO COAL MONITORING LOCATIONS AND FREQUENCY<sup>1</sup>

Site Reference	Residence <sup>2</sup>	<b>Monitor Type</b>	<b>Consent Requirements</b>	Frequency
N01	Wambo Road Residence	Attended	Mine & Rail Spur	Monthly
N03	Kelly Residence	Real-Time & Attended	Mine & Rail Spur	Continuous & Monthly
N16	Jerrys Plains Road	Attended	Mine	Monthly
N20A	Redmanvale Road Central	Attended	Mine	Monthly

Site Reference	Residence <sup>2</sup>	<b>Monitor Type</b>	<b>Consent Requirements</b>	Frequency
N20	Redmanvale Road Central	Real-Time	Mine	Continuous
N21	Wambo South	Real-Time & Attended	Mine & Rail Spur	Continuous & Monthly
N26	Redmanvale Road South	Attended	Mine	Monthly

- 1. Sourced from the NMP WA-ENV-MNP-503, January 2018; and
- 2. Monthly attended monitoring locations are shown in italics.



Semice. Geogra map

Figure 1: WCM Attended Noise Monitoring Locations

# 1.3 Terminology & Abbreviations

Definitions of terms and abbreviations which may be used in this report are provided in Table 1.2.

Table 1.2: TERMINOLOGY & ABBREVIATIONS

Descriptor	Definition
dB(A)	Noise level measurement units are decibels (dB). The "A" weighting scale is used to describe human response to noise.
$L_{Amax}$	The maximum A-weighted noise level over a time period.
$L_{A1}$	The noise level which is exceeded for 1 per cent of the time.
L <sub>A1,1</sub> minute	The noise level which is exceeded for 1 per cent of the specified time period of 1 minute.
$L_{A10}$	The noise level which is exceeded for 10 percent of the time.
$L_{\text{Aeq}}$	The average noise A-weighted energy during a measurement period.
$L_{A50}$	The noise level which is exceeded for 50 per cent of the time and the median noise level during a measurement period.
L <sub>A90</sub>	The level exceeded for 90 percent of the time. The $L_{A90}$ level is often referred to as the "background" noise level and is commonly used to determine noise criteria for assessment purposes.
$L_{Amin}$	The minimum A-weighted noise level over a time period.
L <sub>Ceq</sub>	The average C-weighted noise energy during a measurement period. The "C" weighting scale is used to take into account low-frequency components of noise within the audibility range of humans.
SPL	Sound pressure level. Fluctuations in pressure measured as 10 times a logarithmic scale, with the reference pressure being 20 micropascals.
Hertz (Hz)	The frequency of fluctuations in pressure, measured in cycles per second. Most sounds are a combination of many frequencies together.
AWS	Automatic weather station used to collect meteorological data, typically at an altitude of 10 metres
VTG	Vertical temperature gradient in degrees Celsius per 100 metres altitude.
Sigma-theta	The standard deviation of the horizontal wind direction over a period of time.
SC	Stability class (or category) is determined from measured wind speed and either sigma-theta or $VTG$ .
IA	Inaudible. When site noise is noted as IA then there was no site noise at the monitoring location.
NM	Not Measurable. If site noise is noted as NM, this means some noise was audible but could not be quantified.
Day	This is the period 7:00am to 6:00pm.
Evening	This is the period 6:00pm to 10:00pm.
Night	This is the period 10:00pm to 7:00am.

# 2 REGULATOR REQUIREMENTS AND NOISE CRITERIA

# 2.1 WCM Development Consent

The most current development consent for WCM is DA 305-7-2003 (MOD 16, 29 August 2019). Schedule 4 of the WCM consent details specific conditions relating to noise generated by WCM. Relevant sections of the WCM consent are reproduced in Appendix A.

# 2.2 WCRS Development Consent

The most current development consent for Wambo Rail Loop is WCRS DA 177-8-2004 (MOD 3, 29 August 2019), last modified to include a rail refuelling facility. Schedule 4 of the WCRS consent details specific conditions relating to noise generated by WCRS. Relevant sections of the WCRS consent are reproduced in Appendix A.

#### 2.3 Environment Protection Licence

WCM holds Environment Protection Licence (EPL) No. 529 issued by the Environment Protection Authority (EPA) most recently on 19 July 2019. Relevant sections of the EPL are reproduced in Appendix A.

# 2.4 Noise Management Plan

Noise monitoring requirements are detailed in the *Wambo Coal Noise Management Plan WA-ENV-MNP-503* (NMP, January 2018), prepared in accordance with the WCM and WCRS consents. The NMP states that monitoring will be conducted to assess noise levels from WCM and WCRS activities. Noise monitoring for rail activities is undertaken at properties numbered N01, N03 and N21 for rail pass-by noise. Relevant sections of the NMP are reproduced in Appendix A.

#### 2.5 Noise Criteria

Environmental noise criteria for WCM and WCRS are consistent between the WCM development consent, NMP, and EPL. Noise criteria detailed in Table 2.1 have been selected as the most appropriate for each monitoring location and are based on the WCM development consent.

Table 2.1: WCM SPECIFIC CRITERIA

Location	Day L <sub>Aeq,15minute</sub> dB	Evening/Night L <sub>Aeq,15minute</sub> dB	Night L <sub>A1,1minute</sub> dB
N01 <sup>1</sup>	NA	NA	NA
$N03^1$	NA	NA	NA

Location	on Day Evening/Night  LAeq,15minute dB LAeq,15minute dB		Night L <sub>A1,1minute</sub> dB
N16	35	40	50
N20A	35	40	50
N21	35	40	50
N26	35	40	50

Notes: 1. N01 and N03 are acquisition upon request and noise criteria are NA 'not applicable'.

# 2.6 Meteorological Conditions

In accordance with the WCM consent, noise generated by WCM is to be measured in accordance with the relevant requirements, and exemptions (including certain meteorological conditions) of the EPA's 'Industrial Noise Policy' (INP, 2000). In accordance with this requirement, it has been assumed that noise limits apply under all meteorological conditions except during:

- rainfall;
- wind speeds (at 10m above ground) greater than 3 m/s; and/or
- atmospheric stability class G.

Condition L4.5 of the EPL uses slightly different terminology and noise limits outlined in the EPL apply under the following meteorological conditions:

- a) wind speeds of up to 3m/s at 10 metres above the ground level; or
- b) temperature inversion conditions of up to 3°C/100m (stability class F) and wind speeds of up to 2m/s at 10 metres above the ground.

Condition L4.6 of the EPL states that "... temperature inversion conditions must be identified using the sigma-theta method in the EPA's Noise Policy for Industry..." (NPfI, October 2017).

The sigma-theta method outlined in the NPfI allows stability class to be determined from sigma-theta and wind speed data. However, temperature inversion gradient (VTG) cannot be determined by this method. Consequently, stability class prevailing during each measurement has been assessed against the stability class that corresponds with the EPL VTG to determine whether noise criteria were applicable.

# 2.7 Modifying Factors

The EPA NPfI was approved for use in NSW in October 2017, and supersedes the EPA's 'Industrial Noise Policy' (INP, 2000). Assessment and reporting of modifying factors is to be carried out in accordance with Fact Sheet C of the NPfI.

NPfI modifying factors, as they are applicable to mining noise, are described in more detail below.

#### 2.7.1 Tonality and Intermittent Noise

As defined in the NPfI:

Tonal noise contains a prominent frequency and is characterised by a definite pitch.

Intermittent noise is noise where the level suddenly drops/increases several times during the assessment

period, with a noticeable change in source noise level of at least 5 dB(A); for example, equipment cycling on and off. The intermittency correction is not intended to be applied to changes in noise level due to meteorology.

#### 2.7.2 Low-Frequency Noise

#### As defined in the NPfI:

Low frequency noise is noise with an unbalanced spectrum and containing major components within the low-frequency range (10 - 160 Hz) of the frequency spectrum.

The NPfI contains the current method of assessing low-frequency noise, which is a 2 step process as detailed below:

Measure/assess source contribution C-weighted and A-weighted  $L_{eq}$ , T levels over the same time period. The low frequency noise modifying factor correction is to be applied where the C-A level is 15 dB or more and:

- where any of the 1/3 octave noise levels in Table C2 are exceeded by **up to and including** 5 dB and cannot be mitigated, a 2 dBA positive adjustment to measured A weighted levels applies for the evening/night period; and
- where any of the 1/3 octave noise levels in Table C2 are exceeded by **more than** 5 dB and cannot be mitigated, a 5 dBA positive adjustment to measured A weighted levels applies for the evening/night period and a 2 dBA positive adjustment applies for the daytime period.

Table C2 and associated notes from the NPfI is reproduced below:

Table C2: One-third octave low-frequency noise thresholds.

Hz/dB(Z)	One-	One-third octave L <sub>Zeq,15min</sub> threshold level											
Frequency (Hz)	10	12.5	16	20	25	31.5	40	50	63	80	100	125	160
dB(Z)	92	89	86	77	69	61	54	50	50	48	48	46	44

#### Notes:

- dB(Z) = decibel (Z frequency weighted).
- For the assessment of low-frequency noise, care should be taken to select a wind screen that can protect the microphone from wind-induced noise characteristics at least 10 dB below the threshold values in Table C2 for

wind speeds up to 5 metres per second. It is likely that high performance larger diameter wind screens (nominally 175 mm) will be required to achieve this performance (Hessler, 2008). In any case, the performance of the wind screen and wind speeds at which data will be excluded needs to be stated.

- Low-frequency noise corrections only apply under the standard and/or noise-enhancing meteorological conditions.
- Where a receiver location has had architectural acoustic treatment applied (including alternative means of
  mechanical ventilation satisfying the Building Code of Australia) by a proponent, as part of consent
  requirements or as a private negotiated agreement, alternative external low-frequency noise assessment
  criteria may be proposed to account for the higher transmission loss of the building façade.
- Measurements should be made between 1.2 and 1.5 metres above ground level unless otherwise approved through a planning instrument (consent/approval) or environment protection licence, and at locations nominated in the development consent or licence.

#### 3 METHODOLOGY

#### 3.1 Overview

Attended environmental noise monitoring was conducted in general accordance with Australian Standard AS1055 'Acoustics, Description and Measurement of Environmental Noise', relevant NSW EPA requirements, and the NMP. Meteorological data was obtained from the WCM automatic weather station (AWS) which allowed correlation of atmospheric parameters with measured noise levels.

# 3.2 Attended Noise Monitoring

During this survey, monthly attended monitoring was undertaken during the night period at each location. The duration of each measurement was 15 minutes. Atmospheric condition measurement was also undertaken at each monitoring location.

Attended monitoring is preferred to the use of noise loggers when determining compliance with prescribed limits as it allows an accurate determination of the contribution, if any, to measured noise levels by the source of interest (in this case WCM and/or WCRS).

This survey presents noise levels gathered during attended monitoring that are the result of many sounds reaching the sound level meter microphone during monitoring. Received levels from various noise sources were noted during attended monitoring and particular attention was paid to the extent of WCM/WCRS's contribution, if any, to measured levels. At each receptor location, WCM/WCRS's LAeq,15minute and LA1,1minute (in the absence of any other noise) was measured directly, where possible, or, determined by frequency analysis.

If the exact contribution of the source of interest cannot be established, due to masking by other noise sources in a similar frequency range, but site noise levels are observed to be well below (more than 5 dB lower than) any relevant criterion, a maximum estimate of the potential contribution of the site might be made based on other measured site-only noise descriptors in accordance with Section 7.1 of the NPfI. This is generally expressed as a 'less than' quantity, such as <20 dB or <30 dB.

The terms 'Inaudible' (IA) or 'Not Measurable' (NM) may also be used in this report. When site noise is noted as IA, no site noise was audible at the monitoring location. When site noise is noted as NM, this means some noise was audible but could not be quantified. If site noise was NM due to masking but estimated to be significant in relation to a relevant criterion, we would employ methods (e.g. measure closer and back calculate) to determine a value for reporting.

All sites noted as NM in this report are due to one or more of the following reasons:

Site noise levels were extremely low and unlikely, in many cases, to be even noticed;

- Site noise levels were masked by another relatively loud noise source that is characteristic of the environment (e.g. breeze in foliage or continuous road traffic noise) that cannot be eliminated by moving closer; and/or
- It was not feasible, nor reasonable to employ methods such as move closer and back calculate. Cases
  may include, but are not limited to, rough terrain preventing closer measurement, addition/removal
  of significant source to receiver shielding caused by moving closer, and meteorological conditions
  where back calculation may not be accurate.

A measurement of  $L_{A1,1minute}$  corresponds to the highest noise level generated for 0.6 second during one minute. In practical terms this is the highest noise level, or  $L_{Amax}$ , received from the site during the entire measurement period (i.e. the highest level of the worst minute during the 15 minute measurement).

# 3.3 Meteorological Data

Meteorological data was obtained from the WCM meteorological station; this was logged at 10-minute intervals. Atmospheric parameters include wind speed, wind direction, rainfall and sigma theta. When meteorological data is provided in less than 15 minute intervals, an analysis must be conducted to determine the meteorological conditions present for the majority of each measurement period and whether those conditions result in noise criteria being applicable or not.

# 3.4 Modifying Factors

Years of monitoring have indicated that noise levels from mining operations, particularly those measured at significant distances from the source are relatively continuous and broad spectrum. Given this, noise levels from WCM at the monitoring locations are unlikely to be intermittent or tonal.

Assessment of low-frequency modifying factors is necessary when application of the maximum correction could potentially result in an exceedance of the relevant site-only  $L_{Aeq}$  criterion. Low-frequency analysis is therefore undertaken for measurements in this report where:

- meteorological conditions resulted in criteria being applicable;
- contributions from WCM were audible and directly measurable, such that the site-only L<sub>Aeq</sub> was not "NM" or less than a maximum cut off value (e.g. "<20 dB" or "<30dB");</li>
- contributions from WCM were within 5 dB of the relevant  $L_{Aeq}$  criterion, as 5 dB is the maximum penalty that can be applied by low-frequency modifying factors; and
- WCM was the only low-frequency noise source.

All measurements meeting these conditions were evaluated for possible low-frequency penalty applicability

in accordance with the NPfI.

# 3.5 Attended Noise Monitoring Equipment

Equipment used to measure environmental noise levels are listed in Table 3.1. Calibration certificates are provided in Appendix B.

Table 3.1: ATTENDED NOISE MONITORING EQUIPMENT

Model	Serial Number	Calibration Due Date
Rion NA-28 sound level analyser	00320304	26/11/20
Rion NA-28 sound level analyser	01070590	25/06/20
Pulsar 106 acoustic calibrator	P79631	22/01/21
Pulsar 106 acoustic calibrator	P81334	22/11/20

## 4 RESULTS

#### 4.1 Plant Locations

During monitoring undertaken on 20/21 January 2020 between 22:00 and 02:00, equipment in operation was as follows:

- LD393 Underground managing stockpile with 3x trucks;
- Ex211: HD-02-WRAO Double Benching Rider A waste, blocky material on low wall side, all waste to
  Inpit homestead, delays with fueling on the run, delays with blocky material to safely load trucks,
  early LB walk off bench;
- Ex212: HD-S2-WMAO Conventionally benching Wambo A waste back to the east, all waste RL75/Rl160. DOWN: 6:25/6:41pm 12:00/1:00am oil pressure shut down. short 1x truck, 2x trucks toilet breaks, prep/relocate time 15mins, early LB walk off bench;
- Ex213: ME-S2-WMBO Double benching Wambo B waste towards the north, uncovering coal, all waste RL50 B/T/rl75ramp, relocate 10mins, early last bucket 1x truck to w/s end of shift, relocate/preptime 15mins, early LB walk off bench;
- Ex214: ME-S2-WMAO Double benching Wambo waste, all waste RL50 B/T, prep time:15mins, early LB walk off bench;
- Ex217: HD-S2-WMAO Deck loading Wambo A waste, uncovering Wambo A coal, all waste inpit LB waste 7:20pm, bench prep/relocate: 20mins moved to deck loading Wambo A coal, feeding the washery/low ash stockpile FB coal: 7:39pm, moved to conventionally benching Wambo A;
- Ex218: HD-S2-WMAO Double benching Wambo A waste to the east, blocky large material, all waste RL75, short on trucks start of shift, delay in fB sos contacting w/s about quick tip, early LB walk off bench;
- Ex219: HD-S2-WRCO Double benching Rider C waste to the north raising the floor, all waste RI75/RI160, delay in FB sos contacting w/s about oil leak, DOWN hyd over temp 7:55-8:10, 8:30-8:45, 9:15-9:30, 10-10:30 1.3hrs, early LB walk off bench;
- LD393 SBU stockpile 3x trucks, feeding washery, LB- 7:25pm on stand ex 217 resuming coal supply, fed washery low ash coal on the rom during ex217 crib break; and
- LD392 stand.
- All EX down for crib 23:00 to 23:45.

## 4.2 Total Measured Noise Levels

Overall noise levels measured at each location during attended measurements are provided in Table 4.1. Discussion as to the noise sources responsible for these measured levels is provided in Section 5 of this report.

Table 4.1: MEASURED NOISE LEVELS – JANUARY 2019<sup>1</sup>

Location	Start Date and Time	L <sub>Amax</sub> dB	L <sub>A1</sub> dB	L <sub>A10</sub> dB	L <sub>Aeq</sub> dB	L <sub>A50</sub> dB	L <sub>A90</sub> dB	L <sub>Amin</sub> dB	L <sub>Ceq</sub> dB
N01	20/01/2020 22:37	46	44	38	35	33	30	27	54
N03	21/01/2020 00:09	53	48	44	42	42	40	36	64
N16	20/01/2020 23:11	42	36	31	29	28	27	26	53
N20A	20/01/2020 22:37	49	39	33	29	25	23	21	49
N21	20/01/2020 22:08	47	34	30	29	28	27	25	54
N26	20/01/2020 22:06	46	45	44	43	43	41	37	52

<sup>1.</sup> Levels in this table are not necessarily the result of activity at WCM or WCRS.

# 4.3 Modifying Factors

Measured site-only levels were assessed for the applicability of modifying factors in accordance with the NPfI.

There were no intermittent or tonal noise sources, as defined in the NPfI, audible from site during the survey.

None of the measurements satisfied the conditions outlined in Section 3.4 when assessing low-frequency noise. Therefore no further assessment of modifying factors was undertaken.

# 4.4 Attended Noise Monitoring

#### 4.4.1 Development Consent Weather Conditions

Table 4.2 to Table 4.3 detail noise levels from WCM in the absence of other noise sources. Noise criteria are applicable if weather conditions during the measurement were within parameters outlined in the WCM development consent.

Table 4.2: LAea.15minute GENERATED BY WCM AGAINST PROJECT APPROVAL METEOROLOGICAL CONDITIONS – JANUARY 2019

Location	Start Date and Time	Wind Speed m/s	Stability Class	Criterion L <sub>Aeq,15min</sub> dB¹	Criterion Applies? <sup>2</sup>	WCM L <sub>Aeq,15min</sub> dB <sup>3,4</sup>	Exceedance <sup>4,5</sup>
N01	20/01/2020 22:37	0.4	F	NA	NA	25	NA
N03	21/01/2020 00:09	0.7	F	NA	NA	24	NA
N16	20/01/2020 23:11	0.4	F	40	Yes	<20	Nil
N20A	20/01/2020 22:37	0.4	F	40	Yes	<25	Nil
N21	20/01/2020 22:08	0.3	F	40	Yes	25	Nil
N26	20/01/2020 22:06	0.3	F	40	Yes	IA	Nil

- 1. NA indicates that criterion is not applicable, as this location is within the Zone of Affectation;
- 2. The noise emission limits identified in the above table do not apply during rain and/or wind speeds (at 10m above ground) greater than 3 m/s and/or atmospheric stability class G. Criterion may or may not apply due to rounding of meteorological data values;
- 3. Site-only  $L_{Aeq,15minute}$  attributed to WCM, including modifying factors if applicable;
- 4. Bold results in red indicate an exceedance of relevant criterion; and
- NA in exceedance column means atmospheric conditions outside conditions specified in approval, therefore criterion was not applicable, or there is no applicable criterion.

Table 4.3: L<sub>A1.1minute</sub> GENERATED BY WCM AGAINST PROJECT APPROVAL METEOROLOGICAL CONDITIONS – JANUARY 2019

Location	Start Date and Time	Wind Speed m/s	Stability Class	Criterion L <sub>A1,1min</sub> dB <sup>1</sup>	Criterion Applies? <sup>2</sup>	WCM L <sub>A1,1min</sub> dB <sup>3,4</sup>	Exceedance <sup>4,5</sup>
N01	20/01/2020 22:37	0.4	F	NA	NA	27	NA
N03	21/01/2020 00:09	0.7	F	NA	NA	53	NA
N16	20/01/2020 23:11	0.4	F	50	Yes	26	Nil
N20A	20/01/2020 22:37	0.4	F	50	Yes	<25	Nil
N21	20/01/2020 22:08	0.3	F	50	Yes	26	Nil
N26	20/01/2020 22:06	0.3	F	50	Yes	IA	Nil

- 1. NA indicates that criterion is not applicable, as this location is within the Zone of Affectation;
- 2. The noise emission limits identified in the above table do not apply during rain and/or wind speeds (at 10m above ground) greater than 3 m/s and/or atmospheric stability class G. Criterion may or may not apply due to rounding of meteorological data values;
- 3. Site-only L<sub>A1,1minute</sub> attributed to WCM;
- 4. Bold results in red indicate an exceedance of relevant criterion; and
- 5. NA in exceedance column means atmospheric conditions outside conditions specified in approval, therefore criterion was not applicable, or there is no applicable criterion.

#### 4.4.2 EPL Weather Conditions

Table 4.4 and Table 4.5 detail noise levels from WCM in the absence of other noise sources. Noise criteria are applicable if weather conditions during the measurement were within parameters outlined in the WCM EPL.

Table 4.4: LAeq, 15minute GENERATED BY WCM AGAINST EPL METEOROLOGICAL CONDITIONS – JANUARY 2019

Location	Start Date and Time	Wind Speed m/s	Stability Class	Criterion LAeq,15min dB¹	Criterion Applies? <sup>2</sup>	WCM L <sub>Aeq,15min</sub> dB	Exceedance <sup>4,5</sup>
N01	20/01/2020 22:37	0.4	F	NA	NA	25	NA
N03	21/01/2020 00:09	0.7	F	NA	NA	42	NA
N16	20/01/2020 23:11	0.4	F	40	Yes	<20	Nil
N20A	20/01/2020 22:37	0.4	F	40	Yes	<25	Nil
N21	20/01/2020 22:08	0.3	F	40	Yes	25	Nil
N26	20/01/2020 22:06	0.3	F	40	Yes	IA	Nil

- 1. NA indicates that criterion is not applicable, as this location is within the Zone of Affectation;
- 2. Noise emission limits identified in the above table apply under meteorological conditions of wind speeds of up to 3 m/s at 10 metres above ground level, or stability category F temperature inversion conditions and wind speeds of up to 2 m/s at 10 metres above ground level. Criterion may or may not apply due to rounding of meteorological data values;
- $3. \quad \textit{Site-only $L_{Aeq,15minute}$ attributed to WCM, including modifying factors if applicable;} \\$
- 4. Bold results in red indicate an exceedance of relevant criterion; and
- 5. NA in exceedance column means atmospheric conditions outside conditions specified in EPL, therefore criterion was not applicable, or there is no applicable criterion.

Table 4.5: LA1.1minute GENERATED BY WCM AGAINST EPL METEOROLOGICAL CONDITIONS – JANUARY 2019

Location	Start Date and Time	Wind Speed m/ s	Stability Class	Criterion L <sub>A1,1min</sub> dB <sup>1</sup>	Criterion Applies? <sup>2</sup>	WCM L <sub>A1,1min</sub> dB <sup>3,4</sup>	Exceedance <sup>4,5</sup>
N01	20/01/2020 22:37	0.4	F	NA	NA	27	NA
N03	21/01/2020 00:09	0.7	F	NA	NA	53	NA
N16	20/01/2020 23:11	0.4	F	50	Yes	26	Nil
N20A	20/01/2020 22:37	0.4	F	50	Yes	<25	Nil
N21	20/01/2020 22:08	0.3	F	50	Yes	26	Nil
N26	20/01/2020 22:06	0.3	F	50	Yes	IA	Nil

- 1. NA indicates that criterion is not applicable, as this location is within the Zone of Affectation;
- 2. Noise emission limits identified in the above table apply under meteorological conditions of wind speeds of up to 3 m/s at 10 metres above ground level, or stability category F temperature inversion conditions and wind speeds of up to 2 m/s at 10 metres above ground level. Criterion may or may not apply due to rounding of meteorological data values;
- 3. Site-only L<sub>A1,1minute</sub> attributed to WCM;
- 4. Bold results in red indicate an exceedance of relevant criterion; and
- 5. NA in exceedance column means atmospheric conditions outside conditions specified in EPL, therefore criterion was not applicable, or there is no applicable criterion.

# 4.5 Atmospheric Conditions

Atmospheric condition data measured by the operator during each measurement using a Kestrel hand-held weather meter is shown in Table 4.6. The wind speed, direction and temperature were measured at approximately 1.8 metres. Attended noise monitoring is not undertaken during rain, hail, or wind speeds above 5 m/s at microphone height.

Table 4.6: MEASURED ATMOSPHERIC CONDITIONS – JANUARY 2019

Location	Start Date and Time	Temperature ° C	Wind Speed m/s	Wind Direction  ° Magnetic North  1	Cloud Cover 1/8s
N01	20/01/2020 22:37	27	0.0	-	0
N03	21/01/2020 00:09	24	0.0	-	0
N16	20/01/2020 23:11	24	0.3	250	0
N20A	20/01/2020 22:37	29	0.9	250	0
N21	20/01/2020 22:08	28	0.9	110	0
N26	20/01/2020 22:06	30	1.0	250	0

Notes:

Meteorological data used for compliance assessment is sourced from the WCM AWS.

<sup>1. &</sup>quot;-" indicates calm conditions at monitoring location.

## 5 DISCUSSION

#### 5.1 Noted Noise Sources

During attended monitoring, the time variations (temporal characteristics) of noise sources are taken into account in each measurement via statistical descriptors. From these observations, summaries have been derived for each location and provided in this chapter. Statistical 1/3 octave-band analysis of environmental noise was undertaken and the following figures display frequency ranges of various noise sources at each location for  $L_{A1}$ ,  $L_{A10}$ ,  $L_{Aeq'}$ ,  $L_{A50}$  and  $L_{A90}$  descriptors. These figures also provide, graphically, statistical information for these noise levels.

An example is provided as Figure 2 where it can be seen that frogs and insects are generating noise at frequencies above 1000 Hz while mining noise is at frequencies less than 1000 Hz, which is typical. Adding levels at frequencies that relate to mining only allows separate statistical results to be calculated. This analysis cannot always be performed if there are significant levels of other noise at the same frequencies as mining, such as dogs, cows, or (most commonly) road traffic.

It should be noted that the method of summing statistical values up to a cut-off frequency can overstate the  $L_{A1}$  result by a small margin but is entirely accurate for  $L_{Aeq}$ .

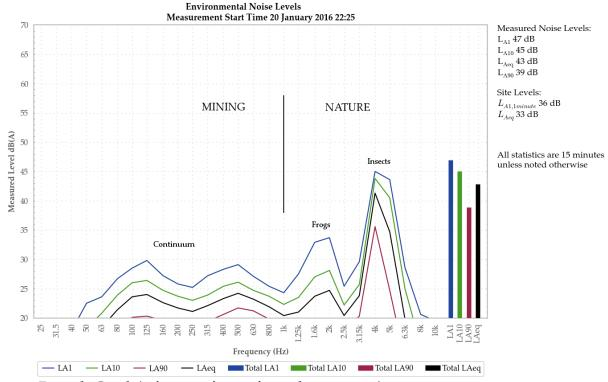


Figure 2: Example Graph (refer to section 5.1 for explanatory note)

#### 5.1.1 N01

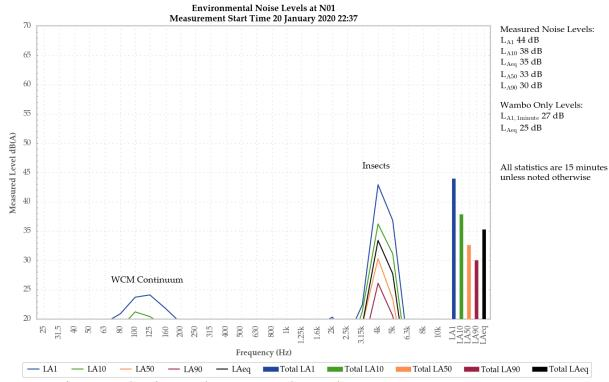


Figure 3: Environmental Noise Levels, N01 - Wambo Road

A low level continuum was audible from WCM at times during the measurement, generating the site only  $L_{\mbox{Aeq}}$  of 25 dB and  $L_{\mbox{A1,1minute}}$  of 27 dB.

Insect noise primarily generated the measured levels.

#### 5.1.2 NO3

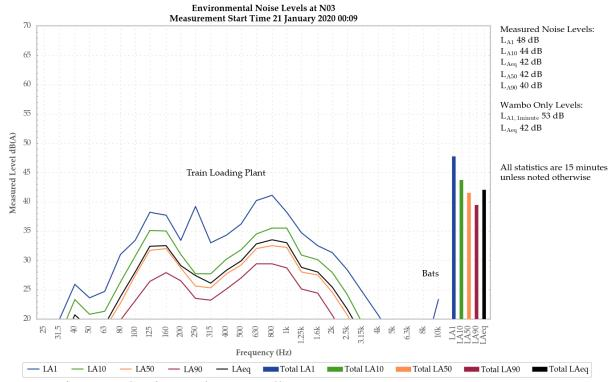


Figure 4: Environmental Noise Levels, N03 - Kelly

WCM train loading plant was audible throughout the measurement, and generated the site-only  $L_{\mbox{Aeq,15}\mbox{minute}}$  of 42 dB. Surges in the noise generated the site-only  $L_{\mbox{A1,1}\mbox{minute}}$  of 53 dB.

Bats were also noted.

#### 5.1.3 N16

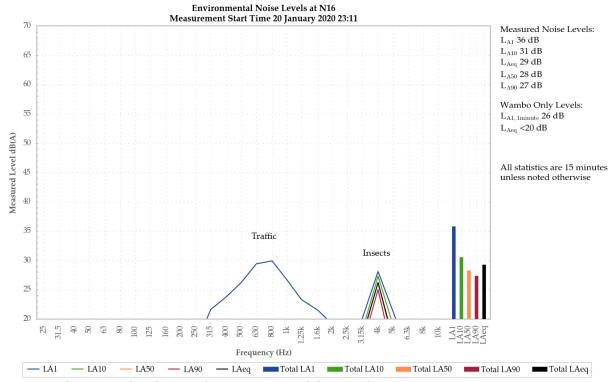


Figure 5: Environmental Noise Levels, N16 - Jerrys Plains Road

WCM impacts were audible at times throughout the measurement generating a site-only  $L_{Aeq,15minute}$  of less than 20 dB, and a site-only  $L_{A1,1minute}$  of 26 dB.

Continuum from another mining operation, insects and road traffic were also noted.

#### 5.1.4 N20A

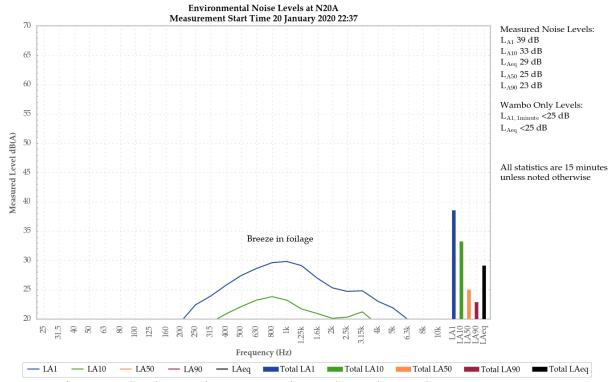


Figure 6: Environmental Noise Levels, N20A - Redmanvale Road Central

A low level continuum from WCM was audible at times throughout the measurement, generating a site-only  $L_{Aeq,15minute}$  and  $L_{A1,1minute}$  of less than 25 dB.

Breeze in foliage was the primary contributor to the measured levels.

Bats, dogs, insects and frogs were also noted.

#### 5.1.5 N21

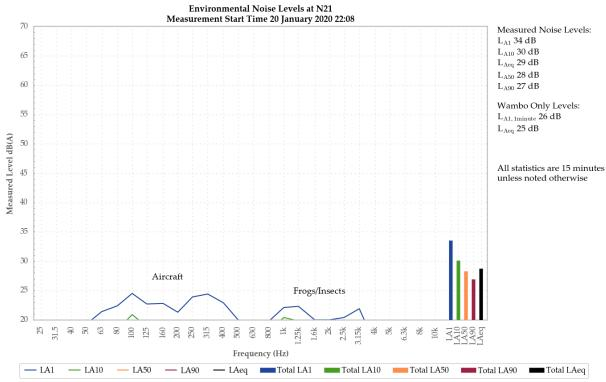


Figure 7: Environmental Noise Levels, N21 - Wambo South

A low level continuum from WCM was audible throughout the measurement, generating the site-only  $L_{\mbox{Aeq,15}\mbox{minute}}$  of 25 dB and  $L_{\mbox{A1,1}\mbox{minute}}$  of 26 dB.

Noise from aircraft and frogs/insects contributed to the measured levels.

Breeze in foliage was also noted.

#### 5.1.6 N26

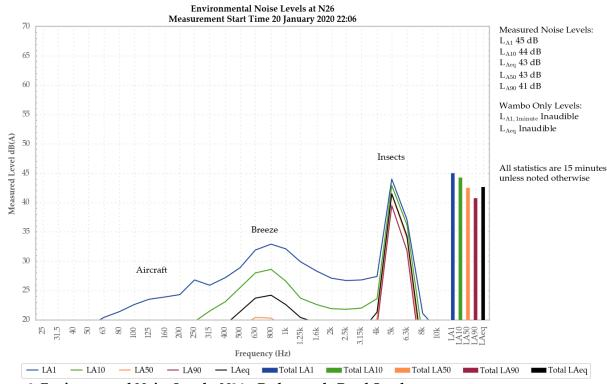


Figure 8: Environmental Noise Levels, N26 - Redmanvale Road South

WCM was inaudible throughout the measurement.

Insects primarily generated the measured levels.

Breeze in foliage, aircraft and road traffic tyre noise were also noted.

## 6 SUMMARY

Global Acoustics was engaged by WC to conduct a monthly noise survey of operations at WCM and WCRS. The purpose of the survey is to quantify and describe the existing acoustic environment and compare results with relevant limits.

Attended environmental noise monitoring described in this report was undertaken during the night of 20/21 January 2020 at six monitoring locations.

Noise levels from WCM and WCRS complied with relevant criteria at all monitoring locations during the January 2019 survey. Criteria may not always be applicable due to meteorological conditions at the time of monitoring.

**Global Acoustics Pty Ltd** 

# **APPENDIX**

# A REGULATOR DOCUMENTS

#### A.1 WAMBO COAL MINE DEVELOPMENT CONSENT

# SCHEDULE 4 SPECIFIC ENVIRONMENTAL CONDITIONS

#### **ACQUISITION UPON REQUEST**

 Upon receiving a written request for acquisition from the landowner of the land listed in Table 1, the Applicant must acquire the land in accordance with the procedures in conditions 9-11 of schedule 5:

Table 1: Land subject to acquisition upon request

2 – Lambkin	23A & B - Kannar
13C - Skinner	31A,B,C & D - Fisher
19A & B – Kelly	51 – Hawkes
22 – Henderson	56 - Haynes

Note: For more information on the numbering and identification of properties used in this consent, see Attachment 1 of the EIS for the Wambo Development Project. Lands titled 23A & B – Kannar, 31A,B,C & D – Fisher, 51 – Hawkes and 56 – Haynes have been acquired and are now mine-owned.

#### <sup>1</sup>NOISE

#### Noise Impact Assessment Criteria

6. The Applicant must ensure that the noise generated by the Wambo Mining Complex does not exceed the noise impact assessment criteria presented in Table 9.

Table 9: Noise impact assessment criteria dB(A))

Day	Evening/Night	Night	Land Number
L <sub>Aeq(15 minute)</sub>	L <sub>Aeq(15 minute)</sub>	L <sub>A1(1 minute)</sub>	
35	41	50	94 – Curlewis
			3 – Birrell

<sup>&</sup>lt;sup>1</sup> Incorporates EPA GTAs

Day	Evening/Night	Night	Land Number
LAeq(15 minute)	LAeq(15 minute)	LA1(1 minute)	
			4B – Circosta
			15B - McGowen/Caslick
			16 – Cooper
			23C – Kannar
35	40	50	25 – Fenwick
55	40	30	28A & B – Garland
			33 -Thelander/O'Neill
			39 – Northcote
			40 – Muller
			254A – Algie
			5 – Strachan
			6 - Merrick
35	39	50	7 - Maizey
			37 - Lawry
			48 - Ponder
			1 - Brosi
			17 - Carter
			18 - Denney
02.2		7 <u>2.2</u> 5	38 - Williams
35	38	50	49 - Oliver
			63 - Abrocuff
			75 - Barnes
			91 - Bailey
			27 - Birralee
			43 - Carmody
35	37	50	137 - Woodruff
			163 - Rodger/Williams
			246 - Bailey
			13B - Skinner
			178 - Smith
35	36	50	188 - Fuller
			262A, B & C - Moses
35	35	50	All other residential or sensitive receptors, excluding the receptors listed in condition 1 above

#### Notes:

 Noise generated by the Wambo Mining Complex is to be measured in accordance with the relevant requirements, and exemptions (including certain meteorological conditions), of the NSW Industrial Noise Policy

#### Land Acquisition Criteria

7. If the noise generated by the Wambo Mining Complex exceeds the criteria in Table 10, the Applicant must, upon receiving a written request for acquisition from the landowner, acquire the land in accordance with the procedures in conditions 9-11 of schedule 5.

Table 10: Land acquisition criteria dB(A)

rable to: Land acquisition chiena db(A)	
Day/Evening/Night	Property
L <sub>Aeq(15 minute)</sub>	
43	94 - Curlewis
	23C – Kannar
	254A - Algie
40	All other residential or sensitive receptor, excluding the receptors listed in condition 1 above

Note: Noise generated by the Wambo Mining Complex is to be measured in accordance with the notes presented below Table 9 above. Property 23C – Kannar has been acquired and is now mine-owned.

#### **Operating Conditions**

- The Applicant must:
  - implement best management practice to minimise the operational, low frequency and traffic noise of the Wambo Mining Complex;
- (b) operate a comprehensive noise management system for the Wambo Mining Complex that uses a combination of predictive meteorological forecasting and real-time noise monitoring data to guide the day to day planning of mining operations and the implementation of both proactive and reactive noise mitigation measures to ensure compliance with the relevant conditions of this consent;
- (c) maintain the effectiveness of noise suppression equipment (if fitted) on plant at all times and ensure defective plant is not used operationally until fully repaired;
- ensure that noise attenuated plant (if used) is deployed preferentially in locations relevant to sensitive receivers;
- (e) minimise the noise impacts of the Wambo Mining Complex during meteorological conditions when the noise limits in this consent do not apply;
- (f) co-ordinate the noise management for the Wambo Mining Complex with the noise management at nearby mines (including HVO South, HVO North and Mt Thorley Warkworth mines) to minimise the cumulative noise impacts of these mines and the Wambo Mining Complex,

to the satisfaction of the Secretary.

#### Noise Management Plan

- 9. The Applicant must prepare a Noise Management Plan for the Wambo Mining Complex to the satisfaction of the Secretary. This plan must:
  - (a) be prepared in consultation with the EPA, and submitted to the Secretary for approval by the end of June 2013;
  - (b) describe the measures that would be implemented to ensure:
    - best management practice is being employed;
    - the noise impacts of the Wambo Mining Complex are minimised during meteorological conditions when the noise limits in this consent do not apply; and
    - compliance with the relevant conditions of this consent;
  - (c) describe the proposed noise management system in detail;
  - (d) include a monitoring program that:
    - uses a combination of real-time and supplementary attended monitoring measures to evaluate the performance of the Wambo Mining Complex;
    - adequately supports the proactive and reactive noise management system for the Wambo Mining Complex;
    - includes a protocol for determining exceedances of the relevant conditions in this consent;
    - evaluates and reports on the effectiveness of the noise management system for the Wambo Mining Complex;
    - provides for the annual validation of the noise model for the Wambo Mining Complex; and include a protocol that has been prepared in consultation with the owners of nearby mines
  - (e) include a protocol that has been prepared in consultation with the owners of nearby mines (including HVO South, HVO North and Mount Thorley Warkworth mines) to minimise the cumulative noise impacts of these mines and the Wambo Mining Complex.

The Applicant must implement the approved management plan as approved from time to time by the Secretary.

#### A.2 WAMBO RAIL SPUR DEVELOPMENT CONSENT

# SCHEDULE 4 GENERAL ENVIRONMENTAL CONDITIONS

#### ACQUISITION UPON REQUEST

 Upon receiving a written request for acquisition from the landowner of the land listed in Table 1, the Applicant shall acquire the land in accordance with the procedures in conditions 1-3 of schedule 5.

Table 1: Land subject to acquisition upon request

19 - L Kelly	55 - E & C Burley
13 - L Kelly	35 - L & O Burley

Note: For more information on the numbering and identification of properties used in this consent, see Attachment 1A and Attachment 1B of the SEE for the Alterations to the Wambo Development Project – Rail and Train Loading Infrastructure.

While the land listed in Table 1 is privately owned, the Applicant shall implement all practicable measures to ensure that the impacts of the development comply with the predictions in the SEE, and the relevant conditions in this consent, at any residence on this land, to the satisfaction of the Director-General.

#### <sup>1</sup>NOISE

#### Noise Impact Assessment Criteria

 The Applicant shall ensure that noise generated by the development, combined with noise generated by any development in the Wambo Mining Complex, does not exceed the noise criteria provided in Table 2, unless higher noise criteria are specified in the consent for the Wambo Coal Mine (DA 305-7-2003).

Table 2: Noise impact assessment criteria dB(A)

Day L <sub>Aeq(15 minute)</sub>	Evening/Night L <sub>Acq(15 minute)</sub>	Night LA1(1 minute)	Land Number
35	35	50	All private residential or sensitive receptors, excluding the receptors listed in Table 1

#### Notes:

- Noise generated by the project is to be measured in accordance with the relevant requirements, and exemptions (including certain meteorological conditions), of the NSW Industrial Noise Policy.
- For this condition to apply, the exceedance of the criteria must be systemic.

#### **Construction Hours**

 The Applicant shall ensure that all construction work is carried out from 7 am to 6 pm Monday to Saturday (inclusive) and 8 am to 6 pm Sundays and Public Holidays.

#### **Operating Hours**

- The Applicant shall:
  - take all practicable measures to minimise train movements at the development on Friday evening (6 pm-9 pm) and Sunday morning (9 am-12 am);
  - (b) report on the implementation and effectiveness of these measures, to the satisfaction of the Director-General.

#### Rail Noise

 The Applicant shall seek to ensure that its rail spur is only accessed by locomotives that are approved to operate on the NSW rail network in accordance with noise limits L6.1 to L6.4 in RailCorp's EPL (No. 12208) and ARTC's EPL (No. 3142) or a Pollution Control Approval issued under the former *Pollution Control Act 1970*.

#### **Noise Monitoring**

- The Applicant shall monitor the noise generated by the development, and noise generated by the Wambo Mine, in general accordance with the Noise Management Plan for the Wambo Mining Complex and the NSW Industrial Noise Policy.
- 7A. By 31 May 2012, the Applicant shall review and update the Noise Management Plan for the Wambo Mining Complex, including a noise monitoring protocol for evaluating compliance with the criteria in condition 3 above.
- 7B. During the first 12 months of operation of the Rail Refuelling Facility, the Applicant must conduct attended noise monitoring at the nearest private receptor during refuelling events, no less often than every three months.

#### A.3 WAMBO RAIL LINE DEVELOPMENT CONSENT

#### Operational Noise

- 8. The Applicant shall ensure noise emissions from the operations of the railway line when measured at any residence along the railway line corridor shall not exceed the following EPA criteria:
  - (a) planning level of LAGQ 24hr 55dBA; and
  - (b) maximum passby level of L<sub>amax</sub> 85dBA

The noise criteria levels shall be measured under prevailing weather conditions in accordance with EPA requirements and to be consistent with EPA's requirements as applied to the New South Wales coal industry, or otherwise agreed to by the EPA.

9. Prior to the commencement of operations, the Applicant shall prepare in consultation with the EPA and Singleton Shire Council an Operational Noise Management Plan. The Operation Noise Management Plan shall demonstrate that all practical design and noise mitigation methods have been undertaken to achieve the noise levels specified in Condition 8.

# A.4 ENVIRONMENT PROTECTION LICENCE 529

L4.1 Noise generated at the premises must not exceed the noise limits presented in the table below. The noise limits in the table below represent the noise contribution from the premises.

Noise Limits dB(A)

Receiver Land Number	Day LAeq(15 minute)	Evening LAeq(15 minute)	Night LAeq(15 minute)	Night LA1(1 minute)
94 - Curlewis	35	41	41	50
3 - Birrell 4B - Circosta 15 - McGowen/ Caslick 16 - Cooper 25 - Fenwick 28 - Garland 33 - Thelander/ O'Neill 39 - Northcote 40 - Muller 254 - Algie	35	40	40	50
5 - Strachan 6 - Merrick 7 - Maizey 37 - Lawry 48 - Ponder	35	39	39	50
1 - Brosi 17 - Carter 18 - Denney 30 - Williams 49 - Oliver 63 - Abrocuff 75 - Barnes 91 - Bailey	35	38	38	50
27 - Birralee 43 - Carmody 137 - Woodruff 163 - Rodger/ Williams 246 - Bailey	35	37	37	50
13B - Skinner 178 - Smith 188 - Fuller 262 - Moses	35	36	36	50

All other residential or sensitive receptors excluding the receptors listed above and also excluding those listed in Table 1 of Schedule 4 of the Wambo Coal	35	35	35	50
Mine				
Development				
Consent (DA				
305-7-2003).				

- L4.2 For the purpose of Condition L4.1:
  - a) Day is defined as the period from 7am to 6pm Monday to Saturday and 8am to 6pm Sundays and Public Holidays,
  - b) Evening is defined as the period from 6pm to 10pm
  - Night is defined as the period from 10pm to 7am Monday to Saturday and 10pm to 8am Sundays and Public Holidays
  - d) The Receiver Land Owner locations are as detailed in the Environmental Impact Statement titled "Wambo Development Project", Volumes 1-5 dated July 2003 and prepared by Resource Strategies Pty Ltd.
- L4.3 Noise from the premises is to be measured at the most affected point or within the residential boundary or at the most affected point within 30m of the dwelling (rural situations) where the dwelling is more than 30m from the boundary to determine compliance with the LAeq(15 minute) noise limits in condition L4.1.

Where it can be demonstrated that direct measurement of noise from the premises is impractical, the EPA may accept alternative means of determining compliance. See Chapter 11 of the NSW Industrial Noise Policy.

The modification factors presented in Section 4 of the NSW Industrial Noise Policy shall also be applied to the measured noise levels where applicable.

- L4.4 Noise from the premises is to be measured at 1m from the dwelling façade to determine compliance with the LA1(1minute) noise limit in condition L4.1.
- L4.5 The noise emission limits identified in condition L4.1 apply under meteorological conditions of:
  - a) Wind speeds of up to 3m/s at 10 metres above the ground level; or
  - b) Temperature inversion conditions of up to 3°C/100m and wind speeds of up to 2m/s at 10 metres above the ground.
- L4.6 In regard to condition 4.5(b) of the Licence, temperature inversion conditions must be identified using the sigma-theta method in the EPA's Noise Policy for Industry, October 2017, from data obtained from the premises weather station at EPA monitoring point 17.

# **APPENDIX**

# **B** CALIBRATION CERTIFICATES



ACOUSTIC Level 7 Building 2 423 Pennant Hills Rd Pennant Hills NSW AUSTRALIA 2120 Research Ph: +61 2 9484 0800 A.B.N. 65 160 399 119 Labs Pty Ltd | www.acousticresearch.com.au

#### Sound Level Meter IEC 61672-3.2013

# Calibration Certificate

Calibration Number C18618

Client Details Global Acoustics Pty Ltd

12/16 Huntingdale Drive Thornton NSW 2322

Equipment Tested/ Model Number : Rion NA-28

Instrument Serial Number: 00370304 Microphone Serial Number: 10421 Pre-amplifier Serial Number: 60313

Pre-Test Atmospheric Conditions

Ambient Temperature: 23.6°€ Relative Humidity: 42.6% Barometric Pressure: 98.42kPa

Lucky Jaiswal

Post-Test Atmospheric Conditions

Ambient Temperature: 22.4°C Relative Humidity: 42.4% Barometric Pressure: 98.45kPa

Calibration Technician: Secondary Check: Lewis Boorman Calibration Date: 26 Nov 2018 Report Issue Date: 29 Nov 2018

Approved Signatory:

Ken Williams

	100		
Clause and Characteristic Tested	Result	Clause and Characteristic Tested	Result
12: Acoustical Sig. tests of a frequency weighting	Pass	17: Level linearity incl. the level range contro	
13: Electrical Sig. tests of frequency weightings	Pass	18: Toneburst response	Pass
14: Frequency and time weightings at 1 kHz	Pass	19: C Weighted Peak Sound Level	Pass
15: Long Term Stability	Pass	20: Overload Indication	Pass
16: Level linearity on the reference level range	Pass	21: High Level Stability	Paux

The sound level meter submitted for testing has successfully completed the class 1 periodic tests of EEC 61672-3:2013, for the environmental conditions under which the tests were performed.

As public evidence was available, from an independent testing organisation responsible for approving the results of pattern evaluation test performed in accordance with IEC 61672-2:2013, to demonstrate that the model of sound level meter fully conformed to the requirements in IEC 61672-1:2013, the sound level meter submitted for testing conforms to the class 1 requirements of IEC 61672-1:2013.

Least Uncertainties of Measurement -

Acoustic Tests Environmental Conditions 32.5 Hz to 8kHz 12.5kHz +0.12dB 16kH= ±0.51 dis Electrical Tests

±0.12dB

Temperature Relative Humidity +0.05% Baromeric Pressure ±0.017kPa

All uncertainties are derived at the 95% confidence level with a coverage factor of 2.



31.3 Hz to 20 kHz

This calibration certificate is to be read in conjunction with the calibration test report.

Acoustic Research Lubs Pty Ltd is NATA Accredited Luboratory Number 14172. Accredited for compliance with ISO/IEC 17025 - calibration

The results of the tests, calibrations and/or measurements included in this document are traceable to

NATA is a signatory to the ILAC Mutual Recognition Arrangement for the mutual recognition of the equivalence of testing, medical testing, calibration and inspection reports.

PAGE FOR I



Acoustic Level 7 Building 2 423 Pennant Hills Rd Pennant Hills NSW AUSTRALIA 2120 Ph: +61 2 9484 0800 A.B.N. 65 160 399 119 Labs Pty Ltd | www.acousticresearch.com.au

#### Sound Calibrator IEC 60942-2017

#### Calibration Certificate

Calibration Number C18619

Client Details Global Acoustics Pty Ltd

12/16 Huntingdale Drive Thornton NSW 2322

Equipment Tested/ Model Number : Pulsar Model 106

Instrument Serial Number: 81334

#### Atmospheric Conditions

Ambient Temperature: 24.2°C Relative Humidity: Barometric Pressure: 97.69kPa

Secondary Check: Lewis Boorman Calibration Technician: Lucky Jaiswal Calibration Date: 22 Nov 2018 Report Issue Date :

Approved Signatory:

Characteristic Tested Result Generated Sound Pressure Level PassFrequency Generated Pass Total Distortion Pass

Nominal Level Measured Frequency Nominal Frequency Measured Level Measured Output 94.2 94.0 10000:0 1000.35

The sound calibrator has been shown to conform to the class 2 requirements for periodic testing, described in Annex B of IEC 60942:2017 for the xound pressure level(5) and frequency(ies) stated, for the environmental conditions under which the tests were performed Least Uncertainties of Measurement -

Specific Tests Generated SPL

+0.11dB Frequency 10.0196

Environmental Conditions Temperature Relative Humidity Barometric Pressure

+0.2°C +2,4% +0,015kPa

All invertainties are derived at the 95% confidence level with a coverage factor of 2.

This calibration certificate is to be read in conjunction with the calibration test report.

Acoustic Research Labs Pty Ltd is NATA Accredited Liboratory Number 14172. Accredited for compliance with ISO/IEC 17025 - calibration.

The results of the tests, calibrations and/or measurements included in this document are traceable to

NATA is a signatory to the ILAC Mutual Recognition Arrangement for the mutual recognition of the equivalence of testing, medical testing, calibration and inspection reports

PAGE 1 OF 1

Ken Williams



Acoustic Level 7 Building 2 423 Pennant Hills Rd Pennant Hills NSW AUSTRALIA 2120 Research Ph: +61 2 9484 0800 A.B.N. 65 160 399 119 La DS Pty Ltd | www.acousticresearch.com.au

#### Sound Level Meter IEC 61672-3.2013

## Calibration Certificate

Calibration Number C18363

Client Details Global Acoustics Pty Ltd

12/16 Huntingdale Drive Thornton NSW 2322

Equipment Tested/ Model Number : Rion NA-28 Instrument Serial Number: 01070590 Microphone Serial Number: 08184 Pre-amplifier Serial Number: 52329

Pre-Test Atmospheric Conditions Ambient Temperature: 21.3°C Relative Humidity: 41.7% Barometric Pressure: 100.95kPa

Post-Test Atmospheric Conditions Ambient Temperature: 22,7°C Relative Humidity: 39,2% Barometric Pressure: 100.89kPa

Calibration Date: 25 Jun 2018 Approved Signatory:

Calibration Technician: Lucky Jaiswal

Secondary Check: Lewis Booman Report Issue Date: 25 Jun 2018

Juan Aguero

Clause and Characteristic Tested Result Clause and Characteristic Tested Result 12: Acoustical Sig. tests of a frequency weighting Pass 17: Level linearity incl. the level range control Pass 13: Electrical Sig. tests of frequency weightings Pass 18: Toneburst response Pass 19: C Weighted Peak Sound Level 14: Frequency and time weightings at 1 kHz. Pass Pass15: Long Term Stability 20; Overload Indication Paus Paxx 16: Level linearity on the reference level range 21: High Level Stability

The sound level meter submitted for testing has successfully completed the class 1 periodic tests of IEC 61672-3:2013, for the environmental conditions under which the tests were performed.

As public evidence was available, from an independent testing organisation responsible for approving the results of pattern evaluation test efformed in accordance with IEC 61672-2:2013, to demonstrate that the model of sound level meter fully conformed to the requirements in IEC 61672-1:2013, the sound level meter submitted for testing conforms to the class 1 requirements of IEC 61672-1:2013

Acoustic Tests 31.5 Hz to 8kHz 12.5kHz 16kHz Electrical Tests

31.5 Hz to 20 kHz

=0.18dH +0.31dtl c0.12dH Least Uncertainties of Measurement Environmental Conditions Temperature Relative Humidity

a0.017kPu

All uncertainties are derived at the 95% confidence level with a coverage factor of 2.



This calibration certificate is to be read in conjunction with the calibration test report

Acoustic Research Labs Pry Ltd is NATA Accredited Laboratory Number 14172 Accredited for compliance with ISO/IEC 17025 - calibration.

The results of the tests, calibrations and/or measurements included in this document are traceable to Australian/notional standards

NATA is a signatory to the ILAC Mutual Recognition Arrangement for the mutual recognition of the equivalence of testing, medical testing, calibration and inspection reports

PAGE 1 OF 1



ACOUSTIC Level 7 Building 2 423 Pennant Hills Rd Pennant Hills NSW AUSTRALIA 2120 Research Ph: +61 2 9484 0800 A.B.N. 65 160 399 119 Labs Pty Ltd | www.acousticresearch.com.au

#### Sound Calibrator IEC 60942-2017

#### Calibration Certificate

Calibration Number C19029

Client Details Global Acoustics Pty Ltd

12/16 Huntingdale Drive Thornton NSW 2322

Equipment Tested/ Model Number: Pulsar Model 106

Instrument Serial Number: 79631

Atmospheric Conditions

Ambient Temperature: 23.1°C Relative Humidity: 58.2% Barometric Pressure: 99.49kPa

Calibration Technician: Charlie Neil Calibration Date: 22 Jan 2019

Secondary Check: Lewis Boorman Report Issue Date : 24 Jan 2019

Approved Signatory:

Characteristic Tested Generated Sound Pressure Level Frequency Generated Pass Pass Total Distortion Pass

Nominal Frequency Nominal Level Measured Frequency Measured Level

The sound cultbrator has been shown to conform to the class 2 requirements for periodic tenting, described in Annex B of E/C 609(2.20)7 for the sound pressure level(s) and frequency(ses) stated, for the environmental conditions under which the tests were performances of Measurensent.

Environmental Conditions

Specific Tests Generated SPL Frequency:

40.01% :0.5%

Relative Humiday Barometric Pressure

All uncertainties are derived at the 95% confidence level with a coverage factor of 2.

This calibration certificate is to be read in conjunction with the calibration test report.



Acoustic Research Labs Pty Ltd is NATA Accredited Laboratory Number 14172. Accredited for compliance with ISO/IEC 17025 - calibration.

The results of the tests, calibrations and/or measurements included in this document are traceable to

NATA is a signatory to the ILAC Mutual Recognition Arrangement for the mutual recognition of the equivalence of testing, medical testing, calibration and inspection reports.

PAGE LOFT

Ken Williams