

# WAMBO GROUNDWATER MANAGEMENT PLAN

Document No. WA-ENV-MNP-509.1

November 2023



## **Document Control**

Document No.	WA-ENV-MNP-509.1
Title	Wambo Groundwater Management Plan
General Description	Groundwater Management at Wambo Coal Mine
Document Owner	WCPL Environment & Community Manager

## **Revisions**

Rev No	Date	Description	Ву	Checked	Signature
1	August 2020	New Groundwater Management Plan (Version 1) for Wambo Mine, following approval of DA305-7-2003 (Modification 16) & DA177-8-2004 (Modification 3). Replaces the Wambo Groundwater Monitoring Program (Version 12).	WCPL	СВ	
2	November 2020	Revised to address minor comments from DPE	WCPL	-	
3	June 2021	Revised to include new GW monitoring locations and revisions following the 2020 Annual Review	WCPL	Adam Skorulis	
4	December 2021	Revised to address DPE comments	WCPL	Adam Skorulis	
5	September 2023	Changes to GW Monitoring Program, recommissioning of SW Dam, remove exploration and tenement conditions no longer applicable, revision considering contemporary groundwater assessments	WCPL	Adam Skorulis, SLR	
6	November 2023	Revised to address request for further information from DPE Water (around comments on the LW24-26 Extraction Plan)	WCPL	Adam Skorulis, SLR	



## **CONTENTS**

1.0	INTRODUCTION	1
1.1	PURPOSE AND OBJECTIVES	1
1.2	SCOPE	1
1.3	RELATIONSHIP TO OTHER MANAGEMENT PLANS	3
1.4	PREPARATION OF THE GWMP	4
1.5	STAKEHOLDER CONSULTATION	4
1.6	STATEMENT OF COMMITMENTS	5
2.0	STATUTORY REQUIREMENTS	6
2.1	LEGISLATION, POLICIES, GUIDELINES AND STANDARDS	6
2.2	DA305-7-2003 CONDITIONS OF CONSENT	6
2.3	INDEPENDENT ENVIRONMENTAL AUDIT RECOMMENDATIONS	9
2.4	GROUNDWATER LICENCE CONDITIONS	9
2.5	MINING TENEMENT AND EXPLORATION LICENCE CONDITIONS	11
3.0	EXISTING ENVIRONMENT AND BASELINE DATA	12
3.1	EXISTING ENVIRONMENT	12
3.2	GROUNDWATER RECEPTORS	16
3.3	GROUNDWATER MONITORING NETWORK	24
3.4	REVIEW OF BASELINE DATA	35
3.5	SITE WATER BALANCE	40
3.6	HYDROGEOLOGICAL MODEL	40
4.0	GROUNDWATER TRIGGERS AND PERFORMANCE CRITERIA	42
4.1	TRIGGER VALUES FOR GROUNDWATER LEVELS	42
4.2	TRIGGER VALUES FOR GROUNDWATER QUALITY	44
4.3	GROUNDWATER PERFORMANCE CRITERIA	45
4.4	PERFORMANCE INDICATORS FOR EXTRACTION PLANS	46
5.0	GROUNDWATER MANAGEMENT MEASURES	49
5.1	GROUNDWATER MANAGEMENT SYSTEM	49
5.2	ANNUAL SITE WATER BALANCE AND SALT BALANCE	50
5.3	HYDROGEOLOGICAL MODEL VALIDATION	50
5.4	DECOMMISSIONING OF BORES	50
5.5	EXPLORATION DRILL HOLES	50
5.6	TRAINING	50
5.7	AUDITING	51



6.0	GROUNDWATER MUNITURING PROGRAM	52
6.1	MONITORING NETWORK, PARAMETERS AND FREQUENCY	52
6.2	MONITORING METHODOLOGY	55
6.3	DATA MANAGEMENT PROCEDURES	55
6.4	DATA REVIEW AND INVESTIGATION	56
7.0	GROUNDWATER RESPONSE PLAN	58
7.1	ADAPTIVE MANAGEMENT	
7.2	INCIDENT DEFINITION	
7.2	IMPACTS ON GROUNDWATER	
7.4	FAILURE TO COMPLY WITH OTHER STATUTORY REQUIREMENTS	
8.0	COMMUNITY COMPLAINT RESPONSE	
9.0	REVIEW AND REPORTING	66
9.1	REVIEW	66
9.2	REPORTING	66
10.0	RESPONSIBILITIES	68
11.0	REFERENCES	69
APPE	NDIX A: EVIDENCE OF CONSULTATION	71
	NDIX B: GWMP SUMMARY OF COMMITMENTS	
Table		
Table 1:	DA305-7-2003 Requirements for this GWMP	7
	DA305-7-2003 Groundwater Management Performance Measures	
Table 5:	Stratigraphy of the Wambo Area	13
	Results of NSW Bore Database Search (at 2020)	
Table 8:	HARTT Analysis Results for Shallow Monitoring Bores	35
Table 8:	Bore Groundwater Level and Quantity (baseline data to April 2015)	38
	Shallow Bores Water Level Trigger Values	
	Bores No Longer Assessed Against Groundwater Level Trigger	
	Shallow Bores Water Quality Trigger Values	
	NWU Performance Indicators	
	SBU Performance Indicators	
	Private Bore Monitoring Program	
Table 19	TARP for Impacts on North Wambo Creek Alluvium	61
	TARP for Wollombi Brook and Wambo Creek Alluvium	
Figure	1	08
Figure 1:	Approved Wambo Coal Mine – Phase 2	2
Figure 2:	Wambo Water Management Plan	3
	Location of Alluvium in Lower Reaches of Creeks	
g 1.	Wambo Groundwater Monitoring Bore Locations	



### 1.0 Introduction

## 1.1 Purpose and Objectives

This Groundwater Management Plan (GWMP) has been developed by Wambo Coal Pty Ltd (WCPL) to address the relevant requirements of WCPL's development consent DA305-7-2003, as relevant to Phase 2 mining operations at the Wambo Coal Mine (Wambo). This GWMP also addresses the requirements of Condition 12 of Exploration Licence EL7211 for the preparation of a Groundwater Monitoring and Modelling Plan (GWMMP).

The key objectives of groundwater management at Wambo are to:

- satisfy regulatory requirements, including meeting required performance criteria;
- ensure there are negligible impacts to adjacent groundwater users (both consumptive users and the environment);
- ensure the underlying and adjacent groundwater resources are not degraded;
- reuse mine impacted water within the WMS to reduce reliance on raw/clean water; and
- minimise adverse effects on downstream waterways (including hydraulic and water quality impacts).

The GWMP has also been prepared in accordance with Condition D5 of DA305-7-2003 (Management Plan Requirements). There are no conditions specific to groundwater management in DA177-8-2004 or WCPL's Environment Protection Licence (EPL) 529.

## 1.2 Scope

This GWMP applies to all Phase 2 operational activities at the Wambo Coal Mine, including underground mining operations, CHPP and train loading operations (**Figure 1**). It does not apply to open cut mining operations associated with the United Wambo Open Cut Project (UWOCP).

This GWMP applies to all WCPL employees and contractors working for, or on behalf of WCPL within the project approval boundary (**Figure 1**).

This GWMP covers all groundwater management activities undertaken within Wambo's mining authorisations and approved mining areas as well as regional groundwater bores. This GWMP has been prepared to manage groundwater impacts from Wambo on local groundwater systems.

1



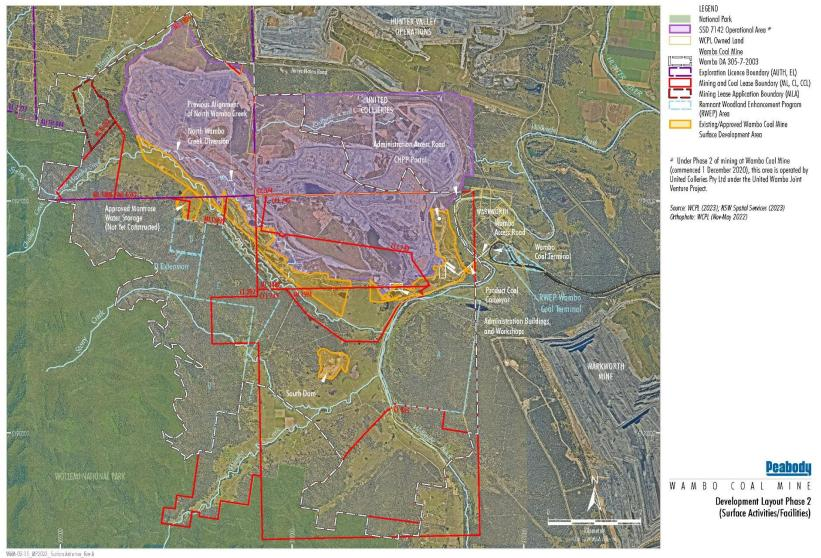


Figure 1: Approved Wambo Coal Mine - Phase 2



## 1.3 Relationship to Other Management Plans

This GWMP is part of a set of documents that together form the WCPL Water Management Plan (WMP) for the Wambo Coal Mine (**Figure 2**). The WMP is one of a series of Environmental Management Plans that together forms part of the WCPL Environmental Management System.

As part of Phase 2 operations, WCPL has combined the surface and ground water monitoring programs at Wambo with the United Wambo Open Cut surface and ground water monitoring programs. This combined monitoring program is now contained within the new *United Wambo Open Cut and Wambo Water Monitoring Program (WMProg)* (WA-ENV-MNP-509.8). A brief description of WCPL's groundwater monitoring program is included in **Section 6.0** of this GWMP however the monitoring program itself is now included in the *WMProg*.

As part of the UWOCP Environmental Assessment (Umwelt 2016), WCPL's site water balance (and salt balance) was expanded to include the United Wambo Open Cut project. The *United Wambo Open Cut and Wambo Site Water and Salt Balance* (*SWSB*) (WA-ENV-MNP-509.4) is now a shared document, managed by WCPL. The *SWSB* will be updated annually using monitoring data from the *WMProg*.

This GWMP should be read in conjunction with the other components of the Water Management Plan, particularly the overarching Wambo *Water Management Plan* (WA-ENV-MNP-509), *WMProg* (WA-ENV-MNP-509.8) and the Wambo *Environmental Management Strategy* (*EMS*) (WA-ENV-MNP-501).

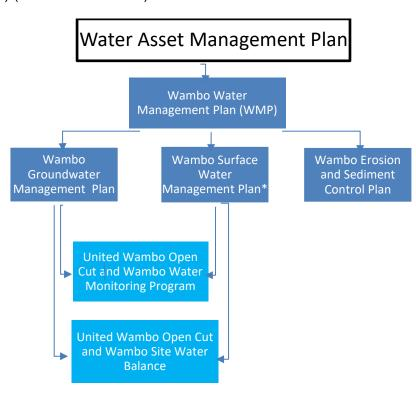


Figure 2: Wambo Water Management Plan

Notes to Figure 2:

Shared Document with United Wambo Open Cut Operations (refer Table 2 of WMP)

Wambo Document (refer Table 2 of WMP)

SWMP incorporates the North Wambo Creek Diversion Management Plan (NWCD MP) - refer Section 1.3.1



#### 1.3.1 Obsolete Plans

Prior to Modification 16 of DA305-7-2003, WCPL was required to prepare a **Surface and Groundwater Response Plan** (**SGWRP**) for the Wambo Coal Mine. The **SGWRP** detailed WCPL's response to observed impacts on surface and ground water as a result of WCPL's operations. Following approval of Modification 16, the Groundwater Response Plan has now been incorporated into this GWMP (refer **Section 7.0**). The Surface Water Response Plan has been incorporated into the **SWMP**.

## 1.4 Preparation of the GWMP

In recognition of the requirements of Condition B66(a) of DA305-7-2003, changes in Version 3 and Version 4 of the GWMP, prepared by WCPL were reviewed by a suitably experienced and qualified person, Mr Adam Skorulis from SLR Consulting (refer **Section 1.5.2** regarding NSW Department of Planningand Environment (DPE) endorsement of Mr Skorulis).

#### 1.5 Stakeholder Consultation

#### 1.5.1 History of Consultation

There is a long history of consultation with various stakeholders regarding WCPL's Water Management Plan. Over the years WCPL has undertaken extensive consultation with government agencies, the Wambo Community Consultative Committee (CCC) and affected landholders in relation to management plan updates, including for various extraction plans.

A summary of historic consultation, including how comments from DPE Water, the Independent Expert Scientific Committee (IESC) and DPE have been addressed in previous versions of the GWMP, is provided in **Appendix A**.

### 1.5.2 Consultation for this GWMP

Mr Adam Skorulis from SLR Consulting was endorsed by DPE 27 October 2021 as suitably qualified, experienced expert (refer to correspondence in **Appendix A**). (refer to correspondence in **Appendix A**).Mr Skorulis reviewed this version (Version 6) of the GWMP in September and November 2023.

As required by Condition B66 (b) of DA305-7-2003, WCPL must prepare this GWMP in consultation with DPE Water and the EPA, to the satisfaction of the Planning Secretary. DPE Water provided comments associated with the Longwall 24-26 Extraction Plan on 17 July 2023. Version 5 of the GWMP (including all appendices) addressed these comments and was provided to DPE Water and the EPA on for review and comment 15 September 2023. DPE provided a request from DPE Water for further information 10 November 2023.

Version 6 of the GWMP addresses DPE Water's request for additional information and was submitted to DPE for approval on 29 November 2023. A copy of the correspondence and a summary of how the comments have been addressed in included in **Appendix A**.

#### 1.5.3 Consultation for the Groundwater Dependent Ecosystem Study

On 5 February 2020 WCPL received correspondence from DPE advising that they were satisfied with WCPL's Groundwater Dependent Ecosystem (GDE) Study, required by Condition B64 of DA305-7-2003.

Correspondence in relation to the GDE Study is attached as **Appendix A**.



## 1.6 Statement of Commitments

A Summary of Commitments for this GWMP is included in **Appendix B**.



## 2.0 Statutory Requirements

This GWMP has been prepared to fulfil all statutory requirements relating to groundwater management at the Wambo Coal Mine, including:

- Relevant legislation, policies, guidelines and standards;
- DA305-7-2003 Conditions of Consent (CoC); and
- Groundwater licence conditions.

There are no conditions specific to groundwater management in WCPL's EPL 529 or DA177-8-2004.

There are no commitments in the *UWOCP Environmental Impact Assessment* (Umwelt, 2016) relevant to this GWMP, however there are commitments relating to groundwater management and monitoring for the UWOCP that are addressed as part of the shared *WMProg* and *SWSB*. Further information on these commitments and how they have been addressed is contained in the United Wambo Groundwater Management Plan.

## 2.1 Legislation, Policies, Guidelines and Standards

The legislation relevant to this GWMP is described in Section 2.1 of the WMP.

The policies, guidelines and standards relevant to this GWMP are described in Section 2.2 of the *WMP*.

This plan has been prepared to be consistent with *Groundwater Monitoring and Modelling Plans – Introduction for prospective mining and petroleum activities* (DPIE Water 2014).

#### 2.2 DA305-7-2003 Conditions of Consent

WCPL received development consent (DA305-7-2003) in accordance with the *Environmental Planning & Assessment Act 1979* (EP&A Act) from DPE, formerly NSW Department of Planning, Industry and Environment (DPIE), on 4 February 2004. The most recent modification to DA305-7-2003 was granted by the Independent Planning Commission of NSW on 25 January 2023 (Modification 19).

DA305-7-2003 requirements related to the development of this GWMP are summarised in **Table 1.** Groundwater management performance measures, as specified in Condition B62 of DA305-7-2003, are listed in **Table 2.** 



Table 1: DA305-7-2003 Requirements for this GWMP

Condition	Table 1: DA305-7-2003 Requirements for this GWMP  Condition Details	GWMP Section
B66	(v) <u>Groundwater Management Plan</u> , which is consistent with <i>Groundwater Monitoring and Modelling Plans – Introduction for prospective mining and petroleum activities</i> (DPI Water, 2014) and includes:	Entire document
	<ul> <li>detailed baseline data of groundwater levels, yield quality for groundwater resources and groundwater dependent ecosystems potentially impacted by the development, including groundwater supply for other water users;</li> </ul>	Section 3.4
	a detailed description of the groundwater management system;	Section 5.1
	<ul> <li>groundwater performance criteria, including trigger levels for identifying and investigating any potentially adverse groundwater impacts associated with the development, on:</li> </ul>	Section 4.0
	<ul> <li>regional and local aquifers (alluvial and hardrock);</li> </ul>	
	<ul> <li>groundwater supply for other water users such as privately-owned licensed groundwater bores; and</li> </ul>	
	<ul> <li>groundwater dependent ecosystems;</li> </ul>	
	a program to monitor and evaluate:	Sections 6.0 and 9.2
	<ul> <li>compliance with the relevant performance measures listed in Table 8, and the performance criteria established above, including monitoring of regional groundwater levels and quality during the life of the development and at least 10 years post-mining;</li> </ul>	
	<ul> <li>water loss/seepage from water storages into the groundwater system (particularly from South Wambo Dam and Montrose East Dam);</li> </ul>	
	<ul> <li>groundwater inflows, outflows and storage volumes to inform the Site Water Balance;</li> </ul>	
	<ul> <li>any hydraulic connectivity between the alluvial and hardrock aquifers;</li> </ul>	
	<ul> <li>impacts on groundwater dependent ecosystems;</li> </ul>	
	<ul> <li>impacts on groundwater supply for other water users; and</li> </ul>	
	<ul> <li>the effectiveness of the groundwater management systems;</li> </ul>	0
	<ul> <li>reporting procedures for the results of the monitoring program;</li> </ul>	Section 9.2
	<ul> <li>a plan to respond to any exceedances of the groundwater performance criteria, and repair, mitigate, compensate and/or offset any adverse groundwater impacts of the development; and</li> </ul>	Section 7.0
	<ul> <li>a program to periodically validate the groundwater model for the development, including an independent review of the model every 3 years, and comparison of monitoring results with modelled predictions; and</li> </ul>	Sections 5.3 and 9.1.2
D5	Management Plan Requirements	
	The Applicant must ensure that the management plans required under this consent are prepared in accordance with any relevant guidelines, and include where relevant:	Section 2.1
	(a) summary of relevant background or baseline data;	Section 2.4



Condition	Condition Details	GWMP Section			
	(b) details of:	Section 2.0			
	<ul> <li>the relevant statutory requirements (including any relevant approval, licence or lease conditions);</li> </ul>				
	any relevant limits or performance measures and criteria;	Table 2 and Section 4.0			
	<ul> <li>the specific performance indicators that are proposed to be used to judge the performance of, or guide the implementation of, the development or any management measures;</li> </ul>	Section 4.0			
	(c) any relevant commitments or recommendations identified in the document/s listed in condition A2(c);	Section 2.0			
	(d) a description of the measures to be implemented to comply with the relevant statutory requirements, limits, or performance measures and criteria;	Sections 5.0 and 6.0			
	<ul> <li>(e) a program to monitor and report on the:</li> <li>impacts and environmental performance of the development; and</li> <li>effectiveness of any management measures set out pursuant to paragraph (d);</li> </ul>	Monitoring – Section 6.0 Reporting - Section 9.0			
	(f) a contingency plan to manage any unpredicted impacts and their consequences and to ensure that ongoing impacts reduce to levels below relevant impact assessment criteria as quickly as possible;	Section 7.0			
	(g) a program to investigate and implement ways to improve the environmental performance of the development over time;	Section 9.0			
	(h) a protocol for managing and reporting any:	Managing – Section 7.0			
	<ul> <li>incident, non-compliance or exceedance of any impact assessment criterion and performance criterion;</li> </ul>	Reporting – Section 9.0			
	complaint; or	Section 8.0			
	failure to comply with other statutory requirements; and	Section 7.4			
	(i) a protocol for periodic review of the plan.	Section 9.1.3			



Table 2: DA305-7-2003 Groundwater Management Performance Measures

Feature	Performance Measure <sup>1</sup>	GWMP Section
Water management – general <sup>2</sup>	<ul> <li>Maintain separation between clean, dirty and mine water</li> <li>Minimise the use of clean and potable water</li> <li>Maximise water recycling, reuse and sharing opportunities</li> </ul>	Section 5.1 See also SWMP, GWMP & ESCP
	<ul> <li>Minimise the use of make-up water from external sources</li> <li>Design, install, operate and maintain water management infrastructure in a proper and efficient manner</li> </ul>	
Alluvial aquifers (including Wollombi Brook alluvium and excluding North Wambo Creek alluvium)	<ul> <li>Negligible impacts beyond those predicted in the document/s listed in condition A2(c), including:</li> <li>negligible change in groundwater levels;</li> <li>negligible change in groundwater quality; and</li> <li>negligible impact to other groundwater users</li> </ul>	Sections 3.2.2 and 5.0 - 7.0
Aquatic, riparian and groundwater dependent ecosystems	<ul> <li>Negligible environmental consequences beyond those predicted in the document/s listed in condition A2(c)</li> <li>Maintain or improve baseline channel stability</li> <li>Develop site-specific in-stream water quality objectives in accordance with the Australian and New Zealand Guidelines for Fresh and Marine Water Quality (ANZECC &amp; ARMCANZ, 2000) and Using the ANZECC Guidelines and Water Quality Objectives in NSW (DEC, 2006)</li> </ul>	Sections 3.2.3 and 5.0 - 7.0 (See also WMP & SWMP)

Note:

WCPL is also required to undertake a Groundwater Dependent Ecosystem Study in accordance with Condition B64 of DA305-7-2003. Further detail on this study is included in **Section 3.2.3.1.** 

Other conditions relating to general water management are addressed in the WMP.

### 2.3 Independent Environmental Audit Recommendations

A number of recommendations relating to groundwater management were made in the 2017 Independent Environmental Audit of the Mine, prepared in accordance with the requirements of Condition D11 of DA305-7-2003 and DA177-8-2004 (Hansen Bailey, 2018). Recommendations from the audit report were all noted as complete in the 2020 Independent Environmental Audit prepared by GHD (GHD, 2021).

#### 2.4 Groundwater Licence Conditions

**Table 3** includes a list of groundwater entitlements held by WCPL. Surface water entitlements are outlined in the **SWMP**.

WCPL currently holds one alluvial aquifer licence (WAL 23897, Licence 20AL211371, 70 shares) within the Lower Wollombi Brook water source of the Hunter Unregulated and Alluvial Water Sources Sharing Plan (WSP).

<sup>1.</sup> The performance measures in Table 2 do not apply to water management structures constructed prior to the approval of Modification 16 (to DA305-7-2003).



WCPL holds 1,647 ML of entitlements under the North Coast Fractured and Porous Rock Groundwater Sources WSP for the Sydney Basin – North Coast water source. The UWOCP holds a further 300 ML of entitlements (refer United Wambo Groundwater Management Plan).

WCPL will report performance against relevant groundwater licence conditions in the Annual Review (refer **Section 9.2.1**).

**Table 3: WCPL Groundwater Entitlement and Licences** 

Table 3: WCPL Groundwater Entitlement and Licences												
Licence Number	Description	Expiry Date	Entitlement	Category	Access Licence	Nominated Water Supply Work Approval	Expiry date					
Hunter Unregulated and Alluvial Water Sources (Lower Wollombi Brook Water Source)												
WAL23897 <sup>1,2</sup>	Well No. 2	Perpetuity	70 unit shares	Aquifer	20AL211371	20WA211372	31/7/2032					
North Coast I Source)	Fractured and	Porous Roc	k Groundwater Sc	ources (Syd	lney Basin - No	orth Coast Grour	ndwater					
WAL42373 <sup>1,3</sup>	Dewatering	Perpetuity	1549 unit shares	Aquifer	20AL219997	20MW065010	-					
WAL41532 <sup>1,2</sup>	Dewatering	Perpetuity	98 unit shares	Aquifer	20AL218994	20MW065010	-					
20BL168997	Piezometer	Perpetuity	Groundwater monitoring	NA		-	-					
20BL168998	Piezometer	Perpetuity	Groundwater monitoring	NA		-	-					
20BL168999	Piezometer	Perpetuity	Groundwater monitoring	NA		-	-					
20BL169000	Piezometer	Perpetuity	Groundwater monitoring	NA		-	-					
20BL170638	Piezometer	Perpetuity	Groundwater monitoring	NA		-	-					
20BL172237	Monitoring Bore (GW14, GW18, GW21)	Perpetuity	Groundwater monitoring	NA		-	-					
20BL172238	Monitoring Bore (GW12)	Perpetuity	Groundwater monitoring	NA		-	-					
20BL172240	Monitoring Bore (GW15)	Perpetuity	Groundwater monitoring	NA		-	-					
20BL172242	Monitoring Bore (GW16, GW17)	Perpetuity	Groundwater monitoring	NA		-	-					
20BL172244	Monitoring Bore (GW20)	Perpetuity	Groundwater monitoring	NA		-	-					
20BL172255	Monitoring Bore (GW22)	Perpetuity	Groundwater monitoring	NA		-	-					
20BL172256	Monitoring Bore (GW13)	Perpetuity	Groundwater monitoring	NA		-	-					
20BL172257	Monitoring Bore (GW19)	Perpetuity	Groundwater monitoring	NA		-	-					
20BL172332	Piezometer	Perpetuity	Groundwater monitoring	NA		-	-					
20BL173032	Monitoring		Groundwater monitoring	NA			-					



Licence Number	Description	Expiry Date	Entitlement	Category	Access Licence	Nominated Water Supply Work Approval	Expiry date
20BL173290	Monitoring Bore	Perpetuity	Groundwater monitoring	NA		-	-
20BL173291	Monitoring Bore	Perpetuity	Groundwater monitoring	NA		-	-
20BL173292	Monitoring Bore	Perpetuity	Groundwater monitoring	NA		-	-
20BL173293	Monitoring Bore	Perpetuity	Groundwater monitoring	NA		-	-
20BL173946	Monitoring	Perpetuity		NA			
20BL173999	Monitoring Bore	Perpetuity	Groundwater monitoring	NA		-	-
20BL009818	Bore	Perpetuity	Stock	NA		-	-
20BL009819	Bore	Perpetuity	Stock	NA		-	-
20BL009820	Bore	Perpetuity	Stock	NA		-	-
20BL009821	Bore	Perpetuity	Stock	NA		-	-
20BL143779	Bore	Perpetuity	Stock/Domestic	NA		-	-

### Notes to Table 3:

- 1. WAL = water access licence, ML/year = megalitres per year.
- 2. Former licence number: For WAL 23897 = 20BL167737, WAL41532 = 20BL172156
- 3. 6 x WALs consolidated on 20/12/18

## 2.5 Mining Tenement and Exploration Licence Conditions

Historical mining tenement and exploration licences contained conditions relating to groundwater management The *Mining Amendment (Standard Conditions of Mining Leases-Rehabilitation) Regulation* 2021, replaced historical conditions with standard conditions, none of which relate to groundwater.



## 3.0 Existing Environment and Baseline Data

## 3.1 Existing Environment

The existing environment is described in detail in the EIS (Umwelt 2016) and summarised (with respect to water) in Section 3.1 of the *WMP*. This includes information on:

- Rainfall;
- Geology; and
- Topography and vegetation.

### 3.1.1 Geology

The Permian age Wittingham Coal Measures comprise economic coal seams in the project area, along with overburden and interburden consisting of sandstone, siltstone, tuffaceous mudstone, and conglomerate. The coal measures plunge in a general west to south-westerly direction, with the Wittingham Coal Measures outcropping to the north and east of the project area, near the Hunter River. The Permian sediments are unconformably overlain by thin Quaternary alluvial deposits. These deposits consist of silt, sand and gravel in the alluvial floodplain of the Wollombi Brook. To the east of the Wollombi Brook is a sequence of aeolian sands, known as the Warkworth Sands Formation, that form a thin capping on the underlying Permian bedrock.

The Permian coal measures are also unconformably overlain by the Triassic Narrabeen Group, which formed from uplift during the Triassic. The Narrabeen Group comprises primarily consolidated sandstone that form the ridge lines and high plateau areas within the Wollemi National Park.

Surficial weathering occurs across the project area. The weathering profile is typically present as a thin heterogeneous layer of unconsolidated and highly weathered material (regolith) overlying fresh bedrock. The following main stratigraphic units occur within the project area and immediate surrounds (from youngest to oldest):

- Quaternary sediments (alluvium);
- Triassic Narrabeen Group;
- Permian Newcastle Coal Measures; and
- Permian Wittingham Coal Measures.

The stratigraphy of the Wambo area is presented in **Table 4**.



Table 4: Stratigraphy of the Wambo Area

Supergroup	Group	Subgroup	Formation	Seam				
	Narabeen Group	Widden Brook Conglomerate						
		Glen Gallic Subgroup	Greigs Cre Redmanvale Cre Dights Cre	ek Formation				
		Doyle's Creek Subgroup	Waterfall Gully Pinegrove F					
	Newcastle Coal Measures <sup>1</sup>	Horseshoe Creek Subgroup	Lucernia Strathmore F Alchering Clifford Fo	Formation a Coal				
		Apple Tree Flat Subgroup	Charlton Fo Abbey Gre					
			Watts Sandstone					
			Denman Formation					
			Mount Leonard Formation	Whybrow Seam				
			Althorpe Formation					
Singleton			Malabar Formation	Redbank Creek Seam² Wambo Seam² Whynot Seam²				
Supergroup				Blakefield Seam				
		laurida Diaina	Mount Ogilvie Formation	Glen Munro Seam Woodlands Hill Seam³				
		Jerry's Plains Subgroup	Milbrodale Formation					
	Wittingham Coal Measures	ğ ,	Mount Thorley Formation	Arrowfield Seam <sup>2</sup> Bowfield Seam <sup>2</sup> Warkworth Seam <sup>4</sup>				
			Fairford Formation					
			Burnamwood Formation	Mount Arthur Seam Piercefield Seam Vaux Seam Broonie Seam Bayswater Seam				
			Archerfield Sandstone					
			Bulga For	mation				
		Vane Subgroup	Foybrook F	ormation				
			Saltwater Creek Formation					

Source: HydroSimulations, 2016a, after DMR, 1993.

#### Notes to Table 4:

<sup>&</sup>lt;sup>1</sup> Previously known as the Wollombi Coal Measures

<sup>&</sup>lt;sup>2</sup> Coal reserves currently approved to be mined at the Wambo Coal Mine.

<sup>&</sup>lt;sup>3</sup> Coal reserves to be mined at Wambo Coal Mine as part of MOD12.

<sup>&</sup>lt;sup>4</sup> Coal reserves to be mined by the Wambo Coal Mine where the upper three piles of the Warkworth Seam combine with the two piles of the Bowfield Seam.



### 3.1.2 Hydrogeology

The hydrogeological regime of the Wambo area and surrounds comprises two main systems (HydroSimulations, 2014):

- Quaternary alluvial aquifer system of channel fill deposits associated with Wollombi Brook, North Wambo Creek, Wambo Creek and Stony Creek.
- Underlying Permian strata consisting of:
  - hydrogeologically "tight" and hence very low yielding to essentially dry sandstone and lesser siltstone:
  - low to moderately permeable coal seams, which are the prime water-bearing strata within the Permian measures; and
- Triassic Narrabeen Group described as:
  - Unconformably overlying the Permian coal measures and comprising lithic to quartzose sandstone, conglomerate, mudstone and siltstone. The Narrabeen Group is not present in the mine disturbance footprint but does form the ridges and high plateau within Wollemi National Park.

### 3.1.2.1 Quaternary Alluvium

The alluvium in the vicinity of the GWMP area forms an unconfined shallow aquifer. The alluvium within the Wambo area is generally less than 15 m thick (Heritage Computing, 2012). Previous studies indicate that the alluvium of Wambo Creek is 4 to 7 m deep and is discontinuous, probably due to bedrock highs (HLA-Envirosciences, 1999). The alluvium of North Wambo Creek near its confluence with Wollombi Brook was found to vary between 7 and 19 m (GHD, 2007). The extent of alluvium interpreted from the TEM study is typically of a narrower alluvial body along both the lower reaches of (South) Wambo Creek and North Wambo Creek than is mapped in the publicly available mapping (HydroSimulations, 2014) (refer **Figure 3**).

A section of North Wambo Creek has been diverted to skirt the Wambo Open Cut. Groundwater conditions within the North Wambo Creek alluvium have been locally altered by historical and existing mining operations, including removal of alluvium with progression of open cut mining (Montrose Pit).

Based on a review of groundwater quality and the results of the search of the NSW Bore Database (**Section 3.2.1**) the typical yield of the alluvial aquifer is likely to be less than 5 litres per second (L/s) and the salinity varies from low to very high. Based on this information the environmental value of the alluvial groundwater is considered to be 'primary industry' (specifically stock watering) and potentially irrigation.



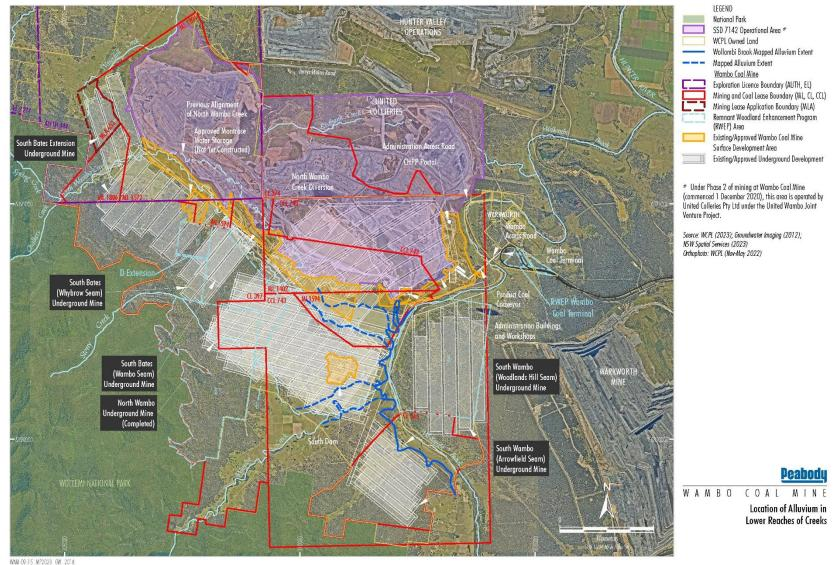


Figure 3: Location of Alluvium in Lower Reaches of Creeks



#### 3.1.2.2 Permian Groundwater Sources

The fractured and porous groundwater sources within the Permian strata consist of both the coal seams and the interburden layers. The Permian strata includes the Wittingham Coal Measures intersected at site, and the overlying Newcastle Coal Measures. The coal measures are also weathered at surface.

Groundwater flow in the coal measures is influenced by the local geomorphology and structural geology, with unconfined conditions where the coal measures occur at outcrop, becoming confined as they dip towards the south-west. Pre-mining regional groundwater flow is generally towards the north-east. The regolith is variably saturated and shows unsaturated groundwater conditions. Previous and ongoing open cut and underground mining within the Wambo area and adjoining mining operations has resulted in a regional zone of depressurisation within the Permian coal measures (HydroSimulations, 2020).

The permeability of the fresh Permian coal measures is generally low and decreases with depth. This is due to tightening of joints between rock units as depth increases. The coal seams generally have higher permeability than the interburden layers. Overall, the Permian groundwater sources are low yielding and brackish to saline. The weathered coal measures (regolith) show variable permeability dependent on the in-situ material (i.e. siltstone, sandstone, conglomerate). Water quality within the regolith is variable dependent on recharge sources, including rainfall recharge and upward seepage from underlying fresh Permian coal measures.

### 3.2 **Groundwater Receptors**

#### 3.2.1 NSW Bore Database Search

Registered bores within a 4 km radius of Wambo and the United Wambo Open Cut based on a search of the NSW Bore Database (in 2020) and bore census findings reported by HydroSimulations (2014) and AGE (2016).

The search identified 122 bores, 23 of which are noted as abandoned and destroyed. A majority of the existing bores (41) are registered as monitoring/test bores and located within WCPL tenement boundaries (namely ML 1402, CL 743 and ML 1594). There were 15 bores identified as mining/dewatering/exploration bores and 16 bores were of unknown use. The remainder are registered for irrigation, domestic and/or stock use (27).

Bore details (including bore use and current status) are outlined in **Table 5** for all registered bores, excluding monitoring bores and bores that have been abandoned and destroyed. The approximate bore locations are shown in **Figure 4**.

Further investigation of nine registered bores mapped nearest the LW24-26 footprint was undertaken as part of SLR (2022). Of these nine bores, six could not be located and are assumed to be out of use (GW017644, GW017798, GW017799, GW017801, GW018045, GW018046), GW017800 was located but has likely collapsed, GW018047 was located and a total depth and depth to water was recorded, and GW043225 was located and identified as viable but not currently in use.

Of the registered bores presented in Table 5, those identified to be located on private nonmine owned land have been focussed on in recent groundwater assessment (SLR, 2022) and technical reviews (SLR, 2023).



Table 5: Results of NSW Bore Database Search (at 2020)

	Table 5: Results of NSW Bore Database Search (at 2020)												
Figure 4 Ref	Bore No.	Licence No.	Location mE	mN	Ground elevation		EC	Yield (L/s)	Bore depth (mbGL)	Aquifer	Status	Bore Use	Comment (AGE, 2016 and SLR, 2022)
1	10010974	-	316585	6394626	67.89	-	-	-	-	Alluvium	Unknown/ AD	Unknown	HVO land – Lemington South
2	10011156	-	306219	6400469	66.03	-	-	-	-	Alluvium	Unknown	Unknown	Access restrictions, bore not assessed.
3	GW005327	20BL009540	314683	6394498	59.92	6.1*	Excellent	0.13*	10.4	Alluvium	EX	Stock	Located in township of Warkworth.
4	GW017462	20BL008224	315339	6391460	-	-	-	-	0	-	-	Farming	-
5	GW017644	-	306708	6399431		-	salty*	-	11.6*	Weathered Permian	EX	Irrigation	Inspected by SLR May 2022 – missing. Located on Wambo owned land
6	GW017646	-	306937	6399774	72.7	-	3,001- 7,000*	-	11*	Alluvium	Unknown	Unknown	Located on Wambo owned land
7	GW017647	-	307326	6399905	72	-	7,001- 10,000*	-	9.1*	Weathered Permian	EX	Unknown	Located on Wambo owned land
8	GW017648	-	307397	6400276	70.3	-	3,001- 7,000*	25.26*	12.8*	Alluvium	Unknown	Irrigation	Located on Wambo owned land
9	GW017798	-	307290	6399042	86.6	-	1,001- 3,000*	-	12.2*	Weathered Permian	EX	Unknown	Inspected by SLR May 2022 – missing. Located on Wambo owned land
10	GW017799	-	306598	6398412	108.7	-	Salty*	-	12.2*	Weathered Permian	EX	Unknown	Inspected by SLR May 2022 – missing. Located on Wambo owned land
11	GW017800	-	304413	6398000	133.2	-	-	-	27.4*	Triassic Narrabeen	Unknown	Unknown	Inspected by SLR May 2022. Dry/ blocked at 2.67 mbgl
12	GW017801	-	304320	6397443	149	-	-	-	42.7*	Triassic Narrabeen	EX	Stock	Inspected by SLR May 2022 – missing.
13	GW018045	-	302941	6398556	0	-	-	-	27.4*	Coal (Newcastle Coal Measures)	EX	Unknown	Inspected by SLR May 2022 – missing. possibly damaged due to farming.
14	GW018046	-	303013	6398866		-	-	-	18.3*	Coal (Newcastle Coal Measures)	Unknown	Unknown	Inspected by SLR May 2022 – missing. possibly damaged due to farming.
15	GW018047	-	302620	6398920	145.31	26.08	-	-	32	Newcastle CM	PRP	Unknown	Inspected by SLR May 2022 – bore depth and depth to water updated.



Figure 4 Ref	Bore No.	Licence No.	Location mE	mN	Ground elevation		EC	Yield (L/s)	Bore depth (mbGL)	Aquifer	Status	Bore Use	Comment (AGE, 2016 and SLR, 2022)
16	GW022685	-	309088	6401184		10.67	1022	Continuous use	14.6	Alluvium	EX	Stock	Concrete well with pump infrastructure in place. Continuously used for stock and domestic supply. Water quality sample taken.
17	GW027120	-	309501	6401185	77	10.75	822	25.26*	13.4	Alluvium	AU	Irrigation	Concrete well at surface with metal lid. Currently disused.
18	GW030731	-	316680	6397640	63	13.33	2460	No Pump	17.02	Alluvium	AU	-	Steel bore with marker post, disused. Water quality sample taken.
19	GW037184	-	309685	6393911	0	-	-	-	21*	Sandstone (overburden)	-	Exploration	Located on Wambo owned land
20	GW037734	-	309553	6401502	83	11.36	1022	15.16*	13.4	Alluvium	AU	Irrigation	Concrete well structure in paddock. No pump infrastructure present, appears disused.
21	GW037998	-	311589	6392530	62.38	-	-	-	10.9*	Alluvium	-	Irrigation	Located on Wambo owned land
22	GW037999	-	311482	6392713	64.01	-	-	-	13.7*	Shale	-	Irrigation	Located on Wambo owned land
23	GW038000	-	311457	6392620	63.59	-	-	-	9.4*	Shale	-	Irrigation	Located on Wambo owned land
24	GW038579	-	309738	6393882	0	-	-	-	20.9*	Weathered Permian	-	Exploration	Located on Wambo owned land
25	GW042364	-	316824	6397645	63	12.77	1077	-	13.3	Alluvium	AU	Unknown	Steel bore with marker post, was used for irrigation but hasn't been used for some time.
26	GW043225	-	303653	6398949	116	12.1	-	-	22.5*	Sandstone	EX	Irrigation	Inspected by WCPL in May 2022. Bore viable but not currently utilised. Water described as 'black and saline'.
27	GW043673	-	311486	6392467	63.11	-	-	-	9.4*	Shale	-	Exploration	land
28	GW043674	-	311303	6392525	64.6	-	-	-	8.2*	Alluvium	-	Exploration	Located on Wambo owned land



Figure 4 Ref	Bore No.		Location mE	mN	Ground elevation		EC	Yield (L/s)	Bore depth (mbGL)	Aquifer	Status	Bore Use	Comment (AGE, 2016 and SLR, 2022)
29	GW043675	-	311433	6392527	63.73	-	-	-	8.5*	Alluvium	-	Exploration	Located on Wambo owned land
30	GW043676	-	311480	6392805	64.24	-	-	-	10.6*	Shale	-	Exploration	Located on Wambo owned land
31	GW053123	-	309631	6402062	78	12.55	993	-	13.1	Alluvium	AU	Irrigation	Concrete well structure, disused.
32	GW053173	-	309101	640317	76	13.38	967	10.1*	14.8	Alluvium	AU	Irrigation and stock	Concrete well with old pump infrastructure present, but appears disused.
33	GW053292	-	317670	6398097	53.3	-	-	-	10*	Alluvium	EX	Irrigation	Bore not visited, located on east side of Hunter River.
34	GW060326	-	314104	6393348	-	6.7	-	-	9.8		-	Mining	-
35	GW060327	-	314181	6393442	-	6.7	0-500	-	9.8	-	-	Mining	-
36	GW060328	-	314205	6393534	-	7	-	-	10	-	-	Mining	-
37	GW060329	-	311904	6392474	-	-	-	-	6.4	-	-	Mining	-
38	GW060330	-	311727	6392163	-	3.8	0-500	-	6.2	-	-	Mining	-
39	GW060750	20BL132130	314310	6394923	59	-	-	-	24.4*	Weathered Permian	Unknown	Domestic	Bore not visited, located in township of Warkworth.
40	GW060780	-	305961	6399379	104.1	18.62	1552	No Pump	25.5	Weathered Permian	AU	Stock and domestic	Steep bore within vegetation. Uncapped and appears disused (no pump infrastructure present).
41	GW064382	-	303908	6394477	414.4	-	-	-	60*	Sandstone	-	HUSE	Access restrictions, bore not assessed.
42	GW065014	-	305777	6400368	85	-	-	-	14.5*	Weathered Permian	Unknown	Irrigation	Located on Wambo owned land
43	GW065117	-	311154	6390735	-	-	-	-	6	-	-	Irrigation	-
44	GW066606	-	311207	6390674	-	-	-	-	2.5	-	-	Domestic	-
45	GW078055	-	310105	6390490	-	-	1660	3-5 L/s	198.5		-	Test	-
46	GW078477	-	304007	6398988	109.8	11.05	3630*	-	102.5*	Sandstone	EX	Domestic	Private bore, bore in use with water license 20BL167575. 150 mm diameter PVC casing. Grundfos pump installed to 29 m depth, used approximately every 3 months and yields 3 L/s.
47	GW078574	20BL167170	309174	6390605	-	-	-	-	12	-	-	Farming	-



Figure 4 Ref	Bore No.	Licence No.	Location		Ground elevation		EC	Yield (L/s)		Aquifer	Status	Bore Use	Comment (AGE, 2016 and SLR, 2022)
			mE	mN	cicvation	(IIIDGI)			(mbGL)				
48	GW078575	20BL167171	309505	6389687	-	-	-	-	12	-	-	Farming	-
49	GW078576	20BL167172	309764	6389784		-	-	-	7	Gravel, Shale Grey Siltstone, Sandstone Conglomerate	-	Farming	-
50		20WA208559		6389973	-	-	-	-	10		-	Domestic	-
51	GW079060	-	314596	6394852	-	-	-	-	14.6		-	Unknown	-
52	GW080502	20BL168017	308897	6390160		105	-	-	250	Coarse Sand	-	Mining	-
53	GW080519	20BL168885	313622	6394161	57.98	7.42*	6490*	-	10.5*	Alluvium	-	Unknown	Located on Wambo owned land
54	GW080951	-	314619	6394878	55	-	-	-	3.14*	Alluvium	Unknown	-	Bore not visited, located in township of Warkworth.
55	GW080952	-	314643	6394904	54	-	-	-	1.59*	Alluvium (sandy clay)	EX	-	Bore not visited, located in township of Warkworth.
56	GW200361	20BL170638	311833	6392209		3.12	-	-	-	Alluvium	-	Test	Located on Wambo owned land
57	GW200624	20BL168939	310166	6392650	-	6	-	-	260		-	Dewatering	-
58	GW200625	20BL168940	310901	6393375	-	-	-	-	270		-	Mining	-
59	GW200942	20BL167947	312325	6395750		32	-	-	37		-	Test	-
60	GW200943	20BL167947	312332	6395760		27	-	-	30		-	Test	-
61	GW203459	-	311820	6392560	0	-	-	-	55	Jerrys Plains SG	EX	Dewatering	-
62	Unregistered bore (near GW029155)		305430	6401656	76	8.2	-	-	9.8	Alluvium	EX	Stock	Private bore, well at least 50 years old, 1 m concrete well, casing 0.6 m above surface. Windmill in place and pumps at rate of 2.4 L/minute. Used for stock water supply year round.

Coordinates are in MGA94, Zone 56 Note:

EX – existing bore

AU – abandoned but in usable condition AD – abandoned and destroyed

\* - value derived from Pineena



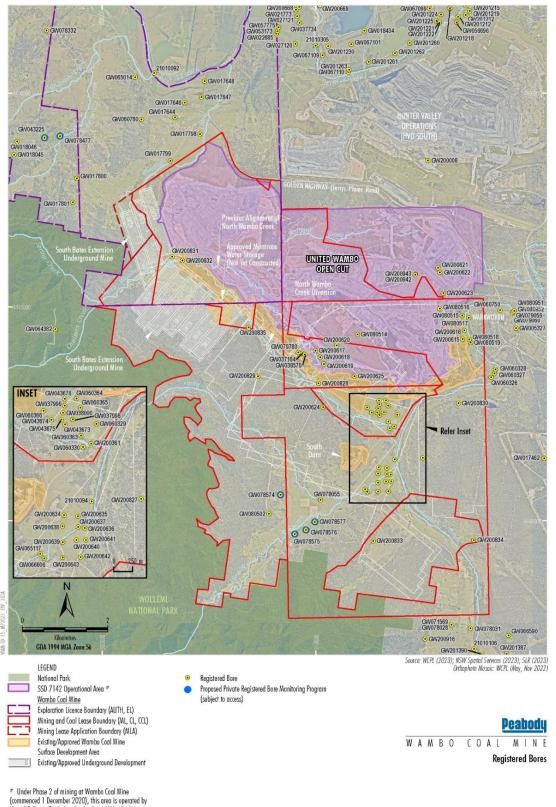


Figure 4: NSW Bore Database Search Results (at 2023)

United Colleries Pty Ltd under the United Wambo Joint Venture Project.



### 3.2.2 Predicted Impacts on Groundwater Users

SLR (2022) and previous groundwater assessments for Wambo predict that some privately-owned bores may experience more than 2 m cumulative drawdown because of approved open cut and underground mining in the Wambo area. Most of the bores predicted to be impacted are either owned by WCPL or have a listed use for mining or monitoring and are therefore not considered against Aquifer Interference Policy minimal harm criterion. As with predications from the Modification 12 and Modification 17 groundwater assessments, the Modification 19 groundwater assessment (SLR, 2022) predicted that there would be no additional privately-owned registered groundwater users affected because of Modification 19.

Numerical modelling for Modification 17 predicted a maximum cumulative drawdown of greater than 2 m may be experienced at three private wells in the vicinity of Wambo. The updated Modification 19 numerical model (See **Section 3.6**) uses a greater vertical discretisation of hydrogeological units than the previous model which allows for the fracture zone above extracted longwalls to be more realistically represented. Based on Modification 19 numerical model predictions it is considered unlikely impacts would be above 1.15 m drawdown, and very unlikely that impacts will reach the 2.8 m predicted at the 95<sup>th</sup> percentile at one privately owned registered bore location.

## 3.2.3 Groundwater Dependent Ecosystems

The potential vegetation GDEs within the vicinity of Wambo have been mapped by BoM in the Groundwater Dependant Ecosystem Atlas. They include ecosystems that rely on the surface presence of groundwater and ecosystems that rely on the subsurface presence of groundwater.

Ecosystems that potentially rely on the presence of groundwater include various vegetation types, namely:

- Grey Box-Red Gum-Grey Ironbark.
- White Box-Ironbark-Red Gum.
- Hunter Roughbarked Apple-Red Gum.
- Roughbarked Apple-Forest Oak.
- Grey Gum Grey Myrtle.
- Yellow Bloodwood-Stringybark.
- Yellow Bloodwood-Narrowleaved Apple.
- Blackbutt-Sydney Peppermint-Smoothbarked Apple.
- Grey Gum-Scribbly Gum.
- Grey Gum-Stringybark-Apple.
- Turpentine-Oak-Myrtle.

The Wollombi Brook and the Hunter River were also identified in the search of the Groundwater Dependant Ecosystem Atlas as being habitats for GDEs. It is considered that all or parts of the listed communities are potentially GDEs. The mapped locations of potential GDEs generally correspond with the surrounding watercourses, the neighbouring national park or the Remnant Woodlands Enhancement Program (RWEP) areas.



#### 3.2.3.1 GDE Study for the South Bates Extension Area

Further investigations into the likely level of groundwater dependence were undertaken in 2019 by Hunter Eco Pty Ltd for the South Bates Extension Underground - Groundwater Dependent Ecosystems Vegetative Assessment (Hunter Eco, 2019).

Two likely Groundwater Dependent Ecosystem communities were identified, being *Melaleuca decora* low forest and River Oak riparian grassy tall woodland. The River Oak community is restricted to the alignment of the North Wambo Creek channel, and rather than be dependent on a permanent aquifer water source, River Oak are a facultative user of groundwater able to sustain themselves through lengthy dry periods. *Melaleuca decora* low forest appears to not have been impacted upon by earlier underground mining.

Key conclusions of the assessment were as follows:

- The riparian vegetation along North Wambo Creek does not meet the definition of a threatened ecological community under the *Biodiversity Conservation Act 2016*;
- The quality of the riparian community was moderate to poor primarily as a consequence of historic clearing and ongoing grazing;
- At the time of the study the alluvium in the vicinity of the North Wambo Creek riparian vegetation was unsaturated, but further monitoring identified periods of saturation following peak rainfall events (i.e. those experienced throughout 2020, 2021 and 2022);
- South Bates Extension is unlikely to reduce the long-term ability for the River Oak vegetation community to temporarily access groundwater; and
- There is unlikely to be a long-term detrimental effect on the River Oak along North Wambo Creek.

A copy of the GDE Study was provided to DPE on 11 April 2019 and was approved by DPE on 5 February 2020 (refer to **Appendix A**). Monitoring of the GDE commenced in 2019 as a component of the Annual Flora and Fauna Monitoring Program (refer Wambo *Biodiversity Management Plan (BMP)*). Groundwater monitoring bores GW36a and GW36b were installed in close proximity to the River Oak GDE in June 2020, monitoring groundwater level in the North Wambo Creek alluvium and underlying weathered Permian strata with continuous dataloggers.

#### 3.2.3.2 GDEs in the Modification 19 Study Area

The Modification 19 Biodiversity Review (Eco Logical, 2022) identified additional high potential GDE's along Waterfall Creek and adjacent to South Bates Extension LW20. The Modification 19 groundwater assessment (SLR, 2022) predicts cumulative water table drawdown at these locations, but generally predicts the pre-impacted water table to be at a depth where there would be limited interaction between vegetation and groundwater.



Hunter Eco (2022) completed a Biodiversity Development Assessment Report (BDAR) for Modification 19. Key findings relating to potential groundwater dependant vegetation include:

- Modification 19 would decrease the impact to named watercourses because approximately 2 km of North Wambo Creek would no longer be undermined or subject to subsidence (compared to previously approved Modification 17); and
- Modification 19 would materially reduce subsidence to vegetation that may use groundwater as approximately 91% (4.2 ha) of high potential GDE along North Wambo Creek would no longer be undermined or subject to subsidence (compared to previously approved Modification 17).

## 3.3 Groundwater Monitoring Network

Groundwater monitoring data has been collected at Wambo since 1994. The groundwater monitoring network currently consists primarily of standpipe monitoring bores installed in the alluvial groundwater sources and the Permian groundwater sources. The bores are generally monitored bi-monthly for groundwater levels and quality (pH and electrical conductivity [EC]), although there are some bores in key locations that contain a water level logger to continuously monitor groundwater levels.

Wambo has also been monitoring standing water levels and quality in a number of private bores since 2005.as well as a number of bores that are part of the UWOCP monitoring network.

At present there are 22 sites in the Wambo only groundwater monitoring network, supplemented by another 26 sites combined with United Wambo Open Cut. Vibrating wire piezometers (VWPs) have been installed to monitor water levels in the Permian measures at 23 Wambo sites and 15 United Wambo Open Cut sites. These piezometers are downloaded on a quarterly basis. Further information is provided in the **WMProg**.

Recent additions to the groundwater monitoring network have focused on increasing data availability for groundwater systems and key receptors near to current and future areas of active Wambo mining operations. These mine areas include South Bates Extension Underground Mine, the approved South Wambo Underground Mine, as well as additional monitoring near mine water storage locations.

Since December 2017, four separate investigative drilling programs have been undertaken in the North Wambo Creek alluvium, upstream of the North Wambo Creek Diversion, providing baseline data and an increased understanding of the groundwater conditions within the North Wambo Creek alluvium that will be undermined by South Bates Extension Underground Mine longwalls. These studies completed 36 investigative drill holes, of which, 15 were converted in to alluvial (119) and weathered Permian (2) monitoring bores (refer to GW23 to GW36 and SBX\_GW02a). Monitoring bores, GW27 and GW28 were located within the wider stream bed alluvium of upper North Wambo Creek. Flooding destroyed these bores in June 2022. They were not replaced as the proposed change to the South Bates Extension Mine plan sees mining move away from North Wambo Creek to the north west. The paired monitoring site installed at GW36 (In-stream 4), continues to collect data from both alluvial and weathered Permain strata near to the River Oak vegetation community identified as a likely GDE. Continuous groundwater level loggers are installed at four (24) sites to capture changes in groundwater level within the North Wambo Creek alluvium and underlying Permian strata associated with intense weather events and periods of flow in North Wambo Creek (GW35, GW36a, GW36b, SBX GW02a). The new holes complement the historically monitored GW16 and GW17. VWP P317 was established in January 2018 and augmented with United Wambo Open Cut monitoring bore UG139 to monitor depressurisation above South Bates Extension.



In late 2017, early 2018 and early 2020, additional monitoring locations (P316, P316a,b,c and P319) were established adjacent to South Wambo Dam to supplement shallow piezometers P114 and P116 (as requested by DPE Water). VWPs were installed at P316 and P319 within regolith, overburden and the target seams of Homestead (Whybrow Seam) and North Wambo Underground (Wambo Seam) mining operations. These VWPs enable monitoring of recovery within and above the strata targeted by mining below South Wambo Dam and Wambo Creek alluvium. P316a,b,c was installed as a nested standpipe monitoring location, targeting the same strata as the upper three (3) sensors of P316, enabling validation of the VWP outputs and ongoing collection of water quality samples. Following the recommissioning of South Wambo Dam in 2023/24, two additional monitoring bores will be constructed on the southeastern side of the dam (proposed GW38 and GW39).

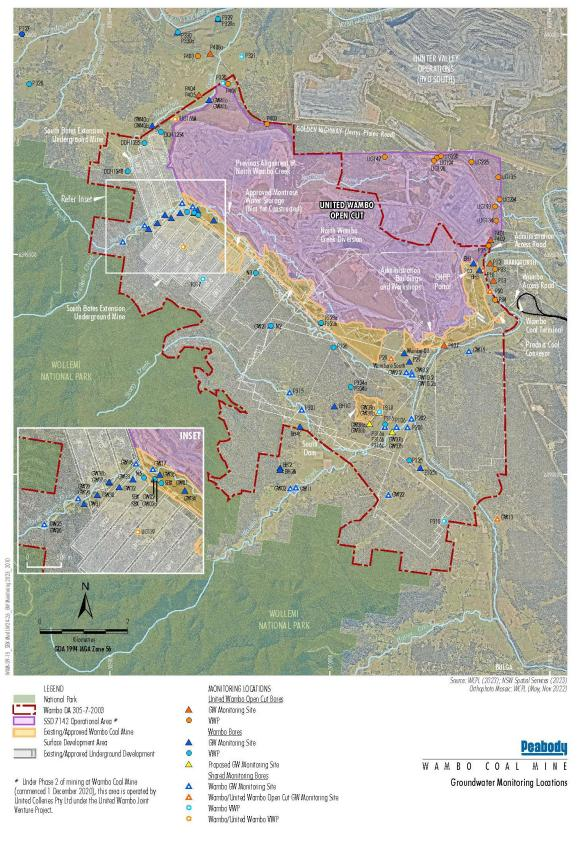
VWPs P320, P321, P327, P328 P329, P330, P408 and UG166A have been constructed to monitor the effects of the open cut to the north-west. With P329, P330 and P408 having a standpipe monitoring bore constructed within the Hunter River alluvium adjacent to the VWPs.

VWPs P318 and P325 are included in the program to establish baseline groundwater conditions to the south prior to the commencement of South Wambo Underground. The P325 VWP is accompanied by a standpipe monitoring bore constructed within the Wollombi Brook alluvium.

VWP P322 was decommissioned in May 2021 as it was in the path of the United Wambo Open Cut mine. Three additional VWPs (DDH1234, DDH1235 and DDH1240) were established between January and April 2022, associated with Longwalls 24 to 26. Two paired groundwater monitoring sites have been established in an upstream and downstream location in Waterfall Creek (GW40 a/b and GW41 a/b), also associated with Longwalls 24-26. These sites were constructed in October 2023. An overview of the data collected at these locations, prior to the commencement of LW24 extraction is presented in **Section 3.4.4**.

Details of the groundwater bores at Wambo are summarised in **Table 6** and locations are shown in **Figure 5**.





**Figure 5: Groundwater Monitoring Locations** 



**Table 6: Groundwater Monitoring Bore Details** 

	No o o i do o o inco	Daaraarailda			Table 6. Groundwater i	wonitoring Bore Details	0	Dawa	Screen/	0	
Lookup ID	g Program	Responsible for Monitoring	Туре	Status	Easting	Northing	Ground elevation (mAHD)	Bore depth (mbGL)	Sensor from (mbGL)	Screen to (mbGL)	Lithology
GW02	Combined	Wambo	Well	EX	309109	6389680	82.5	11.2			Upper South Wambo Creek Alluvium
GW08.2	Combined	Wambo	MB	EX	311869	6392326		3	2.0	3	North Wambo Creek Alluvium
GW09.2	Combined	Wambo	MB	EX	311743	6392326		7.4	4.5	7.4	North Wambo Creek Alluvium
GW10.2	Combined	Wambo	MB	EX	311872	6392264		3	2	3	
GW10.2a	Combined	Wambo	MB	EX	311872	6392264		25	22	25	
GW11	Combined	Wambo	Well	EX	309228	6389699	76.335	9.6			Upper South Wambo Creek Alluvium
GW13	Combined	United Wambo	MB	EX	313810	6388990	61.839	15	6.0	15.0	Regolith
GW15	Combined	Wambo	MB	EX	313164	6392807	61.895	17.4	13.8	17.4	Wollombi Bk alluvium
GW16	Combined	Wambo	MB	EX	306639	6396174	112.445	12.15	6.2	12.2	Alluvium, Regolith
GW17	Combined	Wambo	MB	EX	306886	6396096	110.685	14	11.0	14.0	Regolith
GW21	Combined	Wambo	MB	EX	308647	6393378	121.824	36	24.0	36.0	Whybrow Coal Interburden
GW22	Combined	Wambo	MB	EX	311335	6389535	88.403	54	42.0	54.0	Whybrow Coal Interburden
GW23	Combined	Wambo	MB	EX	305789	6395670	118.8	8.2	5.2	8.2	North Wambo Creek – Alluvium
GW24	Combined	Wambo	MB	EX	305791	6395668	118.8	13.4	11.7	13.4	North Wambo Creek – Consolidated Bedrock
GW25	Combined	Wambo	MB	EX	305299	6395288	129.6	5.6	2.6	5.6	North Wambo Creek – Alluvium
GW26	Combined	Wambo	MB	EX	305299	6395668	129.4	13.2	11.7	13.2	North Wambo Creek – Consolidated Bedrock
GW37a (P106/ P109 replacement)	Combined	Wambo	MB	EX	311415	6390960	62.5 (approx.)	6.7	3.6	6.6	Wambo Creek Alluvium
GW37b (P106/ P109 replacement)	Combined	Wambo	MB	EX	311415	6390960	62.5 (approx.)	12	9	12	Wawmbo Creek shallow/ weathered Permian



Lookup ID	Monitorin g Program	Responsible for Monitoring	Туре	Status	Easting	Northing	Ground elevation (mAHD)	Bore depth (mbGL)	Screen/ Sensor from (mbGL)	Screen to (mbGL)	Lithology
D246(a b a)	Cambinad	Wambo	MB	EX	311255	6391096	60.83	7	4.0	7.0	Wambo Creek alluvium
P316(a,b,c)	Combined	vvaribo	IVID		311252	6391090	60.91	13	10.0	13.0	Weathered Permian
					311249	6391083	61.05	26	23.0	26.0	Permian
P16	Combined	United Wambo	MB	EX	313480	6394655	57.48	11.5	5.0	10.5	West Wollombi Brook Colluvium
P20	Combined	United Wambo	MB	EX	313639	6394166	57.4	10.6	6.0	9.2	West Wollombi Brook Colluvium
P28	Combined	United Wambo	MB	EX	311396	6392632	63.1	-	-	-	Whybrow Coal Overburden
P29	Combined	United Wambo	MB	EX	311820	6392560	60.8	-	-	-	Whybrow Coal Overburden
P202	Combined	Wambo	MB	EX	311854	6391262	60.265	20	14.0	20.0	Overburden Whybrow
P301	Combined	Wambo	MB	EX	309360	6391466	88.18	20.4		20.4	Alluvium, shallow overburden
P315	Combined	Wambo	MB	EX	309084	6391856	94.74	9.5		9.5	Stony Creek Alluvium/Regolith
									35		Regolith
									100		Overburden
P317	Combined	Wambo	VWP	Unknown	307115	6394439	155.41	248.5	174		Whybrow Seam
									213		Wambo Rider Seam
									248.5		Wambo Seam
									11		Regolith
									150.79		Whybrow Seam
P318	Combined	Wambo	VWP	Unknown	312599	6388922	71.05	357	205.25		Wambo Seam
									314.25		Woodlands HIII
									357		Arrowfield Seam
									11		Regolith
									74.9		Whybrow Seam
P319	Combined	Wambo	VWP	Unknown	311125	6391412	64.4	265.3	161.3		Wambo Seam
									265.3		Interburden Sandstone
P320	Combined	Wambo	VWP	Unknown	307573	6398890	85.86	344	92		Warkworth



Lookup ID	Monitorin g Program	Responsible for Monitoring	Туре	Status	Easting	Northing	Ground elevation (mAHD)	Bore depth (mbGL)	Screen/ Sensor from (mbGL)	Screen to (mbGL)	Lithology
									191		Vaux
									217.5		Baywater
									263		Pike Gully
									305		Lower Arties
									344		Middle Barrett
									31.8		Arrowfield
P321	Combined	Wambo	VWP	Unknown	307573	6398890	110.39	187.8	72.1		Warkworth
F321	Combined	vvarribu	VVVP	Ulikilowii	307373	0390090	110.59	107.0	161.15		Vaux
									187.82		Bayswater
									263.0		Unnamed D
									281.0		Unnamed E
				EX	306665.45	6395172.7	128.9	402.0	319.0		interburden Glen Munro - Unnamed E
UG139	Combined	United	VWP						329.0		Glen Munro
00139	Combined	Wambo	VVVP					402.0	375.0		interburden Arrowfield-Glen Munro
									382.0		Arrowfield
									402.0		interburden Warkworth - Bowfield
									130.0		Unnamed D
									153.0		Unnamed E
		ام مانسا							183.0		Blakefield
UG166A	Combined	United Wambo	VWP	EX	306488.43	6398076	141.5	260.0	200.0		Glen Munro
		Wallibu							238.0		Arrowfield
									254.0		Bowfield
									260.0		Bowfield
BH1	Wambo Only	Wambo	MB	EX	313265	6394804	59.09	9.3	2.1	8.1	Tertiary Alluvium
BH1G	Wambo Only	Wambo	Dewatering	EX	310104	6391551		-			Whybrow Seam
BH2	Wambo Only	Wambo	Dewatering	EX	308867	6390147		-			Whybrow Seam



Lookup ID	Monitorin g Program	Responsible for Monitoring	Туре	Status	Easting	Northing	Ground elevation (mAHD)	Bore depth (mbGL)	Screen/ Sensor from (mbGL)	Screen to (mbGL)	Lithology
BH2A	Wambo Only	Wambo	Dewatering	EX	308868	6390096		-			Whybrow Seam
BH3	Wambo Only	Wambo	MB	EX	313399	6394644	54.39	65.4 -	55.4	61.4	Woodlands Hill Seam
BH4C	Wambo Only	Wambo	Dewatering	EX	309323	6391080		-			Whybrow Seam
BH4D	Wambo Only	Wambo	Dewatering	EX	-	-		-			Whybrow Seam, Wambo Seam
GW30	Wambo Only	Wambo	MB	EX	306076	6395716	118.6	8.5	5.5	8.5	North Wambo Creek - Alluvium
GW31	Wambo Only	Wambo	MB	EX	305876.6	6395582	122.12	10.0	7.0	10.0	North Wambo Creek - Alluvium
GW32	Wambo Only	Wambo	MB	EX	306393.8	6395829	115.05	7.0	4.0	7.0	North Wambo Creek - Alluvium
GW33	Wambo Only	Wambo	MB	EX	306592.4	6395946					North Wambo Creek - Alluvium
GW34	Wambo Only	Wambo	MB	EX	307357	6395779	104.23	4.0	2.5	4.0	North Wambo Creek - Alluvium
GW35	Wambo Only	Wambo	MB	EX	306987.9	6396012	107.28	9	6	9	North Wambo Creek - Alluvium
GW36a	Wambo Only	Wambo	MB	EX	306248	6395901	113	7.9	4.9	7.9	North Wambo Creek - Alluvium
GW36b	Wambo only	Wambo	MB	EX	306247	6395907	113	16.6	13.4	16.4	North Wambo Creek - Weathered Sandstone (In Channel)
SBX_20_GW02a	Wambo only	Wambo	MB	EX	306905.3	6395946.4	108.92	20	17	20	
21112											
GW38a (South Wambo Dam 1a)	Wambo only	Wambo	MB	Proposed	310903	6391145		7-10 (approx.)			Alluvium/ colluvium
GW38b (South Wambo Dam 1b)	Wambo only	Wambo	MB	Proposed	010900	0001140		14 – 20 (approx.)			Base of weathered Permian



Lookup ID	g Program	Responsible for Monitoring	Туре	Status	Easting	Northing	Ground elevation (mAHD)	Bore depth (mbGL)	Screen/ Sensor from (mbGL)	Screen to (mbGL)	Lithology
GW39a (South Wambo Dam 2a)	Wambo only	Wambo	MB	Proposed	311119	6391405		12 – 15 (approx.)			Base of weathered Permian
GW39b (South Wambo Dam 2b)	Wambo only	Wambo	MB	Proposed	311119	0331403		22 – 25 (approx.)			Fresh Permian
GW40a (Waterfall Creek Upstream)	Wambo only	Wambo	MB	EX	305965	6397925	128.4	28	21	27	Highly weathered Permian
GW40b (Waterfall Creek Upstream)	Wambo only	Wambo	MB	EX	305965	6397925	128.4	36.5	30.75	35.75	Base of weathered Permian
GW41a (Waterfall Creek Downstream)	Wambo only	Wambo	MB	EX	307255	6398515	90.95	10.5	7	10	Alluvium/ colluvium
GW41b (Waterfall Creek Downstream)	Wambo only	Wambo	MB	EX	307233	6396313	90.95	21	14	20	Base of weathered Permian
								204	40		Permian Overburden
									70		Permian Overburden
	Wambo	Wambo	VWP	EX	308663	6393376	122.53		100		Permian Overburden
	Only	vvairibo	V V V I		300003	0333370	122.55		140		Whybrow Seam
									172.5		Interburden
N2									204		Wambo Seam
								-	30		Permian Overburden
								190	55		Permian Overburden
N3	Wambo	Wambo	VWP	EX	308314	6394575	104.97		75		Permian Overburden
140	Only	vvainbo	V V V I		000014	0004070	104.57		108.5		Whybrow Seam
									142		Interburden
									190		Wambo Seam
								133	30		Permian Overburden
N5	Wambo	Wambo	VWP	EX	306755	6395963	110.78		73		Whybrow Seam
110	Only	VVGITIDO	V V V I		330700	000000	1.13.76		89.5		Interburden
									133		Wambo Seam
	Wambo							71	10		Alluvium
P316	Only	Wambo	VWP	EX	311252	6391128	60.39		25		Regolith
	J.11,								50.63		Regolith Overburden



Lookup ID		Responsible for	Turno	Status	Faction	Northing	Ground elevation	Bore	Screen/ Sensor	Screen	Lithology
Lookup ID	g Program	Monitoring	Туре	Status	Easting	Northing	(mAHD)	depth (mbGL)	from (mbGL)	to (mbGL)	
									71		Whybrow Seam
	Wambo							85.5	23		Overburden siltstone
P323	Only	Wambo	VWP	EX	309797	6393428	76.65		33		Whybrow Seam
	Offity								85.5		Wambo Seam
P323	Wambo	Wambo	VWP	EX	309799	6393431	76.64	273.5	224.5		Woodlands Hill Seam,
F323	Only	vvanibo	VVVP		309799	0393431	70.04		273.5		Arrowfield Seam
								304.5	11.5		Regolith
	Wambo								95.75		Whybrow Seam
P324	Only	Wambo	VWP	EX	310471	6391983	74.44		157		Wambo Seam
	Only								269.75		Woodlands Hill Seam
									304.5		Interburden
								336.5	10.5		Regolith
									32.5		Permian Overburden
									82		Whybrow Seam
P325	Wambo	Wambo	VWP	EX	311806	6390306	65.2	336.5 1 336.5 1 5 2 25 33	159.5		Wambo Seam
	Only								203		Whynot Seam
									251.5		Woodlands Hill Seam
									336.5		Arrowfield Seam
	Wambo	\\/amba	MB	EX	242002	0200427	CE 0	8		0.0	Wambo Creek
P325a	Only	Wambo	IVIB	EX	312062	6390137	65.2		5.0	8.0	Alluvium
								332.5	43		Overburden-
Dooc	Wambo	\\/	\	FV	040007	0000074	75.48		113.5		Wambo Seam
P326	Only	Wambo	VWP	EX	310087	6392874			234		Woodlands Hill Seam
									294.5		Arrowfield Seam
								332.5	65.25		Overburden
D007	Wambo	\\/	\	FV	200044	000000	4.44.05		228.25		Whybrow Seam
P327	Only	Wambo	VWP	EX	302941	6399995	141.25		301.05		Wambo Seam
									332.45		Whynot Seam
								338	43		Overburden
Dooo	Wambo	10/2001	mbo VWP		000400.00	0000000 04	404.00		275		Whybrow Seam
P328	Only	Wambo		EX	303160.33	6398869.64	4 131.89		350		Wambo Seam
									388		Whynot Seam



Lookup ID	Monitorin g Program	Responsible for Monitoring	Туре	Status	Easting	Northing	Ground elevation (mAHD)	Bore depth (mbGL)	Screen/ Sensor from (mbGL)	Screen to (mbGL)	Lithology
								150.5	67.6		Vaux Seam 1
P329	Wambo	Wambo	VWP	EX	307454	6400351	72.42		87.4		Vaux Seam 2/3
P329	Only	vvambo	VVVP	E^	307454	6400351	12.42		117.5		Bayswater Seam
									150.5		Pikes Gully Seam
P329a	Wambo Only	Wambo	MB	EX	307456	6400352	72.42	16	10.0	16.0	Hunter River Alluvium
	10/2							201.5	67		Vaux Seam 1
P330	Wambo	Wambo	VWP		306533	6400050	73.62		137.25		Bayswater Seam
	Only								201.5		Pike Gully Seam
P330a	Wambo Only	Wambo	MB	EX	306533	6400052	73.63	13	10.0	13.0	Hunter River Alluvium
SBX_GW01	Wambo only	Wambo	VWP	EX	307009.9	6395886	107.95	51	43		Whybrow Overburden (Siltstone/Sandstone)
									65.8		Whybrow Seam
SBX_GW02	Wambo only	Wambo	VWP	EX	306910.5	6395943	108.88	78.3	61.7		Whybrow Overburden (Siltstone/Sandstone)
	Offiny								53.7		Whybrow Overburden (Siltstone/Sandstone)
	Wambo	Wambo							50		Narrabeen Group*
	only								118		Overburden 1*
			VWP	EX	305397	6396881	244.834	282.29	2185		Overburden 2*
DDH1240									260.5		Whybrow seam*
-	Wambo	Wambo	VWP	EX					40		Sandstone
	only				305779	6397521	167.043	144.31	80		Siltstone
DDH1235									114		Coal (WWA)
	Wambo	Wambo	VWP	EX					22		Weathered Sandstone
	only				306152	6397780	157.155	02.0	39		Siltstone
DDH1234					300152	6397780	157.155	83.8	54		Siltstone (5 m above WWA)
Wambo-03	Wambo Only	Wambo	Dewatering	EX	311699	6392752		-			Wambo Seam



Lookup ID	Monitorin g Program	Responsible for Monitoring	Туре	Status	Easting	Northing	Ground elevation (mAHD)	Bore depth (mbGL)	Screen/ Sensor from (mbGL)	Screen to (mbGL)	Lithology
Wambore South	Wambo Only	Wambo	Dewatering	EX	311812	6392555		•			Wambo Seam

Note: Coordinates in MGA94Z56

EX – Existing Monitoring Bore \*TBC following final geology log



#### 3.4 Review of Baseline Data

#### 3.4.1 Alluvial/Shallow Water Sources

Most groundwater levels at Wambo have been recorded manually. As the limit of reading of the measuring tape is about 10 mm, groundwater monitoring is unlikely to detect changes in groundwater level of less than 10 mm at a particular bore from one manual monitoring round to the next.

For the baseline period, a HARTT (Hydrograph Analysis: Rainfall and Time Trends) analysis was undertaken for each alluvial and regolith dataset and three shallow interburden bores (up to June 2014) to establish the relationship between groundwater levels and rainfall and to detect underlying trends in groundwater level that are independent of rainfall (GHD 2014). The HARTT statistical output for each alluvial hydrograph is given in **Table 7**. It should be noted that this analysis did not include review of the bore construction and geology. Recent review identified several bores intersect weathered Permian coal measures (regolith) that influences the results.

Table 7: HARTT Analysis Results for Shallow Monitoring Bores

Bore	$R^2$	Rainfall Coeff. a	P rain	Time Coeff.	P time	C
		(m/mm)		(m/month)		(m)
ALLUVIUM/ REGOLITH						
P106	0.400	0.006	0.000	-0.005	0.365	54.751
P109	0.587	0.003	0.000	-0.002	0.446	58.690
P114	0.734	0.003	0.000	-0.004	0.005	57.173
P116	0.541	0.000	0.483	0.015	0.000	52.859
P315	0.313	0.005	0.002	-0.003	0.671	89.304
GW02	0.411	0.005	0.000	-0.012	0.000	79.447
GW08	0.643	0.000	0.273	-0.015	0.000	56.869
GW09	0.811	0.000	0.241	-0.024	0.000	64.339
GW11	0.601	0.003	0.000	0.005	0.111	75.982
GW12	0.765	0.010	0.004	-0.169	0.000	82.760
GW13	0.354	0.012	0.002	-0.113	0.010	65.201
GW15	0.360	0.002	0.006	-0.005	0.307	51.836
GW16	0.701	0.011	0.000	-0.064	0.000	108.256
GW17	0.660	0.011	0.000	-0.050	0.001	102.559
GW18	0.988	0.020	0.014	-0.581	0.006	78.010
P16	0.367	0.001	0.000	-0.008	0.000	53.445
P20	0.388	0.002	0.000	-0.017	0.000	55.512
PERMIAN						
P202	0.254	0.001	0.273	0.010	0.001	52.021
P203#	0.802	0.003	0.001	0.031	0.000	40.476
P301	0.149	0.000	0.950	-0.015	0.013	77.220

<sup>#</sup> Also known as P206

The R² value (coefficient of determination) of the HARTT regression line gives a measure of the quality of fit of the non-linear regression line to the observed hydrograph. This value was greater than 50% for 12 of the 22 alluvial and regolith hydrographs analysed, indicating that over half of the hydrographs can be reasonably modelled by the HARTT variables (CRD and linear time trends) alone. A lower R² value indicates that the bore is situated at a location where the hydrograph cannot be adequately modelled by the HARTT variables and that other factors are affecting groundwater levels.



The p-value for the rainfall variable a is less than 0.05 for 17 of 22 bores, indicating that there is a significant relationship between groundwater level and CRD at most alluvial and regolith monitoring locations. The rainfall coefficient suggests that alluvial groundwater levels generally respond by 1 - 10 mm per mm of CRD (or atypical rainfall).

The p-value for the time variable *b* is less than 0.05 for the datasets of 17 of the 22 alluvial and regolith bores at Wambo, indicating statistically significant linear time trends (independent of rainfall) in groundwater levels at these locations. Where the p-value is greater than 0.05, time trends are statistically insignificant, and the time coefficient *b* cannot be relied upon to describe historical trends or predict future groundwater levels.

Of the 17 bores displaying statistically significant time trends, only three indicated an increasing trend. As shown in Error! Reference source not found. these three bores (P116, P202 and P203) are all located near the confluence of Wambo Creek and Wollombi Brook. Bores P202 and P203 are screened within the Whybrow Seam interburden. It is considered that recovering water levels within the underlying previously mined Homestead workings and/or seepage from the South Wambo Dam may be attributable to these increasing trends.

At the time of the GHD (2014) analysis, the decreasing trends in groundwater levels at a number of the alluvial bores were considered possibly attributable to mining related activities. Subsequent analysis of contemporary data undertaken as part of Annual Reviews (HydroSimulations, 2019a; SLR, 2020b) found that mining activities were affecting shallow groundwater levels at monitoring locations such as GW16, GW17, GW08, GW09 and P114, but that other declines are likely attributable to a period of average and below average rainfall conditions from late 2012 to 2014.

The decreasing trends in groundwater levels within North Wambo Creek alluvium and underlying regolith at bores GW16 and GW17 were considered most likely attributable to the open cut operations at Wambo, while decreasing trends in lower North Wambo Creek alluvium and regolith at GW08 and GW09 were considered attributable to upstream impacts as well as underlying secondary extraction within the United Colliery underground mine and dewatering operations in the Whybrow Seam above the North Wambo Underground Mine.

Minor decreasing downward trends in groundwater at bores P16, P20 and GW13 within colluvium and regolith were considered less likely to be attributable to mining operations. The HARTT regression for these bores has a lower R<sup>2</sup> value which suggests that other recharge or discharge mechanisms may be affecting these locations.

Dewatering of the old Homestead Underground Mine via dewatering bores 2 and 2A may have been responsible for the slight decreasing trend in groundwater levels within Wambo Creek alluvium at GW02. It was noted, however, that there was no statistically significant trend at adjacent bore GW11.

Time series plots of groundwater pH and EC reported at alluvial monitoring bores at Wambo were presented in GHD (2014). Based on a visual assessment of the time series plots, EC appeared to be following a falling trend at most monitoring locations from 2007 to 2014. This may be attributable to increased rainfall from 2007.



Between February 2011 and June 2014 at monitoring bore P114, EC increased from below 1,000 microSiemens per centimetre ( $\mu$ S/cm) to almost 7,000  $\mu$ S/cm. The bore is constructed within shallow alluvium and fine-grained sandstone and is located to the east of South Wambo Dam water storage which receives mine water from the open cut and underground mining operations. As the average EC in the dam was 7,350  $\mu$ S/cm between July 2011 and October 2013 (Worley Parsons 2014), it was posited that the increase in EC at P114 might be due to seepage from this water storage. Further review determined that seepage to the alluvium was unlikely based on available data (refer to **Section 6.4.2**). The variation in EC over the same time period at neighbouring bore P116 indicated a much smaller increase in EC that is within the range reported prior to construction of the dam, while EC at alluvial bore P106 and Whybrow Seam interburden bore P206 had been steady over the same time period.

At Whybrow Seam overburden bore P202, groundwater EC increased from 3,490  $\mu$ S/cm in October 2011 to 6,610  $\mu$ S/cm in June 2014. However, similar increases in EC are observed in 1999/ 2000 and 2007/08 prior to the construction and storage of mine water in South Wambo Dam.

Monitoring bores P114 and P116 have been removed from the monitoring network as they are constructed across both alluvial and Permian strata, inconsistent with the *Minimum Construction Requirements for Water Bores in Australia (NUDLC 2020)*. P114 and P116 have been replaced by the nested standpipe monitoring location P316a, P316b, and P316c which has an alluvial, weathered rock and overburden standpipe and is located between South Wambo Dam and Wambo Creek.

#### 3.4.2 Permian Groundwater Sources

According to Ferdowsian *et al.* (2001), the HARTT method is generally limited to the analysis of relatively shallow groundwater from unconfined aquifers, and so does not provide information for deeper lithologies. For Permian hydrographs, qualitative comparison of groundwater hydrographs with the CRD curve is sufficient to allow inference of dependence on weather or the effects of mining.

#### 3.4.3 Groundwater Attribute Statistics

A statistical summary of baseline (to April 2015) groundwater levels and quality is shown in **Table 8**, including the maximum, minimum, median and 10th and 90th percentiles. This table includes the bores screened within both alluvium and underlying Permian interburden.

EC has a wide range at alluvial sites, from about 300 to about 12,000  $\mu$ S/cm with an overall median of about 700  $\mu$ S/cm. By contrast, the median at Permian sites is about 5,000  $\mu$ S/cm (excluding outlier GW12). Since 2007, EC at Permian sites has been very stable with little variation.

pH is consistently between 6 and 8 at the majority of alluvial monitoring locations, with an overall median of 7.1. At Permian sites, pH is reasonably constant with minimum and maximum recorded values ranging between 5.8 and 8.6 at all locations with an overall median of 7.3.

The overall median depths to groundwater are about 7 m at alluvial sites and about 13 m at Permian sites. The range of variation (from 10<sup>th</sup> to 90<sup>th</sup> percentiles) varies from 0.6 to 4.7 m at alluvial sites, and from 1.8 to 5.5 m at Permian sites.



Table 8: Bore Groundwater Level and Quantity (baseline data to April 2015)

Bore			рН					uctivity (µS				pth to Gr	oundwater	(mBTO	C1)
	Min	Max	Median	10 <sup>th</sup>	90 <sup>th</sup>	Min	Max	Median	10 <sup>th</sup>	90 <sup>th</sup>	Min	Max	Median	10 <sup>th</sup>	90 <sup>th</sup>
ALLUVIUM/															
P106	6.2	8.6	6.9	6.7	7.9	391	1072	593	454	941	4.7	15.1	9.3	6.6	10.7
GW02	6.3	8.4	7.0	6.7	7.4	439	908	588	481	715	4.7	9.5	6.8	5.8	8.5
GW11	6.6	8.2	7.1	6.8	7.5	372	691	529	433	592	3.7	7.6	4.8	4.0	6.5
GW15	6.3	7.5	6.9	6.7	7.2	521	879	627	599	730	10.0	11.4	10.9	10.4	11.1
ALLUVIUM and	REGOLI	TH/REGO	LITH/ COLLU	VIUM								•	•		
P109	6.2	8.7	6.8	6.5	7.6	431	1164	616	525	694	4.3	9.0	6.1	4.6	6.7
P114	6.3	8.7	7.1	6.5	7.8	509	7180	611	550	6141	5.2	8.1	6.7	5.4	7.6
P116	6.1	8.0	7.1	6.6	7.5	454	6570	1710	673	5972	4.2	8.3	6.3	4.8	7.3
P315	3.7	7.7	6.4	6.0	7.4	257	758	405	298	552	3.8	9.4	7.6	4.4	9.1
GW08	5.7	8.4	7.1	6.8	7.7	1371	2248	1864	1749	1972	2.8	5.9	3.4	3.0	5.1
GW09	6.5	8.8	7.7	7.2	8.4	287	1937	1140	420	1800	2.5	7.1	3.7	3.0	6.3
GW13	6.8	7.3	7.0	6.9	7.1	575	4820	3630	3240	4370	4.8	12.9	5.1	4.8	5.4
GW16	7.1	8.1	7.5	7.3	7.8	294	889	666	454	823	4.3	9.7	7.2	4.9	8.9
GW17	6.9	7.6	7.1	7.0	7.3	4610	5480	5160	4812	5304	6.9	11.8	10.9	8.3	11.5
P16	5.1	8.1	7.4	7.0	7.7	6700	12100	9545	7697	10832	6.3	8.2	7.4	7.1	7.8
P20	5.5	8.1	7.3	7.0	7.6	6500	12390	9515	8504	10625	5.4	8.1	7.8	7.1	8.2
PERMIAN															
P202	6.4	7.9	7.3	6.7	7.7	2650	10520	4687	3552	8172	3.3	8.7	8.8	7.8	9.6
P206	6.8	8.6	7.6	7.3	8.1	213	2672	2410	2160	2630	12.9	22.8	18.8	16.1	21.6
P301	5.8	7.6	6.6	6.1	7.2	461	9270	6430	2420	9199	7.2	19.9	13.2	11.1	15.5
GW12	6.6	6.9	6.8	6.6	6.8	19400	22300	21350	19670	22210	9.8	12.9	10.8	9.9	12.9

<sup>1.</sup> mBTOC = metres below top of casing



#### 3.4.4 Modification 19 Baseline Data

**Table 9** presents an overview of the data collected at recently installed groundwater monitoring locations near South Bates Extension Longwalls 24-26 (approved as part of Modification 19). Predicted maximum cumulative drawdown (from SLR, 2022) is also provided as guideline value for the annual review of groundwater level data (see **Section 4.1.2**).

Additional construction information for these groundwater bores is provided in **Table 6** and their locations are shown in **Figure 5**.

Table 9 Data Summary and Predicted Impact at LW24-26 Bores

	able 9	Data Guilli	nary and redicte	d impact at LWZ4-Z	o Dores
Site ID	Geology	Depth (mbgl)	Completed Monitoring	Summary of Available Data	Predicted Maximum Drawdown (m)*
GW40a	Highly weathered overburden	27	Single event 15 November 2023** –	DTW -20.62 mbgl EC -1,110 µS/cm pH -7.1	8.5
GW40b	Weathered Permian overburden	36		DTW -22.77 mbgl EC -1,696 μS/cm pH -7.0	8.5
GW41a	Waterfall Creek alluvium	10		DTW -7.67 mbgl EC -10,090 μS/cm pH -6.8	1
GW41b	Weathered Permian overburden	20		DTW -9.09 mbgl EC -9,600 µS/cm pH -7.3	7.0
DDH1234	Overburden sandstone	22	6-hourly observations from 13 June 2023	Sensor dry	0 (dry)
	Overburden siltstone	39	2-hourly observations from 7 April 2022 Then	Sensor dry	8.9
	5 m above Whybrow Seam	54	6-hourly observations from 13 June 2023	Sensor dry	19.4
DDH1235	Overburden sandstone	40	2-hourly observations from 7 April 2022 Then 6-hourly observations from 13 June 2023	16 m head above sensor, observations stable. Possibly indicates perched system.	0 (dry)
	Overburden siltstone	80	110111 10 0dile 2020	Sensor dry	1
	Whybrow Seam	114		24 m head above sensor to July '23 before ~20 m decline in head from July-November 2023	60.6
DDH1240	TBC*	50	6-hourly observations from 13 June 2023	Sensor dry	0 (dry)
	Permian overburden	118		5 m head, stable observations	1
	Permian overburden	218.5		70 m head in June 2023 declining to 57 m in November 2023. Decline of 13 m.	8.7
	Whybrow Seam	260.5		94.5 m head in June 2023 declining to 77.5 m in November 2023. Decline of 17 m.	94.4

<sup>\*</sup>Cumulative maximum predicted drawdown from the SLR (2022) groundwater assessment for approved Modification 19.

<sup>\*\*</sup>Longwall 24 scheduled to commence mining in December 2023.



#### 3.5 Site Water Balance

A Site Water Balance was developed as part of the United *Wambo Open Cut Coal Mine Project Environmental Assessment* (Umwelt, 2016). Details are included in the **SWSB** 

Inflows to the annual water balance include predicted groundwater flows from the open cuts and underground. The average groundwater flow was predicted to be 256 ML/year from the open cuts and 505 ML/year from the underground.

The Site Water Balance will be recalculated on an annual basis and reported in the Annual Review (Section 9.2.1).

## 3.5.1 Intercepted Alluvial Groundwater

Since December 2017, four separate investigative drilling programs have been undertaken in the North Wambo Creek alluvium, upstream of the North Wambo Creek Diversion, resulting in the drilling of 36 investigative holes. 15 of these have been converted in to alluvial (11) and weathered Permian (4) monitoring bores. Continuous groundwater level loggers have been installed at four sites (GW35, GW36a, GW36b, SBX\_GW02a) to capture rapid changes in groundwater level within the North Wambo Creek alluvium associated with intense weather events and periods of flow in North Wambo Creek.

The Wambo groundwater model developed for the Modification 19 groundwater assessment was updated to capture the observed periodic saturation of the alluvium associated with high rainfall and flow events in North Wambo Creek. The simulation of flow events in North Wambo Creek to better replicate observed groundwater level responses was based on the relationship identified by Alluvium Consulting (2020), which compared the antecedent precipitation index (API) from the Bulga (South Wambo) rainfall gauge (BoM Station 061191) with available data from the FM1 flow station on North Wambo Creek. Alluvium (2020) and found that the onset of surface flow generally occurs when API exceeds a value of 100 millimetres (mm). It is conceptualised that flow events on North Wambo Creek contribute to the saturation of its alluvial aquifer, and that incorporation of this API-flow relationship into the numerical model has enabled simulation of likely flow events not captured in the incomplete monitoring dataset.

These flow events are included in the calibration period of the numerical model, while long-term average conditions (no flow in ephemeral creeks) are simulated in numerical model predictions. Intercepted alluvial groundwater will continue to be accounted for in the Wambo Underground and United Wambo Open Cut annual site water balance, which is reported in the Annual Review.

### 3.6 Hydrogeological Model

Several groundwater models have been constructed within the Wambo area to simulate the stresses on the groundwater environment from mining activities i.e. Wambo, Mt Thorley Warkworth and Hunter Valley Operations (HVO) models. The most recent modelling prepared for WCPL is an updated model for the Wambo mine complex (SLR, 2022) based on the HydroSimulations (2019) model that was originally developed as part of the groundwater assessment for the South Bates Underground Mine Modification (MOD 12) (HydroSimulations, 2016a) application and was subsequently used for the South Bates Extension Modification (Modification 17) (HydroSimulations 2017), and the United-Wambo Open Cut EIS (AGE, 2016).

The model extends 20 km from west to east and 23 km from south to north, covering an area of approximately 400 km<sup>2</sup>. Thirty model layers represent the stratigraphic section of the Wambo area, as indicated in **Table 4** SLR (2022).



The model domain has been designed to be large enough to prevent boundary influence on internal model drawdown/depressurisation associated with mining at Wambo. The model extends beyond the subcrop trace of the deepest coal seam that is likely to be mined in the future. The model domain and boundaries have been selected to incorporate any potential receptors (i.e. surface water bodies) that could be adversely affected by mining.

Numerical modelling was undertaken to inform the Groundwater Assessments detailed above and to quantify the likelihood and magnitude of potential impacts. The numerical modelling undertaken for the Modification 19 groundwater assessment was peer reviewed by Dr Noel Merrick who advised that, in their expert opinion, the modelling work is of a high standard and a significant improvement on previous versions. The model is considered "fit for purpose".

The hydrogeological model predicts the lateral zone of impact of depressurisation of aquifers due to current and future mining activity. In addition, the hydrogeological model predicts groundwater inflows into the underground workings over the life of the mine.

Periodic re-calibration of the model will be undertaken based on observed piezometric heads and groundwater inflow data. The most recent review and recalibration was completed as part of the model update for the South Bates Underground Mine Extension Longwall 24-26 Groundwater Assessment (Modification 19 of DA 305-7-2003) in July 2022.

## 3.6.1 Mine Inflows and Groundwater Licencing

The average underground mine inflow over the approved life of Wambo Coal Mine is predicted to average 1.14 ML/day, with a predicted maximum of 1.80 ML/day in 2037 (SLR, 2022). The predicted annual water volumes required to be licensed over the life of Wambo Coal Mine and post mining are summarised in **Table 10**.

**Table 10: Estimated Groundwater Licensing Requirements** 

Water Sharing Plan	Water Management Zone/ Groundwater Source	Licenced Entitlement (ML/year)	Estimated Licencing Requirements (ML/year)
Hunter Unregulated and Alluvial Water Sources WSP <sup>1</sup>	Lower Wollombi Brook Water Source	436.9 <sup>3</sup>	Av. 71 <sup>5</sup> Max. 128
	Jerrys Water Source	-	0
North Coast Fractured and Porous Rock Groundwater Sources <sup>2</sup>	Porous Rock	1,6474	Av. 417 Max. 657

Source: After SLR (2022)

<sup>&</sup>lt;sup>1</sup>WSP – Water Sharing Plan<sup>2</sup> Porous Rock is the Sydney Basin, North Coast Groundwater Source, as defined in the WSP for the *North Coast Fractured and Porous Rock Groundwater Sources*, released 1 July 2016

<sup>&</sup>lt;sup>3</sup> Licence No. WAL23897 and WAL18437

<sup>&</sup>lt;sup>4</sup> Licence No. WAL 42373 and WAL 41532

<sup>&</sup>lt;sup>5</sup> Predicted take in the Lower Wollombi Brook water source does not exceed 70ML (provided in WAL23897) until South Wambo Mine commences, likely 2030 (SLR, 2022).



## 4.0 Groundwater Triggers and Performance Criteria

Groundwater triggers for both groundwater levels and quality have been developed using statistical analysis of the baseline data (**Section 3.4**) and data acquired to April 2015, and the predicted effects presented in the EIS and subsequent EAs.

The trigger values are not assessment criteria but are used to initiate investigations into the groundwater levels or groundwater quality as reported by the monitoring program. Details of the monitoring program are included in **Section 6.0**. Reporting requirements for this GWMP are detailed in **Section 9.0**.

Triggers will be used to determine if the groundwater impact investigation procedure or Trigger Action Response Plan (TARP) in **Section 7.0** should be initiated. **Section 7.0** provides a protocol for the investigation, notification, and mitigation of identified exceedances of these assessment criteria.

## 4.1 Trigger Values for Groundwater Levels

## 4.1.1 Alluvial Monitoring Locations

Statistical analysis of groundwater levels in shallow bores has been undertaken in **Section 3.4.1**. The results of this analysis indicate that shallow groundwater levels are highly responsive to rainfall.

Trigger values have been adopted for shallow bores monitoring key environmental receptors near Wambo Coal mine, such as alluvium associated with Wollombi Brook, North Wambo Creek, Wambo Creek and Stony Creek where predicted impacts are less than 2 metres. The trigger values adopted are equivalent to the 10th and 90th percentiles of recorded depths to groundwater in the historical dataset. Groundwater level trigger values are shown in **Table 11**. In order to avoid false triggering, as a trigger would be initiated 20% of the time due to natural causes, triggers for groundwater level are defined to occur when two consecutive bi-monthly observations (over a 2-month interval) fall outside of the depth to groundwater trigger value range.

Bores P16 and P20 provide suitable indicators near the Glen Munro Boxcut.



**Table 11 Shallow Bores Water Level Trigger Values** 

	Minimum (1	0 <sup>th</sup> percentile)	Maximum (90 <sup>th</sup> percentile)			
Bore	Depth to Groundwater (mBTOC⁵)	Level (m AHD)	Depth to Groundwater (mBTOC <sup>8</sup> )	Level (m AHD)		
P109 <sup>1</sup>	4.6	57.8	6.7	55.7		
P315 <sup>3</sup>	N/A <sup>6</sup>	N/A	N/A	N/A		
GW08.2 <sup>3</sup>	ND <sup>7</sup>	ND	ND	ND		
GW09.2 <sup>3</sup>	ND	ND	ND	ND		
GW15	10.4	52.0	11.1	51.3		
GW16 <sup>3</sup>	N/A	N/A	N/A	N/A		
GW17 <sup>3</sup>	N/A	N/A	N/A	N/A		
P16	7.1	50.4	7.8	49.7		
P20	7.1	50.3	8.2	49.2		

- P109 to be replaced by paired site that separates alluvial and Permian groundwater sources, trigger levels to be updated following collection of baseline data (2yrs or 18 observations). Monitoring has ceased at this location.
- 2. P315 has dry observations prior to NWU mining activity. Therefore, a specific depth to water trigger is not appropriate to indicate Wambo mining impacts. Data will be reviewed as part of the Annual Review to determine whether there are changes in the relationship between climate and groundwater level that can be attributed to Wambo mining activity.
- 3. GW08.2, GW09.2 and GW10.2 have been installed within unconsolidated strata near North Wambo Creek to serve as replacement bores to GW08 and GW09. Trigger levels for these bores will be established following the collection of baseline data and based on predicted drawdown from the revised groundwater model to be complete in Q4 2020.
- 4. GW16 and GW17 are located upstream of the North Wambo Creek Diversion and in close proximity to the approved open cut. There are no groundwater users located in the vicinity of North Wambo Creek upstream of the North Wambo Creek Diversion. Both GW16 and GW17 have also been constructed across both alluvium/ regolith and weathered Permian strata and are not representative of a single groundwater source. Therefore, a trigger level for these two bores is not considered warranted. Monitoring data will be reviewed annually at these bores.
- 5. mBTOC = metres below top of casing
- 6. N/A trigger level not appropriate for assessing Wambo mining impact at this location.
- 7. ND insufficient baseline data to develop meaningful trigger level.

Ongoing review of Wambo groundwater monitoring locations has indicated a number of bores that have been previously assessed against groundwater level triggers should be reclassified as Permian monitoring bores or are no longer appropriate to assess Wambo mining impacts to the local groundwater system. **Table 12** provides justification for the bores no longer assessed using a water level trigger.



Table 12 Bores No Longer Assessed Against Groundwater Level Trigger

Bore	Justification
P106	Bore obstructed and no longer providing meaningful data
P109	Bore screened across both alluvial and Permian strata, inconsistent with <i>Minimum Construction</i> Requirements for Water Bores in Australia (NUDLC 2020). Bore removed from monitoring network and replaced by GW37a,b
P114	Bore screened across both alluvial and Permian strata, inconsistent with <i>Minimum Construction</i> Requirements for Water Bores in Australia (NUDLC 2020). Bore removed from monitoring network and replaced by P316a,b,c
P116	Bore screened across both alluvial and Permian strata, inconsistent with <i>Minimum Construction</i> Requirements for Water Bores in Australia (NUDLC 2020). Bore removed from monitoring network and replaced by P316a,b,c
P202	Not shallow alluvial/ regolith bore – Permian bore with data analysed as in Section 4.1.2.
P206	Not shallow alluvial/ regolith bore – Permian bore with data analysed as in <b>Section 4.1.2</b> .
P301	Not shallow alluvial/ regolith bore – Permian bore with data analysed as in <b>Section 4.1.2</b> .
GW02	Landholder well with pumping equipment installed/ nearby, not appropriate to assess Wambo mining impacts at these locations. Replacement monitoring-only site recommended by SLR.
GW11	Landholder well with pumping equipment installed/ nearby, not appropriate to assess Wambo mining impacts at these locations. Replacement monitoring-only site recommended by SLR.
GW12	Bore constructed within shallow/ weathered Permian strata after the commencement of NWU mining. Length of baseline period not suitable for development of trigger. Bore removed from monitoring network with P315 to provide supplementary data for Stony Ck alluvium
GW13	Bore screened within weathered to fresh Permian strata containing coal seams. Bore also shows impacts associated with the approaching Warkworth Open Cut and is distant from current Wambo mining activity.  Data to be analysed as in <b>Section 4.1.2</b> .

## 4.1.2 Permian Monitoring Locations

Given the lack of licensed water supply bores within the coal measures and generally poor water quality (EIS, 2003), no specific management measures are proposed. As Permian groundwater levels are predicted to fall below baseline levels (HydroSimulations, 2016a, SLR, 2020), groundwater trigger levels have not been established.

However, groundwater levels and quality are monitored for review of general groundwater behaviour. Hydrographs within Permian groundwater sources will be reviewed on an annual basis, as part of the Annual Review (**Section 9.2.1**) and compared against groundwater model predictions to validate the (SLR, 2022) groundwater model (**Section 5.3**). This will include review of groundwater level data collected at recently installed VWP locations (DDH1234, DDH1235, DDH1240) near South Bates Extension Longwalls 24-26 approved in Modification 19.

Further investigations within these sources are triggered if:

- An adjacent landholder complains about declining groundwater levels in their bore; or
- Higher than predicted inflows are recorded; or
- The groundwater drawdown is greater than predicted.

## 4.2 Trigger Values for Groundwater Quality

There is considerable variability in groundwater pH and EC in both alluvial and Permian groundwater sources. In addition, the beneficial use category of Permian groundwater and alluvial groundwater along North Wambo Creek and Wambo Creek is limited due to naturally high salinity.



A water quality trigger for EC has been proposed based on the 90<sup>th</sup> percentile value observed in these bores (refer to statistical summary in **Table 8**). Although ANZECC and ARMCANZ (2018) recommend 80<sup>th</sup> percentile values as being suitable for trigger values, a trigger would be initiated 20% of the time due to natural causes. Therefore, a less stringent criterion is applicable so that the trigger would be a more meaningful indicator of a possible mining effect. Triggers for EC are to occur when *three* consecutive bi-monthly observations (that is, over a 6-month interval) exceed the specified trigger level (**Table 13**).

As described in **Section 3.4.1**, pH is consistently between 6 and 8 at the majority of alluvial monitoring locations. The 10<sup>th</sup> and 90<sup>th</sup> percentile values have been adopted as minimum and maximum exceedance values, where an investigation will not be triggered unless the value is exceeded on three consecutive bi-monthly monitoring events (over a 4-month interval) (**Table 13**).

Bores P16 and P20 provide suitable indicators near Glen Munro Boxcut.

WCPL will update the GWMP in December 2024 to include water quality triggers for GW40a/b and GW41a/b based on water quality data collected since their installation in October 2023.

Table 13: Shallow Bores Water Quality Trigger Values

	Conductivity (µS/cm)	рН	
Bore	Maximum (Three Consecutive Bi- Monthly Exceedances)	Minimum (Two Consecutive Bi-Monthly Exceedances)	Maximum (Two Consecutive Bi- Monthly Exceedances)
P109 <sup>1</sup>	695	6.5	7.6
P301	9200	6.1	7.2
P315	552	6.0	7.4
GW02	715	6.7	7.4
GW11	592	6.8	7.5
GW15	730	6.7	7.2
GW16 <sup>2</sup>	NA	NA	NA
GW17 <sup>2</sup>	NA	NA	NA
P16	10832	7.0	7.7
P20	10625	7.0	7.6

<sup>1.</sup> Monitoring has ceased at P109. Construction of a replacement bore is scheduled for 2023.

#### 4.3 Groundwater Performance Criteria

Condition B62 of DA305-7-2003 (Modification 19) requires WCPL to comply with general water management performance measures. Performance indicators relevant to groundwater are outlined in **Table 14**.

GW16 and GW17 are located upstream of the North Wambo Creek Diversion and in close proximity to the approved open cut. There are no groundwater users located in the vicinity of North Wambo Creek upstream of the North Wambo Creek Diversion. Therefore, a trigger level for water quality in these two bores is not considered warranted. Monitoring data will be reviewed annually at these bores.



**Table 14: Groundwater Management Performance Indicators** 

Feature	Performance Indicator
Alluvial aquifers (including Wollombi Brook alluvium and excluding the North Wambo Creek alluvium)	The performance indicators will be considered to have been exceeded if the impacts are beyond those predicted in the documents listed in condition A2c) (of DA305-7-2003), including:  - A greater than negligible change in groundwater levels;  - A greater than negligible change in groundwater quality; and  - A greater than negligible impact to other groundwater users
Groundwater dependent ecosystems	The performance indicators will be considered to have been exceeded if the impacts are beyond those predicted in the documents listed in condition A2c) (of DA305-7-2003), including:  Greater than negligible environmental consequences, beyond those predicted in the documents listed in condition A2c)  Channel stability is not maintained or improved

WCPL will report on progress against these performance indicators in the Annual Review (Section 9.0). In the event that a complaint is received relating to groundwater, it will be handled in accordance with the complaints management protocol (Section 8.0). Contingency plans for unpredicted groundwater impacts are discussed in the Extraction Plan and Section 7.0.

#### 4.4 Performance Indicators for Extraction Plans

## 4.4.1 North Wambo Underground

North Wambo Underground Mine completed operations with the extraction of Longwall 8b on 30 January 2016, with underground infrastructure removed and entries sealed in 2017. As a result, the NWU extraction plan is no longer current and has been superseded by the South Bates Underground Extraction Plan. This extraction plan incorporates assessment of many of the performance indicators covered by the NWU Extraction Plan, while some are no longer relevant. **Table 15** has been updated from the previous GWMP (Peabody, 2020) to indicate where the relevant performance indicators are now assessed, and which are no longer relevant.



**Table 15: NWU Performance Indicators** 

Performance Indicator	Now Assessed
The performance indicators will be considered to have been exceeded if Wambo receive complaints from groundwater users	Performance indicator assessed as part of the TARP for Impacts on Private Bores (Section 7.3.1.1)
The performance indicators will be considered to have been exceeded if monitoring data suggests significant divergences away from the modelled groundwater.	Model performance against observed data assessed as part of the WCPL Annual Review (Sections 9.1.2 and 9.2.1)
The performance indicators will be considered to have been exceeded if pumping of water from the North Wambo Underground Mine roadways requires regular pumping at rates higher than normal.	Mining complete in 2016, entries sealed in 2017.
The performance indicators will be considered to have been exceeded if the groundwater levels in alluvial bores exceed the groundwater level criteria listed in  Table 11	Groundwater levels in alluvial bores assessed against SBU Performance Indicators ( <b>Table 16</b> )
The performance indicators will be considered to have been exceeded if the groundwater quality in alluvial bores exceeds the groundwater quality criteria listed in <b>Table 13</b>	Groundwater quality in alluvial bores assessed against SBU Performance Indicators ( <b>Table 16</b> )

#### 4.4.2 South Bates Underground & South Bates Extension Underground

Specific performance indicators have been developed for the subsidence impact performance measures relating to groundwater in Section 3.1.3 of the Extraction Plan for South Bates Underground Mine Longwalls 11 to 16 (SBU Extraction Plan), Table 12 of the Extraction Plan for South Bates Extension Underground Mine Longwalls 17 to 20, 21 to 23, and Table 6 of the South Bates Extension Underground (SBEUG) Mine Longwalls 24-26 Water Management Plan.

For further detail of the monitoring conducted to inform the assessment of the extraction of Longwalls 11 to 16 against these performance indicators, refer to Section 3.8 of the SBU Extraction Plan.

For further detail of the monitoring conducted to inform the assessment of the extraction of Longwalls 17-20 and Longwalls 21-23 against these performance indicators, refer to Section 3.8 of the relevant Extraction Plans.

For further detail of the monitoring conducted to inform the assessment of the extraction of Longwalls 24-26 against these performance indicators, refer Section 4.2 of the the South Bates Extension Underground Mine Longwalls 24-26 Extraction Plan.

The performance indicators outlined in the SBU and SBEU Extraction Plans specific for groundwater, as outlined in **Table 16**, will be used to assess the performance of the Mine against the predicted impacts.



#### **Table 16: SBU Performance Indicators**

## Performance Indicator

#### **Wollombi Brook**

The performance indicators will be considered to have been exceeded if the groundwater levels in alluvial bores exceed the groundwater level criteria in the GWMP (

### **Table 11**).

The performance indicators will be considered to have been exceeded if the groundwater quality in alluvial bores exceeds the groundwater quality criteria in the GWMP (**Table 13**).

The performance indicators will be considered to have been exceeded if the impacts observed on riparian, aquatic or groundwater dependent ecosystems are beyond negligible.



## **5.0 Groundwater Management Measures**

## 5.1 Groundwater Management System

WCPL's groundwater management system forms part of the United Wambo mining complex Water Management System, and mainly consists of dewatering infrastructure, water supply bores, groundwater monitoring bores (or piezometers) and management of water injected into previously mined workings. Further detail on the site Water Management System is included in the **WCPL WMP**.

### 5.1.1 Dewatering Infrastructure

Dewatering infrastructure generally consists of water pumps and pipelines (including flow meters), which are used to convey groundwater to the surface, where it is then managed as part of the surface water management system. Management of dewatering infrastructure is undertaken in accordance with WCPL's procedures.

Key dewatering infrastructure is monitored by WCPL, with real time alarms to detect potential issues such as pump or pipeline failures. Data from monitoring of dewatering infrastructure will be used in the annual Site Water Balance calculations (**Section 5.2**) and groundwater model validation (**Section 5.3**).

### 5.1.2 Water Supply Bores

Water supply bores provide for the extraction of groundwater from underlying aquifers in accordance with WCPL's various water licences (**Table 3**). Water volumes extracted from these bores are monitored by WCPL and reported in the Annual Review (**Section 9.2**). Data from monitoring of water supply bores will also be used in the annual Site Water Balance calculations (**Section 5.2**) and groundwater model validation (**Section 5.3**).

## 5.1.3 Groundwater Monitoring Bores

Groundwater monitoring bores allow WCPL to monitor groundwater levels and quality in underlying aquifers. Further detail on WCPL's current groundwater monitoring network is included in **Section 3.3.** The groundwater monitoring program is described in **Section 6.0** 

Data from the groundwater monitoring program is used in the annual Site Water Balance calculations (**Section 5.2**) and groundwater model validation (**Section 5.3**). Groundwater monitoring data is reported in the Annual Review (**Section 9.2.1**). Bi-monthly updates are also provided on WCPL's website.

Where required, new monitoring bores are constructed in accordance with standards equivalent to or exceeding the *Minimum Construction Requirements for Water Bores in Australia* (NUDLC 2020). All drill cutting, fluids and groundwater returned to the surface as part of the drilling process is contained in above-ground tanks or in-ground sumps pending recirculation or disposal. In-ground sumps are lined with an impermeable barrier where there is a potential risk of contamination from drill cuttings or fluids.

## 5.1.4 Injection of Water into Underground workings

A series of water pumps and pipelines delivers excess water from surface storage areas into previously mined underground voids. Flow meters monitor the quantity of water delivered underground and the volume of water extracted.



#### 5.2 Annual Site Water Balance and Salt Balance

A Site Water Balance is completed each year as part of the Annual Review (**Section 9.2.1**). The Site Water Balance incorporates and assesses all of the data collated from the surface water and groundwater monitoring programs including inflows, outflows and storage volumes.

A Salt Balance is also prepared annually and reported in the Annual Review (**Section 9.2.1**). Water monitoring data, including EC results, will be used in the calculation of the Salt Balance.

## 5.3 Hydrogeological Model Validation

Periodic re-calibration of the model (refer **Section 3.6**) will be undertaken based on observed piezometric heads and groundwater inflow data. An independent review of the model will be undertaken every 3 years, in accordance with Condition B66(d)(v) of DA305-7-2003.

An independent review of the updated numerical model completed for the Modification 19 groundwater assessment (SLR, 2022) was completed in July 2022 by Dr Noel Merrick (HydroAlgorithmics, 2022). The independent reviewer advised that in their expert opinion the modelling work is of a high standard and a significant improvement on previous versions. The model is considered "fit for purpose".

The next review will be completed in 2025.

## 5.4 Decommissioning of Bores

Decommissioning of monitoring bores will be undertaken in accordance with *Minimum Construction Requirements for Water Bores in Australia* (NUDLC, 2020). In most cases, this will involve:

- Removal of above ground casing and monuments.
- Injection of a cement bentonite grout from the base of the bore to the surface with a tremie pipe.

### 5.5 Exploration Drill Holes

In accordance with mining tenement conditions (refer Error! Reference source not found.), exploration drill holes not required for monitoring purposes are permanently sealed with cement plugs to prevent surface discharge of any groundwaters. If any drill hole meets an artesian or sub-artesian flow it is effectively sealed to prevent contamination of aquifers.

#### 5.6 Training

Generic training on the aspects of the GWMP will be provided to all employees and contractors through the WCPL Site Induction process.

Regular workforce communication days and toolbox talks allow for discussion of the objectives and requirements of this and any other relevant Plans.

Selected site personnel whose duties directly involve the management of water at Wambo will undertake specific training with respect to site Operational Procedures which incorporate water management measures.



## 5.7 Auditing

Audits (both internal and external) will be undertaken to assess the effectiveness of environmental controls, compliance with this GWMP, consent conditions, and other relevant approvals, licenses, and guidelines. Audit requirements are detailed in the *EMS*.



## **6.0 Groundwater Monitoring Program**

The purpose of the groundwater monitoring program is to monitor groundwater quality and levels to detect potential impacts on surrounding groundwater users, assess the performance of the Mine against the performance indicators and to ensure that relevant legislative and policy requirements are met.

#### Data collected will:

- Enable verification and refinement (where necessary) of the hydrogeological model developed for Wambo (**Section 5.3**);
- Be used in the continued development of groundwater investigation triggers (Section 4.0); and
- Provide input to annual reviews of groundwater monitoring data (Section 9.1.1).

The monitoring program takes into account the existing site groundwater data, both from WCPL and the neighbouring UWOCP, as well as the historical and current mining operations. Furthermore, it incorporates the recommendations from the annual review of groundwater, included in the Annual Review each year.

A review of the groundwater monitoring program was undertaken following approval of DA305-7-2003 (Modification 19). Changes to the monitoring program include:

- Expansion of the groundwater monitoring sites to include three new VWPs in the LW24-26 area;
- Removal of in-stream standpipes GW27 and GW28 in North Wambo Creek from the monitoring program as they were destroyed in the July 2022 flooding; and Removal of decommissioned bores.

A general description of the groundwater monitoring program for Wambo is included in this section. The groundwater monitoring locations, parameters, frequency and methodology of monitoring for the Wambo Underground Mine (and United Wambo Open Cut Mine) are outlined in the combined *WMProg*.

### 6.1 Monitoring Network, Parameters and Frequency

Ongoing groundwater monitoring requirements at Wambo are as follows:

- Groundwater monitoring bores to monitor groundwater sources above and in close proximity to mine workings;
- Monitoring of potential groundwater leakage from Wollombi Brook and associated alluvial aquifers;
- Monitoring of groundwater inflows to underground and open cut mining operations; and
- Monitor for potential water loss from the Chitter Dam and Wambo South Water Dam, including potential migration of sub-surface water toward Wollombi Brook.

#### 6.1.1 Groundwater Monitoring Bores

Wambo's groundwater monitoring network consists of purpose-constructed monitoring bores (also referred to as piezometers), water supply bores and vibrating wire piezometers (VWPs). The GWMP includes the monitoring of water levels and water quality.



Particular areas that require monitoring are alluvium associated with Wollombi Brook, Wambo Creek (also known as South Wambo Creek), North Wambo Creek and Stony Creek.

Additional monitoring bores may be required in the future as underground mining progresses. Any additional monitoring locations should target alluvial groundwater and areas where depth of cover above the seam is lowest. Any additional monitoring bores will be installed so that at least two years of monitoring data are collected prior to undermining. All new monitoring bores are constructed in accordance with the *Minimum Construction Requirements for Water Bores in Australia* (NUDLC, 2020).

Bi-monthly monitoring of groundwater levels, pH and EC will be undertaken at all standpipe bores in the groundwater monitoring program. Comprehensive analysis of major ions will occur at each standpipe bore annually. VWPs, which continuously record groundwater levels, are downloaded quarterly.

### 6.1.2 Inflows to Underground Workings

Currently there is no dewatering required in underground workings.

Dewatering volumes and underground water levels will be recorded and data will be incorporated into the site water balance and annual groundwater review on an annual basis to allow calculation of groundwater inflows including loss of groundwater from alluvium and to verify whether WCPL holds sufficient groundwater licence entitlements.

Where the annual assessment for mine inflows to the South Bates Underground Extended Mine exceeds the peak estimate predicted by SLR (2022) (480.45 ML/year) by 50% or more (that is more than 721 ML/year), WCPL will:

- Investigate if there is a change in the predicted take of water from the Lower Wollombi Brook Water Source from mining related activities;
- Where there is an increased take from the Lower Wollombi Brook Water Source, investigate any influence on low flow cease-to-pump criteria specified in the HUA WSP;
- Define the Mine inflow volume value triggering this response procedure; and
- Submit a report summarising the assessment to DPE Water.

WCPL must notify DPE Water as soon as practicable on becoming aware of any take of water in excess of its licensed entitlement.

The water quality of inflows to the underground workings are measured indirectly through monthly water quality monitoring of mine water storages. This is the most practical method to routinely sample for water quality. An unexpected increase in water make or change in water quality of mine water storages will be investigated by WCPL. If warranted, direct measurement of water quality at the source of inflow may be conducted.

#### 6.1.3 Glen Munro Boxcut and South Wambo Water Dam Monitoring Program

In accordance with Condition B66 (v) of DA305-7-2003, WCPL has expanded the GWMP to investigate and monitor potential water loss from the Chitter Dam and South Wambo Water Dam, including potential migration of sub-surface water toward Wollombi Brook.



The Chitter Dam was drained and decommissioned by WCPL in 2016, it has subsequently been mined out as the Glen Munro Boxcut. Investigation was undertaken by SLR (2020c) and SLR (2022b) to characterise the groundwater regime and potential flow pathways from water stored in Glen Munro Boxcut toward the Wollombi Brook alluvium or other groundwater receptors. Four monitoring bores at two locations were installed in 2021 alongside a continuous monitoring datalogger within Glen Munro Boxcut. The monitoring data collected at these sites will enable ongoing evaluation of hydraulic gradients to/ from Glen Munro Boxcut.

South Wambo Dam has been drained as far as practical since January 2015, prior to undermining by NWU longwalls 9, 10 and 10a, and has subsequently not been used to store mine water. However, to detect potential sub-surface water loss from South Wambo Dam, WCPL will monitor existing groundwater monitoring bore, P206, newly installed nested standpipe P316 (a,b,c) and surface water quality of any water stored in the dam. Water quality analysis will include annual analysis of major cations (sodium, potassium, magnesium and calcium) and major anions (chloride, sulphate and alkalinity) in addition to bi-monthly monitoring of pH and EC. Water chemistry and water levels will be analysed to identify evidence of connection between dams and the shallow groundwater systems downgradient.

In September 2018, an investigation was conducted by HydroSimulations titled *Update on Possibility of Mine Water Seepage to Wollombi Brook* (HydroSimulations, 2018). This report utilised key findings from previous assessments (HydroSimulations 2016, 2017a, 2017b), as well as new data and more extensive historical data and concluded "*The leakage of mine water from South Wambo Dam is unlikely to be the cause for the increase in EC from fresh to saline at P114. Instead, it is likely related to the construction and storage of water within the dam, and to natural fluctuations in groundwater levels due to rainfall."* 

South Wambo Dam will be recommissioned in early 202. SLR Consulting Australia completed a South Wambo Dam Recommissioning - Groundwater Investigation (SLR, 2020d) and a South Wambo Dam Recommissioning -Baseline Groundwater Review (SLR, 2022a) to establish the current baseline conditions prior to the recommissioning of the South Wambo Dam, and to assess groundwater related risks associated with the recommissioning of South Wambo Dam.

Due to observed surface cracking associated with longwall induced subsidence, South Wambo Dam will be lined with an impermeable barrier as part of the recommissioning process.

Four standpipe monitoring bores at two locations are scheduled for installation in 2023/24 (see **Table 7**). These bores will provide early warning for the seepage of stored water from South Wambo Dam to the adjacent shallow/ alluvial and underlying weathered Permian strata.

### 6.1.4 Montrose Dam Monitoring Program

WCPL will develop a program to investigate and monitor potential water loss from the Montrose Dam prior to construction. The GWMP will be updated to include any changes to the monitoring program.

#### 6.1.5 Groundwater Dependent Ecosystems

The GDE Vegetation Assessment Report (referred to in **Section 3.2.3.1**) recommended an additional monitoring bore in the channel of North Wambo Creek, near the River Oak riparian grassy tall woodland. A paired site GW36a & b (refer to **Table 6**) was installed in June 2020, with groundwater level dataloggers installed at both sites.



Vegetation that is potentially groundwater dependent is mapped along Waterfall Creek, approximately 100m north of Longwall 24. Four new standpipe monitoring wells in two locations (a shallow/ alluvial and deeper/ base of weathering at each location) are scheduled for installation adjacent to and downstream of the mapped potential GDE. The paired monitoring sites aim to improve the understanding of the nature and saturation of unconsolidated and weathered strata at Waterfall Creek, and to help evaluate the likely groundwater dependence of nearby vegetation.

Monitoring of the areas identified as GDEs are included in the annual flora and fauna monitoring program, which commenced Spring 2019 (refer *BMP*). The GDE Vegetation Assessment Report recommended monitoring continue for at least five years beyond the completion of mining.

## 6.1.6 Private Registered Bore Monitoring Program

WCPL is in the process of developing a monitoring program for a series of registered bores located nearby WCPL on private, non-mine owned land. The bores to be targeted, their locations, and the monitoring frequency and parameters to be collected are presented in Table 17. It is noted that sampling of these private registered bores is contingent on landholders providing access to each site.

Table 17: Private Bore Monitoring Program

Bore No.	Easting	Northing	Location Description	Monitoring Frequency	Parameters
GW043225	303653	6398949	2.5 km NE of	Quarterly	Monitoring of
GW078477	304007	6398988	SBEUG LW24-26	(commencing December2023)	groundwater levels, pH and EC will be
GW078574	309174	6390605		(pending landholder	undertaken for each quarterly sampling
GW078575	309505	6389687		access permissions)	event. Comprehensive
GW078576	309764	6389784	Mithin 1 km	Quarterly	analysis of metal species and major
GW078577	309969	6389973	Within 1 km of approved South Wambo Underground mine footprint	(commencing December 2023) prior to commencement of South Wambo Underground mine (pending landholder access permissions)	ions will occur at each private bore annually.

## 6.2 Monitoring Methodology

The monitoring methodology for the groundwater monitoring program is described in Section 3.3 of the *WMProg.* 

### 6.3 Data Management Procedures

Data management procedures for the groundwater monitoring program are described in Section 3.4 of the *WMProg*.



## 6.4 Data Review and Investigation

Data review and investigation procedures for the groundwater monitoring program are described in Section 3.6 of the *WMProg*.

Further details outlining the response procedures for exceedance of trigger values are outlined in **Section 7.0**.

## 6.4.1 Investigation of Levels in GW08 and GW09

Replacement bores for GW08 and GW09 (GW08.2, GW09.2, GW10.2 and GW10.2a) were installed in early 2020, as recommended in the HydroSimulations (2015a) investigation of declining groundwater conditions. GW08 and GW09, which are open concrete wells, have subsequently been removed from the GWMP as their intersected geology is unknown and their design in not consistent with the minimum construction requirements for water bores (NUDLC, 2020).

The status of the two bores has been assessed in recent monitoring reviews such as the 2020 (SLR, 2021) and 2019 Annual Review (SLR, 2020b) using model results from SLR (2020a). Future annual reviews will continue to assess groundwater conditions within the unconsolidated material near the confluence of North Wambo Creek and Wollombi Brook, utilising data from the replacement bores and outputs from the revised groundwater model that was utilised for the Modification 19 groundwater assessment (SLR, 2022).

## 6.4.2 Investigation of Water Quality near South Dam

Investigations into the increased EC in shallow groundwater near South Dam were undertaken to further investigate the potential for impacts on this bore as a result of possible leakage from South Wambo Water Dam, and to evaluate potential remediation/mitigation measures.

As described in **Section 6.1.3**, South Wambo Water Dam has been disused following secondary extraction of Longwall 9, Longwall 10 and Longwall 10A at the North Wambo Underground Mine. South Wambo Water Dam has been drained as far as practical since January 2015. Therefore, any possible leakage mechanism that may have impacted bore P114 may no longer be present.

HydroSimulations (2018) assessed the likelihood of leakage of saline mine water from South Wambo Dam to the Wambo Creek alluvium. This assessment found no clear evidence for leakage from South Wambo Dam and also found evidence of monitoring bore P114 being screened across both alluvial and Permian strata. The 2019 Annual Review (SLR,2020) determined the rapid observed decline in groundwater level at P114 is related to the extraction of NWU Longwall 10a, and that observed increases in EC are associated with periods of lower groundwater level most likely related to the interception of saline Permian groundwater below the base of the Wambo Creek Alluvium (refer to **Section 6.1.3**).

Two additional monitoring sites in the vicinity of P114 and South Wambo Dam have been included in the program from 2018 (P316 and P319). These sites are VWPs and will help inform whether groundwater levels are recovering below the Wambo Creek alluvium. Three open standpipes, screened within alluvial, weathered Permian, and Whybrow Seam overburden, were established and added to the monitoring program early 2020 (P316a, P316b and P316c). Data collected in these bores will assist with ongoing investigations into increased salinity within the Wambo Creek alluvium. P114 has been removed from the groundwater monitoring network as its construction is not consistent with *Minimum Construction Requirements for Water Bores in Australia* (NUDLC, 2020)



It is noted that South Wambo Water Dam can only be recommissioned following receipt of relevant approvals from the NSW Dams Safety Committee.



## 7.0 Groundwater Response Plan

## 7.1 Adaptive Management

Potential groundwater impacts are detailed in the *Wambo Development Project Environmental Impact Statement (EIS)* (Wambo Coal, 2003), the *North Wambo Underground Mine Modification Environmental Assessment* (Resource Strategies, 2012) and the *United-Wambo Project Environmental Assessment* (Umwelt, 2016).

The WCPL Water Management Plan, of which this GWMP forms a part, has been developed to manage and monitor water-related risks associated with the Wambo Coal Mine, to minimise the risk of exceedances of the criteria and/or performance measures detailed in the relevant development consents and licences. If an exceedance of these criteria and/or performance measures occurs, WCPL will, at the earliest opportunity:

- Take all reasonable and feasible steps to ensure that the exceedance ceases and does not recur;
- Consider all reasonable and feasible options for remediation (where relevant) and submit a report to DPE describing those options and any preferred remediation measures or other course of action; and
- Implement remediation measures as directed by the Planning Secretary, to the satisfaction of the Planning Secretary.

#### 7.2 Incident Definition

An incident is defined in DA305-7-2003 as:

An occurrence or set of circumstances that causes or threatens to cause material harm and which may or may not be or cause a non-compliance.

Incident reporting will be undertaken in accordance with Section 9.2.2.

#### 7.3 Impacts on Groundwater

Following the receipt of groundwater monitoring results, a data review will be undertaken. In the event that a trigger level is exceeded, or a complaint is received in relation to loss of groundwater supply, an investigation will be undertaken as soon as possible. The investigation will include a detailed review of monitoring data trends and climatic information along with operational activities and surrounding land uses, to determine if the impact on groundwater is a result of Wambo's activities.

If the investigation identifies actual groundwater impacts and attributes those impacts to Wambo's activities, WCPL will implement the adaptive management process in **Section 7.1**. Appropriate remediation measures will be developed and implemented in consultation with relevant government agencies and affected landowners, as required.



#### Measures may include:

- Modification to the groundwater monitoring program;
- Review of the water balance modelling for relevant underground / open cut mining activities;
- Review of mine plan and/or methodology; or
- Implementation of mitigation measures, especially where use of groundwater resources are interrupted.

The outcomes of this process will be reported in the Annual Review (**Section 9.2.1**). If an incident is deemed to have occurred (**Section 7.2**), WCPL will notify and report to DPE and any other relevant government departments in accordance with **Section 9.2.2**.

#### 7.3.1 Trigger Action Response Plans

WCPL has developed a number of TARPs for impacts on groundwater. These TARPs were developed and included in the *SGWRP*. As the *SGWRP* is no longer required under the modified DA305-7-2003, WCPL has incorporated the relevant groundwater TARPs into this GWMP. TARPs were developed in consultation with DPE Water. Evidence of this consultation is included in **Appendix A**.

## 7.3.1.1 Impacts on Private Bores

WCPL has developed a TARP that must be implemented in the event that:

- A complaint is received from a private bore holder in relation to decreasing levels in a private bore; or
- Groundwater monitoring of private bores identifies a decreasing trend approaching 2 metres below the modelled statistical trends.

This TARP is summarised in Table 18.



Table 18: TARP for Impacts on Private Bores

TARP Code	Level 1 Response Management Measures	Level 2 Response Contingency Phase
Trigger	•Groundwater monitoring of Private Bores (where access granted) for standing water levels, identifies a decreasing trend approaching 2m below the modelled statistical trends.	•Groundwater monitoring of Private Bores (where access granted) for standing water levels, identifies a decreasing trend greater than 2m below modelled statistical trends for three consecutive sampling events. •WCPL receives a community complaint in relation decreasing water levels in a Private Bore.
Action	Maintain monitoring of Private Bores to identify if decreasing trends has stabilised and displays signs of increasing trends. Review recent rainfall data to identify potential correlation between decreasing water level trends and extended dry periods. If decreasing trends are maintained and eventually exceed 2m below modelled statistical trends then go to Level 2 Response.	<ul> <li>Initiate consultation with the affected Landowner/s of the Private Bore to commence preliminary investigations on receipt of complaint.</li> <li>Maintain monitoring of Private Bore to identify if decreasing trend has stabilised and displays signs of increasing trend.</li> <li>Review recent rainfall data to identify potential correlation between decreasing water level trend and extended dry periods.</li> <li>If decreasing trend is maintained and remains 2m below statistical trends for three consecutive monitoring events, initiate consultation with affected owner of Private Bore.</li> <li>Undertake preliminary investigation as soon as possible and engage groundwater specialist for a review of relevant groundwater monitoring results in conjunction with site activities being undertaken at the time, baseline groundwater monitoring results, groundwater observations at nearby locations, the prevailing and preceding meteorological conditions and changes to the landuse/ activities being undertaken in the contributing hydrogeological regime.</li> <li>Notify DPE and DPE Water of contingency response.</li> </ul>
Plan		•If preliminary or subsequent investigations indicate that compensatory water supplies are to be initiated, as a direct result from WCPL's operations, then WCPL will commence consultation with the affected Landowners to establish an agreed suitable compensatory supply of water, until further monitoring can establish these are no longer required. •Review and update the WMP and resubmit to DPE within 3 months, or as otherwise agreed.

#### 7.3.1.2 Impacts on North Wambo Creek Alluvium

WCPL has developed a TARP that must be implemented in the event that:

- Groundwater monitoring of standing water levels in the monitoring bores within the North Wambo Creek alluvium upstream and downstream of the North Wambo Creek Diversion, identifies standing water levels inconsistent with previously observed responses, beyond predicted modelled impacts; and/or
- Monitoring of aquatic ecosystems in accordance with the BMP identifies a potential or actual decline in aquatic health, beyond natural fluctuations; and/or
- Monitoring of riparian areas in accordance with the BMP identifies a potential or actual decline in creek stability, beyond natural fluctuations.

This TARP is summarised in Table 19. This TARP is also supported by the TARP in the **SWMP** 



Table 19: TARP for Impacts on North Wambo Creek Alluvium

TARP	TARP Level 1 Response Management Level 2 Response Contingency Phase				
Code	Measures	Level 2 Response Contingency Phase			
Trigger	•Groundwater monitoring of standing water levels in the monitoring bores within the North Wambo Creek alluvium upstream of the North Wambo Creek Diversion, identifies depth to water groundwater trends inconsistent with those identified in the baseline period over two rounds of bi-monthly sampling; and/or •Monitoring of aquatic ecosystems in accordance with the <i>BMP</i> identifies a potential decline in aquatic health, beyond natural fluctuations; and/or •Monitoring of Land Function Analysis (LFA) of riparian areas in accordance with the <i>BMP</i> identifies a potential	•Groundwater monitoring of standing water levels in monitoring bores within the North Wambo Creek alluvium upstream of the North Wambo Creek Diversion identifies depth to water groundwater trends inconsistent with those identified in the baseline period for three or more consecutive periods of bi-monthly sampling (six-monthly). •Monitoring of aquatic ecosystems in accordance with the <i>BMP</i> identifies a decline in aquatic health in consecutive monitoring events, beyond natural fluctuations; and/or •Monitoring of riparian areas in accordance with the <i>BMP</i> identifies a decline in creek stability in consecutive monitoring events, beyond natural fluctuations.			
	decline in creek stability, beyond natural fluctuations.				
Action	<ul> <li>Maintain monitoring of bores within the North Wambo Creek alluvium, for standing water levels, to identify if decreasing trends have stabilised and bores display signs of increasing trends.</li> <li>Review recent rainfall data to identify potential correlation between decreasing water level trends and extended dry periods.</li> <li>Continue annual monitoring to determine if decline trends have stabilised and displaying signs of improving trends in consecutive monitoring periods.</li> <li>If standing water levels exceed standing water trigger values (consecutively) as provided in the GWMP, then go to Level 2 Response.</li> <li>If consecutive monitoring events show continued decline trends and are displaying no signs of improving trends, then go to Level 2 Response.</li> </ul>	<ul> <li>•Maintain monitoring of bores within the North Wambo Creek alluvium, for standing water levels to identify if decreasing trends have stabilised and bores display signs of increasing trends.</li> <li>•Continue annual monitoring to determine if decline trends have stabilised and displaying signs of improving trends in consecutive monitoring periods.</li> <li>•If decreasing standing water level trends are maintained and/ aquatic ecosystems are in decline and/or a significant increase of alluvium flows into the open cut has been identified, WCPL will undertake a preliminary investigation, including:</li> <li>-An investigation and engage groundwater specialist to review relevant groundwater monitoring results in conjunction with site activities being undertaken at the time, baseline groundwater monitoring results, groundwater results at nearby locations, the prevailing and preceding meteorological conditions and changes to the landuse/activities being undertaken in the contributing hydrogeological regime;</li> <li>-Review the site water balance and groundwater model;</li> <li>-An investigation and engage ecologist to review monitoring results in conjunction with site activities being undertaken at the time, the prevailing and preceding meteorological conditions and changes to the landuse/activities being undertaken.</li> <li>-Develop corrective/preventative actions based on the</li> </ul>			
Plan		outcomes of the investigation.  •If confirmation of a results above and investigations confirms impacts to alluvium are greater than modelled, WCPL will notify the relevant government agencies and in consultation develop appropriate remedial measures.			
		•Develop corrective/preventative actions based on the outcomes of the investigation for example:			
		<ul> <li>-Secure additional water licences to account for the estimated future inflows (if applicable).</li> <li>Review and update the GWMP¹ and resubmit to DPE within 3 months, or as otherwise agreed.</li> </ul>			

### Notes to Table 18:

1. SWMP and United Wambo Water Management Plans may also require review/revision and resubmission to DPIE.



## 7.3.1.3 Groundwater Leakage from Wollombi Brook

WCPL has developed a TARP that must be implemented in the event that:

 Groundwater monitoring of standing water levels in bores P316a, P316b, P316c, GW37a, GW37b (both proposed), within and underlying the Wambo Creek alluvium and, GW15, P325a, P16, P20 within and adjacent the Wollombi Brook alluvium, identifies a decreasing trend, beyond natural fluctuations and predicted modelled impacts.

This TARP is summarised in Table 20.

Table 20: TARP for Wollombi Brook and Wambo Creek Alluvium

	Table 20: TAKE 101	Wollombi Brook and Wambo Creek Alluvium
TARP Code	Level 1 Response Management Measures	Level 2 Response Contingency Phase
Trigger	•Groundwater monitoring of standing water levels in bores P316a, P316b, P316c, GW37a, GW37b (both proposed), (within and underlying the Wambo Creek alluvium) and, GW15, P325a, P16 and P20 (within the Wollombi Brook alluvium), identifies a decreasing trend, beyond natural fluctuations and predicted modelled impacts	•Groundwater monitoring of standing water levels in bores, and/or GW15, exceed the standing water trigger values as provided in <b>Table 11</b> , beyond natural fluctuations, for more than two consecutive monitoring events.
Action	•Maintain monitoring of bores within the Wollombi Brook and Wambo Creek alluvium, for standing water levels, to identify if decreasing trends have stabilised and bores display signs of increasing trends. •If standing water levels exceed standing water trigger values as provided in Table 11, then go to Level 2 Response.	•Maintain monitoring of the Wambo Creek alluvium and nd GW15 within the Wollombi Brook alluvium, for standing water levels to identify if decreasing trends have stabilised and bores display signs of increasing standing water level trends are maintained, WCPL will undertake preliminary investigation as soon as possible, including:  -An investigation and engage groundwater specialist to review relevant groundwater monitoring results in conjunction with site activities being undertaken at the time, baseline groundwater monitoring results, groundwater observations at nearby locations, the prevailing and preceding meteorological conditions and changes to the landuse/ activities being undertaken in the contributing hydrogeological regime.  -Review the site water balance and groundwater model; -Develop corrective/preventative actions based on the outcomes of the investigation.
Plan		<ul> <li>If confirmation of results and investigations from above confirms impacts to alluvium are greater than modelled, WCPL will notify the relevant government agencies and in consultation develop appropriate remedial measures.</li> <li>Develop corrective/preventative actions based on the outcomes of the investigation for example:         <ul> <li>Secure additional water licences to account for the estimated future inflows (if applicable).</li> <li>Measures to offset the potential groundwater leakages.</li> </ul> </li> <li>Review and update the WMP and resubmit to DPE within 3 months, or as otherwise agreed.</li> </ul>



#### 7.3.2 Compensatory Water Supply

WCPL is required to provide a compensatory water supply to any landowner of privately-owned land whose rightful water supply is adversely and directly impacted (other than an impact that is minor or negligible) as a result of the development, in consultation with DPE Water, and to the satisfaction of the Planning Secretary.

Compensatory water supply arrangements will be negotiated in consultation with the affected landowner(s) and DPE Water as required, in accordance with Conditions B56 – B59 of DA305-7-2003.

#### 7.3.3 Impacts on Groundwater Dependent Ecosystems or Riparian Vegetation

An aquatic ecosystem and GDE monitoring program has been developed to detect any potential changes in aquatic biology in accordance with the *BMP*, within North Wambo Creek, Wambo Creek, Stony Creek and the North Wambo Creek Diversion.

Annual channel stability surveys are also undertaken to monitor the quantity and quality of riparian vegetation along North Wambo Creek and North Wambo Creek Diversion to determine the need for any maintenance and/or contingency measures. This program and the development of stream health triggers (for water quality, stability and alluvium) are discussed above and within the **BMP** and **SWMP**.

Groundwater level trends near identified GDEs are also considered as part of the TARP for impacts to the North Wambo Creek Alluvium (**Section 7.3.1.2**).

In the event that deterioration is identified in GDEs during stream health monitoring or annual channel stability surveys, the processes outlined below will be implemented.

#### 7.3.4 Unforeseen Impacts

In the event that any unforeseen surface water or groundwater impacts are detected, the following general response procedure will be initiated:

- Check and validate the data/information which indicates an unforeseen impact;
- Notify DPE, EPA and other relevant agencies immediately after becoming aware of the impact;
- In the event of a suspected anomalous monitoring result, conduct a resample/retest where possible;
- Review the unforeseen impact, including consideration of:
  - Any relevant monitoring data; and
  - Current mine activities and land management practices in the relevant catchment, including other mining activities;
- Commission an investigation by an appropriate specialist into the unforeseen impact;
- Provide a preliminary investigation report to DPE, EPA and relevant agencies within 7 days of identifying the unforeseen impact;
- Implement appropriate contingency/remedial measures;
- Implement additional monitoring to measure the effectiveness of the mitigation measures, where necessary;
- Communicate results of investigation and subsequent contingency and remedial measures to government agencies as required; and



Review and update the WMP and resubmit to DPE.

## 7.4 Failure to Comply with Other Statutory Requirements

Statutory requirements relating to this GWMP are summarised in **Section 2.0**. WCPL monitors compliance with these statutory requirements on an ongoing basis, including during regular reviews and reporting of monitoring data and as part of Annual Reviews and compliance audits (e.g. Independent Environmental Audits).

In the event that WCPL identifies a failure to comply with a statutory requirement (other than those relating to unpredicted impacts – refer **Section 7.3.4**), WCPL will:

- Undertake an investigation into the failure;
- Identify suitable strategies or actions to be implemented to address the failure (and avoid a recurrence of the failure); and
- Report the non-compliance in accordance with the requirements of the development consents.

Reporting of non-compliances will be undertaken in accordance with Section 9.2.5 of the WMP.



## 8.0 Community Complaint Response

All groundwater related community complaints received by WCPL will be recorded within the Community Complaints Register. The WCPL Environment and Community (E&C) Manager (or delegate) will investigate the complaint, which will include, where possible, contacting the complainant within 24 hours to discuss the complaint. A review of the effectiveness of the corrective or preventative actions will be conducted within a month of the complaint and the relevant work procedures updated if required.

Preliminary investigations will commence as soon as practicable upon receipt of a complaint to establish if WCPL is responsible. All efforts will be made to determine the likely causes contributing to the complainant's concerns.

WCPL will address the complainant's concerns such that a mutually acceptable outcome is achieved. If a mutually beneficial outcome cannot be reached, WCPL may refer the matter to the Planning Secretary for resolution.

Details of all community complaints will be included in the Monthly Environment Monitoring Report. WCPL will retain a copy of the Community Complaints Register for at least four years. The Community Complaints Register is posted on the WCPL website.



## 9.0 Review and Reporting

#### 9.1 Review

#### 9.1.1 Environmental Performance

The performance of the groundwater monitoring program outlined in the GWMP will be reviewed annually as part of the Annual Review (see **Section 9.2.1**).

#### 9.1.2 Validation of Predictions

Every year the site water balance, surface water take and groundwater model will be validated by comparing predicted results to monitoring results collected over the life of the development. This will be undertaken as part of the Annual Review process (see **Section 9.2.1**).

Every three years the validity of the model predictions will be assessed and if the data indicates significant divergence from the model predictions, an updated groundwater model will be constructed for simulation of mining. Further detail on the groundwater model is included in **Section 3.6.** 

## 9.1.3 Management Plan Review

This GWMP will be reviewed, and if necessary revised, with any review of the **WMP** (refer Section 9.1 of the **WMP**).

In addition, the GWMP will also be reviewed as required by Condition D6 of DA305-7-2003 (Modification 19) which requires:

Within three months of:

- the submission of an incident report under condition D8;
- the submission of an Annual Review under condition D10;
- the submission of an Independent Environmental Audit under condition D11; or
- the approval of any modification (excluding Modification 16) of the conditions of this consent,

The GWMP will reflect any changes in environmental requirements, technology, and operational procedures.

The revised GWMP will be re-submitted to the Secretary for approval as required by Condition B66 of DA305-7-2003.

#### 9.2 Reporting

#### 9.2.1 Annual Review

The WCPL E&C Manager will be responsible for reporting any significant findings regarding the implementation of this GWMP in the WCPL Annual Review. The Annual Review report will include details of:

- water level and quality results from the monitoring network;
- water extracted or discharged from the site, including water taken under each water licence;
- predictions, actual and licensing requirements; and



• any additional monitoring sites that may be required, or if optimisation of the existing monitoring sites, frequency of sampling and analytical suites should be undertaken.

Further detail on reporting for the Annual Review is included in Section 9.1 of the WMP.

## 9.2.2 Reporting of Incidents

Reporting of environmental incidents will be undertaken in accordance with Section 9.2.4 of the *WMP*.

## 9.2.3 Reporting of Results

A summary of the groundwater monitoring results will be made publicly available at WCPL website (refer Section 9.2.7 of the *WMP*).



# 10.0 Responsibilities

**Table 21** below summarises responsibilities documented in the GWMP. Responsibilities may be delegated as required.

Table 21: GWMP Responsibilities

No	Task	Responsibility	Timing
1	Ensure groundwater monitoring is undertaken in accordance with <b>Section 6.0</b> and the <b>WMProg</b>	Environmental Advisor	As required
2	Assess groundwater monitoring data against relevant trigger levels listed in <b>Section 4.0</b> .	Environmental Advisor	As required
3	Review GWMP in accordance with <b>Section 9.1.3</b> .	Environmental Advisor	Annually
4	Undertake internal bi-monthly groundwater reporting.	Environmental Advisor	Bimonthly
5	Notify government departments if an incident occurs in accordance with <b>Section 9.2.2</b> .	E&C Manager	As required
6	Submit updated GWMP to DPE.	E&C Manager	As required
7	Groundwater related complaints to be responded to in accordance with <b>Section 8.0</b> .	E&C Manager	As required
8	Annual Review to include groundwater monitoring results, complaints, mitigation measures undertaken and a review of the monitoring undertaken.	E&C Manager	Annually
9	Regulator review to be undertaken of the GWMP.	E&C Manager	As required
10	Prepare investigation reports and implementation of corrective actions in accordance with <b>Section 7.0</b>	E&C Manager	As required



### 11.0 References

- AGE (2019): Wambo Coal Mine Alluvial Drilling and Monitoring Bore Installation Report - Phase Two
- AGE (2018): Wambo Coal Mine Alluvial Drilling and Monitoring Bore Installation Report - Phase One
- AGE (2016) Report on United Wambo Open-Cut Coal Mine Project Groundwater Impact Assessment, Prepared for Umwelt Australia Pty Ltd, Project No. G1733 July 2016
- Development Consent (DA305-7-2003)
- Development Consent (DA177-8-2004)
- Wambo Development Project Environmental Impact Statement (EIS), July 2003
- Wambo Environment Protection Licence (529)
- Bore licences 20BL173032, 20BL173033, 20BL173034 and 20BL173035
- Bureau of Meteorology (2014) Atlas of Groundwater Dependent Ecosystems.
- Hunter Eco Pty Ltd (2019) South Bates Extension Underground Groundwater Dependent Ecosystems Vegetative Assessment. Report prepared for Wambo Coal Pty Ltd.
- Glen, R.A. and Beckett, J. (1993) Newcastle Coalfields Regional Geology 1:100,000 map, (Second Edition), NSW Department of Mineral Resources, Sydney.
- Groundwater Imaging Pty Ltd (2012) A Transient Electromagnetic Investigation of the Extent of the Wollombi Brook Alluvium at the Wambo Coal Mine Site.
- Hansen Bailey (2018). Independent Environmental Audit Report for Wambo Coal Pty Ltd, September 2018.
- Heritage Computing (2012) North Wambo Underground Mine Modification Environmental Assessment: Appendix B Groundwater Assessment.
- HLA-Envirosciences Pty Ltd (1999) Effect of Longwall Panel 9 Mining on Surface and Groundwater – Homestead Underground Mine Warkworth NSW.
- HydroSimulations (2014) North Wambo Underground Longwall 10A Modification Groundwater Assessment. Report prepared for Wambo Coal Pty Limited.
- HydroSimulations (2015a) Assessment of Groundwater Trends in GW08 and GW09.
   Report prepared for Wambo Coal Pty Ltd. Report No. HC2015/39.
- HydroSimulations (2015b) South Bates (Wambo Seam) Underground Mine Modification Groundwater Assessment. Report for Wambo Coal Pty Ltd. Report No. HC2015/026.
- HydroSimulations (2016a) South Wambo Underground Mine Modification
   Groundwater Assessment. Report for Wambo Coal Pty Ltd Report No..HS2016/01.
- HydroSimulations (2016b) Wambo Annual Review Groundwater Analysis. Report for Wambo Coal Pty Ltd. Report No. HS2016/26
- HydroSimulations (2017) South Bates Underground Extension Modification
   Groundwater Assessment. Report for Wambo Coal Pty Ltd Report No. HS2016/51.



- HydroSimulations (2018) Update on the Possibility of Mine Water Seepage to Wollombi Brook

  Report for Wambo Coal Pty Ltd. Report No. HS2018/10
- HydroSimulations (2019a) Wambo Annual Review Groundwater Analysis Report for Wambo Coal Pty Ltd. Report No. HS2019/13
- HydroSimulations (2019b) Groundwater Knowledge to inform GDE Study. Report for Wambo Coal Pty Ltd Report No. HS2018/50
- NUDLC (2020) Minimum Construction Requirements for Water Bores in Australia.
   National Uniform Drillers Licensing Committee, 4<sup>th</sup> Edition.
- SLR Consulting (2017) Wambo Drilling Program North Wambo Creek. Letter report prepared for Wambo Coal Pty Ltd. Ref 630.12300-L01-v0.1.docx
- SLR (2020a) SBE LW21-24 Groundwater Technical Review. Report for Wambo Coal Pty Ltd. Report No.665.10008.R02
- SLR (2020b) Wambo 2018 Annual Review: Groundwater. Report for Wambo Coal Pty Ltd. Report No 665.10008.00006-R01
- SLR (2020c) Glen Munro Seepage Investigation. Report for Wambo Coal Pty Ltd. Report No. 665.10008.00009-L01
- SLR Consulting (2020d) South Wambo Dam Recommissioning Groundwater Investigation Letter report prepared for Wambo Coal Ref. 665.10008.00014-L01v1.0\_SthWamboDamRecomissioning\_20201009.docxSLR (2021) Wambo 2020 Annual Review: Groundwater. Report for Wambo Coal Pty Ltd. Report No 665.10008.00006-R01
- SLR (2022a) Longwall 24-26 Modification Groundwater Assessment. Report for Wambo Coal Pty Ltd. Report No. 665.10008.00815-R01
- SLR Consulting (2022b) South Wambo Dam Recommissioning Baseline Groundwater Review Report prepared for Wambo. Ref: 665.10008.01615-R01 Version No: -v2.0
- SLR Consulting (2022c) Glen Munro Pit Seepage Validation Report prepared for Wambo Ref. 665.10008.01415-R01-v1.0 SLR (2023a) Wambo 2022 Annual Review: Groundwater. Report for Wambo Coal Pty Ltd. Report No. 665.10008.01815-R01-v2.0-20230329
- SLR (2023b) Longwalls 24-26 Extraction Plan Groundwater Assessment Review.
   Report for Wambo Coal Pty Ltd. Report No. 65.10008.01915-R01-v2.0-20230525
- Umwelt (2016) United Wambo Open Cut Coal Mine Project Environmental Impact Statement
- Worley Parsons (2014) OPSIM Water Balance Model Initial Investigations January 2014.

**APPENDIX A: Evidence of Consultation** 



### Department of Planning and Environment

Our ref: OUT23/10807

Mr Peter Jaeger

Esmail: pjaeger@peabodyenergy.com.

19/07/2023

Subject: Wambo Coal Mine - SBUEx Mine - Extraction Plan LW24-26 (DA305-7-2003-i-PA-72)

Dear Mr Jaeger

I refer to your request for advice sent on 5 June 2023 to the Department of Planning and Environment (DPE) Water about the above matter.

The Department of Planning and Environment- Water has reviewed the Extraction Plan and has provided recommendations in **Attachment A** to ensure appropriate water management.

Should you have any further queries in relation to this submission please do not hesitate to contact DPE Water Assessments at <a href="mailto:water.assessments@dpie.nsw.gov.au">water.assessments@dpie.nsw.gov.au</a>

Yours sincerely,

Rose-Anne Hawkeswood

A/Manager, Assessments, Knowledge Division Department of Planning and Environment: Water

### Attachment A

### Detailed advice to proponent regarding the Wambo SBUEx Mine -Extraction Plan LW24 -26

### 1.0 Water take and licensing

### 1.1 Recommendation - Prior to approval

The proponent should confirm if there will be any changes to water take based on the revised subsidence impact assessment.

### Explanation

Any instream cracking which causes a decrease in flow is classified as water take. Should there be an increase in water take the proponent needs to ensure this can be accounted for under their currently held entitlement otherwise an additional entitlement may be required.

### 1.2 Recommendation - Post approval

The proponent should update Table 6 of the Water Management Plan to include descriptions similar to those in Table 7. This will help confirm that licences are linked to the relevant works to account for take.

### Explanation

A summary of the currently held water access licences can be found in Tables 6 and 7 in the Water Management Plan (Section 2.5, pdf page 64). Table 6 does not include the description of where water is being taken from and this is requested to be updated.

### 2.0 Groundwater and Water Management Plans

### 2.1 Recommendation - Prior to approval

The proponent needs to update the Water Management Plan (WMP) and the Ground Water Management Plan (GWMP) to include:

- a. the results of the latest groundwater modelling assessment (SLR 2022) and the groundwater technical report prepared for the LW24-26 extraction plan (SLR 2023);
- b. the additional groundwater monitoring sites that were installed along the northern and western ends of LW24-26 (VWPs DDH1240, DDH1235, DDH1234) in 2022;
- c. a commitment and timeframe to install four new standpipe monitoring bores adjacent to Waterfall Creek at two paired locations upstream and downstream. The upstream location to be adjacent to the pond 100 m north of modified Longwall 24 and adjacent to the mapped potential GDE on Waterfall Creek (see proposed location on SLR 2023 Figure 4-1). The downstream location to be adjacent to surface water monitoring point SW39/WFC01. At each paired location a shallow bore screened in sediment and a deeper bore screened in rock is recommended, with installation of water level data loggers. Ponded water elevation monitoring and water quality sampling within Waterfall Creek in proximity to the bores is recommended;
- d. trigger levels for new vibrating wire piezometers (VWPs) DDH1240, DDH1235, DDH1234 (groundwater level triggers) and proposed Waterfall Creek bores (groundwater level and water quality triggers) to assess impacts to high potential GDEs along Waterfall Creek;
- e. an updated private registered bore monitoring program and reporting of groundwater monitoring results at targeted private bores such as GW078574 where predicted impacts may exceed 2 m drawdown (SLR 2022).

### Explanation

- a. <u>SLR 2022 and SLR 2023</u>: The results of the latest groundwater modelling assessment (SLR 2022) and the groundwater technical report prepared for the LW24-26 extraction plan (SLR 2023) need to be incorporated into the GWMP.
- b. New groundwater sites: Baseline data has not been included for the new groundwater monitoring sites installed along the northern and western ends of LW24-26 (VWPs DDH1240, DDH1235, DDH1234) in 2022. This data needs to be included in the GWMP to assess the impacts of Mod 19.
- c. Waterfall Creek monitoring sites: Additional monitoring bores adjacent to Waterfall Creek are required to assess the extent of alluvium/colluvium, groundwater levels and quality in this area. Ponded water elevation monitoring and water quality sampling within Waterfall Creek in proximity to the bores is recommended to assess surface water and groundwater connectivity and potential impacts on identified listed (EPBC Act) endangered ecological community GDEs along Waterfall Creek.
- d. Trigger levels for new VWPs and Waterfall Creek monitoring sites: Trigger levels are required to assess impacts to high potential GDEs along Waterfall Creek and to allow verification of groundwater modelling results in this area, in particular the modelled water table reported as greater than 20 m depth in the null scenario (SLR 2022).
- e. <u>Private bore monitoring program</u>: The current program is insufficient and requires updating post Mod 19 approval. Previous groundwater assessments for Wambo Coal predicted that some privately-owned bores may experience more than 2 m cumulative drawdown as a result of the approved operations (HydroSimulations, 2017a, 2019b and SLR, 2020).

Reporting of groundwater monitoring results at targeted private bores such as GW078574 where predicted impacts may exceed 2 m drawdown (SLR 2022) is required to assess actual cumulative impacts compared to predicted drawdown.

It is noted that the registered bores illustrated in the groundwater modelling impact assessment (SLR 2022) do not appear to correlate with the GWMP (2021).

Assessing the impact to groundwater users in the 2021 Annual Review by noting no complaints were received is not adequate.

### 3.0 Groundwater monitoring and compliance

### 3.1 Recommendation - Prior to approval

The 2022 Annual Review is required to be submitted to DPE Water in line with consent condition D10 and must include the outcome of further investigations of compliance issues referenced in the 2021 Annual Review and validation of the latest groundwater modelling results (SLR 2022).

### Explanation

The 2021 Annual Review, Section 5.5 of SLR Annual Groundwater Monitoring Report details the following groundwater compliance status and issues:

A greater than negligible change in groundwater levels - Compliant (subject to further investigations)

There is continued exceedance of the low groundwater level trigger at P16 in the Wollombi Brook alluvium/colluvium. However, the drawdown in P16 is consistent with predicted impacts for the South Wambo Boxcut (HydroSimulations, 2016b) and is not considered an exceedance of performance indicator. There has been a long-term exceedance of the low groundwater level trigger at GW15 with only partial recovery in 2021 suggesting ongoing impacts due to WCPL mining or possibly the approaching Warkworth Open Cut. However it is also likely that the low

level trigger is inappropriate and requires revision. Further investigation is recommended prior to a determination of compliance with the Performance Indicator'.

### A greater than negligible change in groundwater quality - Not Compliant (investigation ongoing)

'EC trigger exceedances were observed at P315 in 2021 (up to 1,275  $\mu$ S/cm vs a trigger level of 552  $\mu$ S/cm) and investigated with several recommendations being made for further investigations. The last reading at the end of 2021 was just above the trigger level'.

DPE Water request the 2022 Annual Review to review the outcome of further investigations outlined above.

### 3.2 Recommendation - Prior to approval

Clarify where flow meters are installed and monthly recording / review procedures for groundwater inflow assessment as part of the WMP and Annual Review process.

### Explanation

The locations of flow meters are not included in the WMP. Further assessment of the recording and review procedures for the groundwater take is recommended, particularly for the Lower Wollombi Brook Water Source where WAL 23897 reported groundwater take (70 ML) equal to the entitlement (70 shares) in the 2021 Annual Review.

### 3.3 Recommendation - Post approval

The proponent should install four standpipe monitoring bores adjacent to Waterfall Creek. These bores should record water level data for at least two months before the commencement of mining at LW24.

### Explanation

Collection of water level data from four new standpipe monitoring bores adjacent to Waterfall Creek at least two months prior to commencement of LW24 mining allows assessment of local groundwater conditions prior to additional mining impacts. The Mod 19 modelling results report the null scenario water table at a depth of 27 m in the Waterfall Creek GDE area. Collection of groundwater level data will allow verification of model results and assessment of predicted impacts to the GDE.

**End Attachment A** 



Ms Nicole Dobbins Senior Environmental Advisor Wambo Coal Pty Ltd PMB 1 Singleton NSW 2330

17/01/2022

Dear Ms Dobbins

### Wambo Mine (DA305-7-2003-i) Wambo Water Management EMPs 2021

I refer to the Wambo Water Management EMPs 2021 which were submitted in accordance with Condition B66 of Schedule 2 of the development consent for the Wambo Coal Mine (DA305-7-2003-i).

The Department has carefully reviewed the documents and is satisfied that they meet the requirements of the above condition.

Accordingly, the Secretary has approved the Wambo Water Management EMPs 2021 (Revision 4, dated December 2021). Please ensure that the approved plan is placed on the project website at the earliest convenience.

If you wish to discuss the matter further, please contact Sarah Clibborn on 02 8837 6095 or via email at sarah.clibborn@planning.nsw.gov.au.

Yours sincerely

Stephen O'Donoghue Director

Resource Assessments
As nominee of the Secretary

### **Comments received from DPIE 18 November 2021 and WCPL Responses**

Comment	WCPL Response
It is noted in section 1.4 of the GMP it refers to version 2	Changes made to Versions 3 and 4 of the GWMP have
being reviewed by suitably experienced and qualified	been reviewed by Mr Skorulis. Section 1.4 of this GWMP
person Claire Stephenson, however this is version 3 of the	has been updated accordingly.
plan. As Adam Skorulis has now been endorsed, please	
clarify whether version 3 has been reviewed by Mr	
Skorulis and update the GWMP accordingly.	
Vibrating wire piezometer (VWP) P322 was	Taken out by open cut operations
decommissioned in May 2021. As this was the only	
VWP in the area please clarify whether VWP P322 has	A new bore has been installed adjacent to the Hunter Pit
been replaced with another monitoring	TSF to monitor water quality and hydraulic gradient serves
location nearby. If this VWP will not be replaced, please	as temporary replacement (HPTD1).
clarify why and provide further information regarding	
groundwater data capture in the immediate area.	Plan to install/ replace with another bore once the
	dumping of the spoil is complete in 2024 to enable continued monitoring.
In Section 4.1 and 4.2 of the GMP, Bore P202 and P206	P202 and P206 remain part of the groundwater
have been removed from Table 11 and Table 13, however	monitoring program ( <b>Table 7</b> ). Table 11 and Table 13
they are still referred to in the text. Please confirm	provide trigger values for shallow alluvial bores however
whether these bore monitoring locations are still	as P202 and P206 are classified as Permian bores they
operational and update the text and table accordingly.	have been removed from these tables.



Mr Peter Jaeger Environment & Community Manager Wambo Coal Pty Ltd PMB 1 Singleton NSW 2330

18/11/2021

Dear Mr Jaeger

## Wambo Coal Mine (DA 305-7-2003) Groundwater Management Plan – Request for Additional Information

I refer to the updated Wambo Groundwater Management Plan (GMP) which was submitted in accordance with Condition B66 of Schedule 2 of the development consent for the Wambo Coal Mine (DA 305-7-2003). After careful consideration, the Department is requesting that you provide additional information.

You are requested to submit a revised document that addresses the following:

- It is noted that in Section 1.4 of the GMP it refers to version 2 being reviewed by a suitably
  experienced and qualified person, Claire Stephenson, however this is version 3 of the plan. As
  Adam Skorulis has now been endorsed as a suitably experienced and qualified person, please
  clarify whether version 3 has been reviewed by Adam Skorulis and update the GMP accordingly;
- Vibrating wire piezometer (VWP) P322 was decommissioned in May 2021. As this was the only
  WWP in the area please clarify whether WWP P322 has been replaced with another monitoring
  location nearby. If this VWP will not be replaced, please clarify why and provide further
  information regarding groundwater data capture in the immediate area.
- In Section 4.1 and 4.2 of the GMP, Bore P202 and P206 have been removed from Table 11 and Table 13, however they are still referred to in the text. Please confirm whether these bore monitoring locations are still operational and update the text and table accordingly.

If you wish to discuss the matter further, please contact Sarah Clibborn on 02 8837 6095 or via email at <a href="mailto:sarah.clibborn@planning.nsw.gov.au">sarah.clibborn@planning.nsw.gov.au</a>.

Yours sincerely

Joe Fittell Team Leader

Resource Assessments



20 May 2021

WAMBO COAL PTY LTD ABN: 13 000 668 057

100 Melbourne Street South Brisbane Qld 4101

PMB 1 Singleton NSW 2330 Australia Tel + 61 (0) 2 6570 2200 Fax + 61 (0) 2 6570 2290

Department of Planning, Industry and Environment GPO Box 39 SYDNEY NSW 2001

Attention: Lauren Evans, A/Director, Resource Assessments

Sarah Clibborn, Senior Environmental Assessment Officer

Dear Lauren and Sarah

RE: WAMBO UNDERGROUND COAL MINE (DA305-7-2003-i) EXTRACTION PLAN FOR LONGWALLS 21-24

Thank you for providing a copy of the correspondence from the Department of Planning, Industry and Environment – Water (DPIE-Water) to DPIE dated 15 April 2021 (Ref: DOC21/78894).

Please find enclosed Wambo Coal Pty Limited's (WCPL's) responses to the comments made on the Longwalls 21-24 Extraction Plan. WCPL does not consider that any amendments to the Extraction Plan are required based on the comments provided by DPIE-Water to date.

### Comment 1

The proponent should prepare a comprehensive program that details how incidental take of water from South Wambo Creek and North Wambo Creek is to be measured and accounted for against the licences held by WCPL. The procedure should draw upon measured surface water stream gauge data, shallow aquifer groundwater monitoring data, catchment run-off balance for both systems and the site water balance.

WCPL has previously responded to this comment (or similar) as part of the Responses to Submissions for Modification 17 (South Bates Extension Underground Mine) (September 2017) and more recently in response to comments received from the Natural Resources Access Regulator on the North Wambo Creek Groundwater Dependent Ecosystem Study (January 2020).

WCPL has an obligation under the *Water Management Act 2000* and its Development Consent (DA 305-7-2003) to hold sufficient water licences.

Based on groundwater modelling, WCPL holds sufficient aquifer access licence shares to account for its predicted take from alluvial aquifers.

WCPL's licence (70 share components) comprises less than 2% of the total available shares in aquifer access licences in the Lower Wollombi Brook Water Source (3,720 shares) (DPI Water, 2017). In the event that future reviews identify the need for further groundwater entitlements, it is anticipated that WCPL could purchase additional entitlements on the open market.

Any measured loss of surface flow in North Wambo Creek would be licensed using WCPL's unregulated river access licence in the Lower Wollombi Brook Water Source (WAL 18437) which has 350 shares. WCPL would make any necessary adjustments to its pumping from Wollombi Brook and/or the scale of mining operations so that there would be sufficient licence entitlement.

In addition to the above, WCPL notes that South Wambo Creek (also known as Wambo Creek) is well removed from the area associated with the Longwalls 21-24 Extraction Plan (approximately 5 km away at its closest point) and is not considered to be relevant to this Extraction Plan.

### Comment 2

Clarify and detail the total take of groundwater by all mining operations, including the proposed LW21 – LW24, from the Lower Wollombi Brook Water Source against the current licence holding from the Lower Wollombi Brook Water Source

The South Bates Extension Longwalls 21-24 Groundwater Technical Review (SLR, 2020) concluded that mining of Longwalls 21 to 24 will induce up to 0.10 ML/day of additional interception of groundwater compared to the current mining (i.e. Longwalls 17 to 20) at the South Bates Extension Underground Mine. SLR (2020) also concluded that there is no predicted additional take from highly productive alluvium associated with the Wollombi Brook and Hunter River as a result of extraction of Longwalls 21 to 24.

SLR (2020) also reviewed the potential for baseflow loss from the North Wambo Creek and concluded that there was a maximum predicted additional seepage from the creek to the underlying strata of up to 0.1 ML/day for approved operations. This is consistent with the predictions for the approved South Bates Extension Underground Mine (HydroSimulations, 2017). SLR (2020) concluded that there was negligible contribution to this seepage due to Longwalls 21 to 24.

The total take of groundwater and surface water for the site is reported annually in WCPL's Annual Review in accordance with Conditions B53 and D10 of the Development Consent (DA 305-7-2003). This has most recently been reported in WCPL's 2020 Annual Review, which is currently with DPIE for review. Active water take is measured through flow metres and passive take (e.g. seepage) is obtained from the predictions in the groundwater model.

During the 1 July 2019 to 30 June 2020 water year, WCPL extracted a total of 302.8 ML of water from Wollombi Brook (under Water Access Licence [WAL] 929) and 70 ML of groundwater from Wollombi Brook alluvials (under WAL 23897). All water take during the 2019-2020 water year was less than the allowable limits under the relevant WALs.

### Comment 3

Undertake investigations to characterise and benchmark the alluvial aquifer that supports EEC GDEs along North Wambo Creek to the satisfaction of DPIE-Water. This should include low impact piezometers constructed within the channel of North Wambo Creek

Since December 2017, three separate investigative drilling programs have been undertaken in the North Wambo Creek alluvium, providing baseline data and an increased understanding of the groundwater conditions within the North Wambo Creek alluvium that will be undermined by South Bates Extension Underground Mine longwalls.

These studies completed 33 investigative drill holes, of which, 13 have been converted in to alluvial (11) and weathered Permian (2) monitoring bores. A paired monitoring site has also been installed near to the River Oak vegetation community identified as a likely GDE, to target both alluvial and weathered Permian strata (GW36a and GW36b). Continuous groundwater level loggers have recently been installed at two (2) sites to capture changes in groundwater level within the North Wambo Creek alluvium associated with intense weather events and periods of flow in North Wambo Creek. The new holes complement the historically monitored sites. The monitoring and investigative sites are shown in Enclosure 1.

Monitoring of the GDE commenced in 2019 as a component of the Annual Flora and Fauna Monitoring Program (as outlined in the approved Wambo Biodiversity Management Plan).

In accordance with Condition B64 of DA 305-7-2003, WCPL completed a Groundwater Dependent Ecosystem (GDE) Study for the South Bates Extension Area, including the area along North Wambo Creek. A copy of the GDE Study was provided to DPIE, DPIE-Water and the Natural Resources Access Regulator (NRAR) on 11 April 2019. WCPL received comments from NRAR on 20 November 2019 and provided a response addressing these comments on 15 January 2020. No comments on the GDE Study were received from DPIE-Water. On 5 February 2020, WCPL received correspondence from DPIE advising that they were satisfied with the GDE Study.

As noted in the approved Wambo Groundwater Management Plan, the GDE Study concluded:

- the riparian vegetation along North Wambo Creek does not meet the definition of a threatened ecological community under the *Biodiversity* Conservation Act 2016;
- the quality of the riparian community was moderate to poor primarily as a consequence of historic clearing and ongoing grazing;
- at the time of the study the alluvium in the vicinity of the North Wambo Creek riparian vegetation was unsaturated, but further monitoring identified periods of saturation following peak rainfall events (i.e. February-June 2020);
- South Bates Extension is unlikely to reduce the long-term ability for the River Oak vegetation community to temporarily access groundwater; and
- there is unlikely to be a long-term detrimental effect on the River Oak along North Wambo Creek.

### Comment 4

Remediate or replace any compromised / subsidence or otherwise impacted monitoring bores along the North Wambo Creek to maintain a long-term monitoring network.

In accordance with the approved Groundwater Management Plan, WCPL regularly reviews and maintains its monitoring network to ensure accurate and appropriate data are readily available.

Recently, GW08.2, GW09.2 and GW10.2 were installed within unconsolidated strata near North Wambo Creek to serve as replacement bores to GW08 and GW09. Trigger levels for these bores will be established following the collection of baseline data and based on predicted drawdown from the revised groundwater model. In addition, monitoring bores P114 and P116 were removed from the monitoring network as they were constructed across both alluvial and Permian strata, inconsistent with the *Minimum Construction Requirements for Water Bores in Australia* (NUDLC 2012). P114 and P116 were replaced by the nested standpipe monitoring location P316, which has an alluvial, weathered rock and overburden standpipe and is located between South Wambo Dam and Wambo Creek.

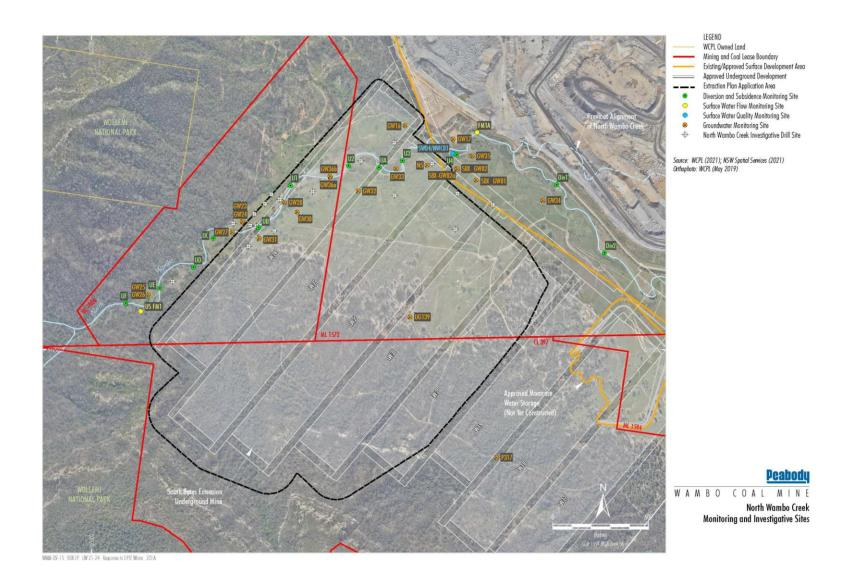
If you have any queries or wish to discuss this matter further, please do not hesitate to contact me on (02) 6570 2209.

Yours faithfully

5

Nicole Dobbins Senior Environmental Advisor WAMBO COAL PTY LIMITED Enclosure 1

North Wambo Creek Monitoring and Investigative Sites





Nicole Dobbins Senior Environmental Advisor Wambo Coal Pty Ltd PMB 1 Singleton NSW 2330

23 April 2021

Dear Ms Dobbins

### Wambo Underground Coal Mine (DA 305-7-2003-i) Extraction Plan for Longwalls 21 to 24

I refer to the Extraction Plan (EP) for Longwalls 21 to 24 which was approved by the Department on 1 April 2021.

The Department previously indicated that it was awaiting advice on the EP from DPIE Water, and this advice would be forwarded to you upon receipt. The advice from DPIE Water has now been received and is attached for your consideration.

The Department requests that you respond to the matters raised by DPIE Water, and advise of any amendments to the approved EP which may be required, by 21 May 2021.

If you wish to discuss the matter further, please contact Sarah Clibborn on 8837 6095 or via email at sarah.clibborn@planning.nsw.gov.au.

Yours sincerely

Lauren Evans A/Director

Resource Assessments

Attachment: DPIE Water advice on Wambo Extraction Plan for Longwalls 21 to 24.



Contact: Jane Curran

Email: jane.curran@nrar.nsw.gov.au

To: Department of Planning, Industry and Environment

Emailed: Sarah.Clibborn@planning.nsw.gov.au Our ref: DOC21/78894, V15/3875-

4#49 Your ref: PAE-8713273

Dear Sir/Madam.

15 April 2021

### Re: Request for Advice-Wambo Mine - Extraction Plan LW 21-24 (PAE-8713273)

Thank you for giving the Department of Planning, Industry and Environment – Water (DPIE-Water) the opportunity to review the above mentioned plan. The request to review this plan was withdrawn via the Major Projects Portal on 29 March 2021. Despite this, the following comments have been provided on the project as the review had already started prior to the request for advice withdrawal.

DPIE-Water has the following comments:

### Prior to approval

- 1 The proponent should prepare a comprehensive program that details how incidental take of water from South Wambo Creek and North Wambo Creek is to be measured and accounted for against the licences held by WCPL. The procedure should draw upon measured surface water stream gauge data, shallow aquifer groundwater monitoring data, catchment run-off balance for both systems and the site water balance.
- 2 Clarify and detail the total take of groundwater by all mining operations, including the proposed LW21 – LW24, from the Lower Wollombi Brook Water Source against the current licence holding from the Lower Wollombi Brook Water Source.

### Not required prior to approval

- 3 Undertake investigations to characterise and benchmark the alluvial aquifer that supports EEC GDEs along North Wambo Creek to the satisfaction of DPIE-Water. This should include low impact piezometers constructed within the channel of North Wambo Creek
- 4 Remediate or replace any compromised / subsidence or otherwise impacted monitoring bores along the North Wambo Creek to maintain a long-term monitoring network.

Should you have any further queries in relation to this submission please do not hesitate to contact the Natural Resources Access Regulator's Service Support Team at <a href="mailto:nrar.servicedesk@dpie.nsw.gov.au">nrar.servicedesk@dpie.nsw.gov.au</a>, who will forward your request to DPIE-Water.

Level 11 Macquarie Tower, 10 Valentine Ave, Parramatta NSW 2150 | Locked Bag 5123 Parramatta NSW 2124 e: nrar.servicedesk@dpie.nsw.gov.au | <a href="https://www.industry.nsw.gov.au">https://www.industry.nsw.gov.au</a>

2

Yours sincerely

alonlollar

Alison Collaros

Licensing and Approvals Manager (East) Natural Resources Access Regulator Department of Planning, Industry and Environment

Wambo Groundwater Management Plan WA-ENV-MNP-509.1 Version: 6



Nicole Dobbins Senior Environmental Advisor Wambo Coal Mine PMB 1 Singleton NSW 2330

20/11/2020

Dear Ms Dobbins

## Wambo Coal Mine (DA 305-7-2003-i) Water Management Plan

I refer to the Wambo Water Management Plan (WMP), submitted in accordance with condition B66 of the approval for the Wambo Coal Mine (DA 305-7-2003-i). I understand that revisions to the WMP are required prior to Phase 2 of operations between the Wambo Coal Mine and United Wambo Joint Venture, which are scheduled to start on 1 December 2020.

I note that the WMP includes the following sub - plans:

- · Site Water Balance:
- Salt Balance:
- · Erosion and Sediment Control Plan;
- Surface Water Management Plan (including the North Wambo Creek Diversion Management Plan);
- Groundwater Management Plan; and
- · Water Monitoring Plan.

The Department notes that the Site Water Balance, Salt Balance and Water Monitoring Program cover both the Wambo Coal Mine and United Wambo Joint Venture operations.

The Department has carefully reviewed the WMP and is satisfied that it adequately addresses the relevant requirements of the approval. Accordingly, the Planning Secretary has approved the WMP (Revision 2, November 2020) for Phase 2 of the operations. Please continue to operate in accordance with the previously approved WMP until Phase 2 commences.

Please also ensure that the approved plan is placed on the project website at the earliest convenience. If you wish to discuss the matter further, please contact Melanie Hollis on 8217 2043.

Yours sincerely

Matthew Sprott

Director

Resource Assessments (Coal & Quarries)

as nominee of the Planning Secretary

4 Parramatta Square, 12 Darcy Street, Parramatta 2150 | dpie.nsw.gov.au | 1



Nicole Dobbins Senior Environmental Advisor Wambo Coal Pty Ltd PMB 1 Singleton NSW 2330

28/05/2020

Dear Ms Dobbins

## Wambo Coal Mine (DA 305-7-2003) Approval of Experts

I refer to your correspondence of 23 April, requesting the Secretary's approval of suitably qualified persons to prepare the following environmental management plans for the Wambo Coal Mine (DA 305-7-2003):

- · Air Quality and Greenhouse Gas Management Plan, required by condition B46; and
- Groundwater Management Plan required by condition B66(v).

The Department has reviewed the nominations and information you have provided and is satisfied that the following experts are suitably qualified and experienced:

- · Shane Lakmaker (Jacobs) Air Quality; and
- Claire Stephenson (SLR Consulting) Groundwater.

I note that the Department recently approved the following experts to prepare the Wambo Extraction Plan for Longwalls 21 – 22:

- Dr Noel Merrick, (SLR Consulting) Groundwater;
- Mr Rohan Lucas, (Alluvium) Surface water;
- Mr Peter Kuskie, (South East Archaeology) Aboriginal Cultural heritage; and
- Mr Martin Sullivan, (Eco Logical Australia) Biodiversity.

The Department is satisfied that these experts are also suitably qualified and experienced to assist in the preparation of site environmental management plans in their field of expertise.

If you wish to discuss the matter further, please contact Melanie Hollis on 8217 2043.

Yours sincerely

Matthew Sprott Director

Resource Assessments (Coal & Quarries)

as nominee of the Secretary



Mr Peter Jaeger Environment and Community Manager Wambo Coal Pty Limited PMB 1 Singleton NSW 2330

28/02/2020

Dear Mr Jaeger

### Wambo Coal Project (DA 305-7-2003) Endorsement of Experts

I refer to your letter dated 11 February 2020, requesting the Secretary's approval of suitably qualified persons to prepare the Extraction Plan for Longwalls 21 to 24 for the Wambo Coal Project (DA 305-7-2003).

The Department has reviewed the nominations and information you have provided and is satisfied that these experts are suitably qualified and experienced. Consequently, I can advise that the Secretary approves the appointment of the following experts to prepare the Extraction Plan for Longwalls 21 to 24:

- Mr Joshua Hunt (Resource Strategies) Extraction Plan preparation;
- Mr James Barbato (Mine Subsidence Engineering Consultants) Subsidence;
- Mr Rohan Lucas (Alluvium) Surface Water;
- Dr Noel Merrick (SLR Consulting) Groundwater;
- Mr Martin Sullivan (Eco Logical Australia) Biodiversity; and
- Mr Peter Kuskie (South East Archaeology) Aboriginal cultural heritage.

In relation the upcoming revisions of complex-wide management plans, to align with the commencement of United Wambo Phase 2, it is recommended that the Department's Water Group is consulted on this approach.

If you wish to discuss the matter further, please contact Melanie Hollis on 8217 2043.

Yours sincerely

Matthew Sprott A/Director

Resource Assessments (Coal & Quarries)

as nominee of the Planning Secretary

4 Parramatta Square, 12 Darcy Street, Parramatta 2150 | dpie.nsw.gov.au | 1



Planning and Assessment Energy and Resource Assessments Contact: Melanie Hollis

Phone: 8217 2043

Email: melanie.hollis@planning.nsw.gov.au

Ms Nicole Dobbins Senior Environmental Advisor Wambo Coal Pty Ltd PMB 1 Singleton, NSW 2330

Dear Ms Dobbins

### Wambo Coal Mine (DA 305-7-2003) Groundwater Dependent Ecosystem Study

I refer to your recent correspondence submitting the revised Groundwater Dependent Ecosystem Study (Study), in accordance with condition B64 of Schedule 2 of the Wambo Coal Mine development consent (DA 305-7-2003).

The Department has reviewed the revised Study and considers that it adequately addresses the requirements of DA 305-7-2003. Consequently, the Secretary approves this Study.

If you have any questions in relation to the above matters, please contact Melanie Hollis on 8217 2043.

25-1-26

Matthew Sprott

Director

Resource Assessments as nominee of the Secretary

# Summary of Historic Stakeholder Consultation i.e. for WCPL's Groundwater Monitoring Program (versions 8 to 12)

(10101010010010)		
GWMP Version	Consultation	
8	<ul> <li>Version 8 provided to DPI Water, Resource Regulator (formerly DRE), EPA and DPIE as part of an Extraction Plan submission in October 2015.</li> <li>Comments were received from DPIE in October 2015.</li> <li>Comments were received from DPI Water in November 2015.</li> </ul>	
9	<ul> <li>Version 9 provided to DPI Water, DRE, EPA and DPIE as part of an Extraction Plan submission in October 2015.</li> <li>Comments received from DPIE in October 2015 and DPI Water in November 2015.</li> <li>Version 9 was approved by DPIE in November 2015.</li> </ul>	
10	<ul> <li>Version 10 was provided to DPI Water and EPA in December 2016 for consultation.</li> <li>Version 10 was provided to DPI Water, Resource Regulator, EPA and DPIE as part of an Extraction Plan submission in January 2017.</li> <li>Comments were received from DPIE in May 2017 and July 2017.</li> <li>No comments were received from DPIE Water, Resource Regulator or EPA.</li> </ul>	
11	<ul> <li>Version 11 was submitted to DPIE for approval as a component of the Extraction Plan for South Bates Underground LW11-16.</li> <li>DPIE Water provided comments in correspondence dated 17 December 2017.</li> <li>In providing advice on MOD 17 to DA 305-7-2003, the Independent Expert Scientific Committee (IESC) made comments in correspondence dated 31 July 2017.</li> </ul>	
12	<ul> <li>Version 12 of the GWMP, which addressed IESC and DPIE comments following MOD17 approval and included a Summary of Commitments, was submitted to DPIE for approval in March 2018, as a component of the Extraction Plan for South Bates Underground Extension LW17-20.</li> <li>Version 12 was approved on 4 June 2019.</li> </ul>	

## Consultation for this GWMP (for Phase 2 Activities at the Wambo Coal Mine)

Stakeholder	Consultation
DPIE	Copy of draft Version 1, prepared for the commencement of Phase 2 activities at the Wambo Coal Mine provided 26 August 2020 via the DPIE - Major Projects Planning Portal. Minor comments received 18 November 2020 which have been addressed in Version 2.
EPA	Copy of draft Version 1, prepared for the commencement of Phase 2 activities at the Wambo Coal Mine provided to the EPA 26 August 2020 via the DPIE - Major Projects Planning Portal. The EPA provided correspondence dated 4 September 2020 advising that it is not the role of the EPA to review management plans. No further comments received.
DPIE Water	Copy of draft Version 1, prepared for the commencement of Phase 2 activities at the Wambo Coal Mine provided to the DPIE Water via the DPIE - Major Projects Planning Portal 26 August 2020. DPIE requested the WMP be sent directly to <a href="mailto:nrar.servicedesk.@industry.com.au">nrar.servicedesk.@industry.com.au</a> . A copy of the WMP was sent to NRAR 31 August 2020. No comments have been received.



DOC20/707501-2

Wambo Coal Pty Ltd 134 Jerrys Plains Road WARWORTH NSW 2330

Returned via the Major Projects Portal

4 September 2020

Dear Sir/Madam

### Wambo Open Cut Coal Mine Draft Water Management Plan (DA305-7-2003-i-PA-26)

Reference is made to your request on 28 August 2020 via the Department of Planning, Industry and Environment's major projects portal requesting the Environment Protection Authority (EPA) to review and comment on the draft Wambo Coal Mine Water Management Plan (WMP), Doc No. WA-ENV-MNP-509 incorporating Site Water Balance, Wambo erosion and sediment control plan, surface water management plan and groundwater management plan.

The EPA encourages the development of such plans to ensure that licensees have determined how they will meet their statutory obligations and designated environmental objectives.

Being a regulatory authority, the EPA's role is to set environmental management objectives rather than being directly involved in the development of strategies to achieve those objectives. Accordingly, the EPA has not reviewed this management plan.

If you have any questions about this matter, please contact Jenny Lange on 02 4908 6891 or by email to <a href="mailto:hunter.region@epa.nsw.gov.au">hunter.region@epa.nsw.gov.au</a>

Yours sincerely

JOCK DUNCAN Acting Unit Head

Regulatory Operations Regional North

**Phone** 131 555 **Phone** 02 9995 5555 (from outside NSW) TTY 133 677, then ask for 131 155

Locked Bag 5022 PARRAMATTA NSW 2124 4 Parramatta Square 12 Darcy Street PARRAMATTA NSW 2150

info@epa.nsw.gov.au www.epa.nsw.gov.au ABN 43 692 285 758

APPENDIX R.	GWMP	Summary	of (	Commitm	nante

### **Groundwater Management Plan (GWMP) Version 3 - Summary of Commitments**

Note: The list of commitments in this appendix is in addition to those explicitly required by Development Consent conditions.

GWMP Section	Commitment	Timing
3.5	The site water balance will be recalculated on an annual basis and reported in the Annual Review.	Annually
3.6 and 5.3	Periodic re-calibration of the hydrogeological model, based on observed piezometric heads and groundwater inflow data.	As required
4.0	Triggers will be used to determine if the groundwater impact investigation procedure or Trigger Action Response Plan (TARP) in <b>Section 7.0</b> should be initiated.	Ongoing
4.1.1	Establish trigger levels for replacement bores (for GW08 and GW09) following the collection of baseline data and based on predicted drawdown	Once sufficient data is available
4.1.1 and 4.2	Review monitoring data annually at bores GW16 and GW17.	Annually
4.1.2	Initiate further investigation of the Permian monitoring bores if:  • An adjacent landholder complains about declining groundwater levels in their bore; or	As required
	Higher than predicted inflows are recorded; or	
	The groundwater drawdown is greater than predicted.	
	(Note - specific groundwater trigger values have not been established for the Permian monitoring bores).	
	Groundwater monitoring data from the Permian monitoring bores will be assessed and reviewed as part of the Annual Review.	Annually
4.3	Report on progress against the performance indicators in <b>Table 13</b> in the Annual Review.	Annually
	In the event that a complaint is received relating to groundwater, it will be handled in accordance with the complaint's management protocol (Section 8.0).	As required
4.4	Report on progress against the performance indicators in <b>Tables 14</b> and <b>15</b> in the Annual Review.	Annually
5.1 and 5.2	Use actual monitoring data in the annual Site Water Balance and groundwater model validation.	As required
5.3	Organise an independent review of the model every 3 years.	3 yearly
5.4	Decommissioning of monitoring bores will be undertaken in accordance with NUDLC (2020) requirements.	As required
5.5	Permanently seal all exploration drill holes not required for monitoring purposes.	As required
5.6	Generic training on the aspects of the GWMP will be provided to all employees and contractors through the WCPL Site Induction process.	Ongoing
	Selected site personnel whose duties directly involve the management of water at Wambo will undertake specific training with respect to site Operational Procedures which incorporate water management measures.	As required
5.7	Audits (both internal and external) will be undertaken to assess the effectiveness of environmental controls, compliance with this GWMP, consent conditions, and other relevant approvals, licenses, and guidelines. Audit requirements are detailed in the <b>EMS</b> .	As per <b>EMS</b>

GWMP Section	Commitment	Timing
6.0	Data collected will:	As required
	<ul> <li>Enable verification and refinement (where necessary) of the hydrogeological model developed for Wambo (Section 5.3);</li> </ul>	
	<ul> <li>Be used in the continued development of groundwater investigation triggers (Section 4.0); and</li> </ul>	
	Provide input to annual reviews of groundwater monitoring data (Section 9.1.1).	
6.1.1	Install additional monitoring bores so that at least two years of monitoring data is collected prior to undermining.	2 years prior to mining
	Construct all new monitoring bores in accordance with the Minimum Construction Requirements for Water Bores in Australia -Fourth Edition (NUDLC, 2020).	As required
	Bi-monthly monitoring of groundwater levels, pH and EC will be undertaken at all standpipe bores in the groundwater monitoring program.	Bi-monthly
	Comprehensive analysis of major ions will occur at each standpipe bore annually.	Annually
	VWPs, which continuously record groundwater levels, are downloaded quarterly.	Quarterly
6.1.2	Dewatering volumes and underground water levels will be recorded.	As required (during pumping)
	Data collected from the underground dewatering volumes will be incorporated into the site water balance on an annual basis	Annually
	Where the annual assessment for mine inflows to the South Bates Underground Mine exceeds the peak estimate predicted by HydroSimulations (2017) (316 ML/year) by 50% or more (that is more than 474 ML/year), WCPL will:	Annually
	<ul> <li>Investigate if there is a change in the predicted take of water from the Lower Wollombi Brook Water Source from mining related activities;</li> </ul>	
	<ul> <li>Where there is an increased take from the Lower Wollombi Brook Water Source, investigate any influence on a low flow cease to pump criteria specified in the HUA WSP;</li> </ul>	
	Define the mine inflow volume value triggering this response procedure; and	
	Submit a report summarising the assessment to DPE Water.	
	Notify DPE Water as soon as practicable on becoming aware of any take of water in excess of the licensed entitlement.	As required
	Investigate an unexpected increase in water make or change in water quality of mine water storages.	As required
6.1.3	WCPL will monitor existing groundwater monitoring bore P206, newly installed nested standpipe P316 (a,b,c) and surface water quality of any water stored in the dam.	Bi-monthly and annually
	South Wambo Dam will only be recommissioned after further geotechnical assessment, structural repairs and following relevant consultation NSW DSC and NSW DPE Resources Regulator.	If required
6.1.4	Develop a program to investigate and monitor potential water loss from the Montrose Dam prior to construction.	Prior to construction
7.3	Following the receipt of groundwater monitoring results, a data review will be undertaken.	On receipt of results

WMP Section	Commitment	Timing
	In the event that a trigger level is exceeded, or a complaint is received in relation to loss of groundwater supply, an investigation will be undertaken as soon as possible. The investigation will include a detailed review of monitoring data trends and climatic information along with operational activities and surrounding land uses, to determine if the impact on groundwater is a result of Wambo's activities.	As required
	If the investigation identifies actual groundwater impacts and attributes those impacts to Wambo's activities, WCPL will implement the adaptive management process in <b>Section 7.1</b> . Appropriate remediation measures will be developed and implemented in consultation with relevant government agencies and affected landowners, as required.	As required
	The outcomes of this process will be reported in the Annual Review.	Annually
	WCPL will notify and report to DPE and any other relevant government departments in accordance with Section 9.2.2.	As required
7.3	WCPL will respond to identified groundwater impacts in accordance with the procedures and TARPs and processes described in Section 7.3.	As per TARPs
7.4	<ul> <li>In the event that WCPL identifies a failure to comply with a statutory requirement, WCPL will:</li> <li>Undertake an investigation into the failure;</li> <li>Identify suitable strategies or actions to be implemented to address the failure (and avoid a recurrence of the failure); and</li> </ul>	As required
	<ul> <li>Report the non-compliance in accordance with the requirements of the development consents.</li> </ul>	
8.0	All groundwater related community complaints will be recorded within the Community Complaints Register.	As received
0.0	The Monthly Environment Monitoring Report will include details of all community complaints.	Monthly
9.1.1	Review Wambo's performance against management measures outlined in the GWMP as part of the Annual Review.	Annually
9.1.2	Every year the site water balance, surface water take and groundwater model will be validated by comparing predicted results to monitoring results collected over the life of the development. This will be undertaken as part of the Annual Review process.	Annually
	Every five years the validity of the model predictions will be assessed and if the data indicates significant divergence from the model predictions, an updated groundwater model will be constructed for simulation of mining.	5 yearly
9.1.3	Review and, if necessary, revise the GWMP with any review of the WMP. Resubmit to DPE as required.	As required
9.2.1	Report any significant findings regarding the implementation of this GWMP in the WCPL Annual Review.	Annually
	Report details of any incidents or non-compliances relating to groundwater in the WCPL Annual Review.	Annually
	Report on water extracted or discharged from the site each year (direct and indirect) in the Annual Review, including water taken under each water licence.	Annually
	Yearly reporting of the water level and quality results from the monitoring network will be included in the Annual Review. An experienced hydrogeologist will review measured water levels and determine when water levels deviate significantly from that predicted by the groundwater model and determine the reason for this deviation. The review will consider the impact of mining, and other factors that could result in declining water levels including climatic conditions, rainfall recharge and pumping from private (and mine owned) bores.	Annually
	The Annual Review will also identify if any additional monitoring sites are required, or if optimisation of the existing monitoring sites, frequency of sampling and analytical suites should be undertaken.	Annually
9.2.2	Report incidents as per the <b>WMP</b> .	As required