WAMBO COAL PTY LIMITED



SOUTH BATES EXTENSION UNDERGROUND MINE

EXTRACTION PLAN LONGWALLS 21 TO 24

MAIN DOCUMENT



WAMBO COAL PTY LIMITED SOUTH BATES EXTENSION UNDERGROUND MINE

EXTRACTION PLAN LONGWALLS 21 - 24



PREPARED BY WAMBO COAL PTY LIMITED AND RESOURCE STRATEGIES PTY LTD

> December 2022 Project No. WAM-09-15 Document No. 1160498

DOCUMENT CONTROL

Applicant	Wambo Coal Pty Limited		
Mine	Wambo Coal Mine – South Bates Extension Underground Mine		
Document No.	EP 21-24		
Title	Extraction Plan for South Bates Extension Underground Mine Longwalls 21 to 24		
General Description	Management of potential subsidence effects, subsidence impacts and environmental consequences from mining of Longwalls 21 to 24 at the South Bates Extension Underground Mine		
Key Support Documents	Wambo Coal Environmental Management System		
	Wambo Coal Health and Safety Management System		
Development Consent	DA 305-7-2003 (as modified)		
Mining Leases	CL 397, ML 1594, ML 1572, ML 1806		

Revisions

Rev No	Date	Description	Ву	Checked
А	July 2020	Final for Submission	WCPL and Resource Strategies	-
В	January 2021	Changes to mining schedule and inclusion of revised management plans	WCPL	-
С	April 2021	Approved version incorporating administrative amendments to address DPIE comments	WCPL	-
D	January 2022	Updated to include approved shortening of Longwalls 22, 23 and 24	WCPL and Resource Strategies	-
E	December 2022	Updated to include approved extension of Longwall 23	WCPL and Resource Strategies	-

Approvals

	Name	Position	Signed	Date
Originator	P. Jaeger	Environment and Community Manager		
Checked	T. Chisholm	Technical Services Superintendent		
Confirmed	P. Jandzio	Mining Engineering Manager (Underground Mine Manager)		

The nominated Coordinator for this document is	Environment and Community Manager
--	-----------------------------------

EP LW21-24

OVERVIEW AND SUMMARY OF COMMITMENTS

This document is an Extraction Plan that outlines the proposed management, mitigation, monitoring and reporting of potential subsidence impacts and environmental consequences from the secondary extraction of Longwalls 21 to 24 at the South Bates Extension Underground Mine.

The table on page iii summarises the key monitoring, management and reporting commitments in this Extraction Plan.

Wambo Coal Pty Limited (WCPL) commits to updating the Inrush Management Plan (as part of the notification under clause 33 of the *Work Health and Safety (Mines and Petroleum Sites) Regulation, 2014*) to incorporate this revision of the Extraction Plan.

The Trigger Action Response Plans (TARPs) provided in the component management plans will be further developed as this Extraction Plan is reviewed and revised. **Table 21** of this Extraction Plan is designed to support both the TARPs in the component management plans and clearly outline actions and levels of responsibility within WCPL.

In accordance with the Development Consent, WCPL must ensure that underground mining complies with the subsidence impact performance measures outlined below. This Extraction Plan has been developed to meet these subsidence impact performance measures.

Feature	Performance Measure
Wollombi Brook	Negligible subsidence impacts and environmental consequences.
	Release of water from the site only in accordance with Environment Protection Licence requirements.
Low level cliffs within the South Bates Extension Area	Minor environmental consequences (that is occasional rockfalls, displacement or dislodgement of boulders or slabs, or fracturing that in total do not impact more than 5% of the total face area of such features).
Wollemi National Park	Negligible subsidence impacts and environmental consequences.
Warkworth Sands Woodland Community	Minor cracking and ponding of the land surface or other subsidence impacts.
	Negligible environmental consequences.
White Box, Yellow Box, Blakely's Red Gum Woodland/Grassy White	Minor cracking and ponding of the land surface or other subsidence impacts.
Box Woodland Community	Negligible environmental consequences.
Central Hunter Valley Eucalypt Forest and Woodland Ecological	Minor cracking and ponding of the land surface or other subsidence impacts.
Community	Negligible environmental consequences
Conservation Areas (including the proposed Wambo offset area under SSD 7142)	Negligible reduction to previously identified biodiversity credits.
Wambo Homestead Complex (WHC)	Negligible impact on heritage values, unless approval has been granted by the Heritage Branch and/or the Minister.
All built features (including public	Always safe.
infrastructure and all structures on	Serviceability should be maintained wherever practicable.
privately-owned land)	Loss of serviceability must be fully compensated.
	Damage must be fully repairable, and must be fully repaired or else replaced or fully compensated.
Public Safety	Negligible additional risk.

Subsidence Impact Performance Measures

Source: After Tables 1 and 2 of the Development Consent (DA 305-7-2003).

Component	Monitoring	Management	Reference
North Wambo Creek	 Monitoring of subsidence in accordance with the Subsidence Monitoring Program (Appendix H). Monitoring in accordance with the Surface Water Management Plan, including the subsidence and diversion monitoring program. Monitoring in accordance with the Groundwater Management Plan. Woekly visual inspections when extraction is occurring within 100 metres (m) of North Wambo Creek. Visual inspection of surface areas which required remediation in accordance with the Land 	 Stockpile sufficient materials and make equipment and necessary resources available for sealing any surface cracks (particularly in areas that are predicted to be ponded) and installation of scour protection works. Remediation of surface cracks along North Wambo Creek and in other areas where practicable using conventional earthmoving equipment. Installation of scour protection works in areas that may be vulnerable to scour following completion of subsidence. Stabilisation of any areas of surface cracking or erosion, using erosion protection measures (e.g. vegetation planting). Review of remediation measures and implementation of 	Section 3.1 and Appendix A
	Management Plan (Appendix B).	 additional measures if required. Review of areas that may be vulnerable to instabilities along North Wambo Creek and North Wambo Creek Diversion and implementation of vegetation management and channel stabilisation measures if necessary. Implementation of the Response Plans in the Surface Water and Groundwater Management Plans. 	
Ephemeral Drainage Lines	 Monitoring of subsidence in accordance with the Subsidence Monitoring Program (Appendix H). Visual inspection of drainage line flow paths for evidence of erosion or channelisation following significant rainfall events. Monitoring in accordance with the Surface Water Management Plan, including bed and bank stability monitoring and surface water quality and flow monitoring. Monitoring in accordance with the Groundwater Management Plan. 	 Implementation of the Response Plans in the Surface Water and Groundwater Management Plans. Post-subsidence assessment of impacts to Stony Creek and other ephemeral drainage lines and implementation of any minor remedial works. 	
Permian Aquifers	Monitoring in accordance with the Groundwater Management Plan.	Implementation of the Response Plans in the Surface Water and Groundwater Management Plans.	

Summary of Monitoring, Management and Reporting Commitments

EP LW21-24

December 2022

Component	Monitoring	Management	Reference
Cliffs	 Monitoring of subsidence in accordance with the Subsidence Monitoring Program. Visual observations of cliffs¹ for signs of recent rock fall and/or instability (high definition video/photos recorded via an unmanned aerial vehicle). 	 Measures to stabilise/mitigate impacts to rock faces/cliffs if considered beneficial and practicable in consultation with relevant regulatory agencies (e.g. artificial rock support, standing supports, dislodgement of remaining loose rock, etc.). 	Section 3.2 and Appendix B
Land in General	 Monitoring of subsidence in accordance with the Subsidence Monitoring Program. Visual observations of fences. Visual observations of the ground surface. 	 Notification to agistees of areas of longwall mining and active subsidence, and exclusion of agistment grazing from areas where surface cracking presents a reasonable risk to people and/or livestock. Remediation of surface cracks² where practicable using conventional earthmoving equipment (e.g. a backhoe), including: infilling of surface cracks with soil or other suitable materials; or locally regrading and re-compacting the surface. Repair of fences prior to allowing access for agistment grazing. Stabilisation of any areas of surface cracking using erosion protection measures (e.g. vegetation planting). Drainage works and rehabilitation of subsidence troughs (i.e. areas of induced ponding) as necessary. Management measures in accordance with the Erosion and Sediment Control Plan. 	Section 3.2 and Appendix B
Biodiversity	Monitoring of subsidence in accordance with the Subsidence Monitoring Program.	Vegetation Clearance Protocol, described in the Biodiversity Management Plan.	Section 3.3 and Appendix C
	 Monitoring in accordance with the Biodiversity Management Plan. 	Threatened Species Management Protocol, described in the Biodiversity Management Plan.	
	Visual observations to record Wollemi National Park escarpment cliff stability (including high definition video/photos recorded via an unmanned aerial	 Management measures for the Remnant Woodland Enhancement Program areas, described in the Biodiversity Management Plan. 	
	vehicle).	Rehabilitation as described in the Mining Operations Plan.	

Component	Monitoring	Management	Reference
Aboriginal Cultural Heritage	-	• Based on the recommendations of Kuskie (2017), artefact scatters, isolated finds, open context PADs, scarred trees and rock shelters with PAD will be left <i>in situ</i> .	Section 3.4 and Appendix D
		If subsidence monitoring identifies any adverse changes the appropriate stabilisation works and/or salvage will be	
	Recording of the condition of Wambo Site 507 (rock shelter with potential archaeological deposit [PAD])	considered in accordance with the protocols in the Heritage Management Plan.	
	post-mining to identify instances of block/rock fall, cracking, opening of bedding planes, exfoliation and/or overhang collapse.	WCPL will maintain a database of site locations and locate any surface activities to avoid impacts to Aboriginal sites where practicable.	
	 Recording of the condition of Wambo Site 499 (rock shelter with PAD) will occur after the extraction of Longwall 21. 	• If a site is to be impacted by surface remediation activities and it is located within an Aboriginal Heritage Impact Permit area, that site will be salvaged in accordance with the WCPL complex-wide Heritage Management Plan.	
		WCPL will lodge updated Aboriginal Site Recording Forms and/or Aboriginal Site Impact Recording Forms with the Office of Environment and Heritage when required.	
Whynot Homestead	• Structural assessment of the Whynot Homestead will be undertaken post-mining to assess if demolition is required.	• The Whynot Homestead and outbuildings have been archivally recorded in accordance with the Development Consent (DA 305-7-2003) (condition now repealed).	Section 3.4 and Appendix D
		• The Whynot Homestead will be fenced to prevent access prior to secondary extraction of Longwall 21.	
		• Demolition to be considered in the future if the structure(s) present an ongoing safety concern.	

EP LW21-24	Rev E	December 2022	Page v

Component	Monitoring	Management	Reference
Component WCPL Assets	 Monitoring Visual observations to record the general condition of WCPL assets (e.g. active service lines), including safety and serviceability. Visual observations to record condition of roads and access tracks, including surface cracks, buckling and general safety. Monitoring of pipeline integrity at fixed points. Monitoring to detect abnormal changes in flow in pipelines. Monitoring of ventilation shaft, fan surface infrastructure and underground workings at base of shaft. 	 Management Assessment of WCPL assets to identify modifications potentially required prior to subsidence. Assessment of bores and decommissioning and sealing prior to extraction if required (dependent on condition). Decommissioning of the disused United gas extraction well near the Whynot Homestead prior to secondary extraction of Longwall 21. Whynot Homestead will be fenced prior to secondary extraction of Longwall 21 to prevent access. Maintenance of safe access to WCPL assets. Implementation of communication protocols to ensure internal WCPL stakeholders are aware of the longwall progression. Posting of warning signs at suitable locations on roads and site access tracks and updating warning signs if a change to the 	Reference Section 3.5 and Appendix E
		 WCPL asset is identified during monitoring. Provision of a 15 metre separation barrier around the Montrose West Open Cut pit walls. Structural assessment of WCPL assets and subsidence assessment post-Longwalls 21 to 24 extraction. Structural assessment of Whynot Homestead to assess if demolition is required post-subsidence. Repair of WCPL assets in accordance with associated standards and procedures. 	

Component	Monitoring	Management	Reference
Public Safety	 Monitoring of subsidence in accordance with the Subsidence Monitoring Program. Visual observations of fences. Visual observations of warning signs (e.g. legibility). Visual observations of integrity of cliffs and steep slopes. Visual inspections per standard measures in the Health and Safety Management System (e.g. security, site staff around site). 	 Restricted access (i.e. the general public are not allowed on WCPL-owned land used for mining purposes). Permanent signage located at the entrance to WCPL-owned land will be maintained. All personnel and visitors accessing the Wambo site are subject to Health and Safety Management System requirements. Posting and maintenance of warning signs at suitable locations on property boundaries, fences and access tracks. The signs will indicate that underground mining (with surface subsidence) is being undertaken on WCPL-owned land and will prohibit entry by unauthorised persons. Notification to agistees of areas of longwall mining and active subsidence, and exclusion of agistment grazing from areas where surface cracking presents a reasonable risk to people and/or livestock. Whynot Homestead will be fenced prior to secondary extraction of Longwall 21 to prevent access. Structural assessment of Whynot Homestead to assess if demolition is required post-subsidence. Management of surface cracking, areas of subsidence troughs and potential cliff or steep slope instability in accordance with the Land Management Plan. Repair of fences in accordance with the Land Management Plan. All safety incidents will be handled in accordance with the Health and Safety Management System. 	Section 3.6 and Appendix F

EP LW21-24	Rev E	December 2022	Page vii
			·

Monitoring	Management	Reference		
The following mechanisms will report the outcomes of the monitoring and management measures:				
Incident Reporting.				
Subsidence Management Status Reports.				
Six Monthly Report (for the period 1 January to 30 June).				
Annual Reviews (for the period 1 January to 31 December).				
	 Incident Reporting. Subsidence Management Status Reports. Six Monthly Report (for the period 1 January to 30 June Annual Reviews (for the period 1 January to 31 Decem 	 Incident Reporting. Subsidence Management Status Reports. Six Monthly Report (for the period 1 January to 30 June). 		

Cliffs include: the low level cliffs, intermediate level cliffs and cliffs associated with the Wollemi National Park escarpment located within the vicinity of Longwalls 21 to 24.

2 Minor cracks that develop are not expected to require remediation as geomorphologic process will result in natural filling of these cracks over time.

EP LW21-24 Rev E December 2022 Page viii			
	Roy E	December 2022	Page viii

TABLE OF CONTENTS

Section			<u>Page</u>
1	OVER	VIEW OF THE EXTRACTION PLAN	1
	1.1	PURPOSE AND SCOPE	1
	1.2	STRUCTURE OF THE EXTRACTION PLAN	8
	1.3	MINE PLAN AND SCHEDULE	9
	1.4	SUBSIDENCE PREDICTIONS	14
	1.5	SUBSIDENCE IMPACT PERFORMANCE MEASURES	17
	1.6	SUBSIDENCE MANAGEMENT APPROACH	20
2	DEVEL	_OPMENT OF THE EXTRACTION PLAN	21
	2.1	REVIEW OF PREDICTIONS	21
	2.2	RISK ASSESSMENT	27
	2.3	CONSULTATION	29
3	SUBSI	DENCE MANAGEMENT AND MONITORING	33
	3.1	WATER MANAGEMENT	36
	3.2	LAND MANAGEMENT	42
	3.3	BIODIVERSITY MANAGEMENT	45
	3.4	HERITAGE MANAGEMENT	51
	3.5	BUILT FEATURES MANAGEMENT	54
	3.6	PUBLIC SAFETY MANAGEMENT	56
	3.7	REHABILITATION MANAGEMENT	58
	3.8	MONITORING PROGRAM SUMMARY	59
4	IMPLE	MENTATION	68
	4.1	ADAPTIVE MANAGEMENT AND CONTINGENCY RESPONSE	68
	4.2	REPORTING FRAMEWORK	71
	4.3	REVIEW OF THE EXTRACTION PLAN	74
	4.4	REVIEW OF OTHER MANAGEMENT PLANS	74
	4.5	KEY RESPONSIBILITIES	75
5	REFEF	RENCES	77
6	ABBRE	EVIATIONS, ACRONYMS AND GLOSSARY	78
	6.1	ABBREVIATIONS AND ACRONYMS	78
	6.2	GLOSSARY	79

LIST OF TABLES

Table 1	Extraction Plan Requirements
Table 2	Key Mining Parameters
Table 3	Proposed Mining Schedule (Secondary Extraction)
Table 4	Maximum Predicted Total Subsidence, Tilt and Curvatures for Longwalls 21 to 24
Table 5	Subsidence Impact Performance Measures
Table 6	Changes to Predictions and Assessed Levels of Potential Impact as a Result of the Updated Longwall Layout
Table 7	Key Potential Consequences/Hazards Identified by the Subsidence Risk Assessment
Table 8	Summary of Consultation with Government Agencies
Table 9	Management Plans Distributed for Comment

TABLE OF CONTENTS (Continued)

LIST OF TABLES (continued)

Table 10	Surface and Sub-surface Features
Table 11	Water Management Issues Associated with the Extraction of Longwalls 21 to 24
Table 12	Water Performance Measures, Performance Indicators and Contingency Measures for Longwalls 21 to 24
Table 13	Land Management Issues Associated with the Extraction of Longwalls 21 to 24
Table 14	Biodiversity Management Issues Associated with the Extraction of Longwalls 21 to 24
Table 15	Biodiversity Performance Measures, Performance Indicators and Contingency Measures for Longwalls 21 to 24
Table 16	Heritage Management Issues Associated with the Extraction of Longwalls 21 to 24
Table 17	Built Feature Management Issues Associated with the Extraction of Longwalls 21 to 24
Table 18	Built Feature Performance Measures, Performance Indicators and Contingency Measures for Longwalls 21 to 24
Table 19	Public Safety Management Issues Associated with the Extraction of Longwalls 21 to 24
Table 20	Longwalls 21 to 24 Monitoring Program Summary
Table 21	Contingency Plan Responsibilities
Table 22	Summary of Reporting Framework
Table 23	Key Extraction Plan Responsibilities

LIST OF FIGURES

Figure 1	Regional Location
Figure 2	Approved Wambo Coal Mine Layout
Figure 3	Aerial Photograph of Longwalls 21 to 24
Figure 4	Wambo Coal Mine Environmental Management System
Figure 5	Stratigraphy of the Wambo Coal Mine Area
Figure 6	Longwalls 21 to 24 Layout
Figure 7	Predicted Subsidence from the South Bates Extension Underground Mine
Figure 8a	Features with Subsidence Impact Performance Measures – Water, Cliffs and Heritage
Figure 8b	Features with Subsidence Impact Performance Measures – Biodiversity
Figure 9	Location of Built Features
Figure 10	Cliffs in the Vicinity of Longwalls 21 to 24
Figure 11	Monitoring of Environmental Consequences against Performance Indicators and Measures
Figure 12	Locations of Air Quality, Noise and Blast Monitoring Sites
Figure 13	Locations of Surface Water and Groundwater Monitoring Sites
Figure 14	Locations of Relevant Biodiversity Monitoring Sites
Figure 15	WCPL Organisation Structure

TABLE OF CONTENTS (Continued)

LIST OF ATTACHMENTS

- Attachment 1 Statutory Requirements
- Attachment 2 Relevant Consultation Records
- Attachment 3 Program to Collect Baseline Data for Future Extraction Plans
- Attachment 4 Key Contact Register

LIST OF APPENDICES

- Appendix A Water Management Plan for Longwalls 21-24
- Appendix B Land Management Plan for Longwalls 21-24
- Appendix C Biodiversity Management Plan
- Appendix D Heritage Management Plan
- Appendix E Built Features Management Plan for Longwalls 21-24
- Appendix F Public Safety Management Plan for Longwalls 21-24
- Appendix G Coal Resource Recovery Plan (including Plans 1 to 7) for Longwalls 21-24
- Appendix H Subsidence Monitoring Program for Longwalls 21-24
- Appendix I Phase 2 Rehabilitation Management Plan (December 2020 December 2023)

LIST OF TECHNICAL REPORTS

- Report 1 Subsidence Predictions and Impact Assessments
- Report 2 Groundwater Assessment Review
- Report 3 Surface Water Assessment Review
- Report 4 Subsidence Risk Assessment

1 OVERVIEW OF THE EXTRACTION PLAN

The Wambo Coal Mine is an open cut and underground coal mining operation located approximately 15 kilometres (km) west of Singleton, near the village of Warkworth, New South Wales (NSW) (**Figure 1**). The Wambo Coal Mine is owned and operated by Wambo Coal Pty Limited (WCPL), a subsidiary of Peabody Energy Australia Pty Limited.

The potential environmental impacts of the existing Wambo Coal Mine were assessed in the *Wambo Development Project Environmental Impact Statement* (the Wambo Development Project EIS) (WCPL, 2003). Development Consent (DA 305-7-2003) for the Wambo Coal Mine was granted on 4 February 2004 by the then NSW Minister for Urban Affairs and Planning under Part 4 of the NSW *Environmental Planning and Assessment Act, 1979* (EP&A Act).

The South Bates Extension Underground Mine is a component of the approved Wambo Coal Mine. An application to modify the Development Consent (DA 305-7-2003 MOD 17) to allow the development of the South Bates Extension Underground Mine (Longwalls 17 to 25) in the Whybrow Seam was approved in December 2017. The application was accompanied by the *South Bates Extension Modification Environmental Assessment* (South Bates Extension Modification EA) (WCPL, 2017).

The South Bates Extension Underground Mine commenced in Longwall 17 in December 2018 and involves extraction of coal by longwall mining methods from the Whybrow Seam within Coal Lease (CL) 397, Mining Lease (ML) 1594, ML 1572 and ML1806 (**Figure 2**).

1.1 PURPOSE AND SCOPE

This document is an Extraction Plan that outlines the proposed management, mitigation, monitoring and reporting of potential subsidence impacts and environmental consequences from the secondary extraction of the second set of longwalls at the South Bates Extension Underground Mine (Longwalls 21 to 24).

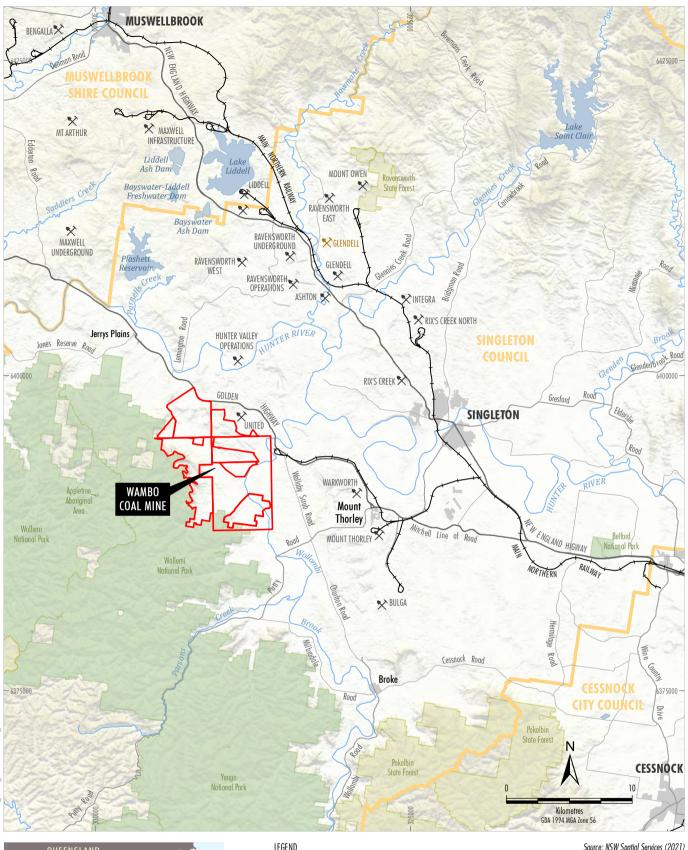
Revision D of the Extraction Plan incorporated a reduction to the length of Longwalls 22, 23 and 24 relative to those considered in Revision C of the Extraction Plan. In accordance with Condition A2, Schedule 2 of the Development Consent (DA 305-7-2003), WCPL sought, and received, the approval of the Planning Secretary to shorten Longwalls 22, 23 and 24 on the basis that the proposed variations would not result in increased subsidence impacts or environmental consequences. A copy of this correspondence is provided in Attachment 2.

On 19 October 2022, WCPL met with the Department of Planning and Environment (DPE) to discuss an approximate 27 m increase to the length of Longwall 23 (relative to the length of Longwall 23 described in Revision D of the Extraction Plan). During this meeting, DPE requested that WCPL revise the main text of the Extraction Plan. This revision of the Extraction Plan (Revision E) incorporates the revised length of Longwall 23.

The predicted subsidence impacts presented in Revisions D and E of this Extraction Plan have not been revised to reflect the shortened longwalls and are therefore considered to be conservative for the areas that are planned to be undermined as they are smaller than those assessed in Revision C. In addition, no changes to the monitoring or management measures previously proposed are required as a result of these changes.

This Extraction Plan has been prepared in consideration of the Draft *Guidelines for the Preparation of Extraction Plans Required under Conditions of Development Consents, Project Approvals and Mining Lease Conditions for Underground Coal Mining* (Version 5) (Draft Extraction Plan Guidelines) (NSW Department of Planning and Environment [DP&E] and NSW Trade & Investment – Division of Resources and Energy [DRE], 2015).

EP LW21-24	Rev E	December 2022	Page 1
------------	-------	---------------	--------





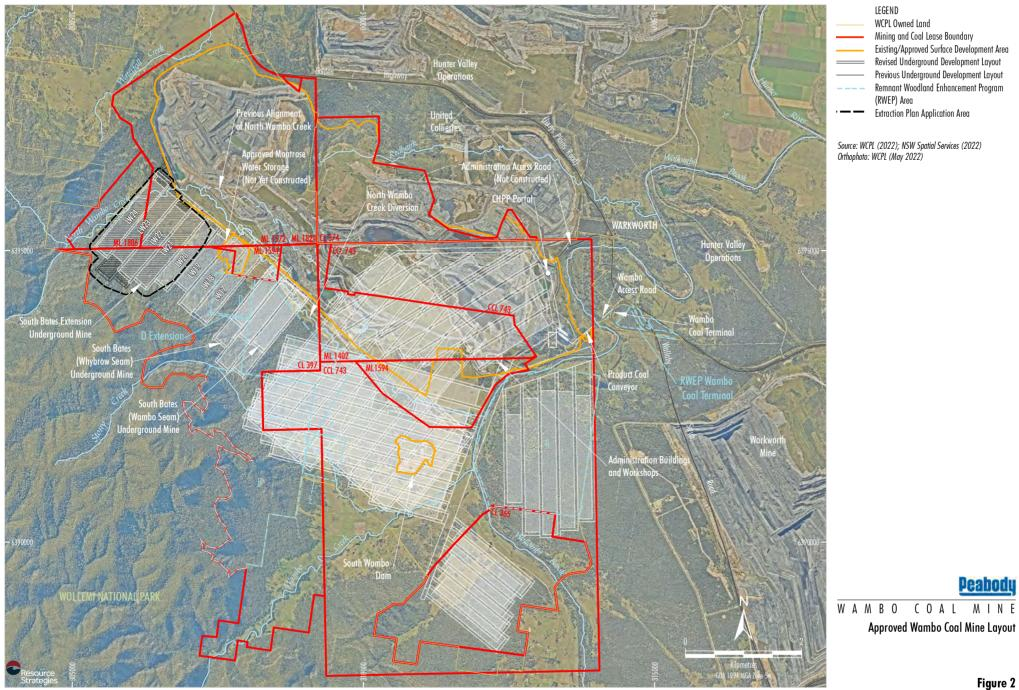
LEGEND Mining and Coal Lease Boundary (ML, CL, CCL) Local Government Area National Parks and Wildlife Estate State Forest Mining Operation Proposed Mining Operations (Application Lodged)

× ×

Source: NSW Spatial Services (2021)



Regional Location



WAM-09-15_SBX EP_LW23 Extension_205A

The objectives of this Extraction Plan are to:

- provide detailed plans of Longwalls 21 to 24;
- outline potential subsidence effects, subsidence impacts and environmental consequences of Longwalls 21 to 24;
- describe the measures that will be implemented to ensure compliance with the subsidence impact performance measures and mitigate, manage and remediate potential subsidence impacts and environmental consequences; and
- detail a monitoring and contingency plan for potential subsidence impacts and environmental consequences, including detailed performance indicators for subsidence impact performance measures.

The South Bates Extension Underground Mine includes nine longwalls in the Whybrow Seam (Longwalls 17 to 25). The Extraction Plan Application Area for Longwalls 21 to 24 (Longwalls 21 to 24 Application Area) is based on a 26.5 degree (°) angle of draw and is shown on **Figure 3**. Secondary extraction of Longwalls 21 to 24 is scheduled to commence in February 2021.

This Extraction Plan and its component plans have been prepared by WCPL, with assistance from Mine Subsidence Engineering Consultants (MSEC), SLR Consulting Pty Ltd (SLR), Alluvium, South East Archaeology and Resource Strategies. The appointment of the team of suitably qualified and experienced persons has been endorsed by the Secretary of the Department of Planning, Industry and Environment (DPIE).

This Extraction Plan forms part of WCPL's Environmental Management System for the Wambo Coal Mine. The relationship of this Extraction Plan to the Wambo Coal Mine Environmental Management System is shown on **Figure 4**.

1.1.1 Statutory Requirements

This Extraction Plan has been prepared in accordance with the conditions of the Development Consent (DA 305-7-2003), and in consideration of the Draft Extraction Plan Guidelines (DP&E and DRE, 2015).

The statutory requirements relevant to this Extraction Plan are summarised below.

Development Consent (DA 305-7-2003)

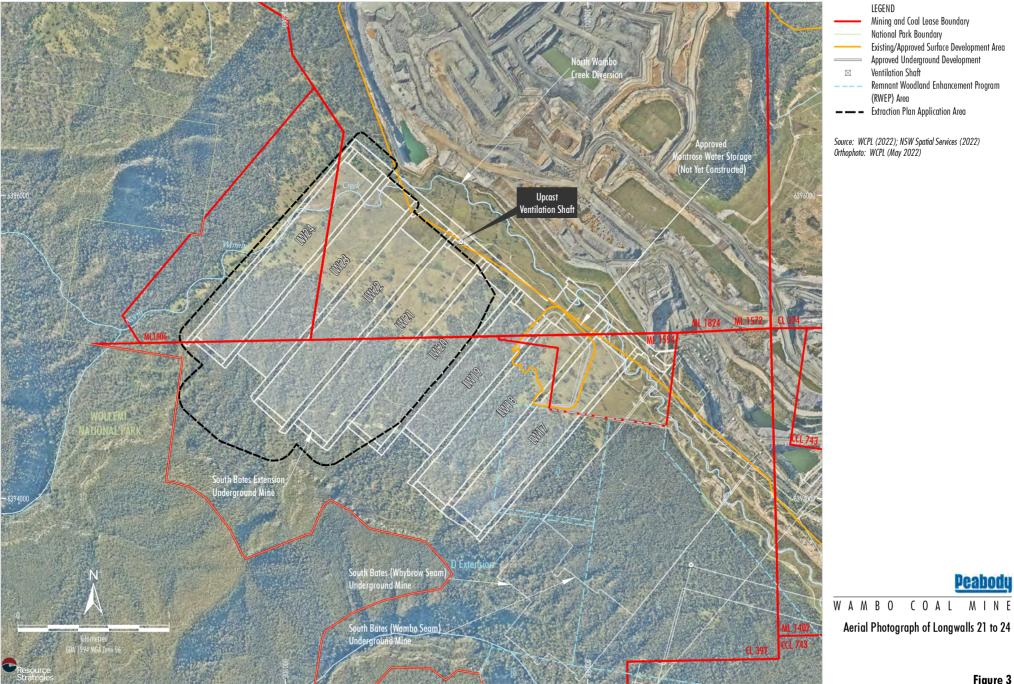
This Extraction Plan has been prepared in accordance with Condition B7 of Schedule 2 of the Development Consent (DA 305-7-2003). The requirements of Condition B7 of Schedule 2 are summarised in **Table 1**, along with the relevant section of this Extraction Plan in which the requirements are addressed.

Further detail on the requirements of the Development Consent (DA 305-7-2003) is provided in **Attachment 1.**

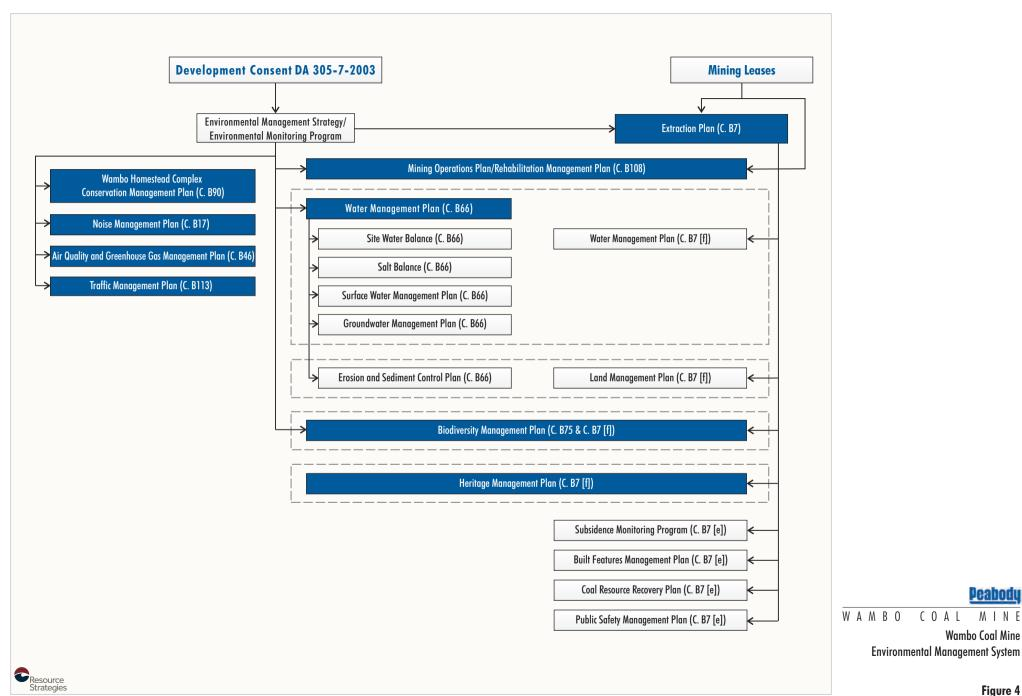
Mining Lease Conditions

Longwalls 21 to 24 are located within CL 397, ML 1594, ML 1572 and ML1806 (**Figure 3**). Under the conditions of the mining leases, WCPL must not undertake underground mining operations that may cause subsidence other than in accordance with an approved Extraction Plan. The approved Extraction Plan must provide for the effective management of risks associated with any subsidence resulting from mining operations. The requirements of the conditions of the mining leases are summarised in **Attachment 1**, along with the relevant section of this Extraction Plan where the requirements are addressed.

EP LW21-24



WAM-09-15_SBX EP_LW23 Extension_201A





Peabody

MINE

Wambo Coal Mine

Table 1 Extraction Plan Requirements

		Development Consent (DA 305-7-2003) Condition	Extraction Plan Reference
Con	nditio	n B7 of Schedule 2	
B7.	The satis	This document	
	a)	be prepared by a suitably qualified and experienced person/s whose appointment has been endorsed by the Planning Secretary;	Section 1.1 and Attachment 2
	b)	include detailed plans of existing and proposed first and second workings and any associated surface development;	Section 1.3 and Appendix G
	c)	provide updated predictions of the potential subsidence effects, subsidence impacts and environmental consequences of the proposed mining covered by the Extraction Plan, incorporating any relevant information obtained since this consent;	Section 2.1 and Technical Reports 1 to 4
	d)	describe in detail the performance criteria to be implemented to ensure compliance with the performance measures in Table 1 and Table 2, and manage or remediate any impacts and/or environmental consequences to meet the rehabilitation objectives in condition B104, including:	Section 3 and Appendices A, B, C, D, E, F, H and I
		 a trigger action response plan to identify risks and specific follow up actions to avoid exceedances of the performance measures; and 	
		 (ii) a contingency plan that expressly provides for adaptive management where monitoring indicates that there has been an exceedance of the performance measures, or where any such exceedance appears likely; 	
	e)	include the following to the satisfaction of the Resources Regulator (or DRG, as the case may require):	
		(i) a coal resource recovery plan	Appendix G
		(ii) a Subsidence Monitoring Program	Appendix H
		(iii) a Built Features Management Plan	Appendix E
		(iv) a Public Safety Management Plan	Appendix F
		(v) appropriate revisions to the Rehabilitation Management Plan	Section 3.7
	f) include a:		
		(i) Water Management Plan	Appendix A
		(ii) Biodiversity Management Plan	Appendix C
		(iii) Land Management Plan	Appendix B
		(iv) Heritage Management Plan	Appendix D
	g)	include a program to collect sufficient baseline data for future Extraction Plans.	Attachment 3

Other Statutory Requirements

In addition to the Development Consent (DA 305-7-2003) and mining leases, all activities at or in association with the South Bates Extension Underground Mine will be undertaken in accordance with the following licences, permits and leases:

- *Wambo Coal Mine Mining Operations Plan December 2020 December 2023* (MOP) approved under the conditions of the mining leases, and any approved amendment or replacement MOP.
- Environment Protection Licence (EPL) 529 issued under the NSW *Protection of the Environment Operations Act, 1997*, and any subsequent variations.
- Consent #2222 and Aboriginal Heritage Impact Permits (AHIPs) #C0001474, #C0002000 and #C0003213 issued under section 90 of the NSW *National Parks and Wildlife Act, 1974* (NPW Act) and any additional AHIPs issued under section 90 of the NPW Act.
- Water access licences and approvals issued under the NSW Water Management Act, 2000.
- Mining and occupational health and safety related approvals granted by the NSW Resources Regulator and WorkCover NSW.

1.2 STRUCTURE OF THE EXTRACTION PLAN

This Extraction Plan comprises a main text component and supporting management plans and studies, which include Appendices A through I and Technical Reports 1 through 4. An overview of the main text sections of the Extraction Plan is presented below:

- **Section 1** Provides an introduction to the Extraction Plan, including the purpose and scope of the Extraction Plan and a summary of the mine plan and design, subsidence predictions, subsidence impact performance measures and subsidence management approach.
- **Section 2** Describes the process of development of the Extraction Plan, including: the process of reviewing and updating the predictions of subsidence effects, subsidence impacts and environmental consequences; the risk assessment process for identifying key subsidence management issues; and consultation undertaken by the mine with affected agencies and other key stakeholders.
- **Section 3** Describes the measures that will be implemented to mitigate, manage, remediate and monitor potential subsidence impacts and environmental consequences on natural and built features.
- **Section 4** Addresses key elements of how the plan is going to be implemented, including an adaptive management approach, reporting, regular review and key responsibilities.
- Section 5 Lists the documents referred to in Sections 1 to 4 of this Extraction Plan.
- Section 6 Defines abbreviations, acronyms and terms used in Sections 1 to 4 of this Extraction Plan.
- Attachment 1 Outlines the relevant requirements under the Development Consent (DA 305-7-2003), Draft Extraction Plan Guidelines (DP&E and DRE, 2015) and mining leases, and provides the relevant section of this Extraction Plan where the requirements are addressed.
- Attachment 2 Provides evidence of WCPL's consultation process for the Extraction Plan.
- Attachment 3 Provides details of a program to collect sufficient baseline data for future Extraction Plans.
- Attachment 4 Provides a consolidated list of key stakeholder contact information.

Appendices A to I contain component management and monitoring plans of the Extraction Plan:

- Appendix A Water Management Plan for Longwalls 21 to 24 (WMP).
- **Appendix B** Land Management Plan for Longwalls 21 to 24 (LMP).
- **Appendix C** WCPL complex-wide Biodiversity Management Plan (BMP) (addressing the requirement for a Biodiversity Management Plan for Longwalls 21 to 24).
- **Appendix D** WCPL complex-wide Heritage Management Plan (HMP) (addressing the requirement for a Heritage Management Plan for Longwalls 21 to 24).
- Appendix E Built Features Management Plan for Longwalls 21 to 24 (BFMP).
- Appendix F Public Safety Management Plan for Longwalls 21 to 24 (PSMP).
- Appendix G Coal Resource Recovery Plan for Longwalls 21 to 24 (CRRP).
- **Appendix H** Subsidence Monitoring Program for Longwalls 21 to 24.
- **Appendix I** Phase 2 Rehabilitation Management Plan (satisfying the requirements of a Rehabilitation Management Plan and MOP).

This Extraction Plan is also supported by a series of technical reports, prepared by relevant specialists, which contain a review of predictions of subsidence effects, subsidence impacts and environmental consequences. A facilitated risk assessment workshop, incorporating the relevant technical specialists, was also conducted. These technical reports are contained in **Technical Reports 1 to 4**:

- **Report 1** Subsidence Predictions and Impact Assessment.
- **Report 2** Groundwater Assessment Review.
- Report 3 Surface Water Assessment Review.
- **Report 4** Subsidence Risk Assessment.

1.3 MINE PLAN AND SCHEDULE

The approved orientation and footprint of the South Bates Extension Underground Mine was assessed by the South Bates Extension Modification Environmental Assessment (EA) (WCPL, 2017). The following changes to the orientation and/or footprint of the South Bates Extension Underground Mine have been approved since the South Bates Extension Modification EA was approved:

- On 12 April 2018, DPIE approved the shortening of Longwall 16, part of the South Bates Underground Mine, by approximately 390 m due to potential health and safety risks associated with the gas content of the coal seam.
- On 4 September 2018, WCPL provided DPIE with correspondence explaining that geological structures had been encountered that may require changes to the main headings and finishing ends of Longwalls 18, 19 and 20. Accordingly, WCPL requested that DPIE approve the Extraction Plan for Longwalls 17 to 20 for extraction of Longwall 17 only. On 7 September 2018, DPIE approved the extraction of Longwall 17 only, on the basis that WCPL would prepare an amended Extraction Plan for Longwalls 18, 19 and 20.
- On 4 June 2019, DPIE approved the amended Longwalls 17-20 Extraction Plan, which included shortened finishing ends for all subsequent longwalls (i.e. including Longwalls 21 to 24).
- On 13 November 2019, DPIE approved the shortening of the commencing end of Longwall 19 as a result of a geological feature that was previously unidentified.
- On 15 April 2020, DPIE approved the shortening of the commencing end of Longwall 20 as a result of the same geological feature that required the shortening of Longwall 19.

Further detail on the mine plan and schedule is provided in the subsections below.

1.3.1 Mine Plan

Longwalls 21 to 24 will be extracted using retreating longwall mining methods for secondary extraction of panels with approximately 261 m void width (extraction face of approximately 250 m). Construction of development main headings, maingates and tailgates will be undertaken using continuous miners.

The Longwalls 21 to 24 Application Area and approved mine plan is shown in **Figure 3**, and key mining parameters are summarised in **Table 2**.

Dimension	Longwall 21	Longwall 22	Longwall 23	Longwall 24
Gate Road Width (m)		5	.4	
Gate Road Height (m)		2.5 t	o 2.8	
Maingate Chain Pillar Width (m)	37.2	36.2	26	27.7
Tailgate Chain Pillar Width (m)	26	30	29	21
Longwall Void Width (m)	261			
Longwall Void Length (m)	1,505	1,472	1,430	1,527
Extraction Height (m)	2.3 to 2.7	2.3 to 2.8	2.3 to 2.9	2.3 to 3.0
Depth of Cover (m)	60 to 280	60 to 290	70 to 290	65 to 220

Table 2 Key Mining Parameters

ROM = run-of-mine. Mt = million tonnes. m = metres (m).

Detailed mine layout drawings are provided in **Appendix G** (Coal Resource Recovery Plan). **Appendix G** also provides justification of the mining layout, including a description of resource recovery and effects on future resource recovery.

Geology and Stratigraphy

The Wambo Coal Mine is situated within the Hunter Coalfield subdivision of the Sydney Basin, which forms the southern part of the Sydney-Gunnedah-Bowen Basin (WCPL, 2003). The coal-bearing rocks of the Sydney Basin are Permian in age and are typically associated with low-lying gentle topography (WCPL, 2003). The overlying rocks of Triassic age cover large parts of the Sydney Basin and tend to form prominent escarpments where they outcrop (WCPL, 2003).

Mining activities at the Wambo Coal Mine include both open cut and underground mining of several coal seams from the Wittingham Coal Measures, which combine with the Newcastle Coal Measures to form the Singleton Supergroup. A summary of the coal measure stratigraphy underlying the Wambo Coal Mine area is provided in **Figure 5**.

The Wittingham Coal Measures are divided into the Jerrys Plains Subgroup, Vane Subgroup, Denman Formation and Archerfield Sandstone (WCPL, 2003). The Jerrys Plains Subgroup contains eight formations with 15 named coal seams (WCPL, 2003). The Jerrys Plains Subgroup is up to 800 m thick and generally consists of relatively coarse clastic sediments (NSW Department of Mineral Resources [DMR], 1993). The sedimentary rock layers above and between coal seams are typically lithic sandstone, siltstone and conglomerate, while minor carbonaceous claystone and tuff occurs throughout the sequence (WCPL, 2003).

Coal seams previously, currently and approved to be mined at the Wambo Coal Mine include (Figure 5):

- Whybrow Seam;
- Redbank Creek Seam;
- Wambo Seam;
- Whynot Seam;
- Woodlands Hill Seam; and
- Arrowfield Seam.

SUPERGROUP	GROUP	SUBGROUP	FORMATION	SEAM
	NARRABEEN GROUP	WIDDEN BROOK CONGLOMERATE		
			Greigs Cr	reek Coal
		GLEN GALLIC SUBGROUP	Redmanvale C	reek Formation
			Dights C	reek Coal
		DOYLES CREEK	Waterfall Gul	ly Formation
		SUBGROUP	Pinegrove	Formation
	NEWCASTLE COAL		Lucernia Coal	
	MEASURES ⁷	HORSESHOE	Strathmore Formation	
		CREEK SUBGROUP	Alchering	ga Coal
			Clifford F	ormation
		APPLETREE FLAT	Charlton F	ormation
		SUBGROUP	Abbey Gr	reen Coal
			WATTS SANDSTONE	
			DENMAN FORMATION	
			Mount Leonard Formation	Whybrow Seam ²
			Althorpe Formation	
				Redbank Creek Seam
			Malabar Formation	Wambo Seam ²
SINGLETON				Whynot Seam ²
SUPERGROUP				Blakefield Seam
			Mount Ogilvie	Glen Munro Seam
		JERRYS PLAINS	Formation	Woodlands Hill Seam
	WITTINGHAM COAL	SUBGROUP	Milbrodale Formation	
	MEASURES		Maria Thaday	Arrowfield Seam ²
			Mount Thorley Formation	Bowfield Seam ³
				Warkworth Seam ³
			Fairford Formation	
				Mount Arthur Seam ³
			Burnamwood	Piercefield Seam ³
			Formation	Vaux Seam ³
				Broonie Seam
				Bayswater Seam
			ARCHERFIELD SANDSTONE	
				ormation
		VANE SUBGROUP	Foybrook	Formation
			Saltwater Cre	eek Formation
eviously known as the Wollom!	ni Coal Maasuras			

Resource Strategies

After: DMR (1993)

WAM-09-15_SBX EP_LW21-24 Shortened 001A

<u>Peabody</u>

WAMBO COAL MINE Stratigraphy of the Wambo Coal Mine Area These seams dip gently to the south-west at approximately 2° to 3°, with minor local variations due to varying thicknesses of inter-seam sediments and fault zones (WCPL, 2003). Faulting usually trends north or north-east to south-west with normal throws of up to 10 m, with some low angle thrusts (i.e. reverse faults) of variable throw (MineConsult, 2001).

There is a series of north-northeast to south-southwest trending faults within and adjacent to the mining area with throws between 0.5 m and 1 m. Some larger faults have been identified to the north-west and to the south-east of the longwalls with throws between 3 m and 12 m (**Technical Report 1**).

The South Bates Extension Underground Mine mines the Whybrow Seam, which produces a low ash thermal coal. ROM coal is crushed and washed at the Wambo coal handling and preparation plant. Product coal from the South Bates Extension Underground Mine will be considered suitable for export and domestic markets.

The overburden of the Longwalls 21 to 24 Application Area consists predominately of interbedded sandstone and siltstone layers, with minor claystone, mudstone, shale, tuffaceous and coal layers (**Technical Report 1**).

Previous and Future Mining

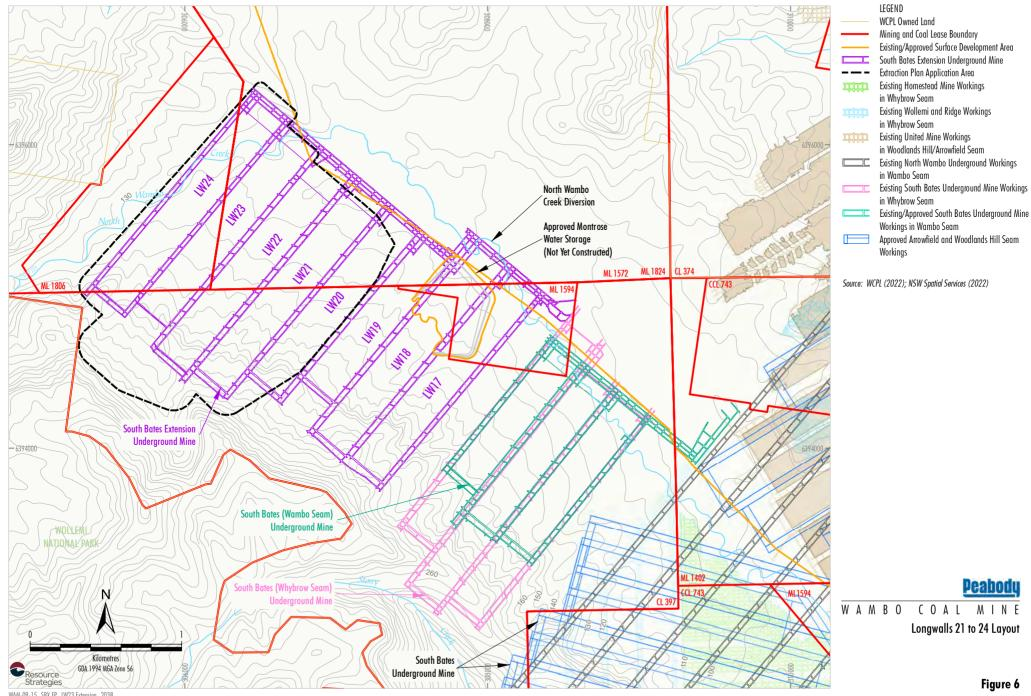
Previous and future workings in the vicinity of Longwalls 21 to 24 are shown on Figure 6.

Longwall 25 at the approved South Bates Extension Underground Mine will be the subject of a future Extraction Plan.

In addition to the approved South Bates Extension Underground Mine, the Development Consent (DA 305-7-2003) provides consent for underground mining by longwall methods in the Arrowfield and Woodlands Hill Seams (**Figure 6**). The future workings in the Arrowfield and Woodlands Hill Seams are located to the south-east of Longwalls 17 to 25 (**Figure 6**). The approved future underground longwall workings are described in the Wambo Development Project EIS (WCPL, 2003) and *South Wambo Underground Mine Modification Environmental Assessment* (WCPL, 2016) and will be the subject of a future Extraction Plan.

Further to underground mining activities, the Development Consent (DA 305-7-2003) provides consent for open cut mining. The seams approved for open cut mining include the Whybrow, Redbank Creek, Wambo and Whynot Seams.

An application to modify the Development Consent (DA 305-7-2003 MOD 16) was lodged in November 2016 to support the proposed United Wambo Open Cut Coal Mine Project. The Modification was approved on 28 August 2019 and allows integrated open cut mining at the United Coal Mine and Wambo Coal Mine.



WAM-09-15_SBX EP_LW23 Extension_203B

1.3.2 Mine Schedule

WCPL operates its mines seven days per week, 24 hours per day on a rotating shift basis. WCPL is currently mining Longwall 20j at the South Bates Extension Underground Mine.

The proposed sequence of mining for Longwalls 21 to 24 at the South Bates Extension Underground Mine under the Extraction Plan and anticipated/actual start and completion dates are summarised in **Table 3**.

Longwall	Estimated Start Date	Estimated Duration	Estimated Completion Date
Longwall 21	April 2021	10 months	February 2022
Longwall 22	April 2022	8 months	January 2023
Longwall 23	March 2023	6 months	September 2023
Longwall 24	October 2023	9 months	July 2024

 Table 3

 Proposed Mining Schedule (Secondary Extraction)

1.4 SUBSIDENCE PREDICTIONS

Predictions of subsidence effects for Longwalls 21 to 24 are provided by MSEC (**Technical Report 1**). The process for the development of these predictions is described in **Section 2.1.1**.

Predicted Conventional Subsidence Movements

The maximum subsidence, tilts and curvatures predicted by MSEC (2020) for Longwalls 21 to 24 are summarised in **Table 4**. **Figure 7** provides subsidence contours for Longwalls 21 to 24 at the South Bates Extension Underground Mine.

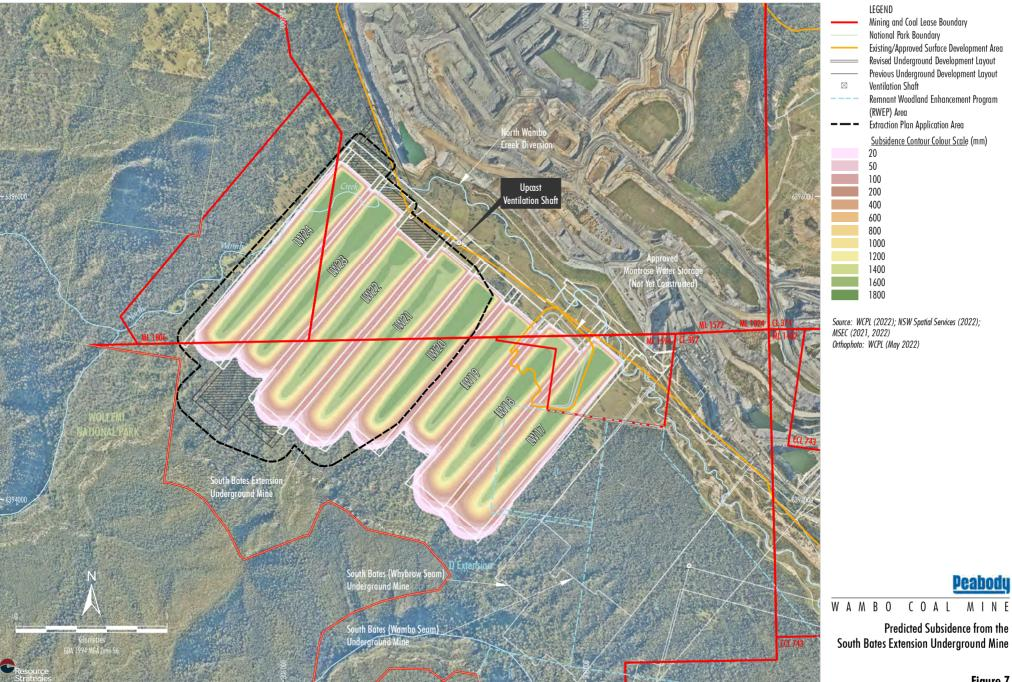
Longwalls ¹	Depth of Cover to the Whybrow Seam (m)	Subsidence (mm)	Tilt (mm/m)	Hogging Curvature (km⁻¹)	Sagging Curvature (km ⁻¹)
Longwall 21	60 to 280	1,750	70	> 3.0	> 3.0
Longwall 22	60 to 290	1,850	80	> 3.0	> 3.0
Longwall 23	70 to 290	1,850	75	> 3.0	> 3.0
Longwall 24	65 to 220	1,850	80	> 3.0	> 3.0
Cumulative subsidence	60 to 290	1,950	85	> 3.0	> 3.0

Table 4Maximum Predicted Total Subsidence, Tilt and Curvatures for Longwalls 21 to 24

After: MSEC (2020).

mm = millimetres. mm/m = millimetres per metre. km^{-1} = per kilometre.

Predictions for individual longwalls are incremental and do not take into account additional subsidence caused by adjacent longwall panels.



WAM-09-15_SBX EP_LW23 Extension_202C

Non-Conventional Ground Movements

MSEC (**Technical Report 1**) considers it is likely non-conventional ground movements (i.e. localised irregularities) will occur due to near surface geological features. The non-conventional movements are often accompanied by elevated tilts, curvatures and strains. The sections of drainage lines located directly above the longwalls have shallow incisions into the natural surface soils. The predicted valley related movements for the drainage lines, therefore, are not significant when compared with the predicted conventional movements (**Technical Report 1**).

In most cases, it is not possible to predict the exact locations or magnitudes of the non-conventional movements due to near surface geological conditions. For this reason, the strain predictions provided in **Technical Report 1** are based on a statistical analysis of measured strains, including both conventional and non-conventional anomalous strains.

For single-seam conditions, at the commencing ends of Longwalls 21 to 24 (i.e. south-western), the 95 percent (%) confidence levels for maximum strains above areas with similar mining geometry was 5 mm/m tensile and 4 mm/m compressive (**Technical Report 1**). At the finishing ends of Longwalls 21 to 24, the 95% confidence levels for maximum strains above areas with similar mining geometry was 12 mm/m tensile and 17 mm/m compressive (**Technical Report 1**).

Predicted Far-Field Displacement Movements

An empirical database of observed incremental far-field horizontal movements from monitoring data from the NSW Coalfields indicates that the 90% confidence level for measurable far-field movements (i.e. nominally greater than 25 mm) is within 1,500 m from the active longwall (**Technical Report 1**).

The Montrose West Open Cut Pit is located to the north-east of Longwalls 17 to 25 (**Figure 7**). The open cut pit has extracted the overburden material above the Whybrow Seam. The removal of this material would have relieved and redistributed much of the horizontal in-situ stress in the overburden strata adjacent to the pit. The potential for far-field horizontal movements in the vicinity of the Montrose West Open Cut Pit, therefore, is reduced (**Technical Report 1**).

MSEC (**Technical Report 1**) predicts the potential impacts of far-field horizontal movements on the natural and built features within the vicinity of the longwalls are not expected to be significant. Therefore, MSEC (**Technical Report 1**) considers it is not necessary to establish monitoring to measure the far-field horizontal movements resulting from Longwalls 21 to 24.

Timing and Duration of Subsidence Impacts

Surface cracking has been typically observed to close up as the longwall face retreats, and natural filling of minor remnant cracking usually occurs within 6 to 12 months. Conditions at the South Bates Extension Underground Mine in areas of high depth of cover are expected to be similar.

1.5 SUBSIDENCE IMPACT PERFORMANCE MEASURES

The statutory requirements relevant to this Extraction Plan are summarised in **Section 1.1.1**. In accordance with the Development Consent (DA 305-7-2003) (Conditions B1 and B4, Schedule 2), WCPL must ensure that the underground mining operations comply with the subsidence impact performance measures outlined in **Table 5**. This Extraction Plan has been developed to meet these performance measures. The locations of key features are provided on **Figures 8a and 8b**.

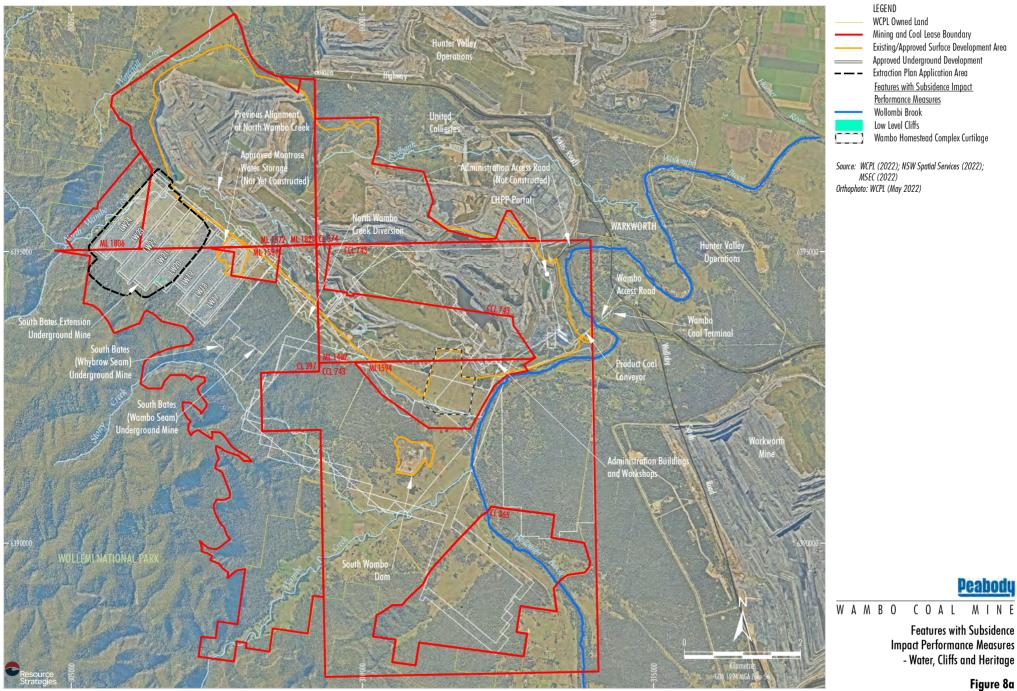
The Wambo Homestead Complex is located approximately 3.5 km south-east of Longwalls 17 to 25 (**Figures 8a and 8b**) and will experience no measurable subsidence from the South Bates Extension Underground Mine.

Monitoring of consequences against performance indicators and measures relating to the Wambo Homestead Complex is not considered necessary for Longwalls 21 to 24. Monitoring and management measures for the Wambo Homestead Complex were addressed in previous Extraction Plans for the North Wambo Underground Mine.

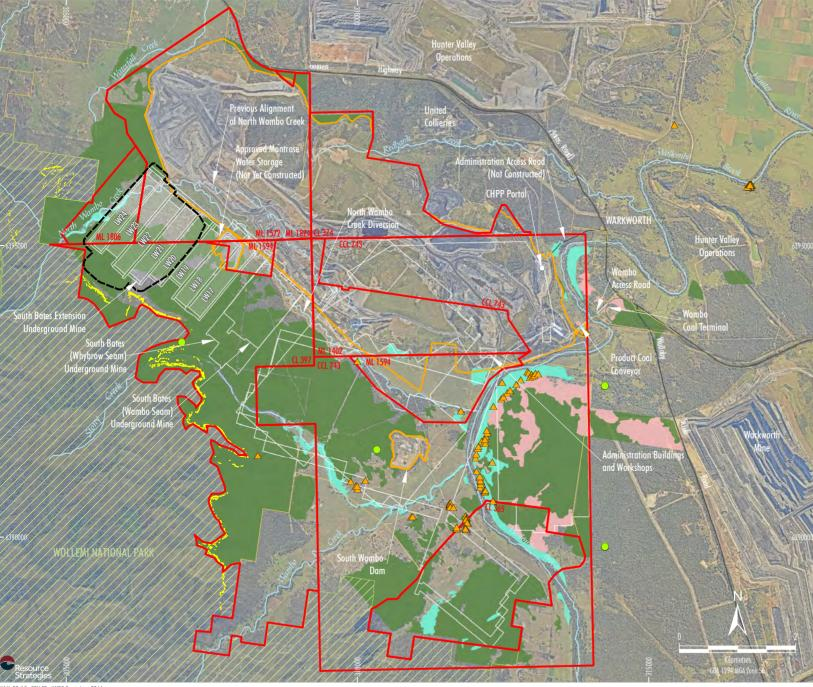
Feature	Performance Measure
Wollombi Brook	Negligible subsidence impacts and environmental consequences.
	Release of water from the site only in accordance with Environment Protection Licence requirements.
Low level cliffs within the South Bates Extension Area	Minor environmental consequences (that is occasional rockfalls, displacement or dislodgement of boulders or slabs, or fracturing that in total do not impact more than 5% of the total face area of such features).
Wollemi National Park	Negligible subsidence impacts and environmental consequences.
Warkworth Sands Woodland Community	Minor cracking and ponding of the land surface or other subsidence impacts.
	Negligible environmental consequences.
White Box, Yellow Box, Blakely's Red Gum Woodland/Grassy White Box Woodland	Minor cracking and ponding of the land surface or other subsidence impacts.
Community	Negligible environmental consequences.
Central Hunter Valley Eucalypt Forest and Woodland Ecological Community	Minor cracking and ponding of the land surface or other subsidence impacts.
	Negligible environmental consequences
Conservation Areas (including the proposed Wambo offset area under SSD 7142)	Negligible reduction to previously identified biodiversity credits.
Wambo Homestead Complex (WHC)	Negligible impact on heritage values, unless approval has been granted by the Heritage Branch and/or the Minister.
All built features (including public	Always safe.
infrastructure and all structures on	Serviceability should be maintained wherever practicable.
privately-owned land)	Loss of serviceability must be fully compensated.
	Damage must be fully repairable, and must be fully repaired or else replaced or fully compensated.
Public Safety	Negligible additional risk.

Table 5Subsidence Impact Performance Measures

Source: After Tables 1 and 2 of the Development Consent (DA 305-7-2003).



WAM-09-15 SBX EP LW23 Extension 204A





Note: ¹ Listed as endangered or critically endangered under the Biodiversity Conservation Act, 2016.

 \land

IFGEND

Source: WCPL (2022); NSW Spatial Services (2022) MSEC (2020); FloraSearch (2016, 2017) Orthophoto: WCPL (May 2022)



Features with Subsidence Impact Performance Measures - Biodiversity

WAM-09-15 SBX EP LW23 Extension 206A

Figure 8b

1.6 SUBSIDENCE MANAGEMENT APPROACH

Potential environmental consequences from mining of Longwalls 21 to 24 will be managed in accordance with the relevant requirements of the Development Consent (DA 305-7-2003) and other approvals, through:

- **Mine Design** Longwalls 21 to 24 have been designed to meet the subsidence impact performance measures for the Wollemi National Park (**Section 1.6.1**).
- Subsidence Monitoring visual and survey monitoring and reporting will be conducted to confirm
 predictions of subsidence effects and detect subsidence impacts and environmental consequences
 (Section 3.8).
- Remediation remediation of any subsidence impacts or environmental consequences detected by subsidence monitoring will be conducted where required in consideration of: the potential impacts of the unmitigated impact (including potential risks to safety and the potential for self-healing or long-term degradation); and the potential impacts of the remediation (Sections 3.1 to 3.7).
- Contingency Response a contingency response will be implemented where a potential exceedance of a subsidence impact performance measure or an unexpected impact is detected (Section 4.1), including consideration of identified potential contingency measures (Sections 3.1, 3.3 and 3.5).
- Adaptive Management and Review WCPL will implement an adaptive management approach by reviewing and evaluating the effectiveness of management strategies, and adjusting management strategies to improve performance, particularly following an exceedance of a subsidence impact performance measure or detection of an unexpected impact (Sections 4.1 to 4.5).

1.6.1 Wollemi National Park Escarpment Offset

The cliffs associated with the Wollemi National Park escarpment were considered in the South Bates Extension Modification EA (WCPL, 2017). WCPL (2017) states:

The longwalls have been designed to achieve negligible impact on the Wollemi National Park escarpment. The extent of the Modification longwalls to the south-west is set back based on a 26.5° angle of draw from the base of the mapped escarpment.

The length of Longwalls 21 to 24 has been limited such that the base of the cliffs associated with the Wollemi National Park escarpment is located outside of a 26.5° angle of draw from Longwalls 21 to 24. Longwalls 21 to 24 will meet the performance measures of negligible subsidence impacts to, and negligible environmental consequences for, the Wollemi National Park.

The predicted vertical subsidence for cliffs associated with the Wollemi National Park escarpment are all less than 20 mm. Vertical movements of these magnitudes are in the order of those which naturally occur due to wetting and drying of the surface soils (**Technical Report 1**). Any low level far-field horizontal movements are not expected to impact the cliffs associated with the Wollemi National Park escarpment (**Technical Report 1**).

2 DEVELOPMENT OF THE EXTRACTION PLAN

2.1 **REVIEW OF PREDICTIONS**

The predicted subsidence effects, subsidence impacts and environmental consequences of the South Bates Extension Underground Mine have been assessed in the South Bates Extension Modification EA (WCPL, 2017), and by MSEC (2020), SLR (2020) and Alluvium (2020) (**Technical Reports 1 to 3**). This section describes the process of reviewing these predictions.

As discussed in **Section 1.3**, a number of small changes to the layout of Longwalls 17 to 25 have been approved by DPIE since the South Bates Extension Modification EA was approved and the Development Consent (DA 305-7-2003) was granted. The revised longwall layout has been considered in this Extraction Plan.

2.1.1 Predicted Subsidence Effects and Subsidence Impacts

A detailed subsidence assessment for Longwalls 21 to 24 has been prepared in support of this Extraction Plan, with the outcomes of this assessment incorporated into the management plans in **Appendices A to F**.

Review of Subsidence Prediction Methodology

The predictions of subsidence effects were developed by MSEC using the Incremental Profile Method (**Technical Report 1**), calibrated using local monitoring data from Longwall 11 at the South Bates Underground Mine, Longwalls 1 to 6 at the North Wambo Underground Mine and from other nearby collieries in the Hunter Coalfield.

Ground movements measured along the 7XL-Line and 8XL-Line above Longwalls 11 to 13 at the South Bates Underground Mine and Longwall 17 at the South Bates Extension Underground Mine were also considered by MSEC (**Technical Report 1**). The observed profiles of subsidence, tilt and curvature along the 7XL-Line and 8XL-Line, reasonably match those predicted using the standard Incremental Profile Method for the Hunter Coalfield.

Based on the comparisons, it was found that the standard Incremental Profile Method for the Hunter Coalfield provides reasonable predictions of subsidence, tilt and curvature, for the longwall mining conditions at the South Bates Extension Underground Mine (**Technical Report 1**). It was considered, therefore, that the Incremental Profile Method provides predictions that are consistent with the measurements and that it was not necessary to re-calibrate the model based on the monitoring data for the Whybrow Seam.

Comparison with Previous Predictions of Subsidence Effects

Predicted subsidence parameters for Longwalls 17 to 25 were provided in the subsidence assessment prepared by MSEC (2017) in the South Bates Extension Modification EA (WCPL, 2017).

MSEC (2020) presents subsidence predictions based on Longwalls 21 to 24 (Technical Report 1). As discussed in **Section 1.3** there have been small changes to the longwall layout between MSEC (2017) and MSEC (2020) which considers shortened finishing ends for Longwalls 17 to 24 and shortened commencing ends for Longwalls 19 and 20 (**Technical Report 1**).

The latest subsidence predictions for the Extraction Plan are shown on Figure 7.

The maximum vertical subsidence predicted by MSEC (**Technical Report 1**) is 1,950 mm, which is the same as the maxima presented in the South Bates Extension Modification EA (WCPL, 2017). The maximum tilt predicted by MSEC (**Technical Report 1**) (85 mm/m) is less than the maxima presented in the South Bates Extension Modification EA (WCPL, 2017) (90 mm/m).

Predicted Subsidence Impacts

Subsidence impacts predicted by MSEC (2017) above Longwalls 21 to 24 include:

- ground cracking above the longwalls with the greatest extent of cracking expected over the shallowest sections;
- potential for localised erosion of the ground surface depending on ground conditions, with the effects more prevalent in steeper terrain and along drainage flow paths; and
- alteration of existing surface drainage patterns with isolated ponding potentially occurring in low-lying areas overlying the longwalls.

The revised subsidence impacts predicted by MSEC (**Technical Report 1**) are consistent with, or less than, the predictions presented in the South Bates Extension Modification EA (WCPL, 2017). A summary of the changes to predictions and assessed levels of potential impact for environmental and built features is provided in Table 6.

Table 6 Changes to Predictions and Assessed Levels of Potential Impact as a Result of the Updated Longwall Layout

Issue/Feature	Summary of Changes as a Result of the Updated Longwall Layout	Extraction Plan Reference			
Surface Water					
North Wambo Creek Diversion	• Direct subsidence impacts reduced in the areas no longer proposed for extraction above the previous finishing ends of Longwalls 17 to 24.				
	 No changes in grade along the North Wambo Creek Diversion predicted and accordingly, no increased ponding predicted. 				
	• Topographical depressions previously predicted over the finishing ends of Longwalls 17 to 20 (managed in a previous Extraction Plan) are now predicted to develop coinciding with an existing farm dam.				
	Increased connectivity between the workings and the North Wambo Creek Diversion is no longer predicted.				
North Wambo Creek	• Direct subsidence impacts reduced in the areas no longer proposed for extraction above the previous finishing ends of Longwalls 17 to 24.	Refer to the WMP and Technical Report 3 for more detail.			
	 It is possible for a meander cutoff to develop across the Longwalls 23 and 24 pillar towards the finishing (north- eastern) end of the panels. 				
Ephemeral Drainage Lines	• Direct subsidence impacts reduced in the areas no longer proposed for extraction above the previous finishing ends of Longwalls 17 to 24.				
	• Existing drainage bund overlying Longwalls 17 to 20 (managed in a previous Extraction Plan) now predicted to be overtopped in only one location (instead of two). As a result, only one batter chute is predicted to be required for management of overland flow into the North Wambo Creek Diversion.				

Table 6 (Continued)Changes to Predictions and Assessed Levels of Potential Impact as a Result of the Updated
Longwall Layout

Issue/Feature	Summary of Changes as a Result of the Updated Longwall Layout	Extraction Plan Reference	
Groundwater			
Permian Aquifers	No change.	Refer to the WMP for more detail.	
Land			
Land Use	Direct subsidence impacts reduced in the areas no longer proposed for extraction above the previous finishing ends of Longwalls 17 to 24.		
Land Capability	proposed for extraction above the previous finishing ends of Longwalls 17 to 24.		
Steep Slopes			
Wollemi National Park Escarpment and Intermediate Level Cliffs	No change.	Refer to the LMP for more detail.	
Low Level Cliffs	No change.		
Land in General	• Direct subsidence impacts reduced in the areas no longer proposed for extraction above the previous finishing ends of Longwalls 17 to 24.		
Biodiversity		1	
Flora	• Direct subsidence impacts reduced in the areas no longer proposed for extraction above the previous finishing ends of Longwalls 17 to 24.		
 Based on the previous layout of Longwalls 17 to 24, there was a predicted increase in the area of topographic depressions, potentially leading to increased ponding of water on the surface (and subsequently resulting in vegetation death in ponded areas). The only location predicted to experience increased topographic depressions as a result of the updated layout (shortened finishing ends) coincides with an existing farm dam. It is not anticipated, therefore, that increased ponding (resulting in vegetation death) would occur based on this layout. 		Refer to the BMP for more detail.	
Fauna	No change.		
Aquatic Ecosystems	 No changes in grade along the North Wambo Creek Diversion predicted and accordingly, no increased ponding predicted.]	
Wollemi National Park	No change.		
Aboriginal Cultura	I Heritage		
Rock shelters with PAD	No change.	Refer to the HMP	
Scarred Tree	No change.		
Open Artefact Sites			
	No change to other Open Artefact Sites.		
Historic Heritage			
Whynot Homestead	No change.	Refer to the HMP for more detail.	

Table 6 (Continued) Changes to Predictions and Assessed Levels of Potential Impact as a Result of the Updated Longwall Layout

Issue/Feature	Summary of Changes as a Result of the Updated Longwall Layout	Extraction Plan Reference		
Built Features				
WCPL Assets	• Direct subsidence impacts reduced to WCPL assets in the areas no longer proposed for extraction above the previous finishing ends of Longwalls 17 to 24.	Refer to the BFMP for more detail.		
Public Safety				
Public Safety	No change.	Refer to the PSMP for more detail.		

2.1.2 Potential Environmental Consequences

Detailed discussion of potential environmental consequences is provided in the component management plans in **Appendices A to F** and summarised in **Section 3**.

Review of Potential Environmental Consequences to Groundwater

A groundwater assessment review, supported by review of numerical model outputs and monitoring data, was prepared by SLR (2020) as part of the Extraction Plan for Longwalls 21 to 24 (**Technical Report 2**).

The groundwater assessment review considered the cumulative predicted impacts on groundwater during the period of extraction of Longwalls 21 to 24 (**Technical Report 2**).

Following a review of monitoring data, SLR (**Technical Report 2**) concluded that revision of the potential cumulative environmental consequences for groundwater is not required. Of note to Longwalls 21 to 24, SLR (**Technical Report 2**) concluded:

- Groundwater drawdowns of up to 200 m are expected in the Whybrow Seam, due to extraction of Longwalls 21 to 24.
- Extraction of Longwalls 21 to 24 would not have a significant impact on water levels in the Permian coal measures from a regional perspective due to the regional zone of depressurisation within the Permian coal measures created by historical and ongoing open cut and underground mining.
- Minor additional leakage from the natural North Wambo Creek is predicted due to extraction of Longwalls 21 to 24, however, surface remediation is required to maintain the long-term flow regime along North Wambo Creek. This is dependent on surface water flows, with flows along North Wambo Creek dependent on peak rainfall periods.
- There are no private registered bores that would be likely to be affected by 2 m drawdown or more as a result of the incremental impacts of Longwalls 21 to 24.

Review of Potential Environmental Consequences to Surface Water

An assessment of the potential subsidence effects and impacts on the North Wambo Creek, North Wambo Creek Diversion and ephemeral drainage lines was prepared by MSEC (**Technical Report 1**) as part of the Extraction Plan. Alluvium (**Technical Report 3**) has undertaken detailed modelling to further quantify the environmental consequences and to design appropriate mitigation works to minimise the potential for increased scour or increased sediment loads in consideration of the subsidence effects predicted by MSEC (**Technical Report 1**).

EP LW21-24	Rev E	December 2022	Page 24
------------	-------	---------------	---------

North Wambo Creek Diversion

The North Wambo Creek Diversion is located 330 m north-east of Longwall 22 (at its closest point to Longwalls 21 to 24). MSEC (**Technical Report 1**) predicts that, at this distance, the extraction of Longwalls 21 to 24 would result in maximum vertical subsidence to the North Wambo Creek Diversion of less than 20 millimetres (mm). While the North Wambo Creek Diversion could experience very low levels of subsidence, it is not expected to experience measurable tilts, curvatures or strains. This is consistent with previous subsidence effect predictions.

Potential direct (1st order) subsidence impacts to the North Wambo Creek Diversion are considered unlikely as a result of extracting Longwalls 21 to 24 (MSEC, 2020).

Modelling by Alluvium (**Technical Report 3**) concluded that potential geomorphic impacts may occur as a result of further reduction of bedload sediment transport into North Wambo Creek Diversion, increasing erosion potential, should flow actually get to the diversion. The potential for flow to reach the diversion will be reduced.

North Wambo Creek (Upstream of the North Wambo Creek Diversion)

North Wambo Creek is located directly above Longwalls 23 and 24, with a total length of 1.2 km to experience direct subsidence as a result of the extraction of the longwalls. It is noted that, due to the shortened finishing ends of the longwalls, the length of creek above Longwalls 23 and 24 has reduced by approximately 0.3 km compared to the previous layout considered in WCPL (2017).

Approved subsidence impacts and environmental consequences on North Wambo Creek include the creation of ephemeral or semi-permanent pools, changes in grade, potential for flow diversion and cracking of surface soil and underlying rock (WCPL, 2017).

Potential environmental consequences to the North Wambo Creek Diversion were reviewed by MSEC (**Technical Report 1**) and Alluvium (**Technical Report 3**).

Potential direct (1st order) subsidence impacts to the North Wambo Creek include (MSEC, 2020):

- Surface cracking and heaving above Longwalls 23 and 24 (similar to that observed above Longwall 11) and minor cracking along the section of the North Wambo Creek not located directly above the longwalls.
- Changes in grade along the North Wambo Creek.
- Creation of two topographical depressions along the North Wambo Creek directly above Longwalls 23 and 24. The depressions are estimated to be up to 1.4 m deep, with overall lengths up to 300 m.
- Potential for increased connectivity between the workings and the North Wambo Creek (noting that an increase in water make in the workings was not observed during the extraction of Longwalls 11 to 16 or Longwall 17 beneath the North Wambo Creek Diversion).

Alluvium (**Technical Report 3**) undertook detailed modelling to further quantify the environmental consequences described in the South Bates Extension Modification EA (WCPL, 2017) and to design appropriate mitigation works to minimise the potential for increased scour or increased sediment loads.

Modelling by Alluvium (**Technical Report 3**) concluded that the extraction of Longwalls 21 to 24 will increase in-channel storage when compared to existing conditions. As well as increasing in-channel storage, the subsidence of Longwalls 21 to 24 will result in ponding of water at the north-eastern ends of all of the panels.

Modelling also identified that a possible meander cutoff could develop across the Longwalls 23 and 24 pillar towards the finishing (north-eastern) end of the panels. Alluvium (**Technical Report 3**) concluded that, if the meander cutoff were to form, the length of North Wambo Creek would be decreased by 150-200 m, therefore increasing the channel grade. However, erosion of an elevated section of bed over the Longwalls 23 and 24 pillar is likely to occur, which would reinstate flows down the existing North Wambo Creek channel (Alluvium, 2020).

In accordance with the suggestions made by Alluvium (**Technical Report 3**), WCPL proposes to monitor this area of North Wambo Creek following completion of subsidence of Longwalls 23 and 24 to identify if stream bank and bed stabilisation measures need to be implemented.

The impact of Longwalls 21 to 24 (including Longwalls 17 to 20) on flow from a pure surface water perspective in North Wambo Creek is relatively small and is estimated to result in a reduction in flow volume of 8.7% for a 2 year Annual Recurrence Interval rainfall event.

WCPL proposes to maintain any in-channel ponding, as it results in minimal impacts on flows in North Wambo Creek, and works to allow free drainage of the pools would require significant disturbance of the North Wambo Creek.

Alluvium (**Technical Report 3**) considers that an increase in suspended sediments in North Wambo Creek and North Wambo Creek Diversion is possible from increased erosion, however management measures can be put in place to reduce the risk of an increase in suspended sediments to negligible.

SLR (**Technical Report 2**) estimates that additional seepage from the North Wambo Creek to the underlying strata as a result of mining could conservatively be up to 0.1 megalitres per day (ML/day). As outlined in the SWMP, monitoring of flows on North Wambo Creek is undertaken at two sites upstream of the North Wambo Creek Diversion (US FM1 and FM1).

Until February 2020, no flow events had been recorded at US FM1 since its installation in December 2017. US FM1 flowed for 18 days between 9 February and 27 February 2020. This equates to flow being recorded at US FM1 on North Wambo Creek approximately 8 days per year (on average). It should be noted that this is heavily influenced by the extended period of flow recently observed in February 2020, following drought conditions.

Flow events at FM1 have been recorded a total of 72 times since its installation in 2008 (it should be noted that these events primarily occurred between 2008-2009 and between 2015-2016, with three events recently recorded from 9 February to 11 February 2020). This equates to flow being recorded at FM1 on North Wambo Creek approximately 6 days per year (on average).

Management and remediation measures to mitigate the risk of scour and leakage associated with Longwalls 21 to 24 are summarised in **Section 3.1**.

Other Ephemeral Drainage Lines

The unnamed ephemeral drainage lines above Longwalls 21 to 24 have shallow incisions into the natural surface soils, with some isolated bedrock outcropping along the upper reaches (WCPL, 2017). Potential subsidence impacts and environmental consequences on ephemeral drainage lines identified in the South Bates Extension Modification EA (WCPL, 2017) included:

- development of topographical depressions and potential for ponding in areas of low topographic relief (i.e. above the north-eastern ends of the longwall panels); and
- cracking of surface soil and underlying rock that may result in temporary changes in surface flow and/or sediment loads prior to remediation.

No significant change is expected in the water quality in the ephemeral drainage lines as a result of the South Bates Extension Underground Mine (WCPL, 2017).

Alluvium (**Technical Report 3**) undertook detailed modelling to further quantify the impacts described in the South Bates Extension Modification EA (WCPL, 2017) and to design appropriate mitigation works to minimise the potential for increased scour or increased sediment loads.

Surficial and subsurface erosion responses can be expected where cracks occur as a result of Longwalls 21 to 24 in colluvial and alluvial sediments (Alluvium, 2020). The sediments across this terrain above Longwalls 21 to 24 can be dispersive, which makes them prone to changes in rates of erosion (Alluvium, 2020).

The geometry of flow paths towards North Wambo Creek and North Wambo Creek Diversion would also change as a result of Longwalls 21 to 24 (Alluvium, 2020). The changes in flow paths have been identified by Alluvium (2020) based on the software CatchmentSIM using the predicted subsidence digital terrain model (DTM).

Without appropriate mitigation measures, the changes in flow paths may result in the streamlines over Longwall 23 becoming discontinuous at the northern extent of the panel with no defined entry point into North Wambo Creek. This indicates that ponding will occur in this area and creation of a new flow entry point, which will potentially lead to erosion (headcut) where it enters North Wambo Creek. Mitigation measures to manage this risk are summarised in **Section 3.1.3** and described in detail in Alluvium (2020).

2.2 RISK ASSESSMENT

A Subsidence Risk Assessment (Risk Mentor, 2020) for Longwalls 21 to 24 was undertaken to identify subsidence impacts with high risk levels and/or potentially severe consequences, including a workshop conducted in February 2020. The workshop was facilitated by a risk assessment specialist and attended by relevant WCPL personnel and technical specialists. The Subsidence Risk Assessment is provided as **Technical Report 4** of the Extraction Plan.

With the implementation of the identified controls, the risk assessment team consensus was that subsidence related impacts over Longwalls 21 to 24 could be managed at a tolerable level of risk (Technical Report 4).

A summary of the key potential consequences/hazards associated with Longwalls 21 to 24, as identified in the risk assessment workshop, is provided in **Table 7**. The table also provides a cross-reference to where these key potential consequences/hazards have been addressed in the Extraction Plan.

Table 7
Key Potential Consequences/Hazards Identified by the Subsidence Risk Assessment

Subject Area	Potential Consequence/Hazard	Extraction Plan Reference	
Natural	Impacts to downstream water quality as a result of subsidence.		
Features	Failure of the monitoring program to detect and respond to an impact on the groundwater system.	Section 3.1 and WMP (Appendix A)	
	Induced leakage from North Wambo Creek (natural and diverted sections) due to subsidence.		
	Environmental consequences associated with water flow and quality changes in unnamed minor drainage lines resulting from subsidence impacts associated with the extraction of Longwalls 21 to 24.		
	Reduced base flow to North Wambo Creek and North Wambo Creek Diversion resulting from a lowering of the water table associated with the extraction of Longwalls 21 to 24.		
	Impacts on the North Wambo Creek Diversion arising from changes in bed-flow impact leading to erosion in downstream areas.		
	Licensing requirements for base flow water loss and confidence in modelled numbers to address licensing requirements for the whole complex.		
	Potential for cracking enlargement in dispersive subsoils (where there are steep slopes).	Section 3.1 and WMP (Appendix A)	
	Potential for a change in the location of North Wambo Creek (due to a change in surface topography over Longwall 24).		
	Mine subsidence impacts resulting in impacts on vegetation along the North Wambo Creek.	Sections 3.1 and 3.3, WMP (Appendix A) and BMP (Appendix C)	
	Unintended subsidence impacts resulting in rock instability of the Wollemi National Park escarpment and associated environmental consequences.		
	Subsidence impacts on Remnant Woodland Enhancement Program (RWEP) areas and potential United Wambo Joint Venture Offset areas reducing biodiversity values.		
	Creation of subsidence repairs, monitoring or other tracks affects the conservation values of the RWEP areas and potential United Wambo Joint Venture Offset areas.	Section 3.3 and BMP (Appendix C)	
	Subsidence impacts and surface disturbance due to extraction of Longwalls 21 to 24 resulting in long-term loss of native vegetation.		
	Subsidence impacts and surface disturbance due to extraction of Longwalls 21 to 24 resulting in loss of habitat for threatened species.		
	Commitment to return vegetation in creek diversion to riparian could be impacted by drawdowns and losses.		
	Exceedance of subsidence impact performance measure for the low level cliffs above longwalls.		
	Subsidence impacts resulting in significant cracking and downslope movement of steep slopes and associated environmental consequences.	Section 3.2 and LMF (Appendix B)	
	Subsidence impacts resulting in instability or rock fall of major or intermediate cliff lines and associated environmental consequence (i.e. lower level cliff lines and spur).		
Heritage	Potential impacts on rock shelters (three sites located directly above and one outside the extent of the longwalls).	Section 3.4 and HMP (Appendix D)	

 Table 7 (Continued)

 Key Potential Consequences/Hazards Identified by the Subsidence Risk Assessment

Subject Area	Potential Consequence/Hazard	Extraction Plan Reference	
Mine	Subsidence impacts to unsealed gravel access roads or fire trails.		
Infrastructure	Ingress of oxygen into mine workings as a result of subsidence cracking and subsequent spontaneous combustion events.		
	Subsidence impacts to WCPL power and communication lines.	Section 3.5 and	
	Subsidence impact to fences on WCPL owned land.	BFMP (Appendix E)	
	Structural damage to wells and bores close to the mine footprint, in particular monitoring bores and other gas drainage infrastructure.		
	Impact on ventilation shaft MG21.		
	North Wambo Creek damaged by subsidence (surface cracking along diversion directly above Longwalls 23 and 24) resulting in inflow to workings and delay to operations.	Section 3.1 and WMP (Appendix A)	
Other	Controls and/or remediation that were committed to be implemented were not executed to a standard that meets regulator expectations and significant later works are required.	Section 2.3 and Rehabilitation Management Plan (Appendix I)	
	Impacts on access for firefighting or fire management purposes over Longwalls 21 to 24.	Section 3.6 and PSMP (Appendix F)	

Source: After Risk Mentor (Technical Report 4).

2.3 CONSULTATION

Consultation is being conducted for the Extraction Plan in accordance with the requirements of the Development Consent (DA 305-7-2003) and in consideration of the Draft Extraction Plan Guidelines. Consultation with relevant stakeholders is described further below.

Evidence of WCPL's consultation process for the Extraction Plan is provided in Attachment 2.

The consultation approach for this Extraction Plan recognises the extensive consultation that has occurred recently in relation to the South Bates Extension Underground Mine for MOD 17 to DA 305-7-2003. This consultation included:

- meetings and correspondence with State Government agencies to obtain input on the proposed management approaches;
- consultation with registered Aboriginal parties in accordance with the Office of Environment and Heritage (OEH) policy Aboriginal Cultural Heritage Consultation Requirements for Proponents (NSW Department of Environment, Climate Change and Water [DECCW], 2010);
- a public exhibition process for the South Bates Extension Modification EA between March and May 2017; and
- a public meeting held by the NSW Planning Assessment Commission in December 2017.

The layout and timing of Longwalls 21 to 24 has not changed significantly compared to the layout and timing presented and assessed in the South Bates Extension Modification EA.

2.3.1 Government Agencies

A summary of the consultation with government agencies and the key issues raised is provided in **Table 8**. Draft management plans were distributed for comment as summarised in **Table 9**. There are no 'affected public authorities' relevant to the Longwalls 21 to 24 Application Area, therefore the LMP was not distributed for comment.

Agency	Consultation Conducted	Key Issues Raised
DPIE	 28 February 2020 – endorsement of Extraction Plan team for Longwalls 21 to 24 and review of proposed approach to management of Extraction Plan process in relation to Phase 2 of the United Wambo Joint Venture Project. July 2020 – provided with a copy of the Extraction Plan for Longwalls 21 to 24. 1 April 2021 – Extraction Plan approved. 25 June 2021 – provided with request to shorten Longwalls 22, 23 and 24. 2 September 2021 – approved longwall shortening request. 19 October 2022 – WCPL met with DPE who approved an approximate 27 m extension to Longwall 23. 	 No issues raised to date.
NSW Resources Regulator	 2 May 2017 – submission on the South Bates Extension Modification EA raised no issues. December 2017 – lodgement of MOP (2018-2020) including Longwalls 17 to 21. January, February and March 2018 – consultation on first workings for Longwalls 17 to 21. 1 February 2018 – approval of MOP (2018-2020). 23 October 2019 – lodgement of MOP (2019-2020) including Longwalls 17 to 21. 11 November 2019 – approval of MOP (2019-2020). 29 May 2020 – WCPL requested confirmation that the first workings for Longwalls 22 to 24 were designed to be long-term stable and non-subsiding. 7 July 2020 – the RR indicated satisfaction with the first workings for Longwall 22 to 24 (including minor change). July 2020 – provided with a copy of the Extraction Plan for Longwalls 21 to 24. 	No issues raised to date.
NSW Environment Protection Authority (EPA)	 2 May 2017 – submission on the South Bates Extension Modification EA raised no subsidence-related issues. 3 March 2020 – consulted regarding proposed approach to management of Extraction Plan process in relation to Phase 2 of the United Wambo Joint Venture Project. 20 March 2020 – provided with draft Water Management Plan. 9 April 2020 – meeting to discuss water related matters (including the Longwalls 21 to 24 Extraction Plan). July 2020 – provided with a copy of the Extraction Plan for Longwalls 21 to 24. 	 No issues raised to date.

 Table 8

 Summary of Consultation with Government Agencies

Agency	Consultation Conducted	Key Issues Raised
NSW Biodiversity and Conservation Division (BCD)	 3 May 2017 – submission on the South Bates Extension Modification EA requested implementation of monitoring and management measures. 20 March 2020 – draft revised BMP provided. 23 March 2020 – draft revised HMP provided. 3 May 2020 – BCD advised it would not be providing comments on the HMP. 3 May 2020 – BCD provided comments on the draft revised BMP. July 2020 – provided with a copy of the Extraction Plan for Longwalls 21 to 24, incorporating changes to address BCD comments. 	 Revision of HMP in consultation with Aboriginal stakeholders (Section 2.3.4 and Appendix D). Allowance for offsets for unexpected mine subsidence events (Section 3.3 and Appendix C). Monitoring of cliffs associated with the Wollemi National Park escarpment (Section 3.3 and Appendix C).
Heritage Division, within BCD	 2 May 2017 – submission on the South Bates Extension Modification EA requested a condition requiring archival recoding of the Whynot homestead and outbuildings. July 2020 – provided with a copy of the Extraction Plan for Longwalls 21 to 24. 	Archival recoding of the Whynot homestead and outbuildings (Section 3.4).
DPIE – Water (also NSW Natural Resources Access Regulator [NRAR])	 January 2017 – provided with Water Management Plan for Longwalls 11 to 16. 29 June 2017, 12 October 2017, 2 November 2017 – submissions on the South Bates Extension Modification EA and Responses to Submissions. 3 March 2020 – consulted regarding proposed approach to management of Extraction Plan process in relation to Phase 2 of the United Wambo Joint Venture Project. 20 March 2020 – provided with draft Water Management Plan. 9 April 2020 – meeting to discuss water related matters (including the Longwalls 21 to 24 Extraction Plan). July 2020 – provided with a copy of the Extraction Plan for Longwalls 21 to 24. 	 Augmentation of the surface water and groundwater monitoring programs (Section 3.1 and Appendix A). Impacts on groundwater dependent ecosystems on the natural section of North Wambo Creek (refer Section 3.1 and Attachment 3). Accounting of passive take of water against licences held/required (refer Section 1.4 of the GWMP in Appendix A).
Department of Primary Industries – Fisheries (DPI Fisheries)	 29 June 2017 – submission on South Bates Extension Modification EA from DPI included no concerns raised by DPI Fisheries. July 2020 – provided with a copy of the Extraction Plan for Longwalls 21 to 24. 	No issues raised to date.
Subsidence Advisory NSW	 6 July 2017 – submission on South Bates Extension Modification EA raised no issues. July 2020 – provided with a copy of the Extraction Plan for Longwalls 21 to 24. 	 No issues raised to date.

 Table 8 (continued)

 Summary of Consultation with Government Agencies

Management Plan	Agencies	Date Distributed
Water Management Plan (WMP)	DPIE-Water, EPA, NRAR	20 March 2020
	DPIE, DPIE-Water, EPA	July 2020
Biodiversity Management Plan (BMP)	BCD, AWE	20 March 2020
	DPIE, BCD	July 2020
Heritage Management Plan (HMP)	Registered Aboriginal Parties	23 March 2020
	BCD, Heritage Division (BCD)	23 March 2020
	DPIE, BCD, Heritage Division (BCD)	July 2020
Subsidence Monitoring Program (SMP)	NSW Resources Regulator	July 2020

Table 9Management Plans Distributed for Comment

AWE = Commonwealth Department of Agriculture, Water and the Environment.

2.3.2 Infrastructure Owners

All infrastructure within the Longwalls 21 to 24 Application Area is owned by WCPL and there are no other relevant infrastructure owners.

2.3.3 Public Consultation

The consultation approach for the Extraction Plan reflects that the Application Area is wholly within WCPL-owned land.

The Community Consultative Committee (CCC) was consulted during the preparation of the South Bates Extension Modification EA (DA 305-7-2003 MOD 17) and receive regular updates on the current status of underground mining operations at the Wambo Coal Mine.

An electronic copy of the Extraction Plan will be distributed to the members of the CCC for consultation purposes and the final Extraction Plan will be placed on the WCPL website.

2.3.4 Consultation with Aboriginal Stakeholders

Aboriginal stakeholders were consulted on the management of Aboriginal sites associated with Longwalls 21 to 24 through the preparation of an Aboriginal Cultural Heritage Assessment (ACHA) that accompanied the South Bates Extension Modification EA (DA 305-7-2003 MOD 17) and associated application for an AHIP (AHIP #C0003213). Consultation for the ACHA and AHIP was conducted in accordance with the OEH policy *Aboriginal Cultural Heritage Consultation Requirements for Proponents* (DECCW, 2010) and Condition B87, Schedule 2 of the Development Consent (DA 305-7-2003).

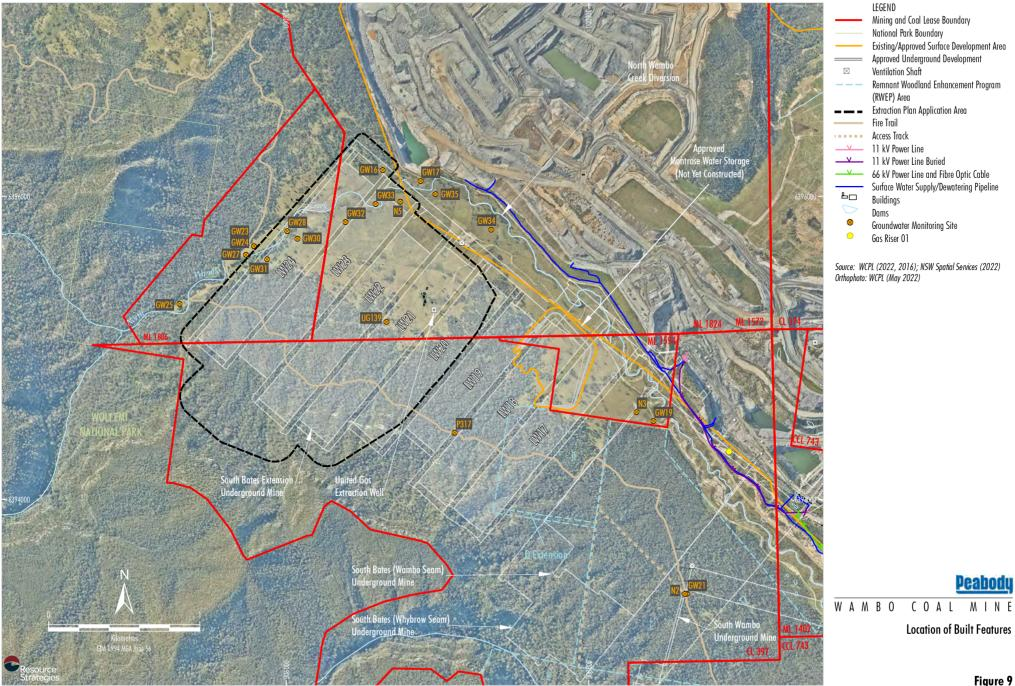
A draft version of the complex-wide HMP (incorporating management associated with Longwalls 21 to 24) was provided to Aboriginal parties registered at the Wambo Coal Mine in March 2020 for their review and comment (**Appendix D**). No comments from Aboriginal parties were received.

3 SUBSIDENCE MANAGEMENT AND MONITORING

Surface and sub-surface features within, or in the vicinity of, the Longwalls 21 to 24 Application Area are listed in **Table 10**. These features may be potentially impacted by the secondary extraction of Longwalls 21 to 24. The locations of built features are shown in **Figure 9** and environmental features are shown in **Figures 3 and 10**. Descriptions of each of these features are contained within the relevant management plan referenced in **Table 10**.

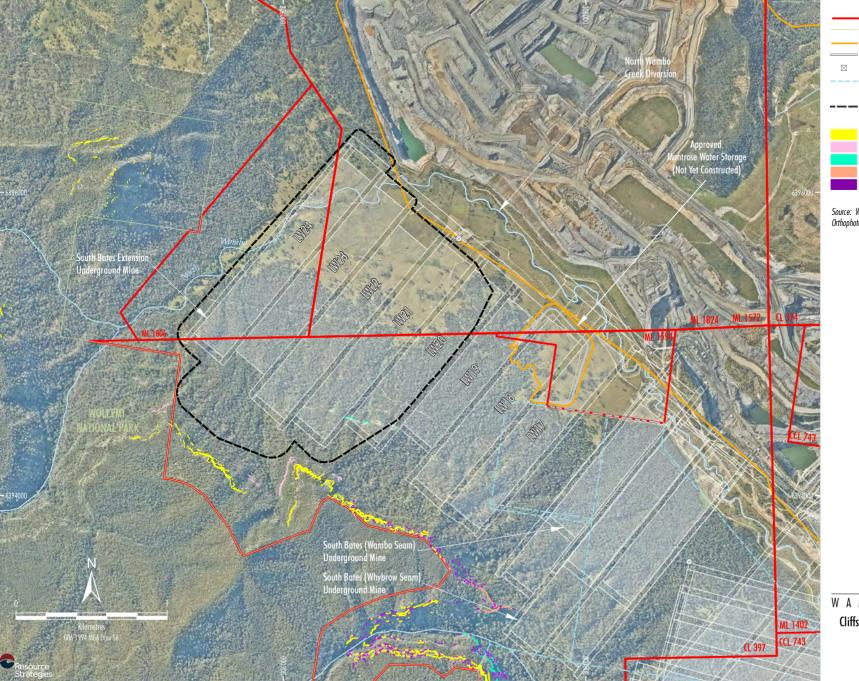
Table 10 Surface and Sub-surface Features

Feature	Section/Management Plan Reference		
Natural Features			
North Wambo Creek	Section 3.1 and WMP		
Permian aquifers	(Appendix A)		
Ephemeral drainage lines			
Threatened and protected species	Section 3.3 and BMP		
Natural vegetation	(Appendix C)		
Low level cliffs	Section 3.2 and LMP		
Intermediate level cliffs	(Appendix B)		
Cliffs associated with the Wollemi National Park escarpment			
Steep slopes			
Farm Land and Facilities			
Use of WCPL-owned land for agistment	Section 3.2 and LMP		
Fences and gates	(Appendix B)		
Mine Infrastructure			
North Wambo Creek Diversion	Section 3.1 and WMP (Appendix A)		
11 kilovolt (kV) powerline	Section 3.5 and BFMP		
Ventilation shaft for South Bates Extension Underground Mine	(Appendix E)		
Groundwater monitoring bores			
Montrose West Open Cut pit walls and emplacement areas			
Fences			
Exploration bores and gas wells			
Roads (all types)			
Wells or bores			
Farm dams			
Exploration plant that may be located in the area			
Drainage culverts			
Farm buildings or sheds			
Tanks			
House (Whynot Homestead)	Section 3.4 and HMP (Appendix D)		
Areas of Archaeological and/or Heritage Significance			
Artefact scatters, isolated finds	Section 3.4 and HMP		
Rock shelters with potential archaeological deposits (PADs)	(Appendix D)		
Scarred trees			



WAM-09-15_SBX EP_LW23 Extension_207A

Figure 9



 Mining and Coal Lease Boundary

 Mational Park Boundary

 Existing/Approved Surface Development Area

 Approved Underground Development

 Ventilation Shaft

 Remnant Woodland Enhancement Program (RWEP) Area

 Extraction Plan Application Area <u>Cliffs</u>

 Cliffs associated with Wollemi National Park Escarpment Intermediate Level Cliffs

 Low Level Cliffs

 Spur

 Minor Cliffs

LEGEND

Source: WCPL (2022); MSEC (2020); NSW Spatial Services (2022) Orthophoto: WCPL (May 2022)



WAM-09-15_SBX EP_LW23 Extension_208A

The Longwalls 21 to 24 Application Area is located wholly within the Patrick Plains Mine Subsidence District (proclaimed 2 July 1980 and revised on 7 July 2017). Fences, gates, and tracks are the only man-made structures in the Longwalls 21 to 24 Application Area known to have been constructed prior to the declaration of the Mine Subsidence District.

The Longwalls 21 to 24 Application Area is wholly within WCPL-owned land and there are no relevant proposed developments within the Application Area proposed by other parties.

Wollemi National Park (and its escarpment) may be considered an area of environmental sensitivity. Longwalls 21 to 24 would meet the performance measures of negligible subsidence impacts and negligible environmental consequences for the Wollemi National Park.

Subsidence predictions and impact assessments for surface and sub-surface features have been provided in **Technical Report 1**. Management and monitoring actions for each feature are included in management plans as indicated in **Table 10** and summarised in **Sections 3.1 to 3.7**.

The component management plans to this Extraction Plan form part of WCPL's Environmental Management System for the Wambo Coal Mine as shown on **Figure 4**. In order to avoid duplication of existing Environmental Management Plans, these management plans reference components of the following existing plans:

- Water Management Plan (Version 2, approved November 2020), including:
 - Surface Water Management Plan (SWMP) (Version 2);
 - Groundwater Management Plan (GWMP) (Version 2);
 - United Wambo and Wambo Water Monitoring Program (Version 2); and
 - Erosion and Sediment Control Plan (ESCP) (Version 2).
- Biodiversity Management Plan (BMP) (complex-wide consolidated plan) (Version 2).
- Heritage Management Plan (HMP) (complex-wide consolidated plan) (revisions to the plan proposed as part of this Extraction Plan revision) (Version 1).
- Health Safety Management System (HSMS) as summarised in the HSMS Overview.

A summary of the proposed monitoring for the Extraction Plan is provided in **Section 3.8**.

3.1 WATER MANAGEMENT

3.1.1 Overview

The WMP is provided in **Appendix A**. The purpose and scope of the WMP are summarised below:

- Purpose: Management of potential environmental consequences of the proposed secondary workings described in the Extraction Plan on water resources.
- Scope: Surface water resources, groundwater resources and flooding within the Longwalls 21 to 24 Application Area (**Figure 3**).

The WMP references components of the SWMP and GWMP.

3.1.2 Key Water Issues, Monitoring and Management Measures

The key issues relating to subsidence impacts on surface water resources, groundwater resources and flooding described in the WMP and the relevant monitoring and management measures are summarised in **Table 11**.

The WMP addresses monitoring and management measures for ephemeral drainage lines in the Longwalls 21 to 24 Application Area.

The WMP also address monitoring and management measures for the North Wambo Creek and North Wambo Creek Diversion, a constructed water control structure for the Wambo Coal Mine. A summary of potential impacts on North Wambo Creek and North Wambo Creek Diversion is provided in **Section 2.1.2**, with further detail provided by Alluvium (**Technical Report 3**).

Alluvium (2020) reviewed the current subsidence and diversion monitoring program in the SWMP and recommended the installation of six additional subsidence and diversion monitoring points and nine additional groundwater monitoring sites (GW27 to GW35¹) along North Wambo Creek.

SLR (2020) reviewed the current groundwater monitoring program and concluded it provides appropriate and sufficient coverage for Longwalls 21 to 24, but included recommendations for ongoing review of the condition of the bores to ensure bores are not impacted by subsidence. The bores should be remediated/replaced as required, to maintain a long-term monitoring network.

As required by Condition B65, Schedule 2 of the Development Consent (DA 305-7-2003), this Extraction Plan takes into account the findings of the Groundwater Dependent Ecosystem Study required under Condition B64, Schedule 2 of the Development Consent (DA 305-7-2003) and the monitoring results obtained to date from GW23, GW24, GW25, P317 and UG139.

If monitoring results that indicate a change to the monitoring or management program for the South Bates Extension Underground Mine are obtained prior to the extraction of Longwall 23 from these monitoring sites or the additional monitoring sites that WCPL will install along North Wambo Creek, this Extraction Plan would be updated accordingly.

3.1.3 Assessment of Performance Indicators and Measures

Performance indicators developed for the subsidence impact performance measures relating to water are presented in the WMP and are summarised in **Table 12**. Monitoring conducted to inform the assessment of the extraction of Longwalls 21 to 24 against these performance indicators is summarised in **Section 3.8** and **Appendix H**.

The procedure followed to assess the extraction of Longwalls 21 to 24 against the performance indicators and performance measures is outlined in **Figure 11** and described in detail in **Appendix A**.

3.1.4 Contingency Plan

In the event that the subsidence impact performance measures relating to water, summarised in **Table 12**, are considered to have been exceeded or are likely to be exceeded, WCPL will implement a Contingency Plan as described in **Section 4.1**. Potential contingency measures for the performance measures relating to water are outlined in **Table 12**.

¹ Monitoring of GW29 was discontinued as it was established that GW30 was more accurate.

Table 11Water Management Issues Associated with the Extraction of Longwalls 21 to 24

Issue	Approved Impact	Revised Impact	Monitoring	Management			
Surface Wat	Surface Water						
North Wambo Creek	 Creation of ephemeral or semi-permanent pools.¹ Potential for surface cracking above Longwalls 23 and 24 (similar to that observed above Longwall 11) and minor cracking along the section of the North Wambo Creek not located directly above the longwalls.¹ Potential for changes in grade and increased scour (and associated suspended solids) prior to the implementation of scour protection works.¹ Potential for increased leakage from the North Wambo Creek prior to crack remediation works.¹ 	 Potential for surface cracking and heaving above Longwalls 23 and 24 (similar to that observed above Longwall 11) and minor cracking along the section of the North Wambo Creek not located directly above the longwalls.^{2, 3} Creation of two topographical depressions along the North Wambo Creek directly above Longwalls 23 and 24. The depressions are estimated to be up to 1.4 m deep, with overall lengths up to 300 m.^{2, 3} Potential for increased connectivity between the workings and the North Wambo Creek.^{2, 3} Possible meander cutoff could develop across the Longwalls 23 and 24 pillar towards the finishing (north-eastern) end of the panels.^{2, 3} 	 Monitoring of subsidence in accordance with the Subsidence Monitoring Program (Appendix H). Subsidence and diversion monitoring program in accordance with the SWMP, including: surface water quality and flow monitoring; monitoring of the Index of Diversion Condition (IDC); Landscape Function Analysis (LFA) monitoring; riparian vegetation assessment; aerial photography analysis; analysis of long and cross-section surveys; and reviews of the geomorphic condition and assessment of efficacy of subsidence management or rehabilitation works. Monitoring in accordance with the GWMP, including inflows to underground workings. Weekly visual inspections when extraction is occurring within 100 m of North Wambo Creek. Visual inspection of surface areas which required remediation in accordance with the LMP (Appendix B). 	 Stockpile sufficient materials and make equipment and necessary resources available for sealing any surface cracks (particularly in areas that are predicted to be ponded) and installation of scour protection works. Remediation of surface cracks along North Wambo Creek and in other areas where practicable using conventional earthmoving equipment. Installation of scour protection works in areas that may be vulnerable to scour following completion of subsidence. Stabilisation of any areas of surface cracking or erosion, using erosion protection measures (e.g. vegetation planting). Review of remediation measures and implementation of additional measures if required. Review of areas that may be vulnerable to instabilities along North Wambo Creek and North Wambo Creek and North Wambo Creek Diversion and implementation of vegetation management and channel stabilisation measures if necessary. Implementation of the response plans outlined in the SWMP. 			

EP LW21-24	Rev E	December 2022	Page 38

Issue	Approved Impact	Revised Impact	Monitoring	Management			
Surface Wa	Surface Water (continued)						
Ephemeral Drainage Lines	 Localised increased ponding and surface cracking.¹ 	• Impacts resulting from the extraction of Longwalls 21 to 24 will be consistent with those presented in the South Bates Extension Modification EA. ^{2, 3}	 Visual inspection of drainage line flow paths for evidence of erosion or channelisation following a rainfall event of greater than 40 mm in 24 hours.⁵ 	 Implementation of the response plans outlined in the SWMP. Post-subsidence assessment of impacts to Stony Creek and other ephemeral drainage lines and implementation of any minor remedial works. 			
Groundwat	er		•				
Permian Aquifers	 Dewatering of the Permian aquifer and lowering of groundwater levels.¹ Impact on Permian water quality through mining will not be detrimental to the area.¹ 	• Impacts resulting from the extraction of Longwalls 21 to 24 will be consistent with those presented in the South Bates Extension Modification EA. ⁴	Monitoring in accordance with the GWMP.	 Implementation of the response plans outlined in the GWMP. 			

Table 11 (Continued)Water Management Issues Associated with the Extraction of Longwalls 21 to 24

¹ After the South Bates Extension Modification EA (WCPL, 2017).

² After Alluvium (**Technical Report 3**).

³ After MSEC (**Technical Report 1**).

⁴ After SLR (**Technical Report 2**).

⁵ Inspection to occur once access is practicably available following the rainfall event. Inspections would not occur for subsequent rainfall events within 7 days of previous inspection.

EP LW21-24	Rev E	December 2022	Page 39

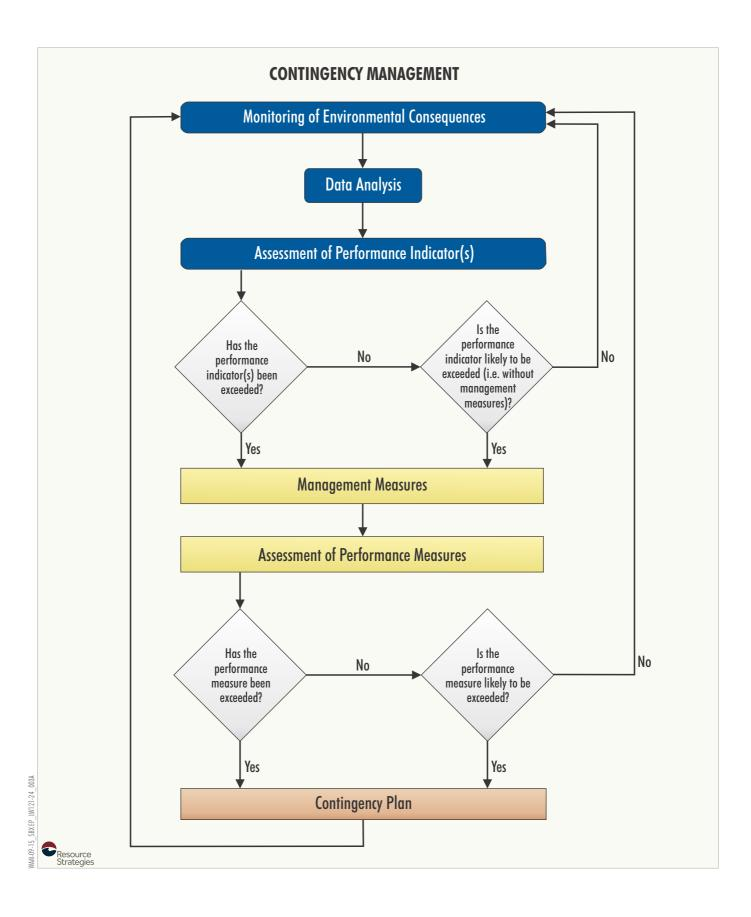
 Table 12

 Water Performance Measures, Performance Indicators and Contingency Measures for Longwalls 21 to 24

Performance Measure	Performance Indicator(s)	Relevant Management and Contingency Measures
Wollombi Brook Negligible subsidence impacts and environmental consequences.	 The performance indicators will be considered to have been exceeded if the surface water quality in Wollombi Brook exceeds the surface water quality criteria in the SWMP. The performance indicators will be considered to have been exceeded if the groundwater levels in alluvial bores exceed the groundwater 	water monitoring data and hydrological and/or hydrogeological analysis.
	 level criteria in the GWMP. The performance indicators will be considered to have been exceeded if the groundwater quality in alluvial bores exceeds the groundwater quality criteria in the GWMP. 	 a Contingency Plan, which may include: Implementation of stream flow loss remediation techniques (e.g. injection grouting or installation of a geomembrane).
Release of water from the site only in accordance with EPL requirements.	• The performance indicator will be considered to have been exceeded if water is released from the site, and it is not in accordance with the EPL requirements.	 Provision of offsets (i.e. retirement of an equivalent volume of water licence). Implementation of erosion and sediment control measures and stabilisation techniques.
		 Additional monitoring (e.g. increase in monitoring frequency).
		 Consideration of changes to longwall extraction geometry in consultation with relevant regulatory authorities.

EP LW21-24	Rev E
------------	-------

December 2022



Peabody

W A M B O C O A L M I N E Monitoring of Environmental Consequences against Performance Indicators and Measures

3.2 LAND MANAGEMENT

3.2.1 Overview

The LMP is provided in **Appendix B**. The purpose and scope of the LMP are summarised below:

- **Purpose:** Management of potential environmental consequences of the proposed secondary workings described in the Extraction Plan on land in general (including cliffs).
- **Scope:** Land in general within the Longwalls 21 to 24 Application Area and cliffs in the vicinity of the Longwalls 21 to 24 Application Area (**Figure 3**).

The LMP references components of the ESCP.

3.2.2 Key Land Issues, Monitoring and Management Measures

The Longwalls 21 to 24 Application Area is wholly located on WCPL-owned land. Land uses include the North Wambo Creek Diversion, RWEP areas and, occasionally, the agistment of stock.

MSEC (2017) identified cliffs near the Wollemi National Park escarpment and over Longwalls 17 to 25 using Light Detection and Ranging (LiDAR) and separated them into three categories to assess the effects of subsidence on each separately: cliffs associated with the Wollemi National Park escarpment, intermediate level cliffs and low level cliffs (directly overlying Longwalls 20 and 21). The locations of these cliffs are shown on **Figure 10**.

MSEC (**Technical Report 1**) notes that it is difficult to assess the likelihood of cliff instabilities based upon predicted subsidence effects, as the likelihood of a cliff being unstable is dependent on a number of factors which are difficult to fully quantify.

Therefore, MSEC based its assessment on case studies where longwalls have been extracted directly beneath cliffs having similar mine subsidence parameters (i.e. similar depths of cover, similar cliff sizes and proximities, etc.). It is expected that:

- the cliffs associated with the Wollemi National Park escarpment and the intermediate level cliffs will be unlikely to experience any adverse impacts; and
- approximately 3% to 5% of the total face areas of the low level cliffs located directly above Longwalls 20 and 21 could be impacted.²

Potential impacts on agricultural activities within the Longwalls 21 to 24 Application Area include:

- possible injury to persons undertaking agricultural activities;
- possible injury to livestock caused by surface cracking; and
- loss of integrity of stock fences.

The key issues relating to subsidence impacts on land in general described in the LMP and the relevant monitoring and management measures are summarised in **Table 13**.

² The total length of the low level cliffs is approximately 150 m (MSEC, 2020). The predicted impacts equate to a length of disturbance of approximately 15 m, or a face area of disturbance of approximately 100 square metres.

Issue	Approved Impact	Revised Impact	Monitoring	Management
Land Use Land Capability Steep Slopes	 Surface cracking.¹ Increased erosion.¹ Ponding of surface water in areas where isolated depressions form.¹ Increased depth and duration of inundation during flood events.¹ 	 Impacts resulting from the extraction of Longwalls 21 to 24 will be consistent with those presented in the South Bates Extension Modification EA.³ 	 Monitoring of subsidence in accordance with the Subsidence Monitoring Program (Appendix H). Visual observations of fences. Visual observations of the ground surface. 	 Notification to agistees of areas of longwall mining and active subsidence, and exclusion of agistment grazing from areas where surface cracking presents a reasonable risk to people and/or livestock. Remediation of surface cracks² where practicable using conventional earthmoving equipment (e.g. a backhoe), including: infilling of surface cracks with soil or other suitable materials; or locally regrading and re-compacting the surface. Repair of fences prior to allowing access for agistment grazing. Stabilisation of any areas of surface cracking using erosion protection measures (e.g. vegetation planting). Drainage works and rehabilitation of subsidence troughs (i.e. areas of induced ponding) as necessary. Management measures in accordance with the ESCP.

Table 13Land Management Issues Associated with the Extraction of Longwalls 21 to 24

Issue	Approved Impact	Revised Impact	Monitoring	Management
Wollemi National Park Escarpment and Intermediate Level Cliffs	 The cliffs associated with the Wollemi National Park escarpment and the intermediate level cliffs will be unlikely to experience any adverse impacts.¹ The predicted subsidence effects for the cliffs associated with the Wollemi National Park escarpment are less than 20 mm (i.e. "no" vertical subsidence).¹ The predicted subsidence effects for the intermediate level cliffs are up to 30 mm.¹ 	• Impacts resulting from the extraction of Longwalls 21 to 24 will be consistent with those presented in the South Bates Extension Modification EA. ³	 Visual observations of cliffs for signs of recent rock fall and/or instability (high definition video/photos recorded via an unmanned aerial vehicle [UAV]). 	 Relevant management and contingency measures if the performance measure has been exceeded are addressed in the BMP (Section 3.3).
Low Level Cliffs	• Approximately 3 to 5% of the total face areas of the low level cliffs located directly above Longwalls 20 and 21 could be impacted. ¹	• Impacts resulting from the extraction of Longwalls 21 to 24 will be consistent with those presented in the South Bates Extension Modification EA. ³	 Visual observations of cliffs for signs of recent rock fall and/or instability (high definition video/photos recorded via an UAV). 	 Measures to stabilise/mitigate impacts to rock faces/cliffs if considered beneficial and practicable in consultation with relevant regulatory agencies (e.g. artificial rock support, standing supports, dislodgement of remaining loose rock, etc.). Relevant management and contingency measures, if the performance measure has been exceeded, are addressed in the BMP (Section 3.3).
Surface Water	• Addressed in Section 3.1.	• Addressed in Section 3.1.	• Addressed in Section 3.1.	• Addressed in Section 3.1.

Table 13 (Continued)Land Management Issues Associated with the Extraction of Longwalls 21 to 24

¹ After the South Bates Extension Modification EA (WCPL, 2017).

² Minor cracks that develop are not expected to require remediation as geomorphologic process will result in natural filling of these cracks over time.

³ After MSEC (**Technical Report 1**).

December 2022

3.2.3 Assessment of Performance Indicators and Measures

The performance indicator for the performance measure relating to low level cliffs will be considered to have been exceeded if impacts to low level cliffs are identified (i.e. new rockfall, displacement or dislodgement of boulders or slabs or fracturing). Monitoring conducted to inform the assessment of the extraction of Longwalls 21 to 24 against these performance indicators is summarised in **Section 3.8** and **Appendix H**.

If data analysis indicates the performance indicator has been exceeded or is likely to be exceeded, an assessment will be made against the performance measure. This assessment will include relevant geotechnical and/or subsidence investigations to determine if:

- the impact(s) cumulatively affect more than 5% of the total face area; and
- the impact(s) can be attributed to the extraction of Longwalls 21 to 24 (or previous longwalls).

If the performance measure is considered to have been exceeded, the Contingency Plan will be implemented. If data analysis indicates that the performance measure has not been exceeded, WCPL will continue monitoring.

The performance measure relating to the Wollemi National Park and associated escarpment is addressed in the BMP (Section 3.3).

3.2.4 Contingency Plan

WCPL will implement a Contingency Plan as described in **Section 4.1**, in the event that:

- subsidence impacts to land in general have occurred and are not effectively mitigated by the management measures summarised in **Table 13**; and/or
- the subsidence impact performance measure related to low level cliffs (summarised in **Section 3.2.3**) is considered to have been exceeded or is likely to be exceeded.

3.3 BIODIVERSITY MANAGEMENT

3.3.1 Overview

The BMP is provided in **Appendix C**. The purpose and scope of the BMP are summarised below:

- **Purpose:** Management strategies, procedures, controls and monitoring programs required to manage flora and fauna at the Wambo Coal Mine, including management of potential environmental consequences of the proposed secondary workings described in this Extraction Plan.
- Scope: All activities undertaken within WCPL's mining authorisations and approved mining areas that may impact on biodiversity (including the Longwalls 21 to 24 Application Area) as well as biodiversity in WCPL's RWEP areas and open cut revegetation areas.

3.3.2 Key Biodiversity Issues, Monitoring and Management Measures

The key issues relating to subsidence impacts on biodiversity are described in the BMP and the relevant monitoring and management measures are summarised in **Table 14**.

FloraSearch (2017) recorded the following threatened communities above the South Bates Extension Underground Mine:

- one critically endangered ecological community (CEEC) listed under the Commonwealth *Environment Protection and Biodiversity Conservation Act, 1999* (EPBC Act) (*Central Hunter Valley Eucalypt Forest and Woodland*); and
- two endangered ecological communities (EECs) listed under the former NSW Threatened Species Conservation Act, 1995 (Central Hunter Grey Box Ironbark Woodland in the New South Wales North Coast and Sydney Basin Bioregions and the Hunter Lowland Redgum Forest in the Sydney Basin and New South Wales North Coast Bioregions).

Hunter Lowland Redgum Forest does not overlie Longwalls 21 to 24 and is not expected to experience any impacts as a result of the extraction of these longwalls.

In the South Bates Extension Underground Mine area, the *Central Hunter Grey Box – Ironbark Woodland in the New South Wales North Coast and Sydney Basin Bioregions* EEC is equivalent to the *Central Hunter Valley Eucalypt Forest and Woodland* CEEC (listed under the EPBC Act), and is collectively referred to as the Central Hunter Grey Box – Ironbark Woodland EEC/CEEC.

No listed threatened flora species or populations have been found in targeted searches or other sampling conducted over the South Bates Extension Underground Mine area (WCPL, 2017).

3.3.3 Assessment of Performance Indicators and Measures

Performance indicators developed for the subsidence impact performance measures relating to biodiversity relevant to the extraction of Longwalls 21 to 24 are presented in the BMP and are summarised in **Table 15**. Monitoring conducted to inform the assessment of the extraction of Longwalls 21 to 24 against these performance indicators is summarised in **Section 3.8** and **Appendix H**.

The procedure followed to assess the extraction of Longwalls 21 to 24 against the performance indicators and performance measures is outlined in **Figure 11** and described in detail in **Appendix C**.

As described in **Appendix C**, monitoring of environmental consequences against performance indicators and measures relating to the Warkworth Sands Woodland Community and the White Box, Yellow Box, Blakely's Red Gum Woodland/Grassy White Box Woodland Community is not considered necessary for Longwalls 21 to 24. Monitoring relevant to these communities will be addressed in subsequent Extraction Plans.

3.3.4 Contingency Plan

In the event that the subsidence impact performance measures relating to biodiversity summarised in **Table 15** are considered to have been exceeded or are likely to be exceeded, WCPL will implement a Contingency Plan as described in **Section 4.1**. Potential contingency measures for the performance measures relating to biodiversity relevant to the extraction of Longwalls 21 to 24 are outlined in **Table 15**.

 Table 14

 Biodiversity Management Issues Associated with the Extraction of Longwalls 21 to 24

Issue	Approved Impact	Revised Impact	Monitoring	Management
Flora	 Ponding of surface water in areas where isolated depressions form.¹ A change in flora species composition and structure expected to occur as a result of increased ponding, which is likely to occur along and adjacent to the North Wambo Creek Diversion and other ephemeral drainage lines (where remnant vegetation is absent).¹ Impacts are unlikely to place any threatened flora species, populations, ecological communities, or their habitats at risk of extinction.¹ 	 Topographical depressions previously predicted to coincide with vegetation no longer coincide with any mapped woodland.² As no ponding coinciding with vegetation is predicted, no change in flora species composition and structure is expected to occur along and adjacent to the North Wambo Creek Diversion and other ephemeral drainage lines (where remnant vegetation is absent). Other impacts resulting from the extraction of Longwalls 21 to 24 will be consistent with those presented in the South Bates Extension Modification EA.² 	 Monitoring of subsidence in accordance with the Subsidence Monitoring Program (Appendix H). Monitoring in accordance with the BMP. This monitoring includes: monitoring of revegetation of disturbance areas (including areas subject to subsidence from underground mining); monitoring of the RWEP areas; and riparian zone monitoring transects. 	 The Vegetation Clearance Protocol (VCP), described in the BMP. The Threatened Species Management Protocol (TSMP), described in the BMP. Management measures for the RWEP areas, described in the BMP. Rehabilitation as described in the MOP.
Fauna	• Impacts are unlikely to affect any threatened fauna species to the extent of undermining the viability of a local population of that species. ¹	Impacts resulting from the extraction of Longwalls 21 to 24 will be consistent with those presented in the South Bates Extension Modification EA. ²	 Visual inspections as described in Section 3.8, the BMP and the Subsidence Monitoring Program (Appendix H). 	
Aquatic Ecosystems	• Alterations to aquatic habitat due to the approved operations are unlikely to significantly alter the macroinvertebrate or fish community composition, or the conservation values of North Wambo Creek. ¹	• Impacts resulting from the extraction of Longwalls 21 to 24 will be consistent with those presented in the South Bates Extension Modification EA. ²		

EP LW21-24	Rev E	December 2022	Page 47

Issue	Approved Impact	Revised Impact	Monitoring	Management
Conservation Areas (including the proposed Wambo offset area under SSD 7142)	Negligible reduction to previously identified biodiversity credits.	 Impacts resulting from the extraction of Longwalls 21 to 24 will be consistent with those presented in the South Bates Extension Modification EA.² 	 Monitoring of subsidence in accordance with the Subsidence Monitoring Program (Appendix H). Monitoring in accordance with the BMP. This monitoring includes: monitoring of revegetation of disturbance areas (including areas subject to subsidence from underground mining); monitoring of the RWEP areas; and riparian zone monitoring transects. 	 An assessment of the biodiversity credits provided by the proposed Wambo offset area under SSD 7142 will be undertaken by an accredited assessor within two years of the completion of subsidence at the South Bates Extension Underground Mine.
			 Visual inspections as described in Section 3.8, the BMP and the Subsidence Monitoring Program (Appendix H). 	
Wollemi National Park	 No material subsidence to the Wollemi National Park.1 	• Impacts resulting from the extraction of Longwalls 21 to 24 will be consistent with those presented in the South Bates Extension Modification EA. ²	 Visual observations of cliffs for signs of recent rock fall and/or instability (high definition video/photos recorded via an UAV). 	• If monitoring detects impacts resulting from the extraction of Longwalls 21 to 24, relevant management and contingency measures presented in the BMP and summarised in Table 15 will be implemented.

 Table 14 (Continued)

 Biodiversity Management Issues Associated with the Extraction of Longwalls 21 to 24

After the South Bates Extension Modification EA (WCPL, 2017).

² After MSEC (**Technical Report 1**).

1

EP	LW21	-24
----	------	-----

December 2022

 Table 15

 Biodiversity Performance Measures, Performance Indicators and Contingency Measures for Longwalls 21 to 24

Performance Measure	Performance Indicator(s)	Relevant Management and Contingency Measures
Wollemi National Park Negligible subsidence impacts and environmental consequences.	 The performance indicators will be considered to have been exceeded if conventional vertical subsidence exceeds 20 mm or the limit of survey accuracy (whichever is greater) at the base of the Wollemi National Park escarpment. The performance indicators will be considered to have been exceeded if visual inspections identify cliff or rock face instability at the Wollemi National Park escarpment. 	 Consider whether the performance measure has been exceeded. If the performance measure has been exceeded, implement a Contingency Plan, which may include: Implementation of erosion and sediment control measures and stabilisation techniques. Scaling/dislodgement/removal of remaining loose rock. Measures to improve the aesthetic values if cliff instability occurs (e.g. planting of endemic native vegetation at the base of the escarpment). Additional monitoring (e.g. increase in monitoring frequency). Consideration of changes to longwall extraction geometry in consultation with relevant regulatory authorities. Offset in accordance with Condition 22, Schedule 4 of the Development Consent (DA 305-7-2003).
Central Hunter Valley Eucalypt Forest and Woodland Ecological Community Minor cracking and ponding of the land surface or other impact. Negligible environmental consequences.	The performance indicator will be considered to have been exceeded if annual monitoring at flora monitoring sites or bird monitoring sites above Longwalls 21 to 24 indicate a statistically significant downward trend or change between monitoring periods not observed at analogue/reference sites.	 Consider whether the performance measure has been exceeded. If the performance measure has been exceeded, implement a Contingency Plan, which may include: Filling of minor cracks with appropriate material (e.g. soil or mulch) to avoid the creation of drainage channels. Re-grading of isolated depressions or highpoints and revegetation. Re-grading of slopes to minimise the potential for erosion. Remediation of creek beds to minimise bank and headwater erosion. Revegetation with monitoring in accordance with the MOP. Additional monitoring (e.g. increase in monitoring frequency). Offset in accordance with Condition 22, Schedule 4 of the Development Consent (DA 305-7-2003).

EP LW21-24	Rev E	December 2022	Page 49

 Table 15 (Continued)

 Biodiversity Performance Measures, Performance Indicators and Contingency Measures for Longwalls 21 to 24

Performance Measure	Performance Indicator(s)	Relevant Management and Contingency Measures
Conservation Areas (including the proposed	 The performance indicator will be considered to have been exceeded if annual monitoring at flora monitoring sites or bird 	Consider whether the performance measure has been exceeded.
Wambo offset area under SSD 7142)	monitoring sites within RWEAs A, B, C, D, D Extension or E indicate a statistically significant downward trend or change between monitoring periods not observed at analogue/reference	If the performance measure has been exceeded, implement a Contingency Plan, which may include:
Negligible reduction to previously identified biodiversity credits.	sites.	 Filling of minor cracks with appropriate material (e.g. soil or mulch) to avoid the creation of drainage channels.
biodiversity elevate.		 Re-grading of isolated depressions or highpoints and revegetation.
		 Re-grading of slopes to minimise the potential for erosion.
		 Remediation of creek beds to minimise bank and headwater erosion.
		 Revegetation with monitoring in accordance with the MOP.
		 Additional monitoring (e.g. increase in monitoring frequency).
		 Offset in accordance with Condition B3 of the Development Consent (DA 305-7-2003).
	 The performance indicator will be considered to be exceeded if the assessment identifies a reduction to previously identified 	Consider whether the performance measure has been exceeded.
	biodiversity credits.	If the performance measure has been exceeded, implement a Contingency Plan, which may include:
		 Filling of minor cracks with appropriate material (e.g. soil or mulch) to avoid the creation of drainage channels.
		 Re-grading of isolated depressions or highpoints and revegetation.
		 Re-grading of slopes to minimise the potential for erosion.
		 Remediation of creek beds to minimise bank and headwater erosion.
		 Acquisition of sufficient additional biodiversity credits in accordance with the <i>Biodiversity Conservation Act</i>, 2016.

EP LW21-24	Rev E	December 2022	Page 50

3.4 HERITAGE MANAGEMENT

3.4.1 Overview

The HMP is provided in **Appendix D**. The purpose and scope of the HMP are summarised below:

- Purpose: Consolidated description of the management of Aboriginal heritage and historic heritage at the Wambo Coal Mine, incorporating the requirements of the existing AHIPs #2222, #C0001474, #C0002000 and #C0003213 and Development Consent (DA 305-7-2003), including management of potential environmental consequences of the proposed secondary workings described in the Extraction Plan on heritage sites or values.
- Scope: The extent of the Development Application area of the Development Consent (DA 305-7-2003).

3.4.2 Key Heritage Issues, Monitoring and Management Measures

There are no listed heritage items in the Longwalls 21 to 24 Application Area under the Australian Heritage Database (which incorporates the National Heritage List and the Commonwealth Heritage List); the NSW Heritage Inventory; or the *Singleton Local Environmental Plan 2013*.

The majority of the Longwalls 21 to 24 Application Area is covered by the Whynot property granted to Noah Long in 1906 and now owned by WCPL. There is a homestead, other outbuildings and fenced yards on the Whynot property that appear to date from the Federation Period (EJE Heritage, 2017). The buildings are not currently tenanted, are in a degraded state, and show signs of termite activity. An assessment of heritage significance (EJE Heritage, 2017) concluded that the Whynot property has little significance under any and all criteria within a local context.

The homestead and outbuildings on the Whynot property are located inside of the Longwalls 21 to 24 Application Area and are predicted to experience 1,800 mm vertical subsidence due to the extraction of Longwalls 21 to 24.

Aboriginal sites located by surveys are identified in WCPL's Aboriginal heritage site database and shown in the HMP.

The key issues relating to subsidence impacts on heritage sites and values described in the HMP and the relevant monitoring and management measures are summarised in **Table 16**.

3.4.3 Assessment of Performance Indicators and Measures

The Wambo Homestead Complex is located approximately 3.5 km south-east of Longwalls 17 to 25 and will experience no measurable subsidence from the South Bates Extension Underground Mine. Monitoring of consequences against performance indicators and measures relating to the Wambo Homestead Complex is not considered necessary for Longwalls 21 to 24. Monitoring and management measures for the Wambo Homestead Complex were addressed in previous Extraction Plans for the North Wambo Underground Mine.

Performance indicators developed for heritage sites and values relevant to the extraction of Longwalls 21 to 24 are presented in the HMP and are summarised in **Table 16**. Monitoring conducted to inform the assessment of the extraction of Longwalls 21 to 24 against the performance indicators is summarised in **Section 3.8** and **Appendix H**. The procedure followed to assess the extraction of Longwalls 21 to 24 against the performance indicators and performance measures is outlined in **Figure 11** and described in detail in **Appendix D**.

Table 16Heritage Management Issues Associated with the Extraction of Longwalls 21 to 24

Issue	Approved Impact	Revised Impact	Monitoring	Management
Aboriginal cultural heritage (Rock shelters with PAD, scarred tree, open artefact sites)	 Potential for impacts to rock shelter sites and potential scarred tree recorded above the South Bates Extension Underground Mine.¹ Potential for surface cracking and/or erosion in the vicinity of surface artefacts, although unlikely that the artefact scatters or isolated finds themselves would be adversely impacted.¹ Consent to damage or destroy all Aboriginal cultural heritage sites within the extent of AHIP #2222 and #C0003213. 	 Impacts resulting from the extraction of Longwalls 21 to 24 will be consistent with those presented in the South Bates Extension Modification EA.² Rock shelter Site 499 – possible for adverse impacts from Longwalls 21 to 24 (>25% probability).² Rock shelter Sites 504 – very unlikely for adverse impacts from Longwalls 21 to 24 (<10% probability).² Rock shelter Sites 503 – rare for adverse impacts from Longwalls 21 to 24 (<5% probability).² The previously reported scar tree (Wambo Site 324) has been reassessed as probably being of non-Aboriginal origin.² 	 Monthly visual observations of artefact scatters and isolated finds to identify any significant surface cracks and/or erosion in the vicinity of a site during extraction of longwall panels in immediate proximity to a site. Recording of the condition of Wambo Site 507 post-mining to identify instances of block/rock fall, cracking, opening of bedding planes, exfoliation and/or overhang collapse. Recording of the condition of Wambo Site 499 will occur after the extraction of Longwall 21. 	 Based on the recommendations of Kuskie (2017), artefact scatters, isolated finds, open context PADs, scarred trees and rock shelters with PAD will be left <i>in situ</i>. If subsidence monitoring identifies cracking or erosion proximal to a site, artefacts will be salvaged in accordance with the protocols in the HMP. WCPL will maintain a database of site locations and locate any surface activities to avoid impacts to Aboriginal sites where practicable. If a site is to be impacted by surface remediation activities and it is located within an AHIP area, that site will be salvaged in accordance with the HMP. WCPL will lodge updated Aboriginal Site Recording Forms and/or Aboriginal Site Impact Recording Forms with the BCD when required.

EP LW21-24	Rev E	December 2022

Table 16 (Continued)
Heritage Management Issues Associated with the Extraction of Longwalls 21 to 24

Issue	Approved Impact	Revised Impact	Monitoring	Management
Historic heritage (Whynot Homestead)	• The buildings associated with the Whynot property would be impacted by subsidence. The predicted ground movements could result in distortion of the timber frames of the homestead on the Whynot property, and it is possible that the structure could become unsafe due to its poor existing condition. Other structures on the property may also become unsafe due to subsidence movements and their current condition. ¹	Impacts resulting from the extraction of Longwalls 21 to 24 will be consistent with those presented in the South Bates Extension Modification EA. ²	 Structural assessment of the Whynot Homestead will be undertaken post-mining to assess if demolition is required. 	 The Whynot Homestead and outbuildings have been archivally recorded in accordance with accordance with the Development Consent (DA 305-7-2003) (condition now repealed). The Whynot Homestead will be fenced to prevent access prior to secondary extraction of Longwall 21. Demolition to be considered in the future if the structure(s) present an ongoing safety concern.

After the South Bates Extension Modification EA (WCPL, 2017).

² After MSEC (**Technical Report 1**).

1

EP LW21-24	Rev E	December 2022	Page 53

3.4.4 Contingency Plan

In the event that the impacts relating to Aboriginal cultural heritage summarised in **Table 16** are considered to have been exceeded or are likely to be exceeded, WCPL will implement a Contingency Plan as described in **Section 4.1**.

3.5 BUILT FEATURES MANAGEMENT

3.5.1 Overview

The BFMP is provided in **Appendix E**. The purpose and scope of the BFMP are summarised below:

- **Purpose:** Management of all public infrastructure and all classes of other built features for the proposed secondary workings described in the Extraction Plan.
- **Scope:** All public infrastructure and all other classes of built features within the Longwalls 21 to 24 Application Area (**Figure 9**).

The BFMP comprises one component plan, the WCPL Asset Management Plan (WAMP), which provides further detail on the management of WCPL assets.

3.5.2 Key Built Features Issues, Monitoring and Management Measures

Built features within the Longwalls 21 to 24 Application Area consist of a number of WCPL-owned assets (as described in **Table 10** and the WAMP) (**Figure 9**). The key issues relating to management of these built features in regard to subsidence impacts are described in the WAMP. A summary of the relevant monitoring and management measures for these built features is provided in **Table 17**.

The Longwalls 21 to 24 Application Area does not intersect the Notification Area of any Prescribed Dam gazetted under the *Dams Safety Act, 1978.*

There are two State survey control mark in the vicinity of the Longwalls 21 to 24 Application Area (MSEC, 2020). Under the *Surveying and Spatial Information Act, 2002*, survey marks cannot be displaced or damaged without a relevant authorisation. WCPL will manage the impacts of mine subsidence on these survey marks in consultation with NSW Spatial Services, including lodging a relevant application under the NSW Surveying and Spatial Information Regulation, 2017 as required by the Surveyor-General's Direction No. 11 Preservation of Survey Infrastructure.

3.5.3 Assessment of Performance Indicators and Measures

Performance indicators developed for the subsidence impact performance measures relating to built features relevant to the extraction of Longwalls 21 to 24 are presented in the WAMP and summarised in **Table 18**. Monitoring conducted to inform the assessment of the extraction of Longwalls 21 to 24 against these performance indicators is summarised in **Section 3.8** and **Appendix H**. The procedure followed to assess the extraction of Longwalls 21 to 24 against the performance indicators and performance measures is outlined in **Figure 11** and described in detail in **Appendix E**.

3.5.4 Contingency Plan

In the event that the subsidence impact performance measures relating to built features summarised in **Table 18** are considered to have been exceeded or are likely to be exceeded, WCPL will implement a Contingency Plan as described in **Section 4.1**.

EP LW21-24	Rev E

 Table 17

 Built Feature Management Issues Associated with the Extraction of Longwalls 21 to 24

Issue	Monitoring	Management
WCPL assets	 Monitoring of subsidence in accordance with the Subsidence Monitoring Program (Appendix H). Visual inspections as described in Section 3.8 and the Subsidence Monitoring Program (Appendix H). 	 Assessment of WCPL assets to identify modifications potentially required prior to subsidence. Assessment of bores and decommissioning and sealing prior to extraction if required (dependent on condition). Decommissioning of the disused United gas extraction well near the Whynot Homestead prior to secondary extraction of Longwall 21. Whynot Homestead will be fenced prior to secondary extraction of Longwall 21 to prevent access. Maintenance of safe access to WCPL assets such that WCPL personnel are able to undertake routine maintenance and remediation works as required. Implementation of communication protocols, including the provision of WCPL internal longwall panel status reports, to ensure internal WCPL stakeholders are aware of the longwall progression and are able to provide sufficient notification to relevant WCPL personnel regarding potential subsidence to WCPL assets. Posting of warning signs at suitable locations on roads and site access tracks and updating warning signs if a change to the WCPL asset is identified during monitoring. Provision of a 15 m separation barrier around the Montrose West Open Cut pit walls. Structural assessment of WCPL assets post-Longwalls 21 to 24 extraction. Structural assessment of Whynot Homestead to assess if demolition is required post-subsidence. Repair of WCPL assets in accordance with associated standards and procedures.

Table 18

Built Feature Performance Measures, Performance Indicators and Contingency Measures for Longwalls 21 to 24

Performance Measure	Performance Indicator(s)	Relevant Management and Contingency Measures
For all built features:	The performance indicators developed for WCPL	Contingency measures will be developed as required
Ensure built features are always safe.	assets will be considered to have been exceeded if:	on a case-by-case basis in consultation with the
 Serviceability should be maintained wherever practicable. 	 the structural integrity of any WCPL assets is assessed to have been compromised; 	relevant WCPL stakeholders and government agencies.
Loss of serviceability must be fully compensated.	 the functionality of any WCPL powerlines, cables or pipelines is compromised; or 	
Damage must be fully repairable, and must be fully repaired or else replaced or fully compensated.	 the integrity of access roads required for the serviceability of WCPL assets is not maintained. 	

EP LW21-24	Rev E	December 2022	Page 55

3.6 PUBLIC SAFETY MANAGEMENT

3.6.1 Overview

The PSMP is provided in **Appendix F**. The purpose and scope of the PSMP and the primary hazards and risks addressed by the PSMP are summarised below:

- **Purpose:** Management of potential risks to public safety resulting from the proposed secondary workings described in the Extraction Plan for Longwalls 21 to 24.
- **Scope:** Risks to public safety associated with extraction of Longwalls 21 to 24 at the South Bates Extension Underground Mine (**Figure 3**).
- Hazards: The primary hazards associated with the extraction of Longwalls 21 to 24 include:
 - surface cracking;
 - cliff instability;
 - ground deformations; and
 - damaged infrastructure (e.g. powerlines, roads and access tracks).
- **Risks:** Members of the general public potentially at risk due to the extraction of Longwalls 21 to 24 are limited to those accessing WCPL-owned land.

The PSMP references components of the existing HSMS as summarised in the HSMS Overview.

3.6.2 Key Public Safety Issues, Monitoring and Management Measures

The key issues relating to potential risks to public safety resulting from the extraction of Longwalls 21 to 24 described in the PSMP, and the relevant monitoring and management measures are summarised in **Table 19**. The location of predicted subsidence is presented in **Figure 7**.

A subsidence risk assessment was undertaken as part of the Extraction Plan process for Longwalls 21 to 24 (**Technical Report 4**).

The subsidence risk assessment did not identify any public safety issues in addition to those summarised in **Table 19**.

3.6.3 Assessment of Performance Indicators and Measures

The performance indicator for the subsidence impact performance measures relating to public safety (**Table 5**) will be considered to have been exceeded if a hazard to the general public arising from subsidence effects, not previously identified and mitigated accordingly, becomes evident.

Monitoring conducted to inform the assessment of the extraction of Longwalls 21 to 24 against this performance indicator is summarised in **Section 3.8** and **Appendix H**.

The procedure followed to assess the extraction of Longwalls 21 to 24 against the performance indicators and performance measures is outlined in **Figure 11** and described in detail in **Appendix F**.

3.6.4 Contingency Plan

In the event that the subsidence impact performance measure relating to public safety summarised in **Section 3.6.3** is considered to have been exceeded or is likely to be exceeded, WCPL will implement a Contingency Plan as described in **Section 4.1**.

EP	LW21-24
----	---------

Table 19
Public Safety Management Issues Associated with the Extraction of Longwalls 21 to 24

Issue	Approved Impact	Revised Impact	Monitoring	Management
Issue Agistees accessing the Longwalls 21 to 24 Application Area to manage stock. Unauthorised access to the Longwalls 21 to 24 Application Area (e.g. looking for firewood, hunting or horse riding). Members of the Rural Fire Service accessing the Longwalls 21 to 24 Application Area.	Approved Impact Subsidence impacts, which may be considered to pose a safety hazard, currently approved include: • surface cracking; ¹ • erosion; ¹ and • ponding. ¹	Revised Impact Impacts resulting from the extraction of Longwalls 21 to 24 will be consistent with those presented in the South Bates Extension Modification EA. ²	 Monitoring of subsidence in accordance with the Subsidence Monitoring Program (Appendix H). Visual inspection of the integrity of fences. Visual assessment of the effectiveness of warning signs 	 Management Restricted access (i.e. the general public are not allowed on WCPL-owned land used for mining purposes). Permanent signage located at the entrance to WCPL-owned land will be maintained. All personnel and visitors accessing the Wambo site are subject to the requirements of: WA-TRG-MP-302 Wambo Training and Competency Management Plan; and WA-SAH-PRO-315.7 Site Introduction of Personnel Procedure. Posting and maintenance of warning signs at suitable locations on property boundaries, fences and access tracks. The signs will indicate that underground mining (with surface subsidence) is being undertaken on WCPL-owned land and will prohibit entry by
			 steep slopes. Visual inspections per standard measures in the Health and Safety Management System (e.g. security, site staff around site). 	 being undertaken on WCP L-owned land and will prohibit entry by unauthorised persons. Notification to agistees of areas of longwall mining and active subsidence, and exclusion of agistment grazing from areas z surface cracking presents a reasonable risk to people and/or livestock. Whynot Homestead will be fenced prior to secondary extraction of Longwall 21 to prevent access. Structural assessment of Whynot Homestead to assess if demolition is required post-subsidence. Management of surface cracking, areas of subsidence troughs and potential cliff or steep slope instability in accordance with the LMP (Table 13). Repair of fences in accordance with the LMP (Table 13). All safety incidents will be handled in accordance with the HSMS. Following mining, review of warning sign placement and removal if no longer required.

¹After the South Bates Extension Modification EA (WCPL, 2017).

²After MSEC (Technical Report 1).

EP LW21-24	Rev E	December 2022	Page 57

3.7 REHABILITATION MANAGEMENT

The *Wambo Coal Mine Mining Operations Plan 2019 – 2020* (MOP) was approved by the NSW Resources Regulator on 23 October 2019, and incorporates Longwalls 17 to 21. The NSW Resources Regulator approved the MOP as addressing the requirements of a Rehabilitation Management Plan under Condition 94C, Schedule 4 of the Development Consent (DA 305-7-2003) (now Condition B108, Schedule 2). An updated Rehabilitation Management Plan is currently in preparation for the next term (nominally a three year period) and will incorporate Longwalls 21 to 24.

Rehabilitation associated with subsidence impacts from the extraction of Longwall 21 will be undertaken in accordance with the approved MOP (in particular, Section 3.3.4 of the MOP) and the management and mitigation measures outlined in this Extraction Plan and the relevant component plans (e.g. the LMP). Rehabilitation associated with subsidence impacts from the extraction of Longwalls 22 to 24 will be undertaken in accordance with the updated Rehabilitation Management Plan (in prep.).

A Subsidence Risk Assessment has been undertaken, which included consideration of subsidence impacts to public safety, livestock and wildlife. The Subsidence Risk Assessment is provided in **Technical Report 4** and summarised in **Section 2.2**. Observed subsidence features and potential risks to public safety, livestock and wildlife will be reported through incident reports, subsidence management status reports and Annual Reviews described in **Section 4.2**.

A number of potential management measures are available to mitigate/remediate subsidence impacts on land in general resulting from the extraction of Longwalls 21 to 24. The requirement and methodology for any subsidence remediation techniques will be determined in consideration of:

- potential impacts of the unmitigated impact, including potential risks to public safety and the potential for self-healing or long-term degradation; and
- potential impacts of the remediation technique, including site accessibility.

Minor cracks that develop are not expected to require remediation as geomorphologic process will result in the natural filling of these cracks over time.

Remediation of typical surface cracks (generally in the order of 25 mm to 50 mm, but up to approximately 150 mm) will use conventional earthmoving equipment (e.g. a backhoe) and will include:

- infilling of surface cracks with soil or other suitable materials; or
- locally regrading and re-compacting the surface.

Areas of surface cracking will be stabilised using erosion protection measures (e.g. vegetation planting). Drainage works and rehabilitation of subsidence troughs (i.e. areas of induced ponding) will be conducted as necessary and may include stabilisation of banks subject to soil slumping.

If surface crack remediation works are required in remnant vegetation areas, compact mobile equipment will be utilised, where practicable, to minimise damage to surrounding vegetation. If the remediation work requires clearing of remnant vegetation to an extent that would exceed the benefit of the remediation, the requirement for remediation will be revised. Vegetation that requires clearance will be subject to the VCP (Vegetation Clearance Protocol, in the BMP in **Appendix C**).

A summary of subsidence monitoring is provided in **Section 3.8**, including cross references to components of the Extraction Plan with further detail.

Visual monitoring of remediated subsidence areas will be conducted monthly to identify any requirement for maintenance measures and/or remedial works in accordance with the MOP (**Appendix I**).

Any installed sediment control structures will be inspected on a monthly basis, or following rainfall events of equal to or greater than 20 mm per day (midnight to midnight) as recorded by the Wambo Meteorological Station. The sediment control structures will be inspected for capacity, structural integrity and effectiveness in accordance with the ESCP.

3.8 MONITORING PROGRAM SUMMARY

The various monitoring programs presented in each of the management plans described in **Sections 3.1** to **3.6** are summarised in **Table 20**, and the location of environmental monitoring sites included in WCPL's various environmental monitoring programs are presented in **Figures 12 to 14**.

Figure 12 presents the locations of air quality, noise and dust monitoring sites. **Figure 13** presents the location of surface water and groundwater monitoring sites. **Figure 14** presents the location of biodiversity monitoring sites. As described in **Table 20**, visual observation of cliffs and the Wollemi National Park escarpment will be undertaken as part of the LMP monitoring program.

Details of any subsidence impacts observed will be recorded in the Subsidence Impact Register with visual observations documented in the Subsidence Impact Register Assessment Form as provided in Attachment 2 of the Subsidence Monitoring Program (**Appendix H**). Visual inspections will be undertaken in accordance with the inspection checklist provided in Attachment 2 of the Subsidence Monitoring Program (**Appendix H**). The Subsidence Impact Register will be maintained as an electronic spreadsheet on-site, with hard copies of assessment forms filed in a folder.

Table 20 Longwalls 21 to 24 Monitoring Program Summary

Management Plan	Monitoring Component	Parameter	Frequency
Water Management Plan	Monitoring of surface water quality and flow monitoring sites.	Monitoring of surface water flow and quality along North Wambo Creek, North Wambo Creek Diversion, Stony Creek and Wollombi Brook in accordance with the SWMP.	In accordance with the SWMP.
	Monitoring of groundwater level and quality, including additional alluvial sites along North Wambo Creek (GW27 to GW35).	• Monitoring of groundwater level and quality (including depth to water, electrical conductivity, pH and temperature) within the vicinity of the Wambo Coal Mine.	In accordance with the GWMP.
	Inflows to underground workings.	• Dewatering volumes and underground water levels in accordance with the GWMP.	In accordance with the GWMP.
	Diversion and subsidence monitoring program, including six additional sites (UA, UB, UC, UD, UE and UF).	 As outlined in the SWMP, including: monitoring of Index of Diversion Condition; LFA; riparian vegetation; aerial photography; long and cross- section surveys (extracted from LiDAR); and geomorphic condition and efficacy of subsidence management or rehabilitation works. 	In accordance with the SWMP.
	Visual inspection of the North Wambo Creek.	 Inspections for surface cracking and/or surface ponding. 	Weekly inspections when extraction is occurring within 100 m of North Wambo Creek.
	Visual inspection of drainage line flow paths.	Evidence of erosion or channelisation.	• Following a rainfall event of greater than 40 mm in 24 hours. ¹
Land Management Plan	Fences.	• Visual observation to record the condition of fences.	Prior to secondary extraction of Longwalls 21 to 24.
			• Prior to secondary extraction within 100 m of any active WCPL fences (i.e. fences being used to hold stock or prevent public access) and undertaken at 50 m intervals until the active mining face is 100 m past the WCPL fence.
			• Following completion of secondary extraction of Longwalls 21 to 24.

|--|

Management Plan	Monitoring Component	Parameter	Frequency
Land Management Plan (Cont.)	Ground surface.	 Visual observations to record the initial condition of the ground surface. 	Prior to secondary extraction of Longwalls 21 to 24.
		 Visual observations of the ground surface behind the longwall face to identify potential surface cracks. 	 Monthly inspections during secondary extraction of Longwalls 21 to 24, increased to weekly inspections when extraction is within 100 m of the North Wambo Creek.
	Cliffs ² .	 Visual observations of cliffs² for signs of recent rock fall and/or instability (high definition video/photos recorded via an unmanned aerial vehicle [UAV]). 	 Prior to, and following completion of, secondary extraction of each of Longwalls 21 to 24.
	Low lying areas.	 Visual observations of low lying areas to identify potential surface ponding. 	 Following a significant rainfall event (i.e. 40 mm within 24 hours).¹
	Surface areas which required remediation.	 Visual observations of the ground surface to identify stabilisation of erosion and groundcover. 	 Monthly inspections until stabilisation of erosion and groundcover is >60%.
Biodiversity Management Plan	General monitoring of flora, fauna and aquatic ecosystems (including groundwater dependent ecosystems).	• Monitoring in accordance with the BMP.	In accordance with the BMP.
	Subsidence impacts to Wollemi National Park escarpment.	 Visual observations of the Wollemi National Park escarpment for signs of recent rock fall and/or instability (high definition video/photos recorded via an UAV). 	 Prior to secondary extraction of Longwalls 21 to 24 and following completion of each longwall in accordance with the LMP.
Heritage Management Plan	Artefact scatters, isolated finds and PADs.	 Significant surface cracks and/or erosion in the vicinity of artefact scatters or isolated finds. 	 In accordance with the HMP (prior to secondary extraction of Longwalls 21 to 24 and monthly during extraction of longwall panels in immediate proximity to a site).
	Rock Shelters with PAD.	 Inspections to identify instances of block/rock fall, cracking, opening of bedding planes, exfoliation and/or overhang collapse at Wambo Site 499 and Wambo Site 507. 	Following completion of secondary extraction of Longwall 24.

Table 20 (Continued) Longwalls 21 to 24 Monitoring Program Summary

EP LW21-24	Rev E	December 2022	Page 61

Management Plan	Monitoring Component	Parameter	Frequency
Heritage Management Plan (Cont.)	Scarred trees.	• Baseline recording ³ of the confirmed and possible scarred trees (Wambo Site 324) will be undertaken by a suitably qualified archaeologist (and a surveyor where required), including noting the tilt of the trees.	Prior to secondary extraction of Longwalls 21 to 24.
Built Features Management Plan – WCPL Asset Management Plan	All built features.	 Visual observations to record the general condition of WCPL assets including safety and serviceability. 	 Prior to secondary extraction within 1,000 m of WCPL assets. Monthly inspection during secondary extraction of Longwalls 21 to 24.
	Active service lines. ⁵	Visual observations to record the general condition of WCPL active service lines including safety and serviceability.	Weekly inspections.
		Monitoring of pipeline integrity at fixed points.	• Daily inspections commencing when secondary extraction is within 100 m of WCPL pipelines and undertaken until the active mining face is 100 m past the pipeline.
		Monitoring to detect abnormal changes in flow.	Continuous (SCADA) monitoring of pump and pipeline conditions.
	Ventilation shaft.	 Monitoring of ventilation shaft, fan surface infrastructure and underground workings at base of shaft. 	Weekly inspections in mines inspections program.
	Groundwater monitoring bores.	 Integrity of groundwater monitoring bores by reviewing groundwater monitoring data. 	Once the active mining face is 100 m past the bore.
	Culverts.	Visual observations to record cracking of concrete culverts or grade reversal.	• Prior to secondary extraction within 100 m of culverts and undertaken at 50 m intervals until the active mining face is 100 m past the culverts.

Table 20 (Continued) Longwalls 21 to 24 Monitoring Program Summary

EP LW21-24	Rev E	December 2022

Management Plan	Monitoring Component	Parameter	Frequency
Built Features Management Plan – WCPL Asset Management Plan (Cont.)	Roads and tracks.	 Visual observations to record condition of roads and tracks, including surface cracks, buckling and general safety. 	• Prior to secondary extraction within 100 m of any WCPL asset and undertaken at 50 m intervals until the active mining face is 100 m past the WCPL asset.
	Farm buildings, sheds, tanks and house (Whynot Homestead).	Structural assessment.	Following completion of active mining.
Public Safety Management Plan	Fences.	• Visual observation to record the condition of fences.	Prior to secondary extraction of each longwall.
			 Prior to secondary extraction within 100 m of any active WCPL fences (i.e. fences being used to hold stock or prevent public access) and undertaken at 50 m intervals until the active mining face is 100 m past the WCPL fence.
			• Following completion of secondary extraction of Longwalls 21 to 24.
	Warning signs.	 Visual observation to record the initial condition of existing warning signs (e.g. legibility). 	Prior to secondary extraction of each longwall.
		 Visual observations to record the condition of warning signs (e.g. legibility) during extraction of Longwalls 21 to 24. 	Monthly inspections during secondary extraction of Longwalls 21 to 24.
	Whynot Homestead.	 Structural assessment to determine if demolition is required. 	• Following completion of active mining.

Table 20 (Continued) Longwalls 21 to 24 Monitoring Program Summary

 EP LW21-24	Rev E	December 2022	Page 63

Table 20 (Continued)Longwalls 21 to 24 Monitoring Program Summary

Management Plan	Monitoring Component	Parameter	Frequency
Rehabilitation Management Plan (MOP)	Remediated subsidence areas.	 Visual monitoring to identify any requirement for maintenance measures and/or remedial works. 	 Monthly inspections until monitoring confirms stabilisations of erosion and groundcover is >60%.
	Installed sediment control structures.	 Inspection of capacity, structural integrity and effectiveness in accordance with the ESCP. 	 Monthly and/or following a significant rainfall event (i.e. 20 mm within 24 hours, midnight to midnight).

¹ Inspection to occur once access is practicably available following the rainfall event. Inspections will not occur for subsequent rainfall events within 7 days of previous inspection.

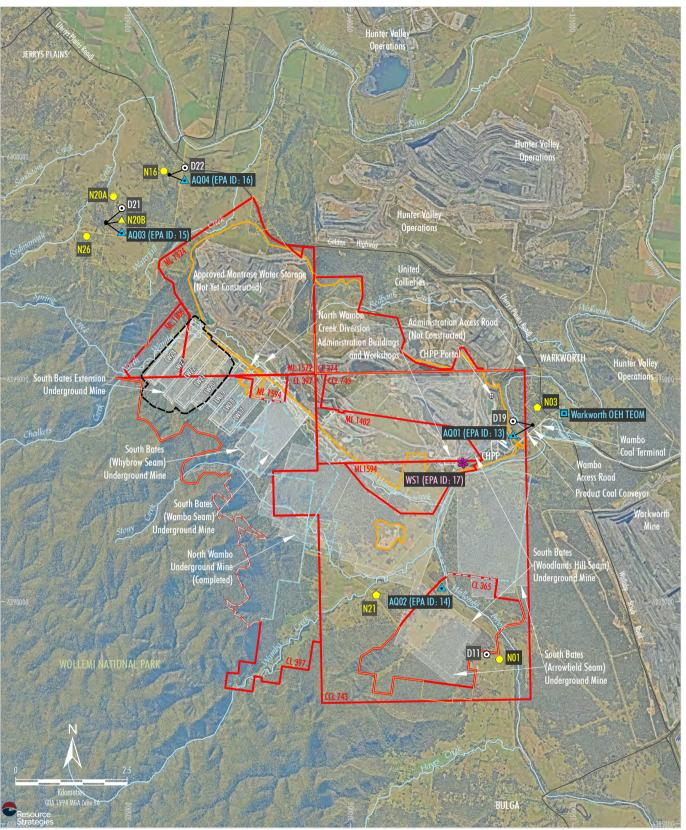
² Cliffs include: the low level cliffs, intermediate level cliffs and cliffs associated with the Wollemi National Park escarpment located within the vicinity of Longwalls 21 to 24.

³ Where sufficient data for a baseline record has not already been obtained by WCPL.

⁴ If no change is detected then this will be documented. If any adverse changes that threaten the stability of the tree are identified, then appropriate stabilisation works and/or salvage will be considered and undertaken as required.

⁵ Active service lines include all services required for mining at the Wambo Coal Mine (electricity supply, telecommunications, water supply and mine dewatering).

J



- WCPL Owned Land Existing/Approved Surface Development Area
- South Bates (Whybrow Seam) Underground Mine
- South Bates (Wambo Seam) Underground Mine Other Approved Underground Development
- Remnant Woodland Enhancement Program
- - (RWEP) Area Extraction Plan Application Area

Monitoring Types
Mataorological St

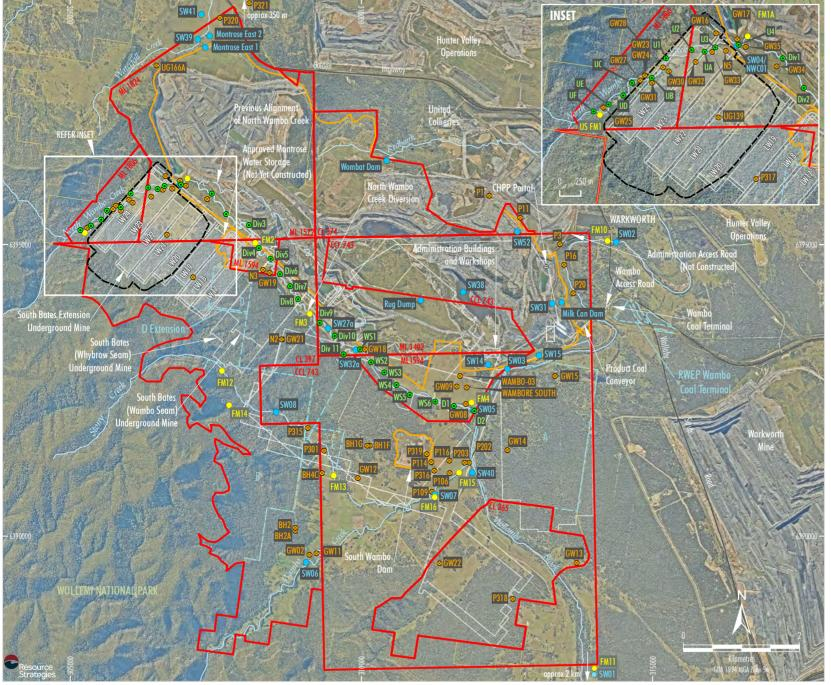
- Meteorological Station Noise Monitoring Site (Attended and Real-time) \bigcirc
 - Noise Monitoring Site (Attended)
- Noise Monitoring Site (Real-time)
 - OEH PM₁₀ Monitor
- WCPL TEOM (PM10)
- \odot Dust Deposition Gauge

Source: WCPL (2022); NSW Spatial Services (2022) Orthophoto: WCPL (May 2022)

Peabody

WAMBO COAL MINE

Locations of Air Quality and **Noise Monitoring Sites**



IFGEND

_

 \otimes

0

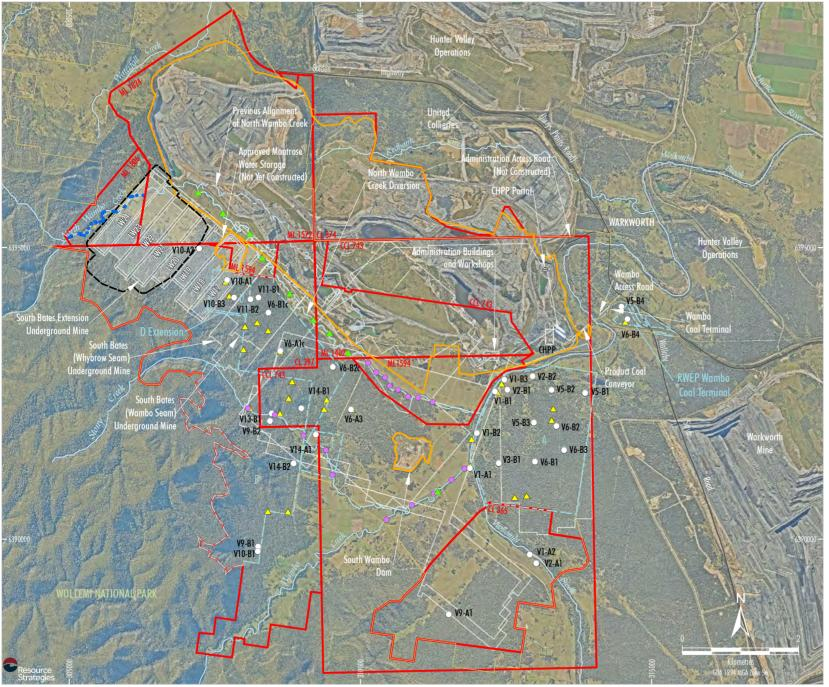
0

- WCPL Owned Land
- Mining and Coal Lease Boundary
- Existing/Approved Surface Development Area
- Approved Underground Development ____
 - Remnant Woodland Enhancement Program (RWEP) Area Extraction Plan Application Area Groundwater Monitoring Site

- Surface Water Quality Monitoring Site
- Surface Water Flow Monitoring Site
- ۲ Diversion and Subsidence Monitorina Site

Source: WCPL (2022); NSW Spatial Services (2022) Orthophoto: WCPL (May 2022)





LEGEND

- WCPI Owned Land
- Mining and Coal Lease Boundary
- Existing/Approved Surface Development Area
- Approved Underground Development
- Remnant Woodland Enhancement Program (RWEP) Area Extraction Plan Application Area
- _ _ _ _
 - Flora Monitorina Plot
- Bird Monitoring Site \land
- Riparian Monitoring Cross-section
- LFA Monitoring Location - Riparian
- GDE Monitoring Location •

Source: WCPL (2022); NSW Spatial Services (2022) Orthophoto: WCPL (May 2022)



4 **IMPLEMENTATION**

4.1 ADAPTIVE MANAGEMENT AND CONTINGENCY RESPONSE

4.1.1 Adaptive Management

WCPL will implement an adaptive management approach to ensure subsidence impact performance measures (**Table 5**) are achieved at the South Bates Extension Underground Mine. Adaptive management will involve:

- **Planning** developing management strategies to meet performance measures; identifying performance indicators to assess performance; and establishing monitoring programs to monitor against the performance measures.
- **Implementation** implementing management strategies and monitoring impacts against performance indicators.
- **Review** reviewing and evaluating the effectiveness of management strategies by analysis of monitoring data against predicted impacts, performance indicators and performance measures in accordance with the schematic presented in **Figure 11**.
- **Contingency Response** implementing contingency plans where a potential exceedance of a subsidence impact performance measures or an unexpected impact is detected (**Section 4.1.2**).
- **Adjustment** adjusting management strategies to improve performance, particularly following an exceedance of a subsidence impact performance measure or detection of an unexpected impact.

4.1.2 Contingency Response

In the event the performance measures in **Table 5** are considered to have been exceeded or are likely to be exceeded, WCPL will implement the Contingency Plan outlined further below.

Responsibilities during contingency response are outlined in **Table 21**, which is designed to clearly outline actions, levels of responsibility within WCPL and reporting requirements where monitoring results indicate that impacts are exceeding (or likely to exceed) predicted or approved limits. This table is designed to support the Trigger Action Response Plans (TARPs) provided in the component management plans (**Appendices A to F**). These TARPs will be developed further as this Extraction Plan is reviewed and revised.

Relevant management and contingency measures are summarised in **Section 3** and outlined in the component management plans (**Appendices A to F**). WCPL will consider changes to longwall extraction geometry (in consultation with relevant regulatory authorities) if greater than negligible subsidence impacts or environmental consequences occur to the Wollemi National Park.

Changes to longwall geometry would be implemented through WCPL's internal Mine Plan Design Alteration procedure (SWP 9004) administered by the Mine Surveyor.

a	Plan and	Implement Management Measures Complete Subsidence Impact Register. Report to TSM, UME and ECM. Additional survey of area to confirm	Contingency Phase As per Level 1, but respond immediately.
Mine Surveyor W as ac Underground Mining Engineer	Vork to continue is normal in iccordance with: Extraction Plan and	 Complete Subsidence Impact Register. Report to TSM, UME and ECM. 	• As per Level 1, but respond
Mining Engineer		subsidence impacts and effects, where	
•	 component plans; Development Consent; and 	 required. Where related to built features or public safety, investigate area and advise of additional works or remediation, where required. Increase monitoring frequency in immediate vicinity, where required. Consult with external expert(s) for advice where appropriate. Report findings and recommendations to TSM. 	As per Level 1, and immediately report findings to TSM (may include recommendation to stop mining).
Environment and Community Manager (ECM)		 Where related to environmental impact, investigate area and advise of additional works or remediation, where required. Increase monitoring frequency in immediate vicinity, where required. Consult with external expert(s) for advice where appropriate. Review information and approve and instruct implementation of remediation/corrective action/compensation, if necessary. Report findings/recommendations to TSM, MME and/or GM where required. Report impact and response in Annual Review, where required. 	 As per Level 1, but respond immediately. As soon as practical, lodge Incident Report, with DPIE and relevant agencies (e.g. BCD, NSW Resources Regulator, DPIE-Water) and report on corrective actions. Within 3 months, review this Extraction Plan.
Technical Services Manager (TSM)		 Review investigation(s). Review information and approve and instruct implementation of remediation/corrective action/ compensation, if necessary. Report findings/recommendations to ECM, MME and/or GM where required. Report impact/response in Subsidence Management Status Report. 	 As per Level 1, but respond immediately. In making recommendations, review need to stop mining (including safety implications). Consult with external expert(s) for advice where appropriate. As soon as practical, notify NSW Resources Regulator and Subsidence Advisory NSW on corrective actions. As soon as practical, notify relevant infrastructure owners of impacts.
Mining Engineering Manager (Underground Mine Manager) (MME)		 Ensure adequate resources are available for implementation of remediation/corrective actions. Report to GM, where required. 	 As per Level 1, but respond immediately. If recommended, direct operations to stop in a safe manner.
General Manager (GM)		• Review information and approve and instruct implementation of remediation/corrective action/compensation, if necessary.	As per Level 1, but respond immediately.

Table 21Contingency Plan Responsibilities

As noted in the Contingency Plan, within 3 months of submission of an Incident Report, the relevant components of the Extraction Plan will be review and revised, where necessary. The process of review is outlined in **Section 4.3**.

Report likely exceedance of the Performance Measure in Incident Report RECORD (see Section 4.2.1 of Extraction Plan). Provide Incident Report to relevant stakeholders as soon as practicable after WCPL REPORT becomes aware of the exceedance. INVESTIGATE Conduct an investigation to identify/evaluate contributing factors. Develop an appropriate course of action in consultation with specialists and relevant agencies, including: ACTION Proposed contingency measures. Program to review the effectiveness of the contingency measures. Consideration of adaptive management. DPIE and NSW Resources Regulator approve the course of action. IMPLEMENT Implement the approved course of action to the satisfaction of relevant stakeholders. Review the Extraction Plan and the Performance Indicators to adequately manage future REVIEW potential impacts within the limits of the Development Consent (within 3 months of submission of Incident Report).

Contingency Plan

4.2 **REPORTING FRAMEWORK**

WCPL has developed a reporting framework for the Extraction Plan based on the Draft Extraction Plan Guidelines (DP&E and DRE, 2015).

Table 22 provides a summary of the reporting framework, including which stakeholders will receive copies of each report and the distribution method. The subsections below provide further detail on the contents of each reporting mechanism.

The proposed reporting framework for the South Bates Extension Underground Mine is considered adequate as the Application Area is wholly within WCPL-owned land and Longwalls 21 to 24 are not predicted to have greater than negligible impact on items of environmental sensitivity.

4.2.1 Incident Report

WCPL will notify the relevant agencies (**Table 22**) of a subsidence incident as soon as practicable after WCPL becomes aware of the incident. Within **7 days** of the date of the incident, WCPL will provide the relevant agencies with a detailed Incident Report.

A subsidence incident includes any of the following:

- a potential exceedance of a subsidence impact performance measure or an unexpected impact is detected, including impacts to the natural environment or impacts that may be adverse to the serviceability and/or safety of built features;
- detection of any significant unpredicted and/or higher-than-predicted subsidence and/or abnormalities in subsidence development in any surface areas that may be affected by longwall mining;
- detection of an incident caused by subsidence which has a potential to expose any person to health and safety risks;
- detection of significant deviation from the predicted nature, magnitude, distribution, timing and duration of subsidence effects, and of the potential impacts and consequences of those deviations on built features and the health and safety of any person;
- significant failure or malfunction of a monitoring device or risk control measure set out in the Extraction Plan addressing built features, public safety or subsidence monitoring;
- reports of any adverse subsidence impacts by any relevant stakeholder; or
- any other subsidence related incident requiring prompt notification.

An Incident Report will include the following:

- details on the nature of the incident (including survey results, photographs and date of the incident);
- results of investigation(s) to identify/evaluate the contributing factors to the incident;
- proposed course of action to remedy the incident, including proposed contingency measures and a program to review the effectiveness of the contingency measures; and
- relevant WCPL contact details to obtain further information on the incident.

Report	Frequency	Distribution ¹	Distribution Method ¹	Responsibility for Data Collation and Preparation	Responsibility for Submission
Incident Report	As required – see Section 4.2.1	 DPIE (Manager, Mining Projects) NSW Resources Regulator (Subsidence Executive Officer) Subsidence Advisory NSW (District Manager) Other regulators as specified in management plans 	Email	Environment and Community Manager	General Manager
Subsidence Management Status Report	To be updated fortnightly. Must be submitted if impacts greater than predicted are identified or upon request.	DPIE (Manager, Mining Projects) NSW Resources Regulator (Subsidence Executive Officer)	Email	Technical Services Manager Environment and Community Manager	Technical Services Manager (in consultation Mining Engineering Manager and Environment and Community Manager)
Six Monthly Report	Annual (for the period 1 January to 30 June)	DPIE (Manager, Mining Projects) NSW Resources Regulator (Subsidence Executive Officer)	Email	Environment and Community Manager	General Manager
Annual Review	Annual (for the period 1 January to 31 December)	DPIE (Manager, Mining Projects) NSW Resources Regulator (Subsidence Executive Officer) NSW Resources Regulator (Manager Environmental Sustainability) Subsidence Advisory NSW (District Manager) BCD/EPA (General Contact) DPIE-Water (Water Regulation) Singleton Shire Council (General Manager) CCC Members	Email and/or Post	Environment and Community Manager	General Manager

Table 22Summary of Reporting Framework

See Attachment 4 for distribution details.

1

4.2.2 Subsidence Management Status Report

The Subsidence Management Status Report will include the following:

- Current face position of the longwall panel being extracted and a note on the current location of development.
- Summary of any comments, advice and feedback from consultation with stakeholders in relation to subsidence management undertaken in the month and a summary of WCPL's responses.
- Summary of observed and/or reported subsidence impacts, including a full description and good photos of the impact.
- Summary of any observed and/or reported incidents, service difficulties, asset owner complaints or community complaints related to subsidence and a summary of WCPL's response to these issues.
- Report on any unusual subsidence development (to facilitate early detection of potential subsidence impacts).

The Subsidence Management Status Report will be updated regularly on site and submitted if impacts greater than predicted are identified or upon request from DPIE or NSW Resources Regulator.

4.2.3 Six Monthly Report

A Six Monthly Report will be prepared to summarise monitoring results for the period 1 January to 30 June. The Six Monthly Report will include:

- Current face position of the longwall panel being extracted and a note on the current location of development.
- Summary of any comments, advice and feedback from consultation with stakeholders in relation to subsidence management undertaken in the reporting period and a summary of WCPL's responses.
- Summary of all observed and/or reported impacts (where monitoring has been undertaken within the six month period).
- Any management measures or contingency responses proposed or implemented.
- Update on the effectiveness of the contingency measures outlined in any Incident Report submitted (Section 4.2.1).
- Summary of all quantitative and qualitative environmental monitoring results (summarised in **Section 3.8**) (noting that monitoring conducted on an annual basis will be summarised in the Annual Review).
- Assessment of compliance against performance indicators and performance measures.
- Summary of subsidence development based on monitoring information compared with any defined triggers and/or the predicted subsidence (to facilitate early detection of potential subsidence impacts).
- Statement regarding any additional and/or outstanding management actions to be undertaken or the need for early responses or emergency procedures to ensure adequate management of any potential subsidence impacts due to longwall mining.

4.2.4 Annual Review

The Annual Review will be prepared and submitted in accordance with Condition D10 of Schedule 2 of the Development Consent (DA 305-7-2003).

Annual Reviews will include:

- summary of subsidence effects monitoring results and a comparison to predicted subsidence effects; and
- summary of all environmental and subsidence monitoring results and a comparison of actual impacts with predicted subsidence impacts and the subsidence impact performance measures.

4.3 REVIEW OF THE EXTRACTION PLAN

This Extraction Plan and its component management plans will be reviewed in detail, and revised if necessary, in the following circumstances:

- within 3 months of the submission of an Incident Report relating to a subsidence impact (Section 4.2.1) taking into consideration any contingency response implemented following submission of the Incident Report (Section 4.1.2); and/or
- where there is a significant change in operation that may affect the environment or the community.

In addition to the above, this Extraction Plan will also be reviewed within 3 months of:

- the submission of an Annual Review;
- the submission of an audit report; or
- any modification to the conditions of the Development Consent (DA 305-7-2003).

The component management plans of this Extraction Plan reference components of a number of existing Environmental Management Plans to avoid duplication (**Section 3**). If these Environmental Management Plans are revised separately in accordance with the Development Consent (DA 305-7-2003) the management plans will be updated accordingly.

4.4 REVIEW OF OTHER MANAGEMENT PLANS

WCPL commits to updating the Inrush Management Plan (as part of the notification under clause 33 of the *Work Health and Safety (Mines and Petroleum Sites) Regulation, 2014*) to incorporate this revision of the Extraction Plan.

This Extraction Plan references the following management plans with revisions proposed as part of this Extraction Plan revision:

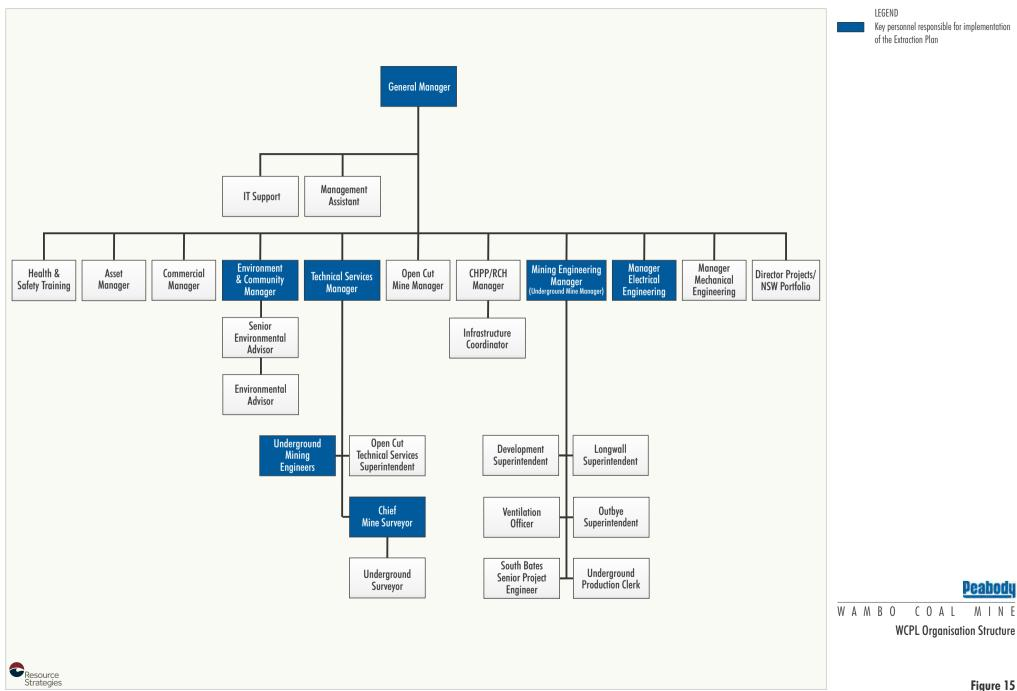
- BMP (Version 1); and
- HMP (Version 1).

4.5 KEY RESPONSIBILITIES

Key responsibilities under this Extraction Plan are summarised in **Table 23**. The component management plans provide additional responsibilities under the plans. A summary WCPL organisation structure is provided in **Figure 15**.

Responsibility	Task
General Manager	 Ensure resources are available to WCPL personnel to facilitate the completion of responsibilities under this Extraction Plan.
	 Ensure the safety of WCPL employees and the public in relation to WCPL operations.
	 Approve and instruct implementation of remediation/corrective action/compensation, if necessary.
Mining Engineering Manager	 Ensure the safety of WCPL employees and the public in relation to WCPL operations.
(Underground Mine Manager)	 Ensure adequate resources are available for implementation of remediation/corrective actions.
Technical Services Manager	 Liaise with relevant stakeholders regarding subsidence impact management and related public safety hazards.
Environment and	Liaise with relevant stakeholders regarding environmental management.
Community Manager	 Ensure monitoring and reporting required in accordance with this Extraction Plan are carried out within specified timeframes, are adequately checked and processed and are prepared to the required standard.
	 Ensure that any Incident Reports are lodged in accordance with regulatory requirements with all available information.
	 Ensure that reviews of this Extraction Plan and other plans are conducted as described in Sections 4.3 and 4.4.
Underground Mining Engineer	 Undertake relevant monitoring and implementation of management measures summarised in Section 3.
Mine Surveyor	 Undertake all subsidence monitoring to the required standard within the specified timeframes and ensure data are adequately checked, processed and recorded.
	 Record and maintain observations of subsidence impacts in the Subsidence Impact Register.

Table 23Key Extraction Plan Responsibilities



WAM-09-15 SBX EP LW21-24 004A

REFERENCES

- Alluvium (2020) Surface Water Technical Report for South Bates Extension Underground Mine (Longwalls 21-24). Report prepared for Wambo Coal Pty Limited.
- Department of Environment, Climate Change and Water (2010) Aboriginal Cultural Heritage Consultation Requirements for Proponents.
- Department of Mineral Resources (1993) *Hunter Coalfield Regional Geology 1:100 000 Sheet*. New South Wales.
- Department of Planning and Environment and NSW Trade & Investment Division of Resources and Energy (2015) *Guidelines for the Preparation of Extraction Plans Required under Conditions of Development Consents, Project Approvals and Mining Lease Conditions for Underground Coal Mining.* Version 5. Draft.
- EJE Heritage (2017) Statement of Heritage Impact, Wambo Coal Mine, South Bates Extension Modification, Near Warkworth NSW.
- FloraSearch (2017) South Bates Extension Modification Flora Assessment. Report prepared for Wambo Coal Pty Limited.
- Kuskie, P. (2017) Wambo Coal Mine, Hunter Valley, New South Wales: South Bates Extension Modification – Aboriginal Cultural Heritage Assessment. Report prepared for Wambo Coal Pty Limited.
- MineConsult (2001) *Wambo Strategic Mine Plan Vol 1*. Report prepared for Wambo Mining Corporation Ltd.
- Mine Subsidence Engineering Consultants (2017) South Bates Extension Modification Subsidence Assessment – Subsidence Predictions and Impact Assessments for the Natural and Built Features in Support of the Modification Application for the South Bates Extension Modification. Report MSEC848 prepared for Wambo Coal Pty Limited.
- Mine Subsidence Engineering Consultants (2020) South Bates Extension Subsidence Assessment Subsidence Predictions and Impact Assessments for the Natural and Built Features in Support of the Extraction Plan Application for the South Bates Extension WYLW21 to WYLW24. Report MSEC1080 prepared for Wambo Coal Pty Limited.
- Risk Mentor (2020) Wambo U/G South Bates Extension Longwalls 21-24 Extraction Plan Risk Assessment Report. Report prepared for Wambo Coal Pty Limited.
- SLR Consulting Pty Ltd (2020) SBE LW21-24 Groundwater Technical Review Underground Mine Longwalls 21-24 Groundwater Assessment in Support of the Extraction Plan.

Wambo Coal Pty Limited (2003) Wambo Development Project Environmental Impact Statement.

- Wambo Coal Pty Limited (2016) South Wambo Underground Mine Modification Environmental Assessment.
- Wambo Coal Pty Limited (2017) South Bates Extension Underground Mine Modification Environmental Assessment.

5 ABBREVIATIONS, ACRONYMS AND GLOSSARY

5.1 ABBREVIATIONS AND ACRONYMS

EP LW2	1-24 Rev E	December 2	2022 Page 78
DRG	Division of Resources and Geoscience (now MEG)	NSW	New South Wales
DRE	Division of Resources and Energy (now MEG)	NPW Act	NSW National Parks and Wildlife Act, 1974
	Energy, 2015).	Mt	million tonnes
	Planning and Environment and NSW Trade & Investment – Division of Resources and	MSEC	Mine Subsidence Engineering Consultants
	Coal Mining (Department of	MOP	Mining Operations Plan
	Approvals and Mining Lease Conditions for Underground	mm/m	millimetre per metre
Guidelines	Development Consents, Project	mm	millimetre
Plan	under Conditions of	ML/day	megalitre per day
Draft Extraction	Guidelines for the Preparation of Extraction Plans Required	ML	Mining Lease
DPIE	NSW Department of Planning, Industry and Environment	MEG	Mining, Exploration and Geosciences
	and Environment (now DPIE)	m	metre
DP&E	NSW Department of Planning	LMP	Land Management Plan
DMR	NSW Department of Mineral Resources (now MEG)	LFA	Landscape Function Analysis
	Environment – Water	LiDAR	Light Detection and Ranging
	Planning, Industry and	kV	kilovolt
DPIE-Water	NSW Department of	km ⁻¹	per kilometre
	Environment, Climate Change and Water	km	kilometre
DECCW	NSW Department of	IDC	Index of Diversion Condition
DA	Development Approval	HMP	Heritage Management Plan
CRRP	Coal Resource Recovery Plan	HSMS	Health Safety Management System
CL	Coal Lease	GWMP	Groundwater Management Plan
CEEC	critically endangered ecological community	ESCP	Erosion and Sediment Control Plan
CCC	Community Consultative Committee	EPL	Environment Protection Licence
BMP	Biodiversity Management Plan		Conservation Act, 1999
BFMP	Built Features Management Plan	EPBC Act	Commonwealth Environment Protection and Biodiversity
BCD	Biodiversity and Conservation Division	EP&A Act	NSW Environmental Planning and Assessment Act, 1979
AHIP	Aboriginal Heritage Impact Permit	EPA	NSW Environment Protection Authority
ACHA	Aboriginal Cultural Heritage Assessment	EEC	endangered ecological community

NSW Trade & Investment	NSW Department of Trade and Investment, Regional Infrastructure and Services	TARP TSMP	Trigger Action Response Plan Threatened Species Management Plan
OEH PAD PSMP ROM RWEP	NSW Office of Environment and Heritage potential archaeological deposit Public Safety Management Plan Run-of-mine Remnant Woodland Enhancement Program	UAV VCP VWP the Wambo Development Project EIS WAMP	unmanned aerial vehicle Vegetation Clearance Protocol vibrating wire piezometer <i>Wambo Development Project</i> <i>Environmental Impact</i> <i>Statement</i> (WCPL, 2003) WCPL Asset Management Plan
SMP South Bates Extension Modification EA SWMP	Subsidence Monitoring Program South Bates Extension Modification Environmental Assessment (WCPL, 2017) Surface Water Management Plan	WHC WMP °	Wambo Homestead Complex Water Management Plan degree percent

5.2 GLOSSARY

Note: Terms in bold are defined in the Development Consent (DA 305-7-2003).

Adaptive management	Adaptive management includes monitoring subsidence impacts and subsidence effects and, based on the results, modifying the mining plan as mining proceeds to ensure that the effects, impacts and/or associated environmental consequences remain within predicted and designated ranges and in compliance with the conditions of the Development Consent.			
Alluvial	A general term for clay, silt, deposited, on the bed of a floor	•	ed by water and	
Angle of draw	The angle between the vertical and the line joining the edge of the mining void with the limit of vertical subsidence, usually taken as 20 millimetres.			
Aquifer	A sub-surface rock formation c	ontaining water in recoverable	e quantities.	
Baseflow	The discharge of sub-surface w	ater into a stream (i.e. ground	lwater seepages).	
Built features	Includes any building or work erected or constructed on land, and includes dwellings and infrastructure such as any formed road, street, path, walk, or driveway; any pipeline, water, sewer, telephone, gas or other service main.			
Development Consent	Development Consent (DA 305-7-2003) for the Wambo Coal Mine was granted on 4 February 2004 by the then NSW Minister for Urban Affairs and Planning under Part 4 of the NSW <i>Environmental Planning and Assessment Act, 1974</i> .			
Environmental consequences	The environmental consequences of subsidence impacts, including: damage to infrastructure, buildings and residential dwellings; loss of surface flows to the subsurface; loss of standing pools; adverse water quality impacts; development of iron bacterial mats; cliff falls; rock falls; damage to heritage items; impacts on aquatic ecology; ponding.			
Fault	Major fracture of the Earth's crust caused by the relative movement of the rock masses on either side.			
EP LW21-24	Rev E	December 2022	Page 79	

First workings	Development of main headings, longwall gate roads, related cut throughs and other workings for mine access and ventilation.
Geological structures	Geological structures are faults, igneous intrusions, joints or any other significant type of discontinuity or disturbances within the rock strata.
Goaf	The mined-out area into which the immediate roof strata break.
Low level cliffs	Low level cliffs as defined in the Subsidence Assessment (Appendix A) of the South Bates Extension Modification Environmental Assessment (WCPL, 2017).
Mitigation	Activities associated with reducing the impacts of the development.
Remediation	Activities associated with partially or fully repairing or rehabilitating the impacts of the development or controlling the environmental consequences of this impact.
Risk	The chance of something happening that will have an impact upon objectives. It is measured in terms of consequence and likelihood.
Safe, serviceable and repairable	Safe means no danger to users who are present, serviceable means available for its intended use, and repairable means damaged components can be repaired economically.
Second workings	Extraction of coal from longwall panels, mini-wall panels or pillar extraction.
Strain	The change in the horizontal distance between two points at the surface and is typically expressed in units of mm/m. <i>Tensile strain</i> is an increase in the distance between two points (i.e. stretching) and <i>compressive strain</i> is a decrease in distance (i.e. squeezing).
Subsidence	The totality of subsidence effects, subsidence impacts and environmental consequences of subsidence impacts.
Subsidence effects	Deformation of the ground mass due to mining, including all mining-induced ground movements, such as vertical and horizontal displacement, tilt, strain and curvature.
Subsidence impacts	Physical changes to the ground and its surface caused by subsidence effects, including tensile and shear cracking of the rock mass, localised buckling of strata caused by valley closure and subsidence and surface depressions or troughs.
Tilt	The change in the slope of a land surface as a result of differential subsidence and is expressed in units of millimetres per metre (mm/m) or a change in grade where 1 mm/m = 0.1%.
Upsidence	Relative vertical upward movements of the ground surface associated with subsidence.
Vertical subsidence	Vertical downward movements of the ground surface caused by underground coal mining.

WAMBO COAL PTY LIMITED



SOUTH BATES EXTENSION UNDERGROUND MINE

EXTRACTION PLAN LONGWALLS 21 TO 24

ATTACHMENT 1 STATUTORY REQUIREMENTS



Attachment 1 Statutory Requirements

This Attachment outlines relevant statutory and guideline requirements and provides the relevant section of the Extraction Plan where the requirements are addressed. This Attachment considers the statutory instruments and guidelines in **Table A1-1**.

Table A1-1 Relevant Statutory Instruments and Guidelines

Statutory Instrument or Guideline	Attachment 1 Reference
Development Consent (DA 305-7-2003)	Table A1-2
Draft Guidelines for the Preparation of Extraction Plans Required under Conditions of Development Consents, Project Approvals and Mining Lease Conditions for Underground Coal Mining (Version 5) (Draft Extraction Plan Guidelines) (Department of Planning & Environment [now Department of Planning, Industry and Environment (DPIE)] and Division of Resources and Energy [now Mining Exploration and Geosciences (MEG)], 2015)	Table A1-3
Mining Lease Conditions	Table A1-4

Table A1-2
Development Consent DA 305-7-2003 Requirements

Condition Number	Co	Document Reference/Comment		
Performance	Measures – Natural and Heritage Features, e	tc		
B1.	The Applicant must ensure that underground approval of Modification 9 comply with the performance of the second se	This Extraction Plan has been developed to meet the subsidence impact performance measures.		
	Table 1: Subsidence Impact Performance Mea			
	Feature Performance Measures			
	Water			
	Wollombi Brook	Negligible subsidence impacts and environmental consequences	Section 3.1 and Appendix A (Water Management Plan).	
		Release of water from the site only in accordance with EPL requirements		
	Land			
	Low level cliffs within the South Bates Extension Area	Minor environmental consequences (that is occasional rockfalls, displacement or dislodgement of boulders or slabs, or fracturing that in total do not impact more than 5% of the total face area of such features)	Section 3.2 and Appendix B (Land Management Plan).	
	Biodiversity			
	Wollemi National Park	Negligible subsidence impacts and environmental consequences	Section 3.3 and Appendix C (Biodiversity Management Plan).	
	Warkworth Sands Woodland Community	Minor cracking and ponding of the land surface or other subsidence impacts	Given the absence of the Warkworth Sands Woodland Community and the White Box, Yellow Box, Blakely's	
		Negligible environmental consequences	Red Gum Woodland/Grassy White Box Woodland Community from the South Bates Extension Undergrou	
	White Box, Yellow Box, Blakely's Red Gum Woodland/Grassy White Box Woodland	Minor cracking and ponding of the land surface or other subsidence impacts	Mine area, these communities are not expected to experience impacts resulting from the extraction of	
	Community	Negligible environmental consequences	Longwalls 21 to 24.	

Rev E	December 2022	Page A1-2
	Rev E	Rev E December 2022

Number			Condition		Document Reference/Comment
B1. (Cont.)	Table 1: Subsidence Impac	Table 1: Subsidence Impact Performance Measures (Continued)			
	Biodiversity (Continued)				
	Central Hunter Valley Eucalypt Forest and Woodland Ecological		Minor cracking and ponding of the land surface or other subsidence impacts		Section 3.3 and Appendix C (Biodiversity Management Plan).
	Community		Negligible environmental consequences		
	Conservation Areas (including the proposed Wambo offset area under SSD 7142)		Negligible reduction to previously identified biodiversity credits		Section 3.3 and Appendix C (Biodiversity Management Plan).
	Heritage				
	Wambo Homestead Complex		Negligible impact on heritage values, unless approval has been granted by the Heritage Branch and/or the Minister		Section 3.4 and Appendix D (Heritage Management Plan).
Performance B4.		e that underg	round mining operations undertaken following the the performance measures in Table 2.		This Extraction Plan has been developed to meet the subsidence impact performance measures.
	The Applicant must ensure approval of Modification 9	e that underg comply with			
	The Applicant must ensure approval of Modification 9	e that underg comply with t ct Performan	the performance measures in Table 2.		
	The Applicant must ensure approval of Modification 9 Table 2: Subsidence Impac	e that underg comply with t ct Performan	the performance measures in Table 2. ace Measures – Built Features		
	The Applicant must ensure approval of Modification 9 Table 2: Subsidence Impac	e that underg comply with t ct Performan Performa Always sat Serviceabi	the performance measures in Table 2. ace Measures – Built Features ance Measures	s	
	The Applicant must ensure approval of Modification 9 of Table 2: Subsidence Impace <i>Feature</i> <i>Built Features</i> All built features (including public infrastructure and all	e that underg comply with the ct Performan Performa Always sate Serviceabi Loss of se Damage m	the performance measures in Table 2. ace Measures – Built Features ance Measures fe. fility should be maintained wherever practicable.	s	Subsidence impact performance measures. Section 3.5 and Appendix E (Built Features Management
	The Applicant must ensure approval of Modification 9 of Table 2: Subsidence Impace Feature Built Features All built features (including public infrastructure and all structures on privately-	e that underg comply with the ct Performan Performa Always sate Serviceabi Loss of se Damage m	the performance measures in Table 2. Ince Measures – Built Features Ince Measures Ince Measur	S P	Subsidence impact performance measures. Section 3.5 and Appendix E (Built Features Management

 EP LW21-24
 Rev E
 December 2022
 Page A1-3

Condition Number	Condition	Document Reference/Comment
B5.	Any dispute between the Applicant and the owner of any built feature over the interpretation, application or implementation of the performance measures in Table 2 is to be settled by the Planning Secretary, following consultation with the Resources Regulator. Any decision by the Planning Secretary shall be final.	The Longwalls 21 to 24 Application Area is located entirely within WCPL-owned land. All built features are to be managed in accordance with Section 3.5 and the Built Features Management Plan (Appendix E).
First Working	S	
В6.	The applicant may carry out first workings within the underground mining area, other than in accordance with an approved Extraction Plan, provided that the Resources Regulator is satisfied that the first workings are designed to remain stable and non-subsiding in the long term, except insofar as they may be impacted by approved second workings. Note: The intent of this condition is to ensure that first workings are built to geotechnical and engineering standards sufficient to ensure long term stability, with negligible direct subsidence impacts.	Confirmation from the Division of Resources and Geosciences was provided on 27 March 2018 that the proposed first workings for Longwalls 17 to 21 satisfied the requirements of Condition 22E, Schedule 4 of the Development Consent (DA 305-7-2003) (now Condition B6, Schedule 2), subject to the Mine Manager undertaking adequate monitoring of the stability of the first workings and implementing appropriate ground support of the roadways in accordance with the results of the monitoring.
		The above monitoring requirements are undertaken in accordance with the Strata Failure Management Plan.
		WCPL will consult with MEG regarding the first workings for Longwalls 22 to 24 prior to commencing these works.
Extraction Pla	an	
B7.	The Applicant must prepare an Extraction Plan for all second workings on the site to the satisfaction of the Planning Secretary. Each Extraction Plan must:	
	 (a) be prepared by a suitably qualified and experienced person/s whose appointment has been endorsed by the Planning Secretary; 	Section 1.1 and Attachment 2.
	 (b) include detailed plans of existing and proposed first and second workings and any associated surface development; 	This application. Section 1.3 and Appendix G (Coal Resource Recovery Plan).
	 (c) provide updated predictions of the potential subsidence effects, subsidence impacts and environmental consequences of the proposed mining covered by the Extraction Plan, incorporating any relevant information obtained since this consent; 	Section 2.1 and Technical Reports 1 to 3.

EP LW21-24	Rev E	December 2022	Page A1-4

Condition Number	Condition			Document Reference/Comment	
B7. (Cont.)	(d)	the and/	cribe in detail the performance criteria to be implemented to ensure compliance with performance measures in Table 1 and Table 2, and manage or remediate any impacts /or environmental consequences to meet the rehabilitation objectives in condition B104, uding:	Section 3 and Appendices A, B, C, E and F.	
		(i)	a trigger action response plan to identify risks and specific follow up actions to avoid exceedances of the performance measures; and		
		(ii)	a contingency plan that expressly provides for adaptive management where monitoring indicates that there has been an exceedance of the performance measures, or where any such exceedance appears likely;		
	(e)		ude the following to the satisfaction of the Resources Regulator (or DRG, as the case require):	Section 2.1 and Technical Reports 1 to 3.	
		(i)	a coal resource recovery plant that demonstrates effective recovery of the available resource;	Appendix G (Coal Resource Recovery Plan).	
		(ii)	a Subsidence Monitoring Program to:	Section 3.8 and Appendix H (Subsidence Monitoring	
			 provide data to assist with the management of the risks associated with subsidence (conventional and non-conventional); 	Program).	
			validate the subsidence predictions; and		
			 analyse the relationship between the subsidence effects and impacts under the plan against those predicted and any ensuing environmental consequences; 		
		(iii)	a Built Features Management Plan to manage the potential subsidence impacts and/or environmental consequences of the proposed second workings on built features, and which:	Section 3.5 and Appendix E (Built Features Management Plan). There is no public infrastructure in the Longwalls 21 to 24 Application Area.	
			 addresses, in appropriate detail, all items of public infrastructure and all classes of other built features; and 		
			 has been prepared following appropriate consultation with the owner/s of potentially affected feature/s; 		
		(iv)	a Public Safety Management Plan to ensure public safety in the mining area; and	Section 3.6 and Appendix F (Public Safety Management Plan).	

EP LW21-24Rev EDecember 2022Page A1-5		Rev E	December 2022	Page A1-5
---------------------------------------	--	-------	---------------	-----------

Condition Number		Condition	Document Reference/Comment	
B7. (Cont.)	• • • • • •	ropriate revisions to the Rehabilitation Management Plan required under condition)7; and	The Rehabilitation Management Plan, in the form of the approved Mining Operations Plan (MOP), is provided in Appendix I.	
			The latest version of the MOP was approved by the DRG (now MEG) on 11 November 2019 and addresses the requirements of a Rehabilitation Management Plan.	
			An updated version of the MOP is currently in preparation for Phase 2 of the United Wambo Joint Venture Project.	
	(g) incl	ude a:		
	(i)	Water Management Plan, which has been prepared in consultation with EPA, DPIE Water and NRAR, which provides for the management of the potential impacts and/or environmental consequences of the proposed second working on surface water resources, groundwater resources and flooding, and which includes:	Section 3.1 and Appendix A (Water Management Plan). The Environment Protection Authority (EPA), Department of Planning, Industry and Environment – Water (DPIE-Water) and Natural Resources Access Regulator	
		 surface and groundwater impact assessment criteria, including trigger levels for investigating any potentially adverse impacts on water resources (level, yield and quality); 	(NRAR) have been provided with copies of this Extraction Plan, including the Water Management Plan. Drafts of the component plans for this Water Management Plan were provided to the EPA,	
		 a program to monitor and report on compliance with the surface and groundwater impact assessment criteria; 	DPIE-Water and NRAR on 20 March 2020.	
		 a program to monitor and report on groundwater inflows to underground workings; and 	None of the agencies have provided any comments to date.	
		 a program to manage and monitor impacts on privately-owned licensed bores; 		
	(ii)	Biodiversity Management Plan , which has been prepared in consultation with BCD, which provides for the management of the potential impacts and/or environmental consequences of the proposed second workings on flora and fauna, with a specific focus on threatened species, populations and their habitats, EECs and groundwater dependent ecosystems;	Section 3.3 and Appendix C (Biodiversity Management Plan). A draft of the Biodiversity Management Plan was provided to the Biodiversity Conservation Division (BCD) on 20 March 2020. On 3 May 2020, BCD provided comments on the Biodiversity Management Plan which	

December 2022

Table A1-2 (Continued)
Development Consent DA 305-7-2003 Requirements

Condition Number	Condition	Document Reference/Comment
B7. (Cont.)	 (iii) Land Management Plan, which has been prepared in consultation with any affected public authorities, which provides for the management of the potential impacts and/or environmental consequences of the proposed second workings on land in general, with a specific focus on cliffs, minor cliffs, rock face features, steep slopes and agricultural enterprises; 	Section 3.2 and Appendix B (Land Management Plan). There are no 'affected public authorities' relevant to the Longwalls 21 to 24 Application Area. Therefore, the Land Management Plan was not distributed for comment.
	(iv) Heritage Management Plan, which has been prepared in consultation with BCD and relevant stakeholders for Aboriginal and non-Aboriginal heritage, to manage the potential impacts and/or environmental consequences of the proposed second workings on heritage items; and	Section 3.4 and Appendix D (Heritage Management Plan). A draft of the Heritage Management Plan was provided to the BCD on 23 March 2020. Aboriginal parties registered at the Wambo Coal Mine were consulted through the preparation of a Cultural Heritage Impact Assessment that accompanied DA 305-7-2003 MOD 17 and associated application for an Aboriginal Heritage Impact Permit, and a copy of the Heritage Management Plan was also provided in March 2020. No comments on the Heritage Management Plan were received from BCD or registered Aboriginal parties.
	(h) include a program to collect sufficient baseline data for future Extraction Plans.	Attachment 3.
B9.	The Applicant must implement the Extraction Plan as approved by the Planning Secretary. <i>Notes:</i>	Appendices A to D.
	 Management plans prepared under condition B7(e)&(f) should address all potential impacts of proposed underground coal extraction on the relevant features. Other site-wide management plans required under this consent are not required to duplicate these plans or re-address the specific impacts associated with underground coal extraction. 	

EP LVV21-24	Rev E	December 2022	Page AT-7
EP I W21-24	Pov F	December 2022	Dege A1 7

Table A1-3
Requirements of the Draft Extraction Plan Guideline

Guideline Section	Requirement	Document Reference/Comment
Structure		
	 The high-level structure for the required elements of an Extraction Plan should be as follows: Title block; Development of the Plan; Overview; Six key component plans: Water Management Plan; Land Management Plan; Biodiversity Management Plan; Built Features Management Plan; Heritage Management Plan; and Public Safety Management Plan. Subsidence Monitoring Program; Implementation; Graphical Plans; and Attachments. 	 The Extraction Plan has been structured as follows: Overview and Summary of Commitments. Section 1 – Overview of the Extraction Plan. Section 2 – Development of the Extraction Plan. Section 3 – Subsidence Management and Monitoring. Summarises the monitoring and management measures in the component management plans. Section 3.8 provides an overview of subsidence monitoring. Section 4 – Implementation. Section 5 – References. Section 6 – Abbreviations, Acronyms and Glossary. Attachments 1 to 4. Appendices A to I (component management plans). Graphical plans are provided in Appendix G (Coal Resource Recovery Plan).
		Technical Reports 1 to 4.

EP LW21-24	Rev E	December 2022	Page A1-8

Guideline Section	Requirement	Document Reference/Comment
Title Block		
1	A title block should be included at the beginning of the Extraction Plan, which contains the:name of the applicant company;	Document Control page.
	 name of mine; 	
	 development consent and mining lease reference numbers; 	
	Extraction Plan title, date and reference number; and	
	 the signature(s) of person(s) taking responsibility for the accuracy and comprehensiveness of the information contained within the plan, including an authorised representative of the lease holder and the mine manager (for the purposes of relevant safety legislation). 	
Development		
2	Most importantly, this section should address consultation undertaken by the Applicant with affected agencies and other key stakeholders , such as the owners and/or operators of both publicly and privately-owned infrastructure and the mine's Community Consultative Committee.	Section 2.3
	Mines are encouraged to provide draft copies of the Extraction Plan and/or some of its component plans (see Section 4 below) to key regulators for review and feedback.	Table 8.
	Owners of both publicly and privately-owned infrastructure that may be impacted by subsidence should also be consulted.	Section 2.3.3. All assets within the Longwalls 21 to 24 Application Area are WCPL-owned.
	Landowners (whether public or private) may also need to be consulted.	The Longwalls 21 to 24 Application Area is located entirely within WCPL-owned land.
	Where conditions of consent <i>require</i> consultation with affected agencies, then evidence of the Applicant's consultative process should be appended to the Extraction Plan, or else provided separately. This evidence should address who was consulted and when, and whether and to what degree their feedback has been incorporated into the Plan.	Attachment 2.

EP LW21-24	
------------	--

Guideline Section	Requirement	Document Reference/Comment
2 (Cont.)	This section should also describe the <i>process of reviewing and updating the predictions</i> <i>of subsidence effects, subsidence impacts and environmental consequences</i> used in previous environmental impact assessment or environmental management plan documentation relied upon by the Applicant (e.g. the predictions in any previous Environmental Impact Statement and/or the predictions in any previous Extraction Plan or SMP).	Section 2.1 and Technical Reports 1 to 3.
	Essentially, this sub-section should provide assurance that previous predictions either remain current (perhaps because this is the first Extraction Plan to be approved following grant of development consent), or that they have been recently revised to take into account monitoring undertaken since the last set of detailed predictions were developed. For guidance, all predictions of subsidence effects, subsidence impacts and environmental consequences should normally take into account the monitored results of the last complete longwall extraction, or all results of monitoring more than six months prior to the date of submission in the case of other types of extraction panels.	
Overview		
3	The overview section is an essential introduction to the Extraction Plan. It should accurately describe:	
	mine planning and design, including:	Section 1.3.
	 area covered by the Plan and proposed mine layout, described in both text and figures and/or graphical plans. The Plans should also describe and depict all key landscape features, heritage sites and environmental values; 	Section 1.1 and Figures 2 and 3.
	 area of underground mining domains (both extracted and approved) for the mine as a whole, showing in context the area covered by the Plan and proposed mine layout, described in text, figures and graphical plans; 	Figures 2, 3 and 6.
	- all key proposed mining parameters (described in text, figures and graphical plans)	Table 2 and Figure 6.
	such as proposed mining methods, seam thickness, panel and void widths, chain pillar width, mining height, depth of cover, mining rate, extraction stages and sequencing, resource recovery;	Further detail is provided in the Coal Resource Recovery Plan (Appendix G).

EP LW21-24	Rev E	December 2022	Page A1-10

Guideline Section	Requirement	Document Reference/Comment
3 (Cont.)	 all key existing mining parameters (described in text, figures and graphical plans) such as existing workings (including abandoned workings), whether in the proposed extraction seam or in overlying or underlying seams, and the distribution, geometry and stability of significant voids, standing pillars or remnants which may interact with any proposed workings; and 	Section 1.3.1 and Coal Resource Recovery Plan (Appendix G).
	 any special features such as proposed and/or existing multi-seam mining, unusual roof and/or floor conditions, and any conditions that may cause elevated or abnormal subsidence or the formation of sinkholes; 	Section 1.3.1 and Coal Resource Recovery Plan (Appendix G).
	subsidence predictions, including:	
	 all key currently-predicted subsidence parameters (for each proposed longwall or other extraction panel) in both text and figures and/or plans; such as vertical subsidence, tilts, compressive and tensile strains, upsidence and valley closure, relevant far-field movements, including (where relevant) the timing and duration of these parameters; 	Section 1.4.
	 performance objectives and other regulatory requirements, including: 	
	 what is required to be achieved by the Applicant under the conditions of development consent that establish the requirement for the Extraction Plan and other relevant conditions, including all performance measures listed in the consent; and 	Table 5.
	 what is required to be achieved by the Applicant under other regulatory requirements, including the mining lease, relevant safety legislation, environment protection licence and other required approvals, and limitations and other key requirements of these statutes and approvals; 	Section 1.5 and this Attachment.
	 subsidence management, strategies and measures, ie the means by which the requirements of the conditions of consent and other approvals and statutes are going to be achieved by the Applicant, through: 	Section 1.6.
	 selection of mine design elements and best practice methods (ie avoidance and mitigation strategies); 	Further detail is provided in Section 1.6.1.
	 remediation strategies and measures proposed to be implemented in response to predicted subsidence impacts and/or environmental consequences; 	Further detail is provided in Sections 3.1 to 3.7.

EP LW21-24	
------------	--

Guideline Section	Requirement	Document Reference/Comment
3 (Cont.)	 monitoring of subsidence effects, subsidence impacts and environmental consequences (including plans showing all proposed monitoring points); 	Further detail is provided in Section 3.8.
	 adaptive management to avoid repetition of any unpredicted subsidence impacts and/or environmental consequences, including capacity to detect early warning of and respond to deviations from required performance measures; 	Further detail is provided in Section 4.1.
	 procedures for investigations of incidents (including all exceedances of performance measures) and appropriate response; and 	Further detail is provided in Section 4.1.2.
	- procedures for quality assurance and review of the management system.	Further detail is provided in Sections 4.1 to 4.4.
Key Compone	nt Plans	
4	 The main body of the Extraction Plan primarily comprises a set of six key component plans. It is appropriate that these are presented in a particular order, even if some of the later plans deserve a particular priority due to local circumstances (eg the Built Features or Heritage Management Plans). The preferred order for these component plans is as follows: Water Management Plan; Land Management Plan; Biodiversity Management Plan; Heritage Management Plan; 	 Section 3 summarises the monitoring and management measures in the following component management plans: Appendix A – Water Management Plan; Appendix B – Land Management Plan; Appendix C – Biodiversity Management Plan; Appendix D – Heritage Management Plan; Appendix E – Built Features Management Plan; and Appendix F – Public Safety Management Plan.
	Built Features Management Plan; andPublic Safety Management Plan.	,,,,,,,,,,,,,,,,,,,,,,,,,,,,,,,,,,,,,,,

EP LW21-24	Rev E	December 2022	Page A1-12

Guideline Section	Requirement	Document Reference/Comment
4 (Cont.)	Each of these key component plans should follow the structure of:	
	 overview of all landscape features, heritage sites, environmental values, built features or other values to be managed under the component plan; 	Table 2 and Section 1.1 of Appendix A, Section 1.1 of Appendix B, Section 1 of Appendix C, Section 1 of Appendix D, Sections 1.1 and 2 of Appendix E and Section 1.1 of Appendix F.
	• setting out all performance measures included in the development consent relevant to the features or values to be managed under the component plan;	Section 2 of Appendix A, Section 2 of Appendix B, Section 5.4 of Appendix C, Section 5.2 of Appendix D, Section 3 of Appendix E and Section 2 of Appendix F.
	setting out clear objectives to ensure the delivery of the performance measures and all other relevant statutory requirements (including relevant safety legislation);	Section 2 of Appendix A, Section 2 of Appendix B, Section 5.4 of Appendix C, Section 3 of Appendix E and Section 2 of Appendix F.
	 proposing performance indicators to establish compliance with these performance measures and statutory requirements; 	Section 6 of Appendix A, Section 6 of Appendix B, Section 5.4 of Appendix C, Attachment 1 of Appendix E and Section 6 of Appendix F.
	 describing the landscape features, heritage sites and environmental values to be managed under the component plan, and their significance. It should be noted that a full description of such features, sites and values would commonly have been provided and considered in a recent environmental impact assessment. Consequently, this section can be relatively brief, and focus on the presentation of appropriate figures and/or graphical plans; 	Table 2 and Section 3 of Appendix A, Section 3 of Appendix B, Section 3 and Appendix L of Appendix C, Sections 2 and 5 of Appendix D, Table 1 of Appendix E and Section 3 of Appendix F.
	 fully describing all currently-predicted subsidence impacts and environmental consequences relevant to the features, sites and values to be managed under the component plan; 	Section 3 of Appendix A, Section 3 of Appendix B, Appendix L of Appendix C, Appendix C of Appendix D, Section 5 and Attachment 1 of Appendix E and Section 3 of Appendix F.
	• fully describing all measures planned to remediate these impacts and/or consequences, including any measures proposed to ensure that impacts and/or consequences comply with performance measures and/or the Applicant's commitments;	Table 2 and Section 5 of Appendix A, Section 5 of Appendix B, Section 6.2 of Appendix C, Section 4.7 of Appendix D, Attachment 1 of Appendix E and Section 5 of Appendix F.
	 describing the existing baseline monitoring network and the current baseline monitoring results, including pre-subsidence photographic surveys of key landscape features and key heritage sites which may be subject to significant subsidence impacts (such as significant watercourses, swamps and Aboriginal heritage sites); 	Table 2 of Appendix A, Section 3 and Table 2 of Appendix B, Section 3 of Appendix C and Sections 2, 3 and 5 of Appendix D.

EP LW21-24	Rev E	December 2022	Page A1-13
------------	-------	---------------	------------

Guideline Section	Requirement	Document Reference/Comment
4 (Cont.)	 fully describing the proposed monitoring of subsidence impacts and environmental consequences; 	Section 4 and Table 2 of Appendix A, Section 4 of Appendix B, Section 7.1 of Appendix C, Section 4.7 of Appendix D, Attachment 1 of Appendix E and Section 4 of Appendix F.
	 describing the proposed monitoring of the success of remediation measures following implementation; 	Section 6 of Appendix A, Section 6 of Appendix B, Attachment 1 of Appendix E and Section 6 of Appendix F.
	 fully describing adaptive management proposed to avoid repetition of unpredicted subsidence impacts and/or environmental consequences; 	Section 6 of Appendix A, Section 6 of Appendix B, Section 8 of Appendix C, Section 9.1 of Appendix D, Attachment 1 of Appendix E and Section 6 of Appendix F.
	 fully describing contingency plans proposed to prevent, mitigate or remediate subsidence impacts and/or environmental consequences which substantially exceed predictions or which exceed performance measures; 	Sections 6 and 7 of Appendix A, Sections 6 and 7 of Appendix B, Section 8 of Appendix C, Section 9 of Appendix D, Attachment 1 of Appendix E and Sections 6 and 7 of Appendix F.
	listing responsibilities for implementation of the plan; and	Table 2 of Appendix A, Section 8 of Appendix B, Section 12 of Appendix C, Section 10 of Appendix D, Attachment 1of Appendix E and Section 8 of Appendix F.
	• an attached Trigger, Action, Response Plan (effectively a tabular summary of most of the above).	Attachment 1 of Appendices A to B, Section 8.2 of Appendix C and Attachment 1 of Appendices E and F.
	All six key component plans should give appropriate consideration to risk assessment and risk management.	Technical Report 4 and reflected in Appendices A to F.
	This is particularly the case for Public Safety Management Plans and Built Features Management Plans. These two plans should include:	Technical Report 4, Section 6 of Appendix E and Section 3 of Appendix F.
	• the results of risk assessment conducted by a competent person in accordance with relevant standards and guidelines;	
	• description of the investigation and analysis methods used in determining the risk control measures and procedures, carried out by a competent person;	
	 description of all risk control measures and procedures, including a statement of the feasibility to manage identified risks; and 	
	a proposed program for implementation of the proposed risk control measures and procedures.	

EP LW21-24	Rev E	December 2022	Page A1-14

Table A1-3 (Continued)Requirements of the Draft Extraction Plan Guideline

Guideline Section	Requirement	Document Reference/Comment
4 (Cont.)	The Public Safety Management Plan must address all potential safety hazards to the public. The scope of the Plan should include management of health and safety risks due to:	Sections 1.1 and 3 of Appendix F.
	potential subsidence impacts on built features;	
	potential instability of cliff formations or steep slopes caused by subsidence;	
	deformations or fracturing of any land caused by subsidence, and	
	any other impacts of subsidence.	
	This Plan should address management measures such as:	
	monitoring of areas posing safety risks;	Section 4 of Appendix F.
	erection of warning signs and possible entry or use restrictions;	Section 5 of Appendix F.
	• backfilling of surface cracks and/or re-profiling of humps and swales on tracks and roads;	Section 5 of Appendix F and Appendix B.
	infilling of pot holes;	Section 5 of Appendix F and Appendix B.
	securing of potentially unstable structures and rock masses;	Section 5 of Appendix F and Appendix B.
	• identification of potential flood-related impacts that may pose a risk to public safety; and	Not applicable.
	 provision of regular updates regarding mining progress to the community where management of public safety is a significant issue. 	Not applicable (WCPL-owned land).
	It may be appropriate that owners of either land or infrastructure are compensated in some manner for damage, disturbance, access requirements or other inconvenience associated	The Longwalls 21 to 24 Application Area is located entirely within WCPL-owned land.
	with mining and mine subsidence. Such compensation may reflect the requirements of the <i>Mine Subsidence Compensation Act 1961</i> , Part 13 of the <i>Mining Act 1992</i> and/or conditions of development consent.	All assets within the Longwalls 21 to 24 Application Area are WCPL-owned.

EP LW21-24	Rev E	December 2022	Page A1-15

Table A1-3 (Continued) Requirements of the Draft Extraction Plan Guideline

Guideline Section	Requirement	Document Reference/Comment
Subsidence N	Ionitoring Program	
5	The key component plans should be followed by a Subsidence Monitoring Program.	Section 3.8 and Appendix H (Subsidence Monitoring Program).
	This program should address two purposes. The first is to set out the program for monitoring the <i>subsidence effects</i> associated with the proposed coal extraction.	Section 3 of Appendix H.
	The second is to summarise and consolidate the various environmental monitoring programs presented in each of the key component plans.	Section 4 of Appendix H.
	Subsidence Effects Monitoring Program	
	The Subsidence Effects Monitoring Program must provide sufficient information on subsidence effects to fully support implementation of the Extraction Plan. It should have clearly stated objective(s) and address the following:	
	 proposed subsidence monitoring activities (individually specified); 	Section 3 and Table 1 of Appendix H.
	information or subsidence parameters to be obtained from each monitoring activity;	Table 1 of Appendix H.
	 proposed locations and/or extents where each monitoring activity will be undertaken, in particular, the proposed layout and/or locations of instrumentation, monitoring points or inspections (including graphical plans); 	Table 1 and Attachment 1 of Appendix H.
	 proposed timing, frequency and duration of each monitoring activity; 	Table 1 of Appendix H.
	 proposed monitoring methods, technologies, industry standards (eg ICSM Standards (SP1) Version 2.0) or Codes of Practice to be applied in undertaking each monitoring activity; 	Table 1 of Appendix H.
	 proposed measures and procedures for quality assurance and competence of personnel undertaking monitoring activities; 	Section 3 of Appendix H.
	proposed procedures to record monitoring results;	Section 3.3 of Appendix H.
	 proposed reporting monitoring results, including the frequency of reporting. The primary recipient of reports is DRE, and required reporting frequency will depend on the significance of features which are subject to risk of subsidence impact and consequence, and the scale of that risk; and 	Section 3.3 of Appendix H.
	capacity of the program to detect early warning of deviations from the defined performance measures and associated performance indicators.	Section 3 of Appendix H.

EP LW21-24Rev EDecember 2022Page A1-16

Table A1-3 (Continued)Requirements of the Draft Extraction Plan Guideline

Guideline Section	Requirement	Document Reference/Comment
5 (Cont.)	Environmental Monitoring Program Summary	
	The Subsidence Effects Monitoring Program must summarise and consolidate the various monitoring programs presented in each of the key component plans, including the Built Features and Public Safety Management Plans. These environmental monitoring programs should be directed towards <i>monitoring the subsidence impacts and environmental consequences</i> of mine subsidence.	Section 3.8, and Section 4 of Appendix H.
	It should contain figures showing the monitoring sites for each of the various monitoring programs, as well as a consolidated figure or figures showing all monitoring sites.	Figure 1 and 2 of Appendix H.
	It should be noted that the purpose of this summary is not to <i>repeat</i> the monitoring programs which are in themselves important elements of each of the key component plans. Instead the purpose is to present a consolidated overview of the six monitoring programs, enabling ready review of the overall monitoring program. As such, clear figures and tabulated information are critical.	Noted.
Implementatio	n	
6	This section of the Extraction Plan should address all key elements of how the plan is going to	Section 4 has been structured as follows:
	be implemented, including reporting, regular review and key responsibilities. This section should follow the structure set out below:	 Section 4.1 – Adaptive Management and Contingency Response.
	Reporting Framework;	 Section 4.2 – Reporting Framework.
	Review of the Extraction Plan;	 Section 4.3 – Review of the Extraction Plan.
	Review of other Management Plans; and	 Section 4.4 – Review of Other Management Plans.
	Key Responsibilities.	Section 4.5 – Key Responsibilities.

EP LW21-24	Rev E	December 2022	Page A1-17

Table A1-3 (Continued)Requirements of the Draft Extraction Plan Guideline

Guideline Section	Requirement	Document Reference/Comment
6 (Cont.)	The reporting framework is a critical section of the Extraction Plan. DPE and DRE both consider that there is value in developing and applying a standard reporting framework for all mines which are operating under an Extraction Plan approved after 30 September 2014. The required elements of this framework are:	Table 21 presents the proposed reporting framework for Longwalls 21 to 24.
	• incident reporting, following any occasion of incident, in accordance with the conditions of consent and/or environment protection licence and/or any requirements in the TARP(s);	
	 bi-monthly subsidence impact reporting, following regular monthly inspections, but only if any new impact is identified. Impacts should be clearly distinguished between those which are within predictions, those which exceed predictions but remain within performance measures and/or performance indicators, and those which exceed performance measures and/or performance indicators. Impact reporting must include a full description, location identification using aerial photos with longwall layout superimposed, good photos of the impact, and preliminary characterisation of the impact in accordance with the relevant TARP(s); 	
	• six-monthly reporting of all impacts and environmental monitoring results, including:	
	 a comprehensive summary of all impacts, including a revised characterisation according to the relevant TARP(s); 	
	- any proposed actions resulting from Triggers being met in the TARP, or other actions;	
	- assessment of compliance with all relevant performance measures and indicators;	
	 a comprehensive summary of all quantitative and qualitative environmental monitoring results, including landscape monitoring, water quality data, water flow and pool level data, piezometer readings, etc; and 	
	• Annual Review (or Annual Environmental Management Report) reporting, to be based on each two successive six-monthly reports of impacts and environmental monitoring results. A summary of subsidence effects monitoring results should also be included.	
	DPE and/or DRE may agree to a lesser frequency for the bi-monthly and six-monthly reporting set out above, where subsidence impacts and environmental consequences at the mine are relatively rare and benign in character.	
	This section of the Extraction Plan should also set out, clearly and in tabular fashion, which agencies will receive copies of each of the types of reports discussed above. The means of submission should also be set out. DPE and DRE's preferred method of submission for all reports provided at less than annual frequency is by email.	

EP LW21-24 Rev E December 2022 Page A1-18	
---	--

Table A1-3 (Continued) Requirements of the Draft Extraction Plan Guideline

Guideline Section	Requirement	Document Reference/Comment
6 (Cont.)	Processes for the future <i>review of the Extraction Plan</i> should also be set out in detail. Such reviews should take place in the following circumstances:	Section 4.3.
	as required under consent conditions (see below);	
	where unpredicted subsidence impacts and/or environmental consequences have required the implementation of contingency plans; and	
	when preparing a subsequent Extraction Plan.	
	Where unpredicted subsidence impacts and/or environmental consequences have occurred, adaptive management requires the implementation of previously approved processes to consider and implement measures to prevent their re-occurrence. However, in certain circumstances (ie where the exceedances are particularly significant and/or are continuing to occur), adaptive management may require a more fundamental review of the Extraction Plan. The Extraction Plan should set out the circumstances in which it is considered that the Plan itself (or any of its key elements) would be reviewed.	Section 4.1.2.
	Development of an Extraction Plan may require <i>review of other management plans</i> . For example, conditions of consent regarding Extraction Plans require that the Extraction Plan include any consequential revisions for the mine's Rehabilitation Management Plan. Other plans may also need to be reviewed (eg management plans applying more broadly to the whole minesite, such as DRE's Mine Operations Plan). This section of the Extraction Plan should set out the process for such review, but not the proposed revisions themselves. The proposed revisions should be separately forwarded, as a proposed amendment to the relevant plan.	Management plans proposed to be reviewed to incorporate Longwalls 21 to 24 are identified in Section 4.4.
	The Implementation section of the plan should also set out in detail who is responsible for implementing its various requirements (<i>key responsibilities</i>). This sub-section should clearly identify which officers of the Applicant (or consultancy) have key responsibility for ensuring the implementation of the overall Extraction Plan, its key component plans and other elements, who has responsibility for incident and other reporting, who is responsible for decisions to activate TARPs, who is responsible for various elements of the plan's future review, etc.	Section 4.5.

Table A1-3 (Continued)Requirements of the Draft Extraction Plan Guideline

Guideline Section	Requirement	Document Reference/Comment
Graphical Plan	15	
7	The following plans are required as part of the application.	Plans 1 to 7 in Coal Resource Recovery Plan (Appendix
	Plan 1 Plan 5	G).
	Plan 2 Plan 6	
	Plan 3 Plan 7	
	Plan 4	
	Notes to all Plans:	Plans 1 to 7 in Coal Resource Recovery Plan (Appendix
	(i) While the plans need not be in the exact format set out above, all the requested information must be supplied.	G).
	(ii) All plans need to be clear, uncluttered and legible.	
	(iii) All plans should be of the same scale and size and cover the same area so that they can be compared to assess surface and underground features.	
	(iv) A copy of coloured aerial photography of the Extraction Plan application area and its immediate surroundings with an outline of existing and proposed workings should be included, where available. Aerial photography of an adequate scale to show significant surface features should be used.	
	(v) The preferred sheet size is A0. The plans should be contained within a border. There should be a title block on the plans containing:	
	name of the Applicant;	
	name of mine;	
	Extraction Plan title;	
	graphical plan title and reference number;	
	• scale;	
	date of last revision; and	
	• Mine Manager's signature and date of signing to testify to the Manager's acceptance of the information shown on the plans.	

EP LW21-24	Rev E	December 2022	Page A1-20

Table A1-3 (Continued) Requirements of the Draft Extraction Plan Guideline

Guideline Section	Requirement	Document Reference/Comment
Attachments to	o the Extraction Plan	
8	Any required Coal Resource Recovery Plan should also be included as an attachment.	Coal Resource Recovery Plan (Appendix G).
	Extraction Plans are also required to include details of a program to collect sufficient baseline data for any necessary future Extraction Plans. Details regarding the program to gather baseline data to support future plans should also be included as an attachment.	Attachment 3.

EP LW21-24	Rev E	December 2022	Page A1-21

Table A1-4 Mining Lease Requirements

Condition Number	Condition	Document Reference/Comment					
Mining Lease	Lease 1594 and Mining Lease 1572						
4	(b) The lease holder must not undertake any underground mining operations that may cause subsidence except in accordance with an approved Extraction Plan.	This application.					
	(c) The lease holder must ensure that the approved Extraction Plan provides for the effective management of risks associated with any subsidence resulting from mining operations carrie under this lease.	Technical Report 4 and Appendices A to F. ed out					
	(d) The lease holder must notify the Secretary within 48 hours of any:	Section 4.2.					
	 (i) incident caused by subsidence which has a potential to expose any person to health a safety risks; 	Ind					
	 significant deviation from the predicted nature, magnitude, distribution, timing and dura subsidence effects, and of the potential impacts and consequences of those deviation built features and the health and safety of any person; or 						
	 (iii) significant failure or malfunction of a monitoring device or risk control measure set out approved Extraction Plan addressing: 	in the					
	A. built features;						
	B. public safety; or						
	C. subsidence monitoring.						
12	Operations must be carried out in a manner that ensures the safety of persons or stock in the vicin the operations. All drill holes shafts and excavations must be appropriately protected, to the satisfies of the Director General, to ensure that access to them by persons and stock is restricted. Abandous shafts and excavations opened up or used by the lease holder must be filled in or otherwise render safe to a standard acceptable to the Director-General.	action					
13	(a) Land disturbed must be rehabilitated to a stable and permanent form suitable for a subseque use acceptable to the Director-General and in accordance with the Mining Operations Plan so						
	 there is no adverse environmental effect outside the disturbed area and that the land is pr drained and protected from soil erosion. 	operly					
	• the state of the land is compatible with the surrounding land and land-use requirements.						
	 the landforms, soils, hydrology and flora require no greater maintenance than that in the surrounding land. 						

	EP LW21-24 F	Rev E [December 2022	Page A1-22
--	--------------	---------	---------------	------------

Condition Number	Condition	Document Reference/Comment
13 (cont.)	 in cases where revegetation is required and native vegetation has been removed or damaged, the original species must be re-established with close reference to the flora survey included in the Mining Operations Plan. If the original vegetation was not native, any re-established vegetation must be appropriate to the area and at an acceptable density. 	Appendix I (Rehabilitation Management Plan).
	 the land does not pose a threat to public safety. 	Appendix F (Public Safety Management Plan).
	(b) Any topsoil that is removed must be stored and maintained in a manner acceptable to the Director-General.	Appendix I (Rehabilitation Management Plan).
16	Operations must be carried out in a manner that does not cause or aggravate air pollution, water pollution (including sedimentation) or soil contamination or erosion, unless otherwise authorised by a relevant approval, and in accordance with an accepted Mining Operations Plan. For the purpose of this condition, water shall be taken to include any watercourse, waterbody or groundwaters. The lease holder must observe and perform any instructions given by the Director-General in this regard.	Appendix A (Water Management Plan) and Appendix B (Land Management Plan).
17	Operations must not interfere with or impair the stability or efficiency of any transmission line, communication line, pipeline or any other utility on the lease area without prior written approval of the Director-General and subject to any conditions he may stipulate.	Appendix E (Built Features Management Plan) All assets within the Longwalls 21 to 24 Application Area are WCPL-owned.
18	(a) Activities on the lease must not interfere with or damage fences without the prior written approval of the owner thereof or the Minister and subject to any conditions the Minister may stipulate.	Appendix B (Land Management Plan) All fences within the Longwalls 21 to 24 Application Area are WCPL-owned.
19	(a) Operations must not affect any road unless in accordance with an accepted Mining Operations Plan or with the prior written approval of the Director-General and subject to any conditions he may stipulate.	Appendix B (Land Management Plan) and Appendix E (Built Features Management Plan) All roads and tracks within the Longwalls 21 to 24 Application Area are WCPL-owned.
27	(A) Notwithstanding any Mining Operations Plan, the lease holder must not mine within any part of the lease area which is within the notification area of the Wambo Tailings Dam without the prior written approval of the Minister and subject to any conditions that he may stipulate.	The Longwalls 21 to 24 Application Area does not intersect the Notification Area of any Prescribed Dams (Appendix E [Built Features Management Plan]).
Annexure A (12/11/2013)	(a) Notwithstanding any Mining Operations Plan, the leaseholder must not mine within any part of the lease area which is within the notification area of the Wambo South Water Dam without the prior written approval of the Minister and subject to any conditions that he may stipulate.	The Longwalls 21 to 24 Application Area does not intersect the Notification Area of any Prescribed Dams (Appendix E [Built Features Management Plan]).

EP LW21-24 Rev E December 2022 Page A1-23

Condition Number	Condition	Document Reference/Comment
Coal Lease 3	97	
1	(d) Where the registered holder desires to commence and to carry out underground mining operations within the subject area or where the Minister notifies the registered holder that he proposes to issue a direction pursuant to paragraph (c) of this condition the registered holder shall furnish to the Minister a plan showing the proposed workings in the section of land to be so mined together with such other details as the Minister may require.	Workings which are the subject of this application are shown on Plan 7 of Appendix G (Coal Resource Recovery Plan).
26	The registered holder shall not interfere in any way with any fences on or adjacent to the subject area unless with the prior written approval of the owner thereof of the Minister and subject to such conditions as the Minister may stipulate.	Appendix B (Land Management Plan) and Appendix E (Built Features Management Plan). All fences within the Longwalls 21 to 24 Application Area are WCPL-owned.
27	The registered holder shall observe any instruction given or which may be given by the Minister with a view to minimising or preventing public inconvenience or damage to public or private property.	Appendix E (Built Features Management Plan). All assets within the Longwalls 21 to 24 Application Area are WCPL-owned.
30	Subject to any specific condition of this lease providing for rehabilitation of any particular part of the subject area affected by mining or activities associated therewith, the registered holder shall;	Appendix I (Rehabilitation Management Plan).
	 (a) reinstate, level, regrass, reforest and contour to the satisfaction of the Minister, any part of the subject area that may in the opinion of the Minister have been damaged or deleteriously affected by mining operations; and 	
	(b) fill in, seal or fence, to the satisfaction of the Minister, any excavation within the subject area.	
31	If requested so to do by the Minister and within such time as may be stipulated by the Minister the registered holder shall carry out to the satisfaction of the Minister surveys of structures, buildings and	Pre-mining inspections are outlined in Appendix E (Built Features Management Plan).
	pipelines on adjacent landholdings to determine the effect of operations on any such structures, buildings and pipelines.	All assets within the Longwalls 21 to 24 Application Area are WCPL-owned.
33	If so directed by the Minister the registered holder shall rehabilitate to the satisfaction of the Minister and within such time as may be allowed by the Minister any lands within the subject area which may have been disturbed by the operations hereby authorised.	Appendix I (Rehabilitation Management Plan).
36	If so directed by the Minister the lease holder shall rehabilitate to the satisfaction of the Minister and within such time as may be allowed by the Minister any lands within the subject area which may have been disturbed by mining or prospecting operations whether such operations were or were not carried out by the lease holder.	Appendix I (Rehabilitation Management Plan).

EP LW21-24	December 2022	Page A1-24	

Condition Number	Condition	Document Reference/Comment
40	The lease holder shall provide and maintain to the satisfaction of the Minister efficient means to prevent contamination, pollution, erosion or siltation of any river, stream, creek, tributary, lake, dam, reservoir, watercourse or catchment area or any undue interference to fish or their environment and shall observe any instruction given or which may be given by the Minister with a view to preventing or minimising the contamination, pollution, erosion or siltation of any river stream, creek, tributary, lake, dam, reservoir, watercourse or catchment area or any undue interference to fish or their environment.	Appendix A (Water Management Plan), Appendix B (Land Management Plan) and Appendix C (Biodiversity Management Plan).
46	Operations shall be carried out in such a manner as to interfere as little as possible with natural flora and fauna and the registered holder shall comply with any direction given or which may be given in this regard by the Minister or the Director-General.	Appendix B (Land Management Plan) and Appendix C (Biodiversity Management Plan).
52	The lease holder shall conduct operations in such a manner as to not cause or aggravate soil erosion and the lease holder shall observe and perform any instructions given or which may be given by the Minister with a view to minimising or preventing soil erosion.	Appendix B (Land Management Plan) and Appendix I (Rehabilitation Management Plan).
59	In the event of operations being conducted on the surface of any road, track or firetrail traversing the subject area or in the event of such operations causing damage to or interference with any such road, track or firetrail the lease holder, at his own expense, shall if directed to do so by the Minister provide to the satisfaction of the Minister an alternate road, track or firetrail in a position as required by the Minister and shall allow free and uninterrupted access along such alternate road, track or firetrail and, if required to do so by the Minister, the lease holder shall upon completion of operations rehabilitate the surface of the original road, track or firetrail to a condition satisfactory to the Minister.	Appendix B (Land Management Plan) and Appendix D (Built Features Management Plan) All roads and tracks within the Longwalls 21 to 24 Application Area are WCPL-owned.
68	(a) The marks in connection with any trigonometrical station erected on or near the subject area shall not be interfered with and the unrestricted right of access to such station by authorised persons and also the right to clear sight lines to surrounding stations is reserved at all times.	There are state survey control marks located within the Longwalls 21 to 24 Application Area. Any movements to survey control marks would be managed in accordance with this condition.
73	 (a) The registered holder shall as far as is practicable so conduct operations as not to interfere with or impair the stability of any:- (i) telephone line; (ii) power transmission line; (iii) pipeline traversing the subject area. 	Appendix E (Built Features Management Plan). All assets within the Longwalls 21 to 24 Application Area are WCPL-owned.

EP LW21-24 Rev E December 2022 Page A1-25			
	EP LW21-24	Rev E	Page A1-25

Condition Number		Condition	Document Reference/Comment
Schedule A	(b)	The lease holder must not undertake any underground mining operations that may cause subsidence except in accordance with an approved Extraction Plan.	This application.
	(c)	The lease holder must ensure that the approved Extraction Plan provides for the effective management of risks associated with any subsidence resulting from mining operations carried out under this lease.	Technical Report 4 and Appendices A to F.
	(d)	The lease holder must notify the Secretary within 48 hours of any:	Section 4.2.
		 (i) incident caused by subsidence which has a potential to expose any person to health and safety risks; 	
		 significant deviation from the predicted nature, magnitude, distribution, timing and duration of subsidence effects, and of the potential impacts and consequences of those deviations on built features and the health and safety of any person; or 	
		 (iii) significant failure or malfunction of a monitoring device or risk control measure set out in the approved Extraction Plan addressing: 	
		A. built features;	
		B. public safety; or	
		C. subsidence monitoring.	

EP LW21-24	Rev E	December 2022	Page A1-26

WAMBO COAL PTY LIMITED



SOUTH BATES EXTENSION UNDERGROUND MINE

EXTRACTION PLAN LONGWALLS 21 TO 24

ATTACHMENT 2 RELEVANT CONSULTATION RECORDS





Peter Jaeger Environment & Community Manager Wambo Coal Pty Ltd PMB 1 Singleton NSW 2330

02/09/2021

Dear Mr Jaeger

Wambo Coal Mine (DA 305-7-2003) South Bates Extension - Shortening of Longwalls 22, 23 and 24

I refer to your letter dated 25 June 2021 requesting longwalls (LWs), LWs 22, 23 and 24 be shortened in accordance with condition 2 of Schedule 3 of the Wambo Coal Mine development consent (DA 305-7-2003), due to the presence of a geological fault.

I note that Table 1 presented in your letter suggests that the reduction in longwall lengths would likely result in reduced or negligible changes to the predicted subsidence impacts and environmental consequences on the surface. Therefore, this reduction would not significantly change previously assessed impacts to natural and built features as described in the Environmental Assessment for Modification 17.

The Resources Regulator (RR) and Mining, Exploration and Geoscience (MEG) were engaged to provide advice on the reduction in longwall lengths, and while neither raised any objections or issues, RR requested that the Mining Operations Plan / Rehabilitation Management Plan be updated where necessary to reflect any approved changes.

Considering the above, I agree that you may shorten the longwall panels given you predict there is no increase to subsidence impacts or environmental consequences, therefore meeting the requirements of condition 2 of Schedule 3 of the Wambo Coal Mine development consent (DA 305-7-2003).

Please ensure that relevant figures and subsidence predictions in the approved Extraction Plan are updated to reflect the changed layout.

If you wish to discuss the matter further, please contact Sarah Clibborn on 8837 6095 or via email at <u>sarah.clibborn@planning.nsw.gov.au</u>.

Yours sincerely

Carl Dumpleton A/Director Resource Assessments (Coal & Quarries)

as nominee of the Secretary



Nicole Dobbins Senior Environmental Advisor Wambo Coal Pty Ltd PMB 1 Singleton NSW 2330

1 April 2021

Dear Ms Dobbins

Wambo Underground Coal Mine (DA 305-7-2003-i) Extraction Plan for Longwalls 21 to 24

I refer to the Extraction Plan for Longwalls (LWs) 21 to 24, which has been prepared in accordance with condition B7 of Schedule 2 of the above development consent and revised to address the Department's comments dated 15 January 2021, to include a revised mining schedule, and to include a number of recently approved supplementary management plans.

The Department has carefully reviewed the Extraction Plan (including its various sub-plans) and is satisfied that it addresses the relevant requirements of the development consent (see **Attachment A**).

Accordingly, the Secretary has approved the Extraction Plan (Revision B, dated January 2021), subject to the following administrative amendments:

- The fourth paragraph on page 26 of the Extraction Plan requires re-wording and states incorrect water volumes for seepage from North Wambo Creek into the underground workings. This same information is presented in paragraph 8 on page 17 of the approved Water Management Plan that forms Appendix A of the Extraction Plan. Please amend as per the email sent to the Department on 31 March 2021.
- The third paragraph on page 27 states that mitigation measures to manage predicted subsidence impacts on North Wambo Creek are summarised in Section 5. However, Section 5 of the EP is the reference section. Section 3.1 summarises water management. Please check all cross references within the EP and update where required prior to issuing the final version of the document.
- On page 36 of the main EP, update references to the Water Management Plan to reflect the currently approved version of the document.
- Include a copy of the MEG (formerly DRG) letter regarding LWs 21 to 24 in Attachment 2 to the EP.

Please forward a final version of the Extraction Plan, incorporating the above amendments, to the Department by **Tuesday 6 April 2021**. The final version of the approved plan should also be placed on the project website as soon as possible.

If you wish to discuss the matter further, please contact Sarah Clibborn on 8837 6095.

Yours sincerely

Lauren Evans A/Director Resource Assessments

as nominee of the Planning Secretary

ATTACHMENT A

Consideration of Approval of Extraction Plan for Longwalls 21 to 24

- As required by condition B7 of the development consent for Wambo Underground Coal Mine (DA 305-7-2003-i), the Extraction Plan (EP) for Longwalls (LW) 21 to 24 consists of an overarching document that describes the proposed mining operations, technical reports and a series of specialist management plans (MPs) including a:
 - Water MP;
 - Land Management MP;
 - Biodiversity MP;
 - Heritage MP;
 - Built Features MP;
 - Public Safety MP;
 - Coal Resource Recovery Plan;
 - Subsidence Monitoring Plan; and
 - Rehabilitation MP.

The EP was submitted by Wambo Coal Pty Ltd (WCPL), a subsidiary of Peabody. The EP was prepared by suitably qualified experts appointed by the Planning Secretary.

- 2. Many of these MPs have only minor changes from when they were reviewed in June 2019 as part of the Extraction Plan approval process for LWs 17 to 20.
- 3. In July 2020, the Department sought advice on the draft EP from seven government agencies. Responses from six agencies were received.
- 4. BCD provided minor comments on the Biodiversity MP which were addressed in a revised version of the Extraction Plan.
- 5. MEG advised that it was satisfied with the information provided in the Coal Resource Recovery Plan and that the extraction of LWs 21 to 24 would provide an appropriate return to NSW.
- 6. Heritage NSW advised that it was satisfied that the management measures proposed are adequate and appropriate given the nature of the archaeological record and the range of activities to be undertaken within the operational footprint of the mine.
- 7. SA NSW advised that it has no comments as the EP indicated that subsidence impacts would be in accordance with the development consent and the application area is located within Wambo mine owned land.
- 8. The Resource Regulator advised that it had no comment to make in relation to this Extraction Plan.
- The Natural Resource Access Regulator (NRAR) advised that it had no comment to make in relation to the EP. NRAR also noted that they were in the process of coordinating a response from the Department of Planning Industry and Environment Water branch (DPIE Water). Advice from DPIE Water will be forwarded to WCPL upon receipt.
- 10. The Planning Secretary approved a reduction in length for LW 19 on 13 November 2019 and LW 20 on 15 April 2020 due to the interception of a previously unidentified geological feature.
- 11. WCPL propose to commence extraction of LW 21 on 30 March 2021.
- 12. The extraction of LWs 21 to 24 would recover approximately 6.6 million tonnes of run-of-mine coal from the Whybrow Seam.
- 13. LWs 21 to 24 would be 261 m wide, with chain pillars between 21 m and 37.2 m wide and lengths ranging from 1505 m to 1870 m. The height of mining is expected to range between 2.3 m and 3.0 m, with a depth of cover ranging between 60 m and 290 m.

14. The subsidence predictions for LWs 21 to 24 are summarised below in **Table 1**. These predictions are equal to or less than those approved under DA 305-7-2003 and its subsequent modifications.

Longwalls	Depth of Cover to the Whybrow Seam (m)	Subsidence (mm)	Tilt (mm/m)	Hogging Curvature (km ⁻ ¹)	Sagging Curvature (km ⁻ ¹)
Longwall 21	60 to 280	1,750	70	> 3.0	> 3.0
Longwall 22	60 to 290	1,850	80	> 3.0	> 3.0
Longwall 23	70 to 290	1,850	75	> 3.0	> 3.0
Longwall 24	65 to 220	1,850	80	> 3.0	> 3.0
Cumulative Subsidence	60 to 290	1,950	85	> 3.0	> 3.0

Table 1: Maximum Predicted Total Subsidence, Tilt and Curvatures for Longwalls 21 to 24

- 15. Key surface features overlying LWs 21 to 24 are shown in **Figure 1**.
- 16. Overall, it is predicted that direct subsidence impacts to areas above the previous finishing ends of LWs 17 to 24 will be reduced.
- 17. Longwalls 21 to 24 are adjacent to the Wollemi National Park and its escarpment (**Figure 2**). The subsidence assessment conducted by Mine Subsidence Engineering Consultants (MSEC, 2017) for the South Bates Extension Modification Environmental Assessment (MOD 17 EA) concluded that the cliffs associated with the escarpment were not expected to experience any conventional tilts, curvatures of strains. This is due to LWs 17 to 25 having been designed to remain outside the 26.5° angle of draw from the base of the Wollemi National Park escarpment, therefore mitigating subsidence risk. Vertical subsidence for the cliffs associated with the escarpment is predicted to be less than 20mm, which is consistent with the predictions presented in the EA. It is predicted that the resultant subsidence from the mining of these LWs would have negligible impacts and environmental consequences on the Wollemi National Park and escarpment.
- 18. Key biodiversity features with subsidence impact performance measures are shown in Figure 3.
- 19. The subsidence modelling for the previous layout of LWs 17 to 24 predicted increased ponding in some areas, with the potential to result in vegetation death. The subsidence modelling for the proposed layout of LWs 21 to 24 indicates that ponding will no longer occur in vegetated areas, and associated impacts on vegetation are therefore unlikely.
- 20. Changes to the grade of the North Wambo Creek Diversion are not predicted as a result of the proposed layout of LWs 21 to 24. It is no longer predicted that potential subsidence impacts could result in increased connectivity between the North Wambo Creek Diversion and the underground workings.
- 21. There is potential for there to be additional seepage from the natural North Wambo Creek to the underlying strata as a result of subsidence associated with LWs 21 to 24. The maximum predicted additional seepage is estimated to be up to 0.1ML/day. This is consistent with the predictions presented in the MOD 17 EA.
- 22. There is potential for a meander cutoff to develop across the finishing ends of LWs 23 and 24, as well as an increase in in-channel storage and ponding at the north-eastern ends of all Longwall panels. WCPL proposes to monitor this area following completion of subsidence of LWs 23 and 24 to identify areas requiring remediation.
- 23. Modelling suggests that overtopping of the existing drainage bund that overlies LWs 17-24 is now only likely to occur in one location, resulting in the need for only one batter chute to manage overland flows into the North Wambo Creek Diversion.
- 24. Minor changes to the predicted subsidence impacts on ephemeral drainage lines are predicted above LWs 21 to 24. Modelling suggests that there may be changes to the geometry of flow paths towards the North

Wambo Creek and Creek Diversion. Without appropriate mitigation measures, the streamlines above LW 23 may become discontinuous at the northern end of the panel, no longer meeting North Wambo Creek and resulting in ponding and erosion. The approved Water Management Plan and the Contingency Plan detail the measures that will be implemented to effectively monitor and manage these risks. These measures include regular visual inspections, post-subsidence assessment, and implementation of response plans and remediation works (for example, infilling cracks with soil, grouting, installation of geomembrane, recompacting and regrading).

- 25. The potential impacts on Permian Aquifers that may result from extraction of LWs 21 to 24 are expected to be consistent with those presented in the MOD 17 EA.
- 26. A reduction in direct subsidence impacts to Open Artefact Site 231 is expected in comparison to the predicted impacts detailed in the MOD 17 EA. The predicted impacts on the remaining Aboriginal Cultural Heritage sites are expected to be consistent with those presented in the MOD 17 EA.
- 27. Predicted subsidence impacts on Historic Heritage sites are anticipated to be consistent with those presented in the MOD 17 EA.
- 28. Overall, it is considered that the EP satisfies the relevant requirements of the development consent and should be approved, subject to some minor administrative amendments as noted in the attached document review table included as **Attachment B**.



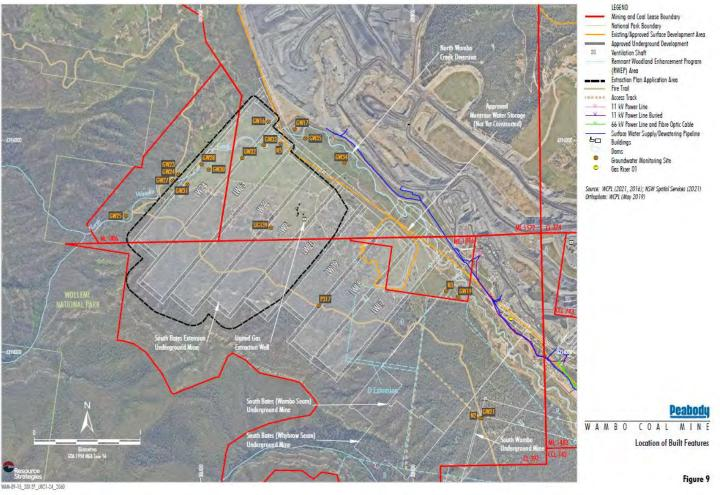


Figure 1 – Location of Built Features

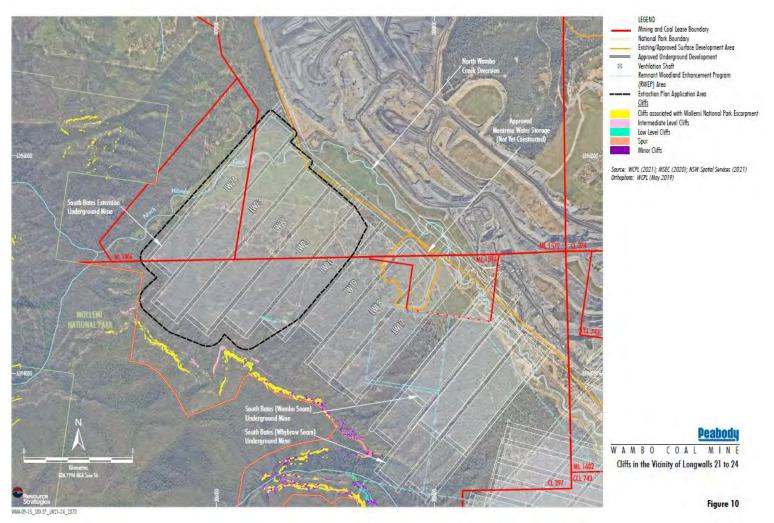


Figure 2 – Cliffs in the Vicinity of LWs 21 to24

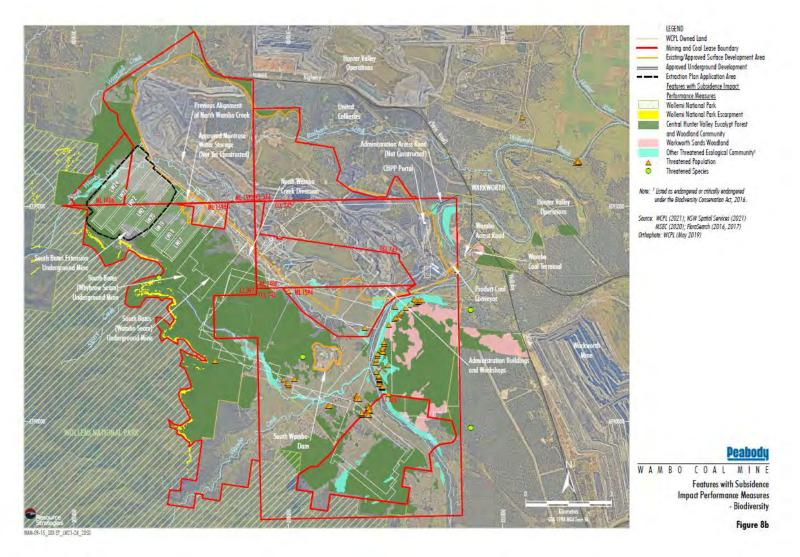


Figure 3 – Biodiversity Features

ATTACHMENT B

Wambo Coal Extraction Plan – Longwalls 21 – 24 dated January 2021 Review Completion Date: 25/3/2021 Reviewer/s: M. Hollis and S. Clibborn

Condition B7 of Schedule 2	Satisfactory (Yes/No)	Comment	Action Required
The Applicant must prepare an Extraction Plan for all second workings on the site to the satisfaction of the Planning Secretary. Each Extraction Plan must:	-	The Extraction Plan (EP) is considered a well-structured and written document, which includes good quality figures. The EP includes clear summaries of subsidence predictions, impacts, monitoring, management and performance measures.	Nil.
(a) be prepared by a suitably qualified and experienced person/s whose appointment has been endorsed by the Planning Secretary;	Yes	Section 1.1 indicates that the EP has been prepared by Wambo Coal Pty Ltd (WCPL) with assistance from six specialised sub- consultants endorsed by the Department of Planning, Industry & Environment (DPIE) (see letter dated 28/2/20 provided in Attachment 2).	Nil.
(b) include detailed plans of existing and proposed first and second workings and any associated surface development;	Yes	Figures 2, 3 and 6 in the main EP document provide general figures of the longwall layout. Figures 8a, 8b, 9 and 10 show the locations of surface features above this group of longwalls. More detailed figures comparing the proposed and existing workings, surface features, seam workings and geological sections are included in the Coal Resource Recovery Plan at Attachment G.	Nil.
(c) provide updated predictions of the potential subsidence effects, subsidence impacts and environmental consequences of the proposed mining covered by the Extraction Plan, incorporating any relevant information obtained since this consent;	Yes	Section 2.1 of the main EP document provides a summary of the revised subsidence predictions, impacts and environmental consequences of the longwall layout for, Longwalls 21 to 24. including a summary of comparisons with the previous predictions. Updated predictions are also provided in Technical Reports 1 to 4. Figure 7 depicts the latest subsidence predictions for longwalls 21 to 24. Table 6 of the EP provides a summary of predicted changes resulting from the updated longwall layout. The subsidence report is considered adequate.	Nil.
(d) describe in detail the performance criteria to be implemented to ensure compliance with the performance measures in Table 1 and Table 2, and manage or remediate any impacts and/or environmental consequences to meet the	Yes	Performance measures, monitoring, management and reporting commitments are summarised in the Overview at the start of the document. Section 1.5 of the EP details the subsidence impact performance measures,	Nil.

Condition B7 of Schedule 2	Satisfactory (Yes/No)	Comment	Action Required
rehabilitation objectives in condition B104, including: (i) a trigger action response plan to identify risks and specific follow up actions to avoid exceedances of the performance measures; and (ii) a contingency plan that expressly provides for adaptive management where monitoring indicates that there has been an exceedance of the performance measures, or where any such exceedance appears likely;	(Yes/No)	 Section 3 of the EP outlines the relevant subsidence management and monitoring processes. Table 5 – Subsidence impact performance measures Table 12 – Water Performance Measures Table 15 – Biodiversity Performance Measures Table 18 – Built Features Performance Measures Figures 8a and 8b show features with subsidence performance measures. Performance measures are also included in Appendix A, B, C, D, E, F, H and I of the EP. Performance measures generally reflect those listed in Tables 1 and 2 of the consent. Trigger Action Response Plans are provided in the individual management plans, included in Appendices A, B, C, D, E and F. 	
(e) include the following to the satisfaction of the Resources Regulator (or DRG, as the case may require):	Yes	Adaptive management and contingency plans are described in Sections 4.1 to 4.5 of the main EP. Tables 12,15 and 18 also include contingency measures. A Coal Resource Recovery Plan (CRRP) is included as Appendix G. The CRRP has been updated to include Longwalls 21 to 24. MEG (formerly DRG) advised that it was satisfied with the Coal	Include a copy of the MEG (formerly DRG) letter regarding LWs 21-24 in Attachment 2 to the EP.
(i) a coal resource recovery plan that demonstrates effective recovery of the available resource;		Resource Recovery Plan in the former EP for Longwalls 17-20 on 12 June 2018 and this letter is included. However the most recent correspondence expressing MEG (formerly DRG) satisfaction with the current EP is not included. The Resources Regulator did not provide any comment on the Extraction Plan or its Appendices.	
 (ii) a Subsidence Monitoring Program to: provide data to assist with the management of the risks associated with subsidence (conventional and non-conventional); validate the subsidence predictions; and analyse the relationship between the subsidence effects and impacts under the plan against those predicted and any ensuing environmental consequences; 	Yes	Subsidence Monitoring Program (SMP) for LWs 21-24 included in Appendix H. The SMP details the subsidence monitoring to be undertaken and summarises the monitoring of environmental consequences (water, land, biodiversity, built features, etc).	Nil.

Condition B7 of Schedule 2	Satisfactory (Yes/No)	Comment	Action Required
 (iii) a Built Features Management Plan to manage the potential subsidence impacts and/or environmental consequences of the proposed second workings on built features, and which: • addresses, in appropriate detail, all items of public infrastructure and all classes of other built features; and • has been prepared following appropriate consultation with the owner/s of potentially affected feature/s; 	Yes	The Built Features Management Plan (BFMP) is included as Appendix E. The BFMP describes the management of built features located above Longwalls 21 to 24 and includes a Trigger Action Response Plan. WCPL owns all assets within the LWs 21- 24 extraction plan area. Assets include wells, fences, access tracks, gates, powerlines, farm dams, drainage culverts, farm buildings, tanks, the South Bates Extension Ventillation Shaft and Whynot Homestead. Management measures for the assets are considered adequate.	Nil.
 (iv) a Public Safety Management Plan to ensure public safety in the mining area; and (v) appropriate revisions to the Rehabilitation Management Plan required under condition 	Yes	Public Safety Management Plan (PSMP) included in Appendix F. LWs 21-24 are located wholly within WCPL owned land, therefore risks to public safety are considered limited. Management measures to reduce public safety risks are considered adequate.	Nil.
B107; and		Rehabilitation Management Plan (RMP) included as a Mine Operations Plan (MOP) in Appendix I. This approach has been endorsed by DPIE. The current approved MOP period is from December 2020 to December 2023, which covers the proposed extraction schedule for LWs 21-24.	Nil.
 (f) include a: (i) Water Management Plan, which has been prepared in consultation with EPA, DPIE Water and NRAR, which provides for the management of the potential impacts and/or environmental consequences of the proposed second workings 	Yes	Section 3 of the main EP document provides a summary of the management, monitoring, performance indicators and contingency measures for water, land, biodiversity, heritage, built features and public safety. These are included and expanded upon in the relevant Appendices to the EP and are considered adequate.	On page 36 of the main EP, update references to the Water Management Plan to reflect the currently approved version of the document.
 on surface water resources, groundwater resources and flooding, and which includes: surface and groundwater impact assessment criteria, including trigger levels for investigating any potentially adverse impacts on water resources (level, yield and quality); a program to monitor and report on compliance with the surface and groundwater impact 		Water Management Plan (WMP) included as Appendix A and includes a Trigger Action Response Plan (TARP) (Attachment 1), Wambo Water Management Plan (WWMP) (Attachment 2), Surface Water Management Plan (SWMP) (Attachment 3), Groundwater Management Plan (GMP) (Attachment 4) and United Wambo and Wambo Water Monitoring Program (UWWWMP) (Attachment 5).	Nil.
assessment criteria; • a program to monitor and report on groundwater inflows to underground workings; and		Section 1.1 of the main WMP document indicates that the WMP draws on conclusions from reports by Alluvium (2020) and SLR Consulting Pty Ltd (2020) that form part of the Extraction Plan. The	

Condition B7 of Schedule 2	Satisfactory (Yes/No)	Comment	Action Required
• a program to manage and monitor impacts on privately-owned licensed bores;	Yes	appointment of the team that prepared these reports was endorsed by the Secretary.	Nil.
(ii) Biodiversity Management Plan , which has been prepared in consultation with BCD, which provides for the management of the potential impacts and/or environmental consequences of the proposed second workings on flora and fauna, with a specific focus on threatened species, populations and their habitats, EECs and groundwater dependent ecosystems;	Yes	Biodiversity Management Plan (BMP) included in Appendix C. Section 2.3 indicates that comments on the BMP were received from OEH regarding the BMP. Evidence of these comments is included in Appendix B, along with a table demonstrating that these comments have been addressed in the BMP. Technical Report 1 advises that the predicted subsidence impacts that could potentially impact flora or fauna would be the same or less than previously predicted.	Nil.
(iii) Land Management Plan, which has been prepared in consultation with any affected public authorities, which provides for the management of the potential impacts and/or environmental consequences of the proposed second workings on land in general, with a specific focus on cliffs, minor cliffs, rock face features, steep slopes and agricultural enterprises;		Land Management Plan (LMP) included in Appendix B. No privately owned land or public roads are located in the Longwalls 21-24 extraction plan area. All lands are owned by WCPL, so no external consultation is required. LMP adequately provides for monitoring of cliffs, fences, ground surfaces, etc. A Land Management Plan TARP and Erosion and Sediment Control Plan are appended to the LMP. Land Management Issues, Impacts and Monitoring are summarised in Table 13 of the EP.	
(iv) Heritage Management Plan , which has been prepared in consultation with BCD and relevant stakeholders for Aboriginal and non-Aboriginal heritage, to manage the potential impacts and/or environmental consequences of the proposed second workings on heritage items; and	Yes	Heritage Management Plan (HMP) included in Appendix D. HMP updated in July 2020 to include LWs 21-24. Appendix C of HMP provides environmental consequences of subsidence impacts on Aboriginal sites that has been updated to includes the extraction area for LWs 21-24, and relevant management and monitoring. These are consistent with previous management and monitoring measures implemented on-site and are considered adequate.	Nil.
g) include a program to collect sufficient baseline data for future Extraction Plans.	Yes	A program to collect baseline data for future extraction plans is included in Attachment 3 and is considered adequate.	Nil.
General comments			
paragraph 8 on page 17 of the approved Water Ma The third paragraph on page 27 states that mitigat	anagement Plan that ion measures to ma	correct volumes for surface water seepage into the underground wo t forms Appendix A of the EP. Please amend as per the email sent to nage predicted subsidence impacts on North Wambo Creek are sum ent. Please check all cross references within the EP and update where	the Department on 31 March 2021. marised in Section 5. However, Section 5 of the

DOC20/681304



MINING, EXPLORATION & GEOSCIENCE ADVICE RESPONSE

Melanie Hollis Department of Planning, Industry and Environment GPO Box 39 SYDNEY NSW 2001

melanie.hollis@planning.nsw.gov.au

Dear Melanie

Project: Wambo Mine – Extraction Plan LW 21-24 Stage: Advice on Extraction Plan Development Application: DA305-7-2003-i-PA-22

I refer to your correspondence dated 30 July 2020 inviting Regional NSW – Mining, Exploration & Geoscience (MEG) to provide comments on the Wambo South Bates Extension Underground Coal Mine – Extraction Plan LW21-24.

The relevant units internal to MEG have been consulted in generating this advice. The Department of Planning, Industry and the Proponent should be aware that matters concerning subsidence, subsidence management, mine operator, safety, rehabilitation and environmental impacts of final landform design are not assessed by MEG and advice should be sought from the Resources Regulator.

MEG has reviewed the information supplied in relation to the abovementioned Project and considers the Extraction Plan for longwalls 21 to 24 (LW21-24) to adequately recover coal resources and provide an appropriate return to the NSW Government. The change is considered reasonable based upon the constraints.

For further advice concerning this matter, please contact Assessment Coordination Unit on 02 4063 6534 or <u>assessment.coordination@planning.nsw.gov.au</u>.

Yours sincerely

Scot Anson Manager, Assessment Coordination Unit Resource Operations Regional NSW – Mining, Exploration & Geoscience 20 August 2020

for Stephen Wills Executive Director Resource Operations Regional NSW – Mining, Exploration & Geoscience



Mr Peter Jaeger Environment and Community Manager Wambo Coal Pty Limited PMB 1 Singleton NSW 2330

28/02/2020

Dear Mr Jaeger

Wambo Coal Project (DA 305-7-2003) Endorsement of Experts

I refer to your letter dated 11 February 2020, requesting the Secretary's approval of suitably qualified persons to prepare the Extraction Plan for Longwalls 21 to 24 for the Wambo Coal Project (DA 305-7-2003).

The Department has reviewed the nominations and information you have provided and is satisfied that these experts are suitably qualified and experienced. Consequently, I can advise that the Secretary approves the appointment of the following experts to prepare the Extraction Plan for Longwalls 21 to 24:

- Mr Joshua Hunt (Resource Strategies) Extraction Plan preparation;
- Mr James Barbato (Mine Subsidence Engineering Consultants) Subsidence;
- Mr Rohan Lucas (Alluvium) Surface Water;
- Dr Noel Merrick (SLR Consulting) Groundwater;
- Mr Martin Sullivan (Eco Logical Australia) Biodiversity; and
- Mr Peter Kuskie (South East Archaeology) Aboriginal cultural heritage.

In relation the upcoming revisions of complex-wide management plans, to align with the commencement of United Wambo Phase 2, it is recommended that the Department's Water Group is consulted on this approach.

If you wish to discuss the matter further, please contact Melanie Hollis on 8217 2043.

Yours sincerely

Matthew Sprott A/Director Resource Assessments (Coal & Quarries)

as nominee of the Planning Secretary

WAMBO COAL PTY LTD

ABN: 13 000 668 057

100 Melbourne Street South Brisbane Qld 4101

PMB 1 Singleton NSW 2330 Australia Tel + 61 (0) 2 6570 2200 Fax+ 61 (0) 2 6570 2290



11 February 2020

Department of Planning, Industry and Environment GPO Box 39 SYDNEY NSW 2001

Attention: Mr Mike Young

Dear Mr Young

RE: WAMBO COAL MINE DEVELOPMENT CONSENT (DA 305-7-2003) – APPOINTMENT OF SUITABLY QUALIFIED AND EXPERIENCED PERSONS AND INTERACTION WITH COMPLEX-WIDE MANAGEMENT PLANS

Interaction between Longwalls 21 to 24 Extraction Plan and Complex-wide Management Plans

Wambo Coal Pty Ltd (WCPL) is currently preparing an Extraction Plan for the next set of longwall panels at the South Bates Extension Underground Mine (i.e. Longwalls 21 to 24). Longwall 21 is scheduled for commencement on 19 October 2020. To allow for the 90 business day assessment period, the Longwalls 21 to 24 Extraction Plan is anticipated to be submitted by the end of April 2020.

The modified Development Consent issued after the determination of the United Wambo Joint Venture Project (MOD 16) requires the preparation of updated complex-wide management plans. This includes the Water Management Plan (and associated sub-plans) and Biodiversity Management Plan which are also referenced as components of WCPL's Extraction Plans.

The complex-wide management plans are required to be updated and approved prior to the commencement of Phase 2 of the United Wambo Joint Venture Project. This is currently anticipated to commence in December 2020.

WCPL is developing these plans with the aim of targeting submission to the Department in July 2020 following consultation with the relevant parties specified in the Development Consent. This timing is aimed at providing the Department reasonable time for assessment prior to commencement of Phase 2 in December 2020.

Development of the complex-wide management plans includes time consuming components such as updating modelling (including the groundwater model), incorporating outcomes of the Longwalls 21-24 Extraction Plan and other works required to address new/revised Development Consent conditions.

Given this, WCPL anticipates that the complex-wide management plans will be in the process of being updating after the Extraction Plan for Longwalls 21 to 24 has been submitted (end April 2020).

WCPL does not envisage any issues relating to the South Bates Extension Underground Mine, and specifically the Longwalls 21 to 24 Extraction Plan, to arise during the update of the complex-wide management plans. This is because the updates will be primarily related to removing the open cut aspects of the site following approval of the United Wambo Joint Venture Project

Once the complex-wide management plans are assessed and approved, WCPL will review the Longwalls 21 to 24 Extraction Plan for any material inconsistencies and propose updates, as required. This would be undertaken in consultation with the Department.

Notwithstanding, WCPL is able to include some of the complex-wide management plans that require more simple updates in the Longwalls 21-24 Extraction Plan. A summary table of the plans that will be updated and included in the Longwalls 21-24 Extraction Plan is provided below.

Plan	Updated for LW21-24 Extraction Plan
Longwalls 21-24 Water Management Plan	✓
Surface Water Monitoring Program*	×
Groundwater Monitoring Program*	×
Surface and Groundwater Response Plan*	×
Erosion and Sediment Control Plan*	×
Site Water Balance*	×
Longwalls 21-24 Land Management Plan	√
Biodiversity Management Plan	✓
Heritage Management Plan	✓
Longwalls 21-24 Built Features Management Plan	√
Longwalls 21-24 Public Safety Management Plan	✓
Longwalls 21-24 Coal Resource Recovery Plan	✓
Longwalls 21-24 Subsidence Monitoring Program	✓
Rehabilitation Management Plan/Mining Operations Plan	√ ting Diag

*Currently approved version will be included in the LW21-24 Extraction Plan

Both the Longwalls 21 to 24 Extraction Plan and the complex-wide management plans require endorsement by the Secretary of suitably qualified and experienced person/s. The below sections describe the teams that WCPL propose to prepare these documents.

Extraction Plan for Longwalls 21 to 24 – Suitably Qualified and Experienced Persons

WCPL is currently preparing an Extraction Plan for Longwalls 21 to 24 at the South Bates Extension Underground Mine.

We refer to Condition B7, Schedule 2 of the Development Consent (DA 305-7-2003) for the Wambo Development Project:

- B7. The Applicant must prepare an Extraction Plan for all second workings on the site to the satisfaction of the Planning Secretary. Each Extraction Plan must:
 - (a) be prepared by a suitably qualified and experienced person/s whose appointment has been endorsed by the Planning Secretary;

In accordance with Condition B7, Schedule 2 of the Development Consent (DA 305-7-2003), WCPL kindly requests the endorsement of the Secretary of the team outlined in this letter and listed below, as suitably qualified and experienced persons for the review and preparation of the Longwalls 21 to 24 Extraction Plan.

Complex-wide Water Management Plan and Biodiversity Management Plan – Suitably Qualified and Experienced Persons

WCPL is also currently preparing updated versions of the complex-wide Water Management Plan and Biodiversity Management Plan.

We refer to Conditions B66 and B75, Schedule 2 of the Development Consent (DA 305-7-2003) for the Wambo Development Project:

- B66. The Applicant must prepare a Water Management Plan for the Wambo Mining Complex to the satisfaction of the Planning Secretary. This plan must:
 - (a) be prepared by a suitably qualified and experienced person/s whose appointment has been endorsed by the Planning Secretary;
- B75. The Applicant must prepare a Biodiversity Management Plan to the satisfaction of the Planning Secretary. This plan must:
 - (a) be prepared by a suitably qualified and experienced person/s;

. . .

In accordance with Conditions B66 and B75, Schedule 2 of the Development Consent (DA 305-7-2003), WCPL kindly requests the endorsement of the Secretary of the team outlined in this letter and listed below, as suitably qualified and experienced persons for the preparation of the complex-wide Water Management Plan and Biodiversity Management Plan.

Background of Suitably Qualified and Experienced Persons

WCPL considers that the proposed team is suitable for preparation of the Extraction Plan, Water Management Plan and/or Biodiversity Management Plan. The curriculum vitae of the primary contributing suitably qualified and experienced persons are attached with a summary provided below.

Team Member	Role
Dr James Barbato (Mine Subsidence Engineering Consultants)	Preparation of relevant subsidence components, including prediction of subsidence effects and assessment of potential impacts.
Dr Noel Merrick (SLR Consulting Pty Ltd)	Preparation of relevant groundwater components.
Mr Rohan Lucas (Alluvium)	Preparation of relevant surface water components.
Mr Peter Kuskie (South East Archaeology)	Provision of advice on monitoring and management of Aboriginal cultural heritage sites.
Mr Martin Sullivan (Eco Logical Australia)	Provision of advice on biodiversity monitoring and management measures.
Mr Joshua Hunt (Resource Strategies)	Preparation of management plans and overall Extraction Plan documentation.

The following experienced WCPL employees would also be involved in preparation of the Extraction Plan, Water Management Plan and/or Biodiversity Management Plan.

Team Member	Role
Mr Peter Jaeger (Manager: Environment & Community)	Responsible for review, sign-off and implementation of the Extraction Plan.
Mrs Nicole Dobbins (Senior Environmental Advisor)	Review of management plans and overall Extraction Plan documentation.
Mr Michael Berry (Technical Services Manager)	Review of management plans and overall Extraction Plan documentation.
Mr Malcolm Walker (Registered Mine Surveyor)	Preparation of survey plans.

4

Dr Barbato

Mine Subsidence Engineering Consultants Pty Ltd (MSEC) is a private engineering consultancy company specialising in the fields of mine subsidence prediction and mine subsidence impact assessment. Dr Barbato is an associate director at MSEC and has written or co-written more than 300 subsidence prediction and assessment reports. Dr Barbato has significant experience at Wambo, having undertaken subsidence assessments in support of several Extraction Plan and Modification applications.

Dr Barbato has been involved in recent subsidence studies for the Wambo Coal Mine, including development of the subsidence components of the approved South Bates Extension Underground Mine Extraction Plan for Longwalls 17 to 20.

<u>Dr Merrick</u>

Dr Merrick is a senior groundwater modeller, hydrogeologist and geophysicist with decades of experience in groundwater science. Dr Merrick has extensive experience with numerical modelling, assessment and modelling of groundwater/surface water interactions and groundwater impact assessment for infrastructure and mining projects.

As author of the peer review section of the Murray Darling Basin Commission groundwater flow model guidelines, Dr Merrick has been heavily involved in peer reviewing modelling studies for coal mines in New South Wales, Victoria and Queensland, and he actively builds groundwater models for open cut and longwall mines. Dr Merrick has been involved in recent groundwater studies for the Wambo Coal Mine, including development of the groundwater components of the approved South Bates Extension Underground Mine Extraction Plan for Longwalls 17 to 20, and completion of the Groundwater Assessment for MOD 17.

<u>Mr Lucas</u>

Mr Lucas has 25 years of experience in environmental and natural resource management with a focus on waterways. This experience has been gained in a consulting role to government and industry in Australia and Asia-Pacific. Mr Lucas is a Registered Professional Engineer Queensland (RPEQ).

Mr Lucas has significant experience in designing and managing diversions. In addition, he has experience in modelling, assessment, design and documentation of subsidence impact management on waterways and diversions. Alluvium staff (principally Rohan Lucas and Ross Hardie) were the authors of the ACARP diversion projects (C8030 and C9068) in 1999-2002 that have been adopted by the Queensland government as a guideline against which diversions have been assessed and licensed since. This body of work has recently been updated to provide current leading practice guidance on constructed diversions through ACARP projects C20017 and C23030.

Mr Lucas was also principal author of the *Isaac River cumulative impacts assessment of mine developments* (2008). This project developed the hierarchy for assessing subsidence impacts on waterways which has been adopted by Queensland Government as their guidance and is now routinely utilized in subsidence impact assessments, including the extraction plans at Wambo Coal Mine.

Mr Lucas has been involved in recent surface water studies for the Wambo Coal Mine, including development of the surface water components of the approved South Bates Extension Underground Mine Extraction Plan for Longwalls 17 to 20.

<u>Mr Kuskie</u>

Mr Kuskie is the director of South East Archaeology with 29 years experience in Aboriginal cultural heritage issues, Aboriginal community consultation, and legislative requirements. Mr Kuskie's experience includes conducting surface surveys, salvage collections and excavations. He has prepared Indigenous and non-Indigenous components of environmental impact statements, Aboriginal Heritage Impact Permit applications, Aboriginal Heritage Management Plans and Aboriginal Heritage Impact Assessments compliant with Office of Environment and Heritage, Department of Planning and Environment and other Government requirements. Mr Kuskie has strong familiarity with the area, having completed surveys at the Wambo Coal Mine.

Any updates to the Heritage Management Plan based on the advice of Mr Kuskie will be implemented by WCPL and subject to consultation with the Aboriginal community and the Office of Environment and Heritage.

<u>Mr Sullivan</u>

Mr Sullivan is the Principal Ecologist and Discipline Leader Ecology & Impact Assessment for Eco Logical Australia with more than 10 years of experience in biodiversity related issues. Mr Sullivan has been involved in the preparation of multiple Biodiversity Management Plans, Rehabilitation Management Plans and monitoring programs. Eco Logical Australia has been involved at the Wambo Coal Mine for a number of years and has a comprehensive understanding of the site.

Updates to the Biodiversity Management Plan will be based on the advice of Mr Sullivan and subject to consultation with DPIE and the Office of Environment and Heritage.

<u>Mr Hunt</u>

Mr Hunt has extensive experience in environmental impact assessment for the mining sector, and was project manager for the Wambo Development Project Environmental Impact Statement (Resource Strategies, 2003) and the currently approved South Bates Extension Underground Mine Extraction Plan for Longwalls 17 to 20 (as well as other previously approved Extraction Plans at Wambo Coal Mine). Mr Hunt has also managed the preparation of a number of Metropolitan Coal Subsidence Management Plans and Extraction Plans.

Summary

It would be greatly appreciated if the Department would consider the above details regarding the qualifications and experience of the persons proposed to review and prepare the Extraction Plan, Water Management Plan and/or Biodiversity Management Plan and provide the Secretary's endorsement in accordance with Conditions B7(a), B66(a) and B75(a), Schedule 2 of the Development Consent (DA 305-7-2003).

It would also be appreciated if the Department could confirm if the interaction between the Longwalls 21 to 24 Extraction Plan and complex-wide management plans (and associated timing) outlined above is suitable.

If you have any queries or would prefer to organise a meeting to discuss, please do not hesitate to contact Nicole Dobbins, Senior Environmental Advisor on (02) 6570 2209.

7

Yours faithfully

F.F. house

Peter Jaeger Manager: Environment & Community WAMBO COAL PTY LIMITED

- Enclosure 1. Dr James Barbato's Curriculum Vitae.
- Enclosure 2. Dr Noel Merrick's Curriculum Vitae.
- Enclosure 3. Mr Rohan Lucas' Curriculum Vitae.
- Enclosure 4. Mr Peter Kuskie's Curriculum Vitae.
- Enclosure 5. Mr Martin Sullivan's Curriculum Vitae.
- Enclosure 6. Mr Joshua Hunt's Curriculum Vitae.

ENCLOSURE 1

DR JAMES BARBATO'S CIRRICULUM VITAE

Dr James Barbato, Associate Director

Company:	Mine Subsidence Engineering Consultants Pty Ltd
Profile:	James Barbato has had 8 years' experience as a structural engineer and 15 years' experience as a specialist in mine subsidence engineering. His roles include the prediction, assessment and management of mine subsidence due to underground mining. Specialist advice is provided to manage potential impacts to surface infrastructure and natural features and to minimise risk to public safety.
Education:	Bachelor of Engineering (Civil, Hons.), 1995 UNSW – School of Civil Engineering
	Doctorate of Philosophy (PhD), 2017 UNSW – School of Mining Engineering
Affiliations:	MIEAust, CPEng, NER

James joined Mine Subsidence Engineering Consultants (MSEC) in July 2004 and has worked on many subsidence studies and reports, some of which are listed below. He has extensive experience in the prediction of mine subsidence parameters, the assessment of mine subsidence impacts on natural features and built features and the development of strategies to manage the potential impacts from mine subsidence.

He has been deeply involved in developing the analytical methods to improve the speed and reliability of subsidence predictions. Software has been developed using C++, Java and SQL for the subsidence prediction models, survey database and libraries. The survey database is now one of the largest collections of ground monitoring data for underground longwall mining in Australia.

James has completed post graduate research at the University of New South Wales in 2017. The title of the thesis is *Development of improved methods for the prediction of horizontal movement and strain at the surface due to longwall coal mining*.

He has written or co-written more than 300 subsidence prediction and assessment reports and has been involved in a number of Technical Committees to manage the potential subsidence impacts on natural and built features.

Some recent projects in which James has been involved include the following:

- Appin Longwalls 705 to 710 co-author of subsidence report to support the SMP Application, including mining beneath the M31 Hume Highway and the Main Southern Railway;
- Appin Longwalls 901 to 904 subsidence report to support the Extraction Plan Application, including mining beneath the Main Southern Railway;
- Dendrobium Mine subsidence reports to support the Modification, SMP and Extraction Plan Applications for Areas 2, 3A, 3B, 5 and 6;
- Integra Underground Longwalls 13 to 16 subsidence predictions and the Management Plans for mining beneath the Mt. Owen Railway and Bridges;
- Maxwell Project subsidence report to support the Environmental Impact Statement;
- Tahmoor Longwalls 26 to 30 co-author of the subsidence report to support the SMP Application including mining beneath houses, services and other built infrastructure; and
- Wambo Coal Mine subsidence reports to support the Modification and Extraction Plan Applications for the North Wambo Underground Mine, South Bates Underground Mine and South Bates Extension Underground Mine.

James is a current member of the Mine Subsidence Technological Society (MSTS) and has been involved in the preparation of the previous four conferences (2007, 2011, 2014 and 2017), which included the review of technical papers, compilation of the conference proceedings and organisation of the presentations.

He has also assisted in two ACARP Research projects and have presented or co-authored a number of technical papers including:

- 1. Waddington, A.A. and Barbato, J.P. *The Undermining of Railways*. Mine Subsidence Technological Society, Sixth Triennial Conference Subsidence Management Issues. Maitland, October-November 2004, pp. 173-182.
- 2. Barbato, J.P., Kay, D.J., Pinkster, H. & de Somer, B. *Monitoring of subsidence movements at major infrastructure.* Seventh AusIMM Australasian Institute of Mining and Metallurgy Underground Coal Operators Conference on Sustainable Coal Mine Development. University of Wollongong, 2006, pp. 305-312.
- 3. Kay, D.J., Barbato, J.P., Brassington, G. & de Somer, B. *Impacts of Longwall Mining to Rivers and Cliffs in the Southern Coalfield*. Seventh AusIMM Australasian Institute of Mining and Metallurgy Underground Coal Operators Conference on Sustainable Coal Mine Development. University of Wollongong, 2006, pp. 327-336.
- 4. Kay, D.R., Barbato, J.P. & Mills, K.W. *Review of Mechanisms resulting in Observed Upsidence and Closure Movements.* Mine Subsidence Technological Society, Seventh Triennial Conference, University of Wollongong, Nov. 2007, pp. 197-205.
- 5. Barbato, J.P. & Sisson, S.A. *Analysis of Mining Induced Strains*. Mine Subsidence Technological Society, Eighth Triennial Conference, Management of Subsidence: State of the Art, Pokolbin, 15 to 17 May 2011, pp. 15-24.
- Barbato, J.P. & Garlinge, S. Continuous Monitoring of Longwall Undermining Blakefield South LW1. Mine Subsidence Technological Society, Eighth Triennial Conference, Management of Subsidence: State of the Art, Pokolbin, 15 to 17 May 2011, pp. 131-136.
- 7. Waddington, A.A., Barbato, J.P., Bullock, D.W. & Kay, D.J. *The Assessment of Subsidence Impacts on Building Structures*. Mine Subsidence Technological Society, Eighth Triennial Conference, Management of Subsidence: State of the Art, Pokolbin, 15 to 17 May 2011, pp. 155-166.
- 8. Barbato, J.P., Brassington, G. and Walsh, R. *Valley Closure Impact Model for Rockbar Controlled Streams in the Southern Coalfield.* Mine Subsidence Technological Society, Ninth Triennial Conference, Mine Subsidence: Risk Management in Action, Pokolbin, NSW, 11 to 13 May 2014.
- 9. Barbato, J., B. Hebblewhite, R. Mitra, and K. Mills (2016). *Review of horizontal surface movements due to longwall coal mining using numerical modelling*. In: Proceedings of the Coal Operators Conference. University of Wollongong, 10-12 February 2016, pp. 213-223.
- 10. Barbato, J., B. Hebblewhite, R. Mitra, and K. Mills (2016). *Prediction of horizontal movement and strain at the surface due to longwall coal mining*. In: International Journal of Rock Mechanics and Mining Sciences, Volume 84, April 2016, pp. 105-118. https://doi.Org/10.1016/j.ijrmms.2016.02.006.
- Barbato, J., B. Hebblewhite, R. Mitra, K. Mills, and A. Waddington (2017). Development of predictive methods for strain at the surface due to longwall coal mining. In: Mining Technology, October 2017. http://dx.doi.org/10.1080/ 14749009.2017.1386815.
- 12. Barbato, J., et al. (2017). *Development of Predictive Methods for Horizontal Movement and Strain at the Surface due to Longwall Mining*. Proceedings of the tenth triennial Mine Subsidence Technological Society Conference, Pokolbin, Hunter Valley, NSW, 5-7 November 2017. pp. 207-222.

DR NOEL MERRICK'S CURRICULUM VITAE



QUALIFICATIONS

PhD	2000	
Grad Dip	1980	
M Sc	1977	
B Sc	1971	

EXPERTISE

- Peer Reviewer using groundwater flow modelling guidelines for mines in NSW, VIC, WA, QLD
- Groundwater modeller
- Hydrogeologist and geophysicist
- Water Resource
 Investigations
- Environmental Impact Assessment
- Contaminated Site
 Assessment
- Quarry Projects

NOEL MERRICK

TECHNICAL DIRECTOR HYDROGEOLOGY, Asia-Pacific

PhD, Groundwater Management, University of Technology, Sydney, NSW, Australia Graduate Diploma, Data Processing, NSW Institute of Technology, NSW, Australia Master of Science, Research (Geophysics), University of Sydney, NSW, Australia Bachelor of Science, University of Sydney, NSW, Australia

Noel is a groundwater modeller, hydrogeologist and geophysicist with over 45 years of experience in groundwater science. He retired in May 2009 from the University of Technology, Sydney where he was Associate Professor and Director of the National Centre for Groundwater Management. He ran courses in Groundwater Modelling, Groundwater Geophysics and Groundwater Policy and Management. As a researcher, he pioneered methods for resource sustainability quantification and management, particularly using optimisation techniques and has been engaged in research projects with the Aquaculture, Rice, Cotton and Contaminant CRCs. He was a member of the NSW working group that drafted the State Groundwater Policy documents and advised the Office of Water on prescriptive elements of the Aquifer Interference Policy (2012).

Noel has participated on a number of expert panels as the water expert for the NSW government. He regularly reviews groundwater resource models for Commonwealth, WA, QLD, VIC and SA government departments. He has been longtime member of the Murray-Darling Basin Independent Audit Group – Salinity, covering the ACT and the basin States and on a Technical Advisory Panel for the Department of Environment, Land, Water and Planning (Victoria)

Currently, he is a member of the Surat CMA Technical Advisory Panel for the Office of Groundwater Impact Assessment (Queensland). He has presented expert witness opinions at several court cases; NSW Land and Environment Court (Sydney, Singleton), QLD Land Court (Brisbane, Townsville), New Zealand High Court (Wellington) and NZ Environment Canterbury Water Allocation Hearing (Christchurch).

Having authored the peer review section of MDBC groundwater flow modelling guidelines, he has been heavily involved in peer reviewing modelling studies for mines in New South Wales Victoria, Western Australia and Queensland.

PROJECTS

Foxleigh Mine Groundwater Monitoring Plan Federal Department of the Environment.

Suitably Qualified Expert



Wilpinjong Coal Surface and Ground Water Response Plan	Department of Planning and Environment.
Metropolitan Mine, Extraction Plans	Department of Planning and Environment – Metropolitan Mine LW20-22, LW23-27, LW301-303 Extraction Plans.
Stratford Coal Mine Groundwater Management Plan	Department of Planning and Environment.
	Mining Projects
Development of Longwall Coal Models	South Galilee and Galilee (QLD), Metropolitan, Bulli Seam Operations. Dendrobium and Tahmoor (Southern Coalfield), Ulan and Wilpinjong (Western Coalfield), Narrabri and Caroona (Gunnedah Coalfield), Wambo, Spur Hill and Doyles Creek (Hunter Coalfield, NSW).
Development of Open Cut Models	Duralie and Stratford (Gloucester), Tarrawonga and Vickery (Gunnedah), Ensham (QLD).
Development of Lithium Mine, Argentina	Development of density-coupled solute model for lithium mine.
Peer Reviews of numerous mining models	Carmichael (Galilee, Qld), Clermont Qld, Kestrel Gregory Crinum Qld, Coppabella Qld, Latrobe Vic, Phulbari (Bangladesh), Bickham, Abel, Moolarben, Wilpinjong, Boggabri, Ulan, Dendrobium, Ashton, Narrabri, Maules Creek, Caroona, Watermark, Mt Owen, Liddell, Drayton South, West Wallsend, Neubeck, Mandalong, Werris Ck, Airly, United, Gloucester Gas Project, Brandy Hill, Bylong, Awaba, Dartbrook, United, Integra, Mangoola, Glendell (all NSW), etc.
	Quarrying Projects
Somersby Fields Project (Sand Quarry)	Membership of the IHAP Panel for the Somersby Fields Project.
Calga Sand Quarry	Development of a groundwater model
Expert Witness Testimony	Rocla's Calga Sand Quarry; Carwell Limestone Quarry, East End Limestone Quarry.
Peer Review of groundwater assessments	Central Coast Sands Quarry, Somersby; Brandy Hill Quarry, Raymond Terrace; Balranald mineral sands; Hawsons iron.
	Water Resource Investigations
Development of Finite element groundwater flow model	Port Botany reclamation; Sydney Airport Third Runway; Eastern Distributor & Airport Link tunnels (Sydney)
Development of Regional Water Resource Models	Lower Namoi, Mooki, Botany Sands, Buronga (all NSW).



Development of Solute		
Transport Models	Buronga, Helensburgh.	
Peer Reviews of numerous models and groundwater investigations	 Infrastructure (Badgery's Creek airport, Epping-Chatswood Rail Link), Water supply: Parkes-Forbes, Upper Namoi, Murrumbidgee, Upper Nepean (NSW); Perth, Pilbara, Albany (WA); Bribie Island. North Stradbroke Island, Pioneer (Qld); Adelaide Plains (SA); Corangamite, Loddon, Campaspe, Anglesea (Vic); Murray-Darling Basin (3 states); Canterbury (NZ); Baruun Naran (Mongolia), Sewage (Gerringong; Cronulla) and waste (Castlereagh), Contamination (Botany; Mascot; Homebush; Pasminco & Incitec Newcastle), Irrigation (Swagman-Farm software; Coleambally NSW; Werribee Vic) and salinity (Padthaway SA, Eastern Mallee NSW/Vic), Seawater intrusion (Pioneer Qld; Uley SA; Albany WA), swamps (Newnes NSW). 	
	Environmental Impact Assessment	
Preparation of groundwater assessments	Baralaba, Galilee and South Galilee (Qld); Metropolitan, Bulli Seam	
Development of water level and water quality triggers management plans	Metropolitan Mine NSW; Duralie NSW; Stratford NSW; Springvale NSW; Angus Place NSW. Peer review: Foxleigh, Qld.	
	Contaminated Site Assessment	
Development of groundwater contamination models PROFESSIONAL TRAINING	Botany Sands (Orica); Boolaroo (Pasminco); Boolaroo (Incitec); Sydney Domestic Airport; Mt Piper (Delta Electricity); Blenheim (NZ).	
Supervisor	Supervision of 20 PhD research projects	
Supervisor	Supervision of 72 Masters research projects.	
Presenter	Specialist introductory and advanced modelling short courses from 1997	
Chairman/presenter	"Water in Coal Mining" schools 2011 (Brisbane), 2012 (Newcastle)	
Chairman/presenter	"Water in Mining" school 2013 (Adelaide)	
Academic Lecturer	From 1987 to 2009	
Presenter	National Groundwater Schools (1975+)	



PUBLICATIONS	Insert details of any publications here. Delete section if not required
	Keynote Speaker at seven conferences (four international)
	500 report and journal publications.
	Associate Editor for international Hydrogeology Journal (5 years)



MR ROHAN LUCAS' CURRICULUM VITAE

Rohan Lucas

Education and training: Bachelor of Engineering (Honours) (Environmental) University of Melbourne, 1996 Bachelor of Science (Earth Sciences) University of Melbourne, 1994 Other ongoing training in river sciences and engineering

Industry affiliations: Registered Professional Engineer Queensland (RPEQ) Engineers Australia Professionals Australia Institute of Engineers in Papua New Guinea



Rohan is a Principal Consultant – Environmental Engineering and Geomorphology and Director of Alluvium Consulting. He has over 20 years' experience in environmental and natural resource management with a focus on waterways. This experience has been gained in a consulting role to government and industry in Australia and Asia-Pacific for the assessment, design, review and implementation of waterway management and rehabilitation programs and of the interactions of resource and infrastructure projects with surface water systems and the risks posed to each other.

Rohan has had extensive involvement in the planning and implementation of catchment and watercourse management programs for Catchment Management Authorities or equivalents in Queensland, Victoria, South Australia and New South Wales. Rohan also has extensive experience with private industry clients including mining and gas companies and infrastructure developers and associated regulator engagement across Australia and parts of the Asia-Pacific.

Key skill areas:

- Fluvial geomorphology, hydrology and hydraulics
- Design, rehabilitation and monitoring of waterway diversions for mining companies
- Watercourse rehabilitation program priority setting, design and implementation of works
- Waterway crossing assessments for large linear infrastructure projects
- Mining related subsidence impact assessment and management measures for waterways
- Development impact assessment on waterways
- Programs RORB, HECRAS, 12d Model, Chute, RipRap

Project	Description	Role	Client	Year
Surface Water Technical Report for South Bates Underground Extraction Plan	Geomorphology and surface water exisiting conditions and impact assessment of longwalls LW11-16 at Wambo Coal Mine.	Project Director, Geomorphologist	Wambo Coal	2016-17
North Wambo Creek Diversion review of condition	Development and implementation of a monitoring program to understand diversion condition and condition trajectory.	Principal Engineer /Geomorphologist	Wambo Coal	2016-18
Wilpinjong Mine final landform	Regional assessment of geomorphology of valley and waterway character and behaviour to inform design of final landforms and their hydrologic and geomorphologic characteristics.	Principal Engineer /Geomorphologist	Wilpinjong Coal	2016-18

Relevant projects:





Project	Description	Role	Client	Year
waterway				
requirements Murragamba and Eastern Creek diversion designs	Concept designs of diversions at Moolarben Coal Mine that optimise environmental outcomes associated with the mine plan and final landforms	Principal Engineer /Geomorphologist	Moolarben Coal	2017
Sydney Basin Bioregional Assessment	Workshop to determine impacts of underground coal mining on water resources of the Sydney Basin Bioregion	Technical expert	Australian Government	2017
Sydney drinking water catchment audit	As required by legislation an audit of Sydney's drinking water supply catchments is required every three years.	Mining impacts chapter	NSW Government	2017
Western Slopes Pipeline EIS	Geomorphologic and flood behaviour assessments to inform the EIS of the Western Slopes Pipeline EIS from Narrabri to central southern NSW.	Geomorphologist	ΑΡΑ	2017-18
MRA diversion of Walker Creek	To allow continuation of the South Walker Creek mine in central Queensland a significant diversion of Walker Creek was required. This was undertaken from concept design, detail design, approvals and construction. Capital cost ~\$25M.	Technical Director and principal Owners Engineer	ВНР	2014- 2017
Diversions at Roy Hill Mine	Review of designs, development and implementation of monitoring programs for diversions	Project Director, Engineer, Geomorphologist	Roy Hill	2016
Marillana Creek diversion	Expert review of proposed diversions of Marillana Creek at Yandi Mine	Project Director, Engineer, Geomorphologist	BHP Billiton	2016
Design and rehabilitation criteria for Bowen Basin River Diversions	Undertaken for the Australian Coal Association Research Program (ACARP) this project (C9068) developed design and rehabilitation criteria for diversions in mining in Australia. Prior to that design of diversions was often undertaken to empirical northern hemisphere rules of thumb. This resulted in very poor performance and a moratorium from the Queensland Government for 5 years. The criteria developed in the project have been adopted and utilised by the Queensland Government since as their guidelines.	Geomorphologist	ACARP	2001-2
Criteria for functioning river landscape units in mining and post mining landscapes	ACARP (http://acarp.com.au/abstracts.aspx?repId=C20017). This project reviewed the performance of diversions implemented since the C9068 project a decade earlier and incorporated best practice improvements internationally into a revised set of criteria for diversions in the mining industry. The project clearly demonstrated those implemented to the C9068 standard are performing much better than those which don't meet the standard.	Project director, geomorphologist	ACARP	2012-14
Collaborative performance trajectories for diversion approvals relinquishment	ACARP (http://acarp.com.au/abstracts.aspx?repid=C23030). This project developed a stakeholder assessment tool for assessing diversion condition and suitability for relinquishment of approvals by mining companies. The project also developed a vegetation condition trajectory tool to assist in the relinquishment process.	Project director	ACARP	2014-16
Subsidence Management Plans	Modelling, assessment, design and documentation of subsidence management plans for 4 major underground coal mines in central Queensland. These focus on the management of impacts to the waterways impacted by subsidence.	Project Director, Engineer, Geomorphologist	AAMC, Peabody, BMA	2011- 2016
Waterway rehabilitation programs	Investigation, prioritisation, design and implementation of waterway rehabilitation programs for Victorian Catchment Management Authorities and River Murray Water	Geomorphologist, Engineer	CMA's	1998- 2006
lsaac River cumulative impact assessment of mine developments	See https://www.ausimm.com.au/publications/epublication.aspx?ID=5407 as an explanation of project outcomes. QLD government have adopted the outcomes to utilise in a set of guidelines for subsidence impact assessment and management (Draft Central West Water Management and Use Regional Guideline 'Watercourse Subsidence – Central Qld Mining Industry')	Project manager, Geomorphologist	BHP Billiton Mitsubishi Alliance, Anglo American Metallurgica I Coal and QLD government	2007- 2009
Grosvenor EIS	Specialist waterway impact assessment input to EIS for proposed Grosvenor underground longwall mine near Moranbah, central	Project Director / Geomorphologist	AAMC	2010- 2011





Project	Description	Role	Client	Year
	Queensland. Baseline condition assessment, monitoring program and modeling of potential impacts of proposed mine development.			
Murray River scoping study and implementation of management programs	A scoping study to manage the Murray River downstream of the major water storages and upstream of major offtakes. Development of actions plans with multi-stakeholder drivers to mitigate the impacts regulated river flow on river health, landholder values and economic benefit.	Project Engineer and Geomorphologist	River Murray Water	2000- 2003
PNG-Queensland Gas Pipeline Feasibility Study	Geomorphic and hydrologic assessment of waterway crossings on pipeline route from Cape York to Gladstone and Charters Towers to Ballera (over 3,500km). Assessment of untreated and treated risk to the environmental values of the waterway and the in-service integrity of the pipe for in excess of 1,000 waterway crossings. Assessment involved digital aerial photography assessment in GIS, helicopter and ground survey.	Project Engineer and Geomorphologist	AGL- Petronas consortium	2005-06
Wallace South surface water management (Cloncurry)	Assessment of hydrologic, hydraulic and geomorphic character and behaviour of surface water systems at proposed mine development. Assessment and design of potential watercourse diversions to facilitate development.	Project Director and Geomorphologist	Copperche m and Exco	2015-
Cannington Mine open cut expansion studies	Surface water studies for the EIS involving hydrology, hydraulics, geomorphology and ecology of the surface water systems in the vicinity of the mine. Included assessment and design of multiple options for diversion of local river.	Project Director and Geomorphologist	BHP Billiton	2007- 2011 and 2015-
Lady Annie Mine – Anthill project	Assessment of hydrologic, hydraulic and geomorphic character and behaviour of surface water systems at proposed mine development. Assessment and design of potential watercourse diversions to facilitate development.	Project Director and Geomorphologist	CST Minerals	2012- 2014
Monitoring program for waterways and diversions in central Queensland mines	Development and application of best practice guidelines for design and rehabilitation of waterway diversions in central Queensland. Associated baseline condition and impact assessment, monitoring and evaluation.	Project director, Geomorphologist /Engineer	Mining companies and ACARP	Ongoing
Caval Ridge Diversions – Horse & Caval Creeks	Functional and detailed design of waterway diversions to facilitate open cut mine development. Following regulatory approval, diversions and associated levees are currently under construction with Alluivium providing oversight.	Project Director / Geomorphologist	BMA/Becht el	2010 - ongoing
Back Creek Diversion detailed design and monitoring	Back Creek diversion attempts to recreate the natural features of the existing Back Creek as best as possible and includes a low flow channel, floodplain and terrace features constructed through spoil. A revegetation plan for the Diversion was developed and baseline monitoring undertaken in 2008. The diversion is being progressively constructed with the first round of construction monitoring undertaken in 2013.	Project Director / Geomorphologist	Millmerran Power Partners	2007 - ongoing
Bath Creek & Breaker Creek diversion design	Functional and detailed design of realignment options for existing diversions to meet new mining requirements and site closure requirements at Blair Athol mine.	Project Director / Geomorphologist	Rio Tinto	2009 - 2012
Foxleigh Plains EIS & Cockatoo Creek Diversions	Surface water component of EIS including, baseline assessment of waterway condition and processes through the proposed Foxleigh Plains MLA and existing Foxleigh mine operation. Project also included concept and functional designs for watercourse diversions on Cockatoo Creek, flood protection requirements and cumulative impact assessment.	Project Director / Geomorphologist	AAMC	2009 - 2012
Carlo Creek Diversion	Baseline condition assessment, monitoring program implementation, functional and detailed design of a diversion for Carlo Creek to allow open cut mine expansion.	Project Director / Geomorphologist	Ensham Resources	2008 - ongoing
Waterway Rehabilitation	Assessment, development of strategies and design of works to address impacts of flood event in early 2008 on the Nogoa River system through the mine site.	Project Director / Geomorphologist	Ensham Resources	2008
Spring Creek Diversion	Functional design of options to divert Spring Creek around proposed mining operations and rehabilitate an old reach of diverted creek. Geomorphic, hydrologic and hydraulic assessment of Spring Creek in	Project Director / Geomorphologist	BMA	2004- 2005



Project	Description	Role	Client	Year
	the vicinity of the mine. Detailed design, technical specification and construction drawings.			
Boggy Creek Diversion Rehabiliation	Functional design of rehabilitation options for Boggy Creek diversion (2005). Design of rehabilitation measures for rock chutes in the diversion to meet licensing requirements, risk to mining operations and improved environmental management.	Project Director / Geomorphologist	Ensham Resources	2005
Crossbed Creek Diversion Rehabilitation	Functional design of rehabilitation options to meet environmental and mining requirements. Detailed design and implementation of monitoring program.	Project Director / Geomorphologist	BMA	2004 - 2007
Cherwell Creek Diversion Rehabilitation	Functional design of rehabilitation options to meet environmental and mining requirements for Cherwell Creek Diversion 1. Implementation of ongoing monitoring.	Project Director / Geomorphologist	BMA	2006
New Chum Creek Diversion Design	Functional design of options to divert New Chum Creek around proposed open cut coal mining operations. Geomorphic, hydrologic and hydraulic assessment of existing creek and potential diversion options.	Geomorphologist /Engineer	ВМА	2005- 2006
Harrow Creek Diversion Rehabilitation	Functional design of rehabilitation options to meet environmental and mining requirements. Detailed design, monitoring programme, technical oversight of construction, identifications of maintenance requirements for the Harrow Creek diversion through the mine site.	Geomorphologist /Engineer	BMA	2003- 2006
Burdekin fish barriers	Fish barrier assessment and prioritisation project for the Burdekin River catchment	Geomorphologist	Dry Tropics NRM	2006-8
Bohle River environmental values	Assessment of values and threats in the Bohle River catchment, Townsville	Geomorphologist	Townsville City Council	2007





MR PETER KUSKIE'S CURRICULUM VITAE

NAME: (Mr) KUSKIE, PETER JAMES

Position: Director, South East Archaeology Pty Limited

Address: 24 Bamford Street Hughes ACT 2605

Telephone:(02) 6260 4439Facsimile:(02) 6260 4439Mobile:(0417) 691 231Email:peter@southeastarchaeology.com.auWeb:www.southeastarchaeology.com.au



Relevant Employment Experience:

Consultant Archaeologist, South East Archaeology, 1989 - present.

Key projects as principal consultant include:

- Part 3A assessment of Ulan Coal Mine's Continued Operations Project near Mudgee, involving extensive survey of a 50 square kilometre area over 21 weeks, with in excess of 900 Aboriginal sites recorded, including open artefact sites, rock shelters, grinding grooves, scarred trees, stone arrangements and art sites (UCML/Glencore);
- □ Survey over a five week period, with over 1,000 Aboriginal sites recorded, and salvage excavations over a 27 week period at the 37 square kilometre Mount Arthur North Coal Mine (URS Australia, BHP Billiton);
- Part 3A and Part 4.1 State Significant Development assessments of major coal mining Projects, Extensions and Modifications including at Spur Hill (Spur Hill Management / Resource Strategies), Tasman (Donaldson Coal), Abel Mine (Ellemby Resources / Donaldson Coal), Bloomfield (Bloomfield Colliery), Wilpinjong (Peabody) and Moolarben (Yancoal);
- Part 3A assessment of the Australian Rail Track Corporation's 32 kilometre Maitland to Minimbah and 11 kilometre Minimbah to Wittingham rail upgrades in the Hunter Valley, involving surveys and mitigation measures (Hunter 8 Alliance);
- Pacific Highway Upgrades, including extensive survey and test excavations of the 37 kilometre Oxley Highway to Kempsey route near Port Macquarie and survey of the 27 kilometre Woolgoolga to Wells Crossing route near Coffs Harbour (GHD/RTA);
- □ Surveys, test excavations and salvage excavations for large residential developments at Thornton North in the Hunter Valley (Investa Property Group, County Property Group and Defence Housing Australia);
- □ Surveys and mitigation projects for numerous water and sewerage pipeline routes in the Hunter Valley and Central Coast (GHD, Hunter Water Corporation, Department of Commerce, Wyong Shire Council);
- □ Surveys and mitigation projects for The Vintage residential golf course (Stevens Group);
- □ Salvage and test excavations over an 18 week period for 'The Dairy' ('The Lakes') residential development near Ulladulla (Elderslie Property Investments) and over a 10 week period for Australian Property Growth Fund;

- □ Salvage excavations over a 12 week period at Lemington Mine, near Singleton (Lemington Coal Mines);
- □ Salvage excavations over a 14 week period of two Aboriginal sites along the F3 Freeway (M1) at Black Hill, near Maitland (RTA);
- □ Survey of BHP Petroleum and Westcoast Energy Australia's 740 kilometre long Eastern Gas Pipeline, from Longford, Victoria, to Wilton, NSW;
- □ Surveys of Optus Communications' mobile telecommunications network throughout NSW and Queensland and fibre optic cable network from Sydney to Brisbane and Cootamundra to Canberra (Optus Communications, Landscan);
- □ Survey for Dorrigo Three Year Environmental Impact Study (State Forests of NSW);
- □ Heritage studies at Coffs Harbour (Coffs Harbour and District Local Aboriginal Land Council), Bingie Bingie Point (Cobowra LALC) and the Hunter Valley (Mindaribba LALC);
- □ Excavations in Guam, Micronesia, USA (Dames and Moore, National Heritage Studies);
- □ Acting Senior Conservation Officer, Australian Heritage Commission (1993);
- Additional sub-surface investigations and salvage projects in NSW at numerous locations, including Rothbury (RTA), Thornton (GHD, Beechwood Homes, CPG, UrbisJHD), St. Georges Basin (Shoalhaven City Council), Cudmirrah National Park (DECCW), Bewong (Cowman Stoddart), Wollongong (Wollongong City Council), Merimbula (Ridge Consolidated, Bega Valley Shire Council, RTA and Bega Traditional Aboriginal Elders Council), Old Erowal Bay (Matrix Planning), Fishermans Paradise (Matrix Planning) and various locations (Optus Communications).
- □ Additional surveys throughout NSW, including:
 - Hunter Valley numerous locations, such as Anna Bay, Bayswater, Beresfield, Cessnock, Fishermans Bay, Jerrys Plains, Lemington, Maitland, Rothbury, Singleton, Thornton, Tomago, Wambo and Wyong - for clients including Egis, Devine Erby Mazlin, GHD, HWC, Lemington Mine, MPE, Newcastle City Council, Rail Access Corporation and Umwelt;
 - Central Coast numerous locations, including Wyong, Warnervale, Mardi, Wamberal, Ourimbah, Dora Creek, Toronto, Fennell Bay, Boolaroo, West Wallsend and Woy Woy - for clients including GHD, Department of Commerce, Wyong Shire Council and Connell Wagner;
 - South Coast numerous locations, including Batemans Bay, Bendalong, Berry, Bewong, Broulee, Callala Beach, Cobargo, Congo, Conjola, Cudmirrah, Dapto, East Nowra, Eurobodalla NP, Fishermans Paradise, Jervis Bay NP, Kangaroo Valley, Lake Conjola, Milton, Moruya, Nowra, Potato Point, St. Georges Basin, West Dapto, Wollongong for clients including Bullock Walters & Associates, Cowman Stoddart, Crescent Home Plan & Design Service, Eurobodalla Shire Council, Forbes Rigby, Glenshaw Holdings, Grenon-Walker, Horseshoe Pastoral Company, Matrix Planning, Maunsell, Miltonbrook, Niche Environmental Information, DECCW, P.W. Rygate & West, Shoalhaven City Council, State Forests of NSW, Town & Country Real Estate and Travers Morgan;
 - Far South Coast numerous locations, including Bournda NP, Dalmeny, Bega, Merimbula, Tuross Falls for clients including Bega Valley Shire Council, Great Southern Energy, GHD, Caddey Searl and Jarman, DECCW and RTA;
 - Southern and Central Tablelands numerous locations, including Goulburn, Marulan, Yass, Snowy Mountains, Tallaganda, Gundagai, Cowra and Ulan - for clients including Ulan Coal Mine, Cowra Shire Council, Matrix Planning, Cowman Stoddart, SMEC, State Forests of NSW, DECCW and Gundagai Shire Council;
- □ Surveys in the ACT at Mitchell, Hume, Conder, Banks, Gungahlin and West Belconnen (ACT Government) and ACT site mapping project (Canberra Archaeological Society).

Professional Skills:

- □ Managing and conducting large-scale and small-scale Aboriginal heritage projects;
- □ Planning and conducting archaeological surveys of Aboriginal and non-indigenous heritage sites;
- Planning and conducting archaeological excavations of Aboriginal sites, including artefact scatters, shell middens and rock shelters;
- Preparation of OEH Section 90 applications and the conduct of sub-surface investigations and mitigation measures;
- □ Preparing Aboriginal heritage management plans and Aboriginal heritage impact assessment reports compliant with the OEH, Department of Planning and Environment and other Government requirements;
- □ Liaising with Aboriginal communities, clients and government agencies;
- □ Assessing heritage site significance;
- □ Analysing shell midden deposits and stone artefacts; and
- □ Statistical analysis of archaeological data.

Academic Qualifications:

Tertiary degree: Bachelor of Arts (Honours) Australian National University Result, 1989 Prehistory IV Honours: H2A

MR MARTIN SULLIVAN'S CURRICULUM VITAE



Martin Sullivan principal ecologist, discipline leader ecology & impact

ASSESSMENT

Principal Ecologist and Discipline Leader Ecology & Impact Assessment with a high level of technical expertise, I am responsible for leading large multidisciplinary teams to deliver nationally significant projects for key clients in Government, resources, infrastructure and urban development sectors. I'm motivated by delivering the best possible environmental and project outcomes with no compromises. With each project I seek to understand our clients' unique challenges and objectives and use an innovative and robust scientific approach to solve problems and navigate complex regulatory requirements. Responsive and timely project management is always at the centre of every project I undertake, with the highest standards applied to each deliverable, ensuring a quality result from start to finish. <u>My specialities include</u>: Vegetation mapping, Major Project Ecological Impact Assessment, biodiversity offsets including Bio-Banking and Bio-certification projects, federal approvals, revegetation and landscape management, biodiversity monitoring and species habitat modelling. <u>Passion</u>: I'm passionate about all aspects of ecology, but particularly in applying innovative techniques (such as 3D vegetation mapping), threatened species survey and habitat modelling, and definitely orchids. My latest passion is leading the ecology and impact assessment discipline and working with such an amazing team of ecologists across the country. <u>Regions of expertise include</u>: all of NSW (with particular specialisation in western NSW), northern Victoria and southern QLD.

QUALIFICATIONS

- Bachelor of Science (Biodiversity and Conservation), Macquarie University, 2004
- Biodiversity Assessment Method (BAM) Accredited Assessor

PROJECT EXPERIENCE

MANAGEMENT PLANS/ STRATEGIES

- Narrabri Gas Project Biodiversity Management Plans (draft), Santos Limited
- Mt Arthur Coal Biodiversity Management Plan Update, BHP
- Ingleside Chase Escarpment Plan of Management (PoM), Pittwater Council
- Warriewood and Nareen Wetlands Plans of Management, Pittwater Council.
- Central West Catchment Environmental Weeds Strategy, Central West Catchment Management Authority.

REHABILITATION PLANS / STRATEGIES

- Narrabri Gas Project Rehabilitation Strategy, Santos Limited
- Authority to Prospect (ATP) 940P Rehabilitation Strategy, Cooper Creek QLD, Drillsearch Limited
- Lower Hunter Recycled Water Initiative Tree planting for carbon offsetting, Hunter Water
- Rockley Falls Quarry Rehabilitation and Vegetation Offset Management Plan, Abigroup
- Hume Highway Duplication, Table Top to Mullengandra Landscape Manager and Botanist, RTA.

MONITORING

- Narrabri Gas Project Rehabilitation Monitoring 2012-2019, Eastern Star Gas and Santos Limited
- Drayton Mine Annual Biodiversity Monitoring, Drayton Management
- Dewhurst and Bibblewindi Biodiversity Monitoring 2014-2019, Santos Limited
- Baseline waterway monitoring Gunnedah and Narrabri, Santos Limited
- Liddell Coal Operations Annual Flora and Fauna Monitoring, Xstrata NSW
- Greta Train Support Facility Project Ecologist, Abigroup



- Rockley Falls Quarry Annual Vegetation Offset Monitoring 2009-2013, Hume Highway Woomargama Alliance
- Metropolitan Colliery Vegetation Monitoring, Metropolitan Coal.
- Pre and Post Flow Release Vegetation Monitoring at Avon Dam, Sydney Catchment Authority.

ECOLOGICAL IMPACT ASSESSMENT

- Nine Corehole Project, Santos NSW (Eastern) Pty Ltd
- Bonshaw Solar Farm Preliminary Environmental Assessment, APA Group
- Narrabri South Mine Baseline Biodiversity Assessment, Whitehaven Coal
- Western Slopes Pipeline Preliminary Environmental Assessment, APA Group
- Narrabri Gas Project, Santos NSW (Eastern) Pty Ltd
- Dewhurst and Bibblewindi CSG Pilots Ecological Assessment, Eastern Star Gas
- E&A Program, Santos NSW (Eastern) Pty Ltd
- Cumulative Impact Assessment, Santos limited
- Oceanic Coal Continued Operations Project, OCAL Pty Ltd
- Liddell Coal Operations MOD 5 expansion, Glencore Xstrata
- Boco Rock Wind Farm Transmission Line Ecological Constraints Study, Wind Prospect.
- Great Western Highway Upgrade (Mount Victoria to Lithgow) Preliminary Ecological Assessment, RTA.
- Edmondson Park Release Area Ecological Constraints Investigation, Sydney Water.
- Erskine Park Link Road Network Flora and Fauna Impact Assessment, Department of Planning.
- Caloundra Mooloolaba Road (MMTC) Ecological Impacts Study, Main Roads Queensland.
- Gunning Windfarm Transmission Line Ecological Impact Assessment, Gunning, Acciona Energy.
- Leonay/ Emu Plains Wallacia Borefield Investigation Study, Sydney, Sydney Catchment Authority.
- Ecological and hydrogeological Investigation for a Proposed Irrigation Development, Avoca Station, Wentworth

VEGETATION SURVEY AND MAPPING

- Central Coast Local Government Area Plant Community Type Equivalences, Central Coast Council
- Vegetation Survey, Analysis & Mapping in Barool National Park, Linton Nature Reserve, Hobden Hill National Park, Woodsreef State Conservation Area and Serpentine Ridge National Park, NPWS/OEH
- Goonoo Reserves vegetation survey and mapping, NPWS/OEH
- Validation and accuracy assessment of Groundwater Dependent Ecosystem vegetation across the Hunter, Namoi and Lachlan Catchments, NSW DPI, Water
- Breelong and Drillwarrina National Parks vegetation survey and mapping, NPWS/OEH
- Narrabri Gas Project vegetation survey and mapping, Santos NSW (Eastern) Pty Ltd
- Baseline Biodiversity Assessment, ATP940P far south-west QLD, Drillsearch Limited
- Murrumbidgee Plot Data Collection. Vegetation survey across the South West Slopes, DEWHA.

BIOBANKING AND BIOCERTIFICATION

- Nooroo Biodiversity Stewardship Agreement, Hillbrad Pty Ltd
- Wyong Strategic Lands Biocertification Assessment, Wyong Shire Council
- Clarencetown BioBank Agreements, HillBrad Pty Ltd
- Narrabri Gas Project Major Project Credit Calculations, Santos Limited

MR JOSHUA HUNT'S CURRICULUM VITAE



JOSHUA HUNT

mine project approvals environmental management regulatory approvals environmental impact assessment

EDUCATION

Bachelor of Engineering (Civil)

PROFESSIONAL HISTORY

- Resource Strategies (Brisbane), Principal, 1999 to present.
- Mouchel Consulting Limited (London), Environmental Engineer, 1998 to 1999.
- Resource Strategies (Brisbane), Environmental Project Manager, 1997 to 1998.
- Woodward-Clyde (Brisbane), Civil Engineer, 1996 to 1997.
- Fujita Corporation (Singapore), Project Engineer 1994 to 1996.
- MPA Williams & Associates (Melbourne), Civil Engineer.

EXPERIENCE

Josh has extensive professional experience as a civil and environmental engineer. He has specialist experience in environmental impact assessment in the mining industry.

A civil engineer with a broad range of experience in engineering and environmental management for the mining industry, including:

- broad based environment studies and environmental impact assessment in relation to the approval and ongoing statutory requirements of mining projects.
- project feasibility and risk assessment studies.
- environmental auditing and compliance reporting.
- conceptual design of environmental management systems (particularly water management systems).
- management of consultation and negotiation processes with government and non-government stakeholders.

PROFESSIONAL EXPERIENCE – RELEVANT ENVIRONMENTAL/SUBSIDENCE ASSESSMENTS

Bulli Seam Operations - Appin and West Cliff Mines (BHP Billiton - Illawarra Coal)

- Bulli Seam Operations Environmental Assessment (NSW).
- Bulli Seam Operations Environmental Impact Statement (Commonwealth).
- Submission to the Bulli Seam Operations Review Panel of the Planning Assessment Commission.

Tasman Extension Project, NSW

Tasman Extension Project Environmental Impact Statement.

Metropolitan Coal Mine, NSW

- Metropolitan Coal Project Environmental Assessment.
- Submission to the Metropolitan Coal Project Review Panel of the Planning Assessment Commission.
- Metropolitan Mine Longwalls 20-22 Extraction Plan.
- Metropolitan Mine Longwalls 23-27 Extraction Plan.
- Metropolitan Colliery Longwalls 18-19A Subsidence Management Plan Application.
- Metropolitan Colliery Longwalls 14-17 Subsidence Management Plan Application.

Wambo Coal Mine, NSW

- Wambo Development Project Environmental Impact Statement.
- Various modification applications for the North Wambo Underground Mine.
- North Wambo Underground Mine Longwalls 1 to 6 Subsidence Management Plan Application.
- North Wambo Underground Mine and South Bates Underground Mine Extraction Plan Applications.
- Referral of the Wambo Development Project under the Commonwealth Environment Protection and Biodiversity Conservation Act, 1999.

Abel Underground Mine, NSW

Contributions to modifications and Subsidence Management Plan approvals.



AREQ0009792

Peter Jaeger, Manager Environment & Community Wambo Coal Pty Ltd PMB 1 Singleton, NSW, 2330 By email: PJaeger@peabodyenergy.com

Dear Peter

Subject: South Bates Extension Underground Mine – First Workings for Longwalls 22 to 24, Schedule 2 Condition 6B of DA 307-7-2003

I refer to your letter dated 29 May 2020 and associated attachments in relation to the proposed mining of first workings for Longwalls 22 to 24.

The Resources Regulator is satisfied that the applicant can achieve the required outcomes of Schedule 2, Condition 6B, of Development Consent DA 307-7-2003, subject to the following condition:

1. The mine operator must undertake adequate monitoring of the stability of first workings in the subject area and to implement appropriate ground support of the roadways in accordance with the results of the said monitoring, to ensure compliance with the outcome requirements of Schedule 2, Condition 6B of the Development Consent for DA 305-7-2003.

Note, this advice does not constitute any form of endorsement of the proposed mining in relation to work health and safety laws.

Yours sincerely

4 Burn

Garvin Burns Chief Inspector of Mines

07 July 2020



WAMBO COAL PTY LTD

ABN: 13 000 668 057

100 Melbourne Street South Brisbane Qld 4101

PMB 1 Singleton NSW 2330 Australia Tel + 61 (0) 2 6570 2200 Fax + 61 (0) 2 6570 2290

29 May 2020

NSW Department of Planning, Infrastructure and Environment Resource Regulator PO Box 344 Hunter Region Mail Centre NSW 2320

Attention: Mr Alex Love, Advisory Officer Assessment Coordination

By email to <u>cau@planning.nsw.gov.au</u> <u>nswresourcesregulator@service-now.com</u> <u>alex.love@planning.nsw.gov.au</u>

Dear Alex,

RE: SOUTH BATES EXTENSION UNDERGROUND MINE – FIRST WORKINGS FOR LONGWALLS 22 TO 24

The South Bates Extension Underground (SBEU) Mine is a component of the approved Wambo Coal Mine. The SBEU Mine was approved in December 2017 and involves extraction of coal by longwall mining methods from the Whybrow Seam. The approved South Bates Extension Underground Mine comprises Longwalls 17 to 25.

Wambo Coal Pty Ltd (WCPL) operates the Wambo Coal Mine in accordance with Development Consent DA 305-7-2003. Condition B6, Schedule 2 of the Development Consent states:

- B6. The Applicant may carry out first workings within the underground mining areas of the approved mine plan, other than in accordance with an approved Extraction Plan, provided that the Resources Regulator is satisfied that the first workings are designed to remain stable and non-subsiding in the long-term, except insofar as they may be impacted by approved second workings.
 - Note: The intent of this condition is to ensure that first workings are built to geotechnical and engineering standards to ensure long term stability, with negligible direct subsidence impacts.

Approval was received for first workings of longwall 17 to longwall 21 (TG17 to MG21) on 27 March 2018 (your ref OUT18/5435). WCPL has progressed the mine plan to allow for continued safe and efficient resource extraction from Longwalls 22 to 24 (MG22 to MG24 in attached Figure). The pillar design is consistent with the Mine Advice Pty Ltd document *WAM37-01 Preliminary Coal Pillar Design Recommendation for the South Bates Underground Extension Project*. Pillar design exceeds legislative requirements to ensure pillars remain stable and non-subsiding in the long-term. To date there have been no roadway or pillar failures and subsidence monitoring has shown no subsidence over first workings areas.

In accordance with Condition B6, Schedule 2 of the Development Consent, WCPL requests confirmation from the Resources Regulator that the proposed first workings are stable and non-subsiding in the long-term.

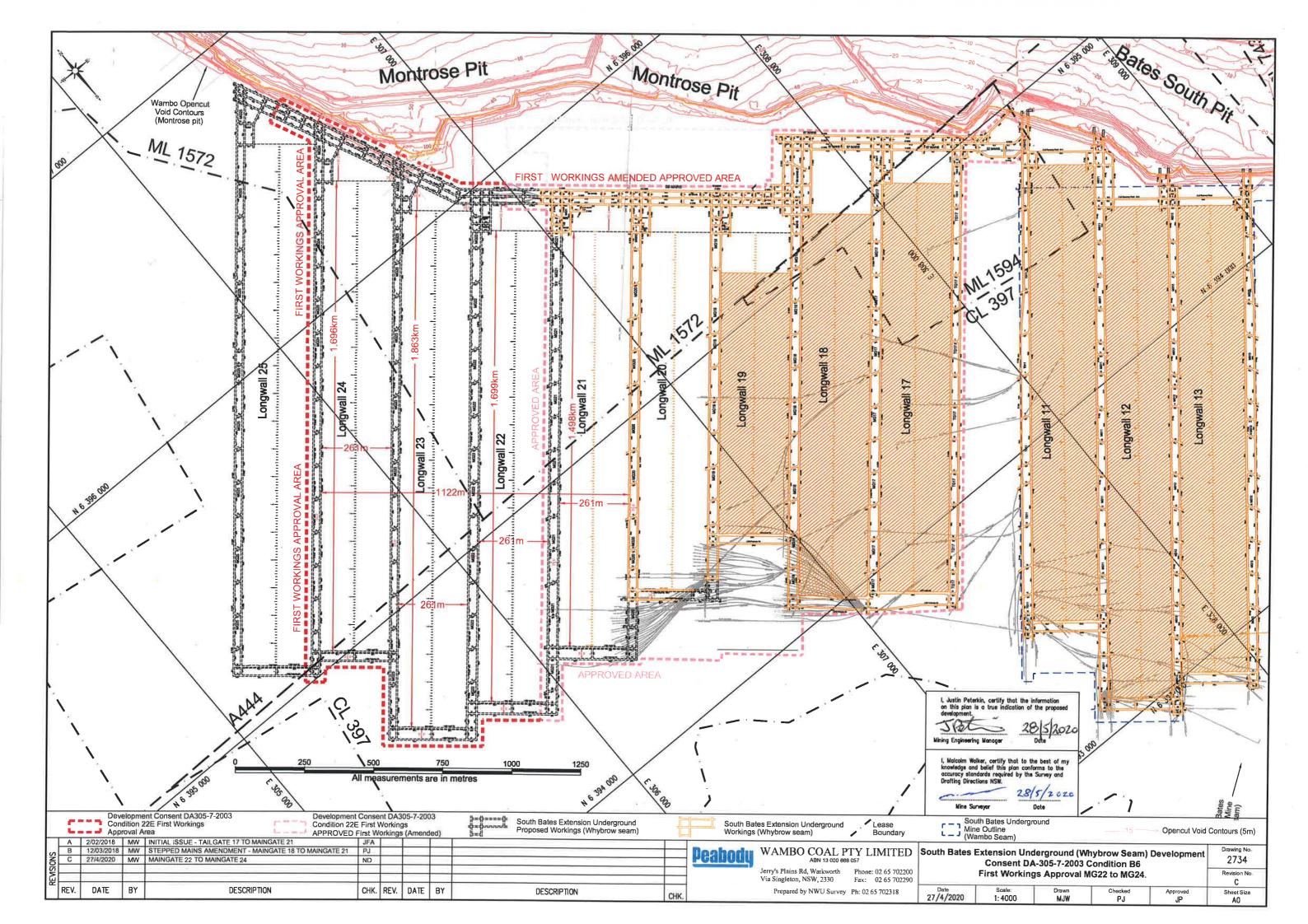
Please do not hesitate to contact me on (02) 6570 2206 if you have any queries in regard to the above or if you require additional information.

Yours faithfully,

F.F. house

Peter Jaeger Manager: Environment & Community WAMBO COAL PTY LTD

Attached Figure - First Workings Approval MG22 to MG24 (DWG2734 Rev C)



Subject:

From: Jaeger, Peter F <PJaeger@peabodyenergy.com>
Sent: Friday, 15 March 2019 7:51 AM
To: Alex Love <alex.love@planning.nsw.gov.au>
Cc: Dobbins, Nicole <NDobbins@peabodyenergy.com>
Subject: Wambo Coal South Bates Underground Extension_Amended First Workings LW17-21

Dear Alex,

Please find attached file transfer link to correspondence relating to amended first workings for the Wambo Coal South Bates Underground Extension Longwalls 17 to 21. Changes to the first workings are required to step around geological structures. The changes have been included in the amended Extraction Plan recently submitted.

https://securefile.peabodyenergy.com/w/WR5o36vT

If you have any difficulty downloading the file or require anything further, please contact myself at the details below or Nicole Dobbins on 0408969988.

Kind regards,

Peter Jaeger Manager: Environment & Community Wambo Coal PMB 1 | Singleton, NSW 2303 Office Phone: +61 2 6570 2206 | Mob: +61 417 527 585 pjaeger@peabodyenergy.com



OUT18/5435



Mr Peter Jandzio Mining Engineering Manager North Wambo Underground Mine PMB1 Singleton, NSW 2330

By email:pjaeger@peabodyenergy.com

Dear Mr Jandzio

Requirements under Schedule 4, Condition 22E Development Consent DA 305-7-2003(MOD 12) South Bates Underground Extension

I refer to your letter dated 5 February 2018 subject Wambo Coal South Bates Underground Extended – First Workings Update and attachments.

The Division of Resources and Energy is satisfied that the Leaseholder can achieve the required outcomes of the first workings condition of Development Consent DA 305-7-2003 (MOD 12) Schedule 4 Condition 22E subject to the following condition:

"The Mine Manager must undertake adequate monitoring of the stability of first workings in the subject area and to implement appropriate ground support of the roadways in accordance with the results of the said monitoring, to ensure compliance with the outcome requirements of Schedule 4, Condition 22E of the Development Consent for DA 305-7-2003 (MOD12)."

The proposed mine workings are shown in the forwarded plan titled "South Bates Underground Extension (Whybrow Seam) Development Consent DA-305-7-2003 Condition 22C (sic) First Workings Application for the Main Headings, TG17 to MG21" Dwg. No. 2367, signed by the Mining Engineering Manager on 2 February 2018.

If you have any further enquiries do not hesitate to contact Mr Alex Love, Project Coordinator, on 02 9842 8582.

Yours sincerely

Matt Gagan A/Manager Royalty & Advisory Services Division of Resources and Geosciences 27 March 2018



Peter Jaeger Environment & Community Manager Wambo Coal Pty Ltd PMB 1 Singleton NSW 2330

15/04/2020

Dear Mr Jaeger

Wambo Coal Mine (DA 305-7-2003) South Bates Extension - Shortening of Longwall 20

I refer to your letter dated 26 February 2020 and 25 March 2020, requesting the Secretary's approval to shorten Longwall 20 by a total of 187.5 metres compared to the longwall layout in Extraction Plan (EP), approved 4 June 2019, due to the presence of a previously unidentified fault intersecting the longwall's commencing end.

The Department notes that the reduction in longwall length would likely result in reduced or negligible changes to subsidence impacts and environmental consequences on the surface and therefore would not significantly change predicted impacts to natural and built features as described in the Environmental Assessment for Modification 17.

The Department considers that the subsidence impacts and environmental consequences would be similar or less than compared to the approved layout.

Considering the above, the Secretary agrees that the proposed modified layout would still comply with condition A2 of Schedule 2 of the Wambo Coal Mine development consent (DA 305-7-2003).

The Department also considers the management and mitigation measures described in the approved EP remain appropriate. However, the Department requests that relevant figures in the EP are updated to reflect the changed layout.

If you wish to discuss the matter further, please contact Melanie Hollis on 8217 2043.

Yours sincerely

Matthew Sprott Director Resource Assessments (Coal & Quarries)

as nominee of the Planning Secretary



WAMBO COAL PTY LTD

ABN: 13 000 668 057

100 Melbourne Street South Brisbane Qld 4101

PMB 1 Singleton NSW 2330 Australia Tel + 61 (0) 2 6570 2200 Fax+ 61 (0) 2 6570 2290

25 March 2020

Department of Planning, Industry and Environment Locked Bag 5022 PARRAMATTA NSW 2124

Attention: Executive Director Energy and Resources

By email: <u>mike.young@planning.nsw.gov.au</u> Cc: <u>melanie.hollis@planning.nsw.gov.au</u>

Dear Mr Young,

SOUTH BATES EXTENSION UNDERGROUND MINE – FURTHER SHORTENING OF LONGWALL 20

On 22 February 2020, Wambo Coal Pty Limited (WCPL) wrote to the Department of Planning, Infrastructure and Environment (the Department) requesting approval to shorten Longwall 20 by 176.5 metres (m).

Since the identification of the fault requiring the shortening of Longwall 20, WCPL has continued to conduct inseam drilling operations. Drilling has confirmed the commencing (south-western) end of Longwall 20 is required to be shortened by an additional 11m, resulting in a total shortening of **187.5** m.

Environmental features directly overlying or in the vicinity of the commencing (south-western) end of Longwall 20 are shown in Table 1 and Enclosure 1. Shortening Longwall 20 by an additional 11 metres will not increase previously assessed impacts to any of these features.

Please do not hesitate to contact me on (02) 6570 2206 if you have any queries in regard to the above or if you require additional information.

Yours faithfully,

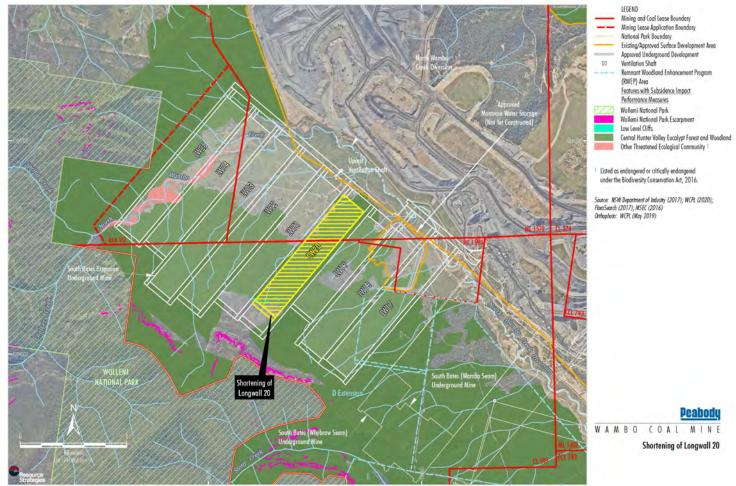
F. Weye

Peter Jaeger Manager: Environment & Community WAMBO COAL PTY LTD

Environmental Feature	Full Length Longwall 20	Shortened Longwall 20
Central Hunter Valley	Directly overlying.	Reduced area directly overlying.
Eucalypt Forest and Woodland Community	Direct subsidence impacts predicted.	Reduced area of direct subsidence impacts.
Small and unimportant ephemeral drainage	Directly overlying.	Reduced length of drainage lines directly overlying.
lines	Direct subsidence impacts predicted.	Reduced direct subsidence impacts anticipated.
	No ponding predicted.	No change.
Wollemi National Park	Approximately 286 m to the south-west.	Approximately 469 m to the south-west.
	Outside of 26.5° angle of draw.	No change.
	No material subsidence predicted.	No change.
Wollemi National Park	Approximately 196 m to the south-west.	Approximately 384 m to the south-west.
Escarpment	Outside of 26.5° angle of draw.	No change.
	Negligible subsidence impacts and environmental consequences predicted.	No change.
Low level cliffs	Directly overlying Longwall 20.	No change.
	Direct subsidence impacts predicted from Longwall 20.	No change.
	Indirect subsidence impacts predicted from Longwall 19.	No change.

Table 1 – Environmental Features in the Vicinity of Longwall 20

ENVIRONMENTAL FEATURES OVERLYING LONGWALL 20



W0M-09-15_S8X_EF_LW17-20_Shortened LW 20_2018 (23/03/2020)



WAMBO COAL PTY LTD

ABN: 13 000 668 057

100 Melbourne Street South Brisbane Qld 4101

PMB 1 Singleton NSW 2330 Australia Tel + 61 (0) 2 6570 2200 Fax+ 61 (0) 2 6570 2290

26 February 2020

Department of Planning, Industry and Environment Locked Bag 5022 PARRAMATTA NSW 2124

Attention: Executive Director Energy and Resources

By email: <u>mike.young@planning.nsw.gov.au</u> Cc: <u>melanie.hollis@planning.nsw.gov.au</u>

Dear Mr Young,

SOUTH BATES EXTENSION UNDERGROUND MINE – VARIATION TO LONGWALL 20

On 15 October 2019, Wambo Coal Pty Limited (WCPL) wrote to the Department of Planning, Infrastructure and Environment (the Department) requesting approval to shorten Longwall 19 at the South Bates Extension Underground Mine due to the identification of a previously unknown fault intercepting Longwall 19's commencing end. The size and orientation of the fault rendered the first 369 metres (m) of Longwall 19 un-mineable.

On 13 November 2019, the Department approved the request to shorten Longwall 19 by 369 m.

WCPL flagged in the correspondence regarding Longwall 19 that it was likely, although not certain, that the fault intercepting Longwall 19 would also effect the commencing end of Longwall 20. WCPL has undertaken additional inseam drilling operations which have confirmed the fault will require the shortening of Longwall 20 by 176.5 m.

WCPL is notifying the Department of the required change to the commencing position of Longwall 20.

<u>Could you please advise if we can now update the Longwalls 17-20 Extraction Plan</u> with the updated figures showing the shortened Longwalls 19 and 20 and replace the version currently available on our website.

Background

The South Bates Extension Underground Mine is a component of the approved Wambo Coal Mine. The South Bates Extension Underground Mine was approved in December 2017 and involves extraction of coal by longwall mining methods from the Whybrow Seam. The approved South Bates Extension Underground Mine comprises Longwalls 17 to 25.

WCPL lodged an Extraction Plan for Longwalls 17 to 20 at the South Bates Extension Underground Mine with the Department of Planning and Environment (now Department of Planning, Industry and Environment) (herein referred to as the Department) in April 2018 for review and approval.

Subsequent to the submission of the Longwalls 17-20 Extraction Plan:

• WCPL encountered geological structures that required changes to the main headings and the finishing ends of Longwalls 18, 19 and 20.

• Accordingly, on 4 September 2018, WCPL requested that the Department approve the Extraction Plan for extraction of Longwall 17 only.

• On 7 September 2018, the Department approved the extraction of Longwall 17 only, on the basis that WCPL would prepare an amended Extraction Plan for Longwalls 18, 19 and 20.

• On 1 March 2019, WCPL submitted an amended Extraction Plan for Longwalls 17-20.

• On 4 June 2019, the Department approved the amended Longwalls 17-20 Extraction Plan.

• On 11 October 2019, WCPL submitted a request for approval to shorten the commencing end of Longwall 19.

• On 13 November 2019, the Department approved the request to shorten the commencing end of Longwall 19.

Consistent with the correspondence regarding Longwall 19, WCPL notes that the Modification 17 Development Consent (applicable to the Longwalls 17-20 Extraction Plan) states that:

Note: With the approval of the Secretary, longwall panels may be shortened or narrowed, providing that the proposed variations do not result in increased subsidence impacts or environmental consequences.

Shortening of Longwall 20

Since the identification of a previously unknown fault requiring the shortening of Longwall 19, WCPL has continued to conduct inseam drilling operations. Exploration drilling from other locations has proven the fault to be a normal fault with a displacement of 8 m coinciding with the commencing end of Longwall 20. The size and orientation of this fault makes it un-mineable with current longwall mining methods and equipment.

As a result of the identified fault, the commencing (south-western) end of Longwall 20 is required to be shortened by 176.5 m (Enclosure 1).

Environmental Features in the Vicinity of Longwall 20

The depth of cover in the vicinity of the commencing end of Longwall 20 is between 290 m and 310 m. Environmental features directly overlying or in the vicinity of the

commencing (south-western) end of Longwall 20 are summarised in Table 1 and shown in Enclosure 1.

Shortening Longwall 20 will not increase previously assessed impacts to any of these features.

Please do not hesitate to contact me on (02) 6570 2206 if you have any queries in regard to the above or if you require additional information.

Yours faithfully,

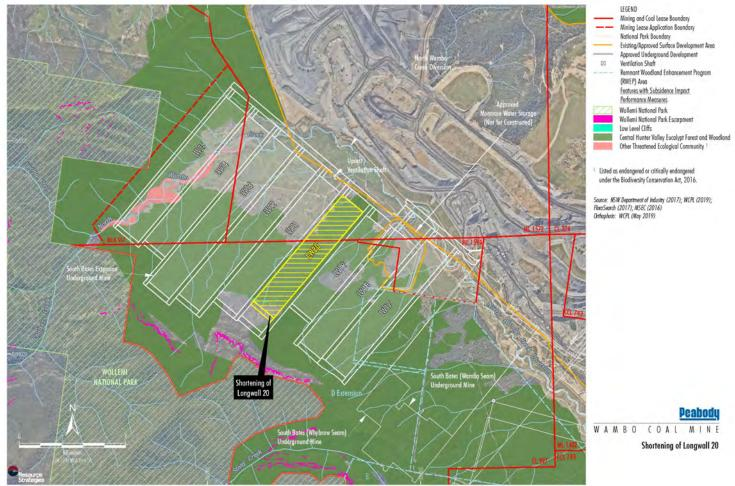
F.F. hours

Peter Jaeger Manager: Environment & Community WAMBO COAL PTY LTD

Environmental Feature	Full Length Longwall 20	Shortened Longwall 20
Central Hunter Valley	Directly overlying.	Reduced area directly overlying.
Eucalypt Forest and Woodland Community	Direct subsidence impacts predicted.	Reduced area of direct subsidence impacts.
Small and unimportant ephemeral drainage	Directly overlying.	Reduced length of drainage lines directly overlying.
lines	Direct subsidence impacts predicted.	Reduced direct subsidence impacts anticipated.
	No ponding predicted.	No change.
Wollemi National Park	Approximately 286 m to the south-west.	Approximately 458 m to the south-west.
	Outside of 26.5° angle of draw.	No change.
	No material subsidence predicted.	No change.
Wollemi National Park	Approximately 196 m to the south-west.	Approximately 373 m to the south-west.
Escarpment	Outside of 26.5° angle of draw.	No change.
	Negligible subsidence impacts and environmental consequences predicted.	No change.
Low level cliffs	Directly overlying Longwall 20.	No change.
	Direct subsidence impacts predicted from Longwall 20.	No change.
	Indirect subsidence impacts predicted from Longwall 19.	No change.

Table 1 – Environmental Features in the Vicinity of Longwall 20

ENVIRONMENTAL FEATURES OVERLYING LONGWALL 20



W0ME-09-15_SBX_EP_LW17-20_Shortened LW 20_201A



 Planning and Assessment

 Energy and Resources

 Contact:
 Melanie Hollis

 Phone:
 8217 2043

 Email:
 Melanie.hollis@planning.nsw.gov.au

Peter Jaeger Manager Environmental & Community Wambo Coal Pty Ltd PMB 1 SINGLETON NSW 2330

Dear Mr Jaeger

South Bates Extension Underground Mine Variation to Longwall 19

I refer to your correspondence of 16 October 2019 seeking the Secretary's approval to reduce the length of Longwall 19 by approximately 369 metres compared to the longwall layout in Extraction Plan (EP), approved 4 June 2019, and without the need to further amend this EP.

The Department understands that the reduction is being sought due to exploration drilling identifying a previously unknown fault intercepting the commencing end of Longwall 19.

The Department notes that the reduction in longwall length would likely result in reduced or negligible changes to subsidence impacts and environmental consequences on the surface and therefore would not significantly change predicted impacts to natural and built features as described in the Environmental Assessment for Modification 17.

The Department considers that the subsidence impacts and environmental consequences would be similar or less than compared to the approved layout. The Department also considers the management and mitigation measures described in the approved EP remain appropriate.

Considering the above, the Secretary agrees that the proposed modified layout would still comply with condition A2 of Schedule 2 of the Wambo Coal Mine development consent (DA 305-7-2003). Please update the relevant figures of the revised South Bates Extension Longwalls 17 to 20 EP to reflect this updated layout.

If you wish to discuss this matter further, please contact Melanie Hollis at the details listed above.

Yours sincerely

13/11/19

Steve Ø'Donoghue Director Resource Assessments as the Secretary's nominee



WAMBO COAL PTY LTD

ABN: 13 000 668 057

100 Melbourne Street South Brisbane Qld 4101

PMB 1 Singleton NSW 2330 Australia Tel + 61 (0) 2 6570 2200 Fax+ 61 (0) 2 6570 2290

15 October 2019

Department of Planning, Industry and Environment Level 22, 320 Pitt St SYDNEY NSW 2000

Attention: Executive Director Energy and Resources

By email: mike.young@planning.nsw.gov.au

Dear Mr Young

SOUTH BATES EXTENSION UNDERGROUND MINE - SHORTENING OF LONGWALL 19

Wambo Coal Pty Limited (WCPL) has recently identified a previously unknown fault intercepting the commencing end of Longwall 19 of the South Bates Extension Underground Mine. The size and orientation of the fault renders the first 369 metres (m) of Longwall 19 un-mineable. Longwall 18 is approximately 50% complete and the commencement of Longwall 19 is scheduled for 12 December 2019.

WCPL is notifying the Department of Planning, Industry and Environment of the required change to the commencing position of Longwall 19. It is likely, although not yet certain, that the fault intercepting Longwall 19 will also affect the commencing end of Longwall 20. WCPL will notify the Department if a subsequent shortening of Longwall 20 is also required.

Background

The South Bates Extension Underground Mine is a component of the approved Wambo Coal Mine. The South Bates Extension Underground Mine was approved in December 2017 and involves extraction of coal by longwall mining methods from the Whybrow Seam. The approved South Bates Extension Underground Mine comprises Longwalls 17 to 25.

WCPL lodged an Extraction Plan for Longwalls 17 to 20 at the South Bates Extension Underground Mine with the Department of Planning and Environment (now Department of Planning, Industry and Environment) (herein referred to as the Department) in April 2018 for review and approval.

Subsequent to the submission of the Longwalls 17-20 Extraction Plan:

- WCPL encountered geological structures that required changes to the main headings and the finishing ends of Longwalls 18, 19 and 20.
- Accordingly, on 4 September 2018, WCPL requested that the Department approve the Extraction Plan for extraction of Longwall 17 only.
- On 7 September 2018, the Department approved the extraction of Longwall 17 only, on the basis that WCPL would prepare an amended Extraction Plan for Longwalls 18, 19 and 20.
- On 1 March 2019, WCPL submitted an amended Extraction Plan for Longwalls 17-20.
- On 4 June 2019, the Department approved the amended Longwalls 17-20 Extraction Plan.

WCPL notes that the Modification 17 Development Consent (applicable to the Longwalls 17-20 Extraction Plan) states that:

Note: With the approval of the Secretary, longwall panels may be shortened or narrowed, providing that the proposed variations do not result in increased subsidence impacts or environmental consequences.

Shortening of Longwall 19

WCPL is currently conducting inseam drilling operations for the purpose of gas drainage and exploration. Whilst drilling from maingate (MG) 17 16 cut-through (ct) an exploration hole was drilled into the Longwall 19 mining area and a previously unknown fault was discovered (Enclosure 1).

Subsequent exploration drilling from other locations has proven the fault to be a normal fault with a displacement of 8 m. The size and orientation of this fault makes it un-mineable with current longwall mining methods and equipment.

As a result of the identified fault, the commencing (south-western) end of Longwall 19 is required to be shortened by 369 m (Enclosure 2).

Environmental Features in the Vicinity of Longwall 19

The depth of cover in the vicinity of the commencing end of Longwall 19 is between 280 m and 300 m. Environmental features directly overlying or in the vicinity of the commencing (south-western) end of Longwall 19 are summarised in Table 1 and shown in Enclosure 3. Mine Subsidence Engineering Consultants (MSEC) have prepared revised subsidence contours for the longwalls as shown in Enclosure 4.

Environmental Feature	Full Length Longwall 19	Shortened Longwall 19	
Central Hunter Valley	Directly overlying.	Reduced area directly overlying.	
Eucalypt Forest and Woodland Community	Direct subsidence impacts predicted.	Reduced area of direct subsidence impacts.	
Small and unimportant ephemeral drainage	Directly overlying.	Reduced length of drainage lines directly overlying.	
lines	Direct subsidence impacts predicted.	Reduced direct subsidence impacts anticipated.	
	No ponding predicted.	No change.	
Wollemi National Park	Approximately 286 m to the south-west.	Approximately 658 m to the south-west.	
	Outside of 26.5° angle of draw.	No change.	
	No material subsidence predicted.	No change.	
Wollemi National Park	Approximately 225 m to the south-west.	Approximately 594 m to the south-west.	
Escarpment	Outside of 26.5° angle of draw.	No change.	
	Negligible subsidence impacts and environmental consequences predicted.	No change.	
Low level cliffs	Approximately 118 m to the north.	Approximately 135 m to the north-west.	
	Directly overlying Longwall 20.	No change.	
	Direct subsidence impacts predicted from Longwall 20.	No change.	
	Indirect subsidence impacts predicted from Longwall 19.	No change.	

Table 1 – Environmental Features in the Vicinity of Longwall 19

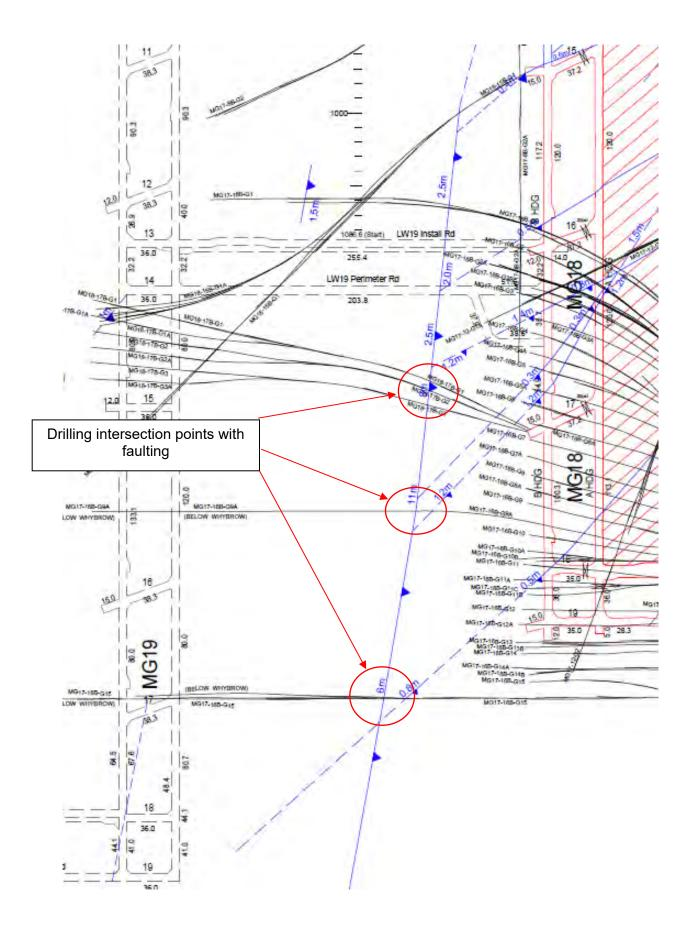
Please do not hesitate to contact me on (02) 6570 2206 if you have any queries in regard to the above or if you require additional information.

Yours faithfully,

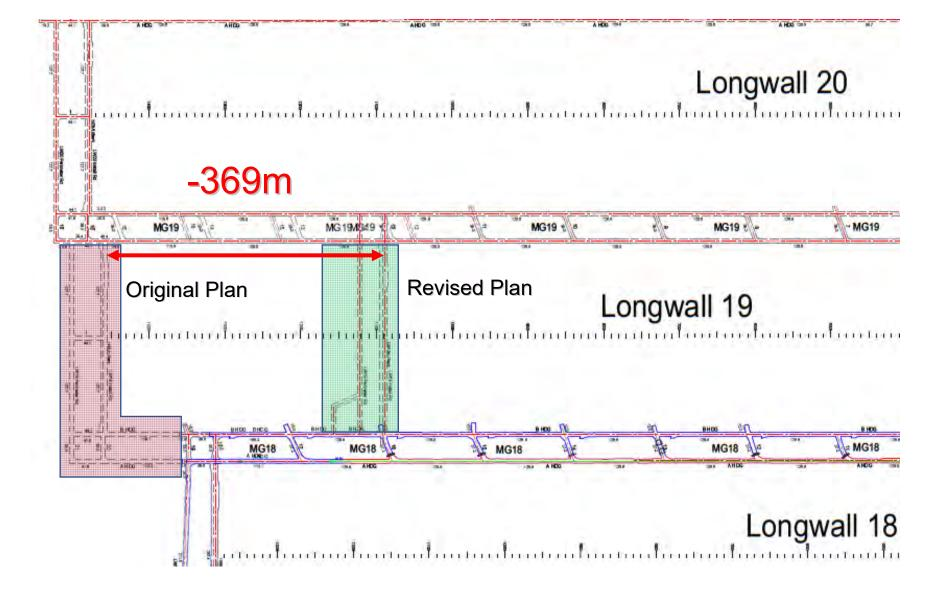
A.F. Tweepe

Peter Jaeger Manager: Environment & Community WAMBO COAL PTY LTD

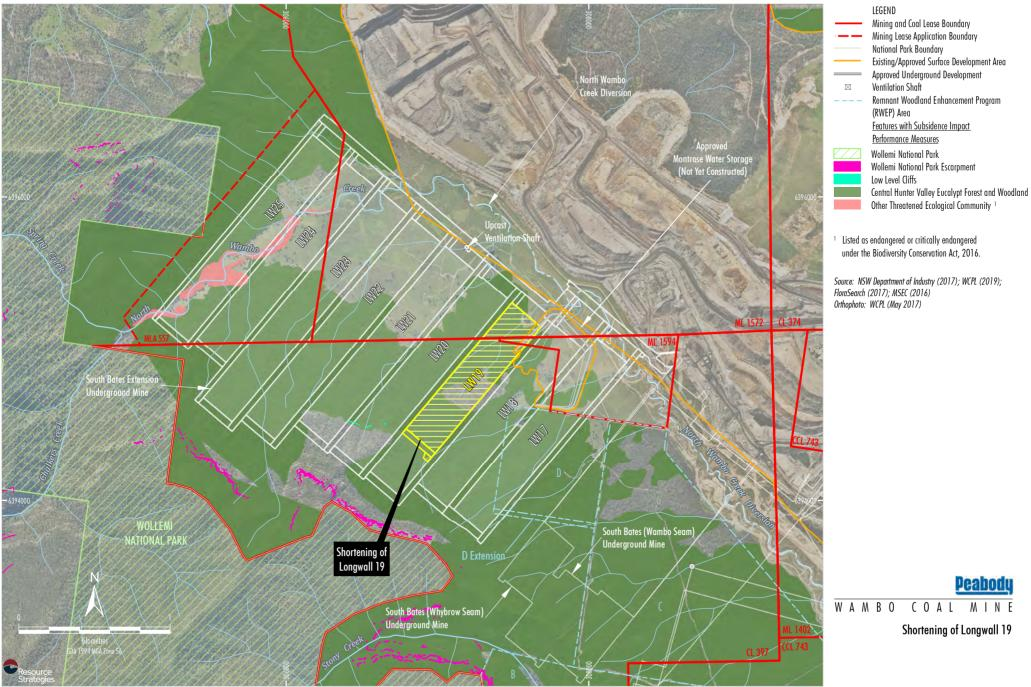
FAULT IDENTIFIED IN LONGWALL 19 VIA INSEAM DRILLING OPERATIONS



PROPOSED CHANGES TO LONGWALL 19

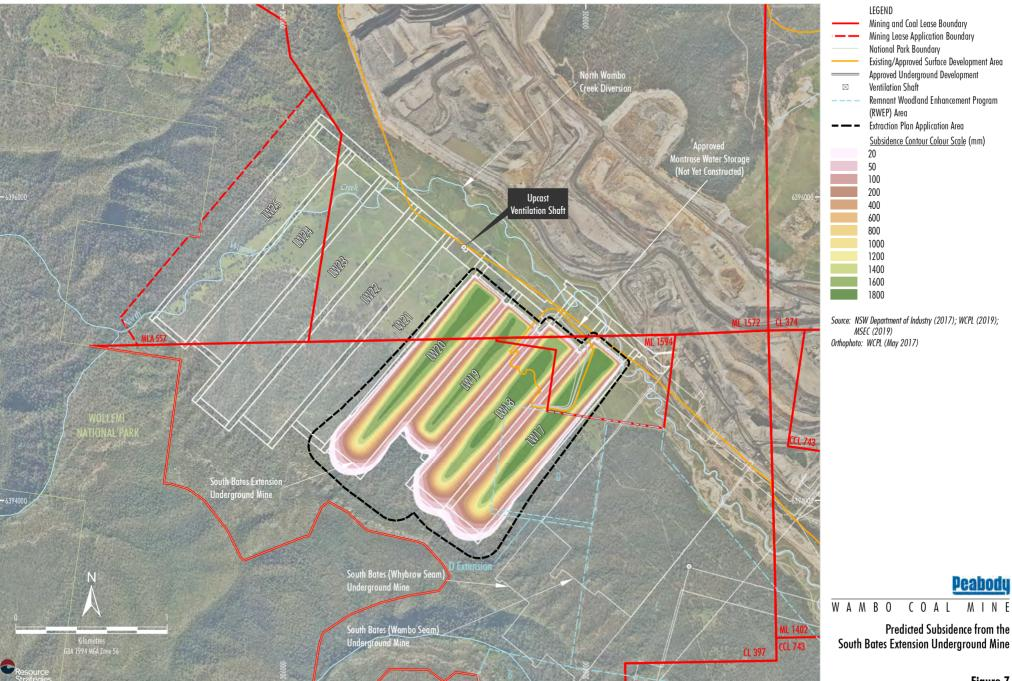


ENVIRONMENTAL FEATURES OVERLYING LONGWALL 19



WAM-09-15_SBX_EP_LW17-20_Wkg Dwg_LW 19_Revision_201A

PREDICTED SUBSIDENCE FROM THE SOUTH BATES EXTENSION UNDERGROUND MINE



WAM-09-15_SBX_EP_LW17-20_Wkg Dwg_LW 19_Revision_2028



Our ref: DOC20/240325-4 Your ref: DA/305-7-2003

Nicole Dobbins

Senior Environmental Advisor Wambo Coal Mine Peabody Australia ndobbins@peabodyenergy.com

Dear Ms Dobbins

Wambo Coal Mine Heritage Management Plan

I refer to your e-mail dated 23 March 2020 in which you invited the Biodiversity and Conservation Division (BCD) of the Department of Planning, Industry and Environment to review the new Heritage Management Plan for the Wambo Mine. BCD understands that the plan has been revised following the update to Development Consent for the South Bates Extension Underground Mine (DA 305-7-2003), and that the new plan has been prepared as part of the Extraction Plan for Longwalls 21 to 24.

BCD is unable to provide comments on the Heritage Management Plan at this time. This does not represent BCD support for the proposal. Aboriginal cultural heritage matters may still need to be considered by the consent authority.

If you have any further questions in relation to this matter, please contact Robert Gibson, Regional Biodiversity Conservation Officer, on 4927 3154 or via email at rog.hcc@environment.nsw.gov.au

Yours sincerely

03 May 2020

STEVEN COX Senior Team Leader Planning Hunter Central Coast Branch Biodiversity and Conservation Division



WAMBO COAL PTY LTD

ABN: 13 000 668 057

100 Melbourne Street South Brisbane Qld 4101

PMB 1 Singleton NSW 2330 Australia Tel + 61 (0) 2 6570 2200 Fax + 61 (0) 2 6570 2290

23 March 2020

Janet Fenwick PO Box 62 SINGLETON NSW 2330

Dear Janet

RE: SOUTH BATES EXTENSION UNDERGROUND MINE LONGWALLS 21 TO 24 HERITAGE MANAGEMENT PLAN

The South Bates Extension Underground Mine is a component of the approved Wambo Coal Mine. The South Bates Extension Underground Mine was approved in December 2017 and involves extraction of coal by longwall mining methods from the Whybrow Seam. The approved South Bates Extension Underground Mine comprises Longwalls 17 to 25.

Wambo Coal Pty Limited (WCPL) is preparing an Extraction Plan for Longwalls 21 to 24 at the South Bates Extension Underground Mine. The Extraction Plan has been prepared in accordance with Condition B7(f), Schedule 2 of Development Consent (DA 305-7-2003) granted for the Wambo Development Project.

Following approval of the United Wambo Joint Venture Project (Modification 16) in August 2019, the Department of Planning, Industry and Environment (DPIE) updated the entirety of the Development Consent (DA 305-7-2003). To avoid administrative complications, WCPL has prepared a new iteration of the Heritage Management Plan (Version 0) (HMP) and undertaken a full review and update. This iteration of the HMP builds upon the content in, and consultation undertaken for, the previous iteration of the HMP.

WCPL is required to prepare the HMP in consultation with the Biodiversity and Conservation Division and relevant stakeholders for Aboriginal and non-Aboriginal heritage. The enclosed USB includes the following documents:

- a complete copy of the HMP (including all appendices);
- a tracked change version of the HMP, identifying the updates made in this iteration; and
- a tracked change version of the HMP for Remnant Woodland Enhancement Area A, identifying the updates made in this version.

WCPL would appreciate any comments you would like to make on the enclosed Heritage Management Plan.

Please provide any feedback to WCPL via the following contact details:

Nicole Dobbins Senior Environmental Advisor Wambo Coal Pty Ltd PMB1, SINGLETON NSW 2303 Phone: (02) 6570 2209 Email: <u>ndobbins@peabodyenergy.com</u>

Please submit any comments you may have on the Heritage Management Plan (either verbally or in writing) by **5.00pm Monday 13th April 2020.**

Yours faithfully,

P.F. Weye

Peter Jaeger Manager: Environment and Community WAMBO COAL PTY LTD

Subject:

FW: Wambo Coal Mine Heritage Management Plan

From: Dobbins, Nicole
Sent: Monday, March 23, 2020 2:05 PM
To: 'rog.hcc@environment.nsw.gov.au' <<u>rog.hcc@environment.nsw.gov.au</u>>; 'heritage@heritage.nsw.gov.au'
<<u>heritage@heritage.nsw.gov.au</u>>
Subject: Wambo Coal Mine Heritage Management Plan

Good afternoon,

Wambo Coal Pty Limited (WCPL) is preparing an Extraction Plan for Longwalls 21 to 24 at the South Bates Extension Underground Mine. The Extraction Plan has been prepared in accordance with Condition B7(f), Schedule 2 of Development Consent (DA 305-7-2003) granted for the Wambo Development Project.

Following approval of the United Wambo Joint Venture Project (Modification 16) in August 2019, the Department of Planning, Industry and Environment (DPIE) updated the entirety of the Development Consent (DA 305-7-2003). To avoid administrative complications, WCPL has prepared a new iteration of the Heritage Management Plan (Version 0) (HMP) and undertaken a full review and update. This iteration of the HMP builds upon the content in, and consultation undertaken for, the previous iteration of the HMP.

WCPL is required to prepare the HMP in consultation with the Biodiversity and Conservation Division and relevant stakeholders for Aboriginal and non-Aboriginal heritage. The link below includes the following documents:

- a complete copy of the HMP (including all appendices);
- a tracked change version of the HMP, identifying the updates made in this iteration; and
- a tracked change version of the HMP for Remnant Woodland Enhancement Area A, identifying the updates made in this version.

Sharefile link to download: <u>https://resourcestrategies.sharefile.com/d-s63b493b1d4f43ce9</u>

WCPL would appreciate any comments you would like to make on the Heritage Management Plan.

Kind regards,

Nicole Dobbins Senior Environmental Advisor Contract Peabody Australia PMB 1, Singleton NSW 2330 Office: +61 (02) 6570 2209 ndobbins@peabodyenergy.com



Subject:

FW: Wambo Coal Mine Revised Biodiversity Management Plan [SEC=OFFICIAL]

From: Vaughn Cox <<u>Vaughn.Cox@awe.gov.au</u>>
Sent: Thursday, March 26, 2020 2:27 PM
To: Dobbins, Nicole <<u>NDobbins@peabodyenergy.com</u>>
Subject: RE: Wambo Coal Mine Revised Biodiversity Management Plan [SEC=OFFICIAL]

This Message originated from a Non-Peabody source

Hi Nicole,

Thanks for taking my call. As discussed, if the revised BMP is a revision of a management plan approved under one or more of the project's EPBC Act conditions of approval the revised plan needs to be submitted to the Department for review and approval by the Minister or delegate.

Given the plan is being reviewed/approved by NSW then its probably best you first satisfy NSW's requirements, then forward the revised plan and NSW review comments to the Dept for review/approval. I'll leave the juggling act to you, but my experience is NSW tends to have more prescriptive conditions of consent, which are best worked through first.

Thanks again. Any questions please call me on 0422 369 431.

Vaughn Cox

From: Dobbins, Nicole <<u>NDobbins@peabodyenergy.com</u>>
Sent: Thursday, 26 March 2020 7:59 AM
To: Vaughn Cox <<u>Vaughn.Cox@awe.gov.au</u>>
Subject: RE: Wambo Coal Mine Revised Biodiversity Management Plan [SEC=OFFICIAL]

Hi Vaughn,

Wambo Mine has three EPBC Act approvals EPBC 2003/1138, EPBC 2016/7636 and EPBC 2016/7816. As required by Condition 5 of EPBC 2003/1138, the Wambo Coal Biodiversity MP was previously approved by the Commonwealth 16 November 2016.

Let me know if you need anything further.

Thanks Nicole

From: Vaughn Cox <<u>Vaughn.Cox@awe.gov.au</u>>
Sent: Wednesday, March 25, 2020 9:05 AM
To: Dobbins, Nicole <<u>NDobbins@peabodyenergy.com</u>>
Subject: FW: Wambo Coal Mine Revised Biodiversity Management Plan [SEC=OFFICIAL]

This Message originated from a Non-Peabody source

Thanks for your email. Can you please advise whether this project has an EPBC Act approval? Our interest is that the revised BMP may need to be approved by the Minister or delegate.

If the above is not the case then I believe the department will not take up the opportunity to comment on the revised plan.

Cheers

Vaughn Cox Post Approvals Section 0422 369 431

From: Dobbins, Nicole <<u>NDobbins@peabodyenergy.com</u>>
Sent: Friday, 20 March 2020 4:21 PM
To: Post Approval <<u>PostApproval@environment.gov.au</u>>
Subject: Wambo Coal Mine Revised Biodiversity Management Plan

Good afternoon,

The South Bates Extension Underground Mine is a component of the approved Wambo Coal Mine. The South Bates Extension Underground Mine was approved in December 2017 and involves extraction of coal by longwall mining methods from the Whybrow Seam. The approved South Bates Extension Underground Mine comprises Longwalls 17 to 25.

Wambo Coal Pty Limited (WCPL) is preparing an Extraction Plan for Longwalls 21 to 24 at the South Bates Extension Underground Mine. The Extraction Plan has been prepared in accordance with Condition B7(f), Schedule 2 of Development Consent (DA 305-7-2003) granted for the Wambo Development Project.

Following approval of the United Wambo Joint Venture Project (Modification 16) in August 2019, the Department of Planning, Industry and Environment updated the entirety of the Development Consent (DA 305-7-2003). To avoid administrative complications, WCPL has prepared a new iteration of the Biodiversity Management Plan (Version 0) (BioMP) and undertaken a full review and update. This iteration of the BioMP builds upon the content in, and consultation undertaken for, the previous iteration of the BioMP.

In accordance with Conditions B75 and B7(f), Schedule 2 of DA305-7-2003, WCPL is required to prepare the BioMP in consultation with relevant agencies. Please see below a sharefile link to download the following documents:

- a complete copy of the BioMP (including all appendices); and
- a tracked change version of the BioMP, identifying the updates made in this iteration.

Link to download the revised Biodiversity Management Plan: <u>https://resourcestrategies.sharefile.com/d-s731b5f4e98b453ba</u>

Please provide any comments on the enclosed documentation to the undersigned at your earliest convenience.

Kind regards,

Nicole Dobbins Senior Environmental Advisor Contract Peabody Australia PMB 1, Singleton NSW 2330 Office: +61 (02) 6570 2209 ndobbins@peabodyenergy.com





Our ref: DOC20/238396-3 Your ref: DA 305-7-2003

Nicole Dobbins

Senior Environmental Advisor Wambo Coal Mine Peabody Australia ndobbins@peabodyenergy.com

Dear Ms Dobbins

Wambo Coal Mine Revised Biodiversity Management Plan

I refer to your e-mail dated 20 March 2020 in which Biodiversity and Conservation Division (BCD) of the Department of Planning, Industry and Environment was invited to review the revised Biodiversity Management Plan for the South Bates Extension Underground Mine prepared by Wambo Coal Pty Limited (dated March 2020). The Biodiversity Management Plan forms part of the Extraction Plan for the South Bates Extension Underground Mine, Longwalls 21 to 24, but covers all biodiversity issues for the Wambo Mine site.

BCD has reviewed the revised Biodiversity Management Plan and BCD's recommendations are provided in **Attachment A**. Detailed comments are provided in **Attachment B**. If you require any further information regarding this matter, please contact Robert Gibson, Regional Biodiversity Conservation Officer, on 4927 3154 or via email at rog.hcc@environment.nsw.gov.au

Yours sincerely

H.

03 May 2020

STEVEN COX Senior Team Leader Planning Hunter Central Coast Branch Biodiversity and Conservation Division

Enclosure: Attachments A and B

BCD's recommendations

Wambo Coal Mine Revised Biodiversity Management Plan

- 1. BCD recommends that changes are made to the colour ramp in the vegetation communities map, Figure 3, to make it easier for the reader to identify each vegetation community shown.
- 2. BCD recommends that the same colour scheme from Figure 3 is applied to Figure 9 to allow ready comparison between both figures.
- 3. BCD recommends that the revised Biodiversity Management Plan includes a figure showing the location of threatened species recorded on the Wambo Mine land.
- 4. BCD recommends that at least two BioMetric plots are established to take a representative sample of areas of riparian rehabilitation, and that floristic data is collected in areas of pasture rehabilitation in order to better understand Landscape Function Analysis results, and to gauge whether rehabilitation goals are likely to be met.
- 5. BCD recommends that Table 9 and Table 13 include the minimum and maximum values measured in each zone as well as the average value.
- 6. BCD recommends that all BioMetric field data collected from the rehabilitation areas is provided in the Annual Review.

BCD's detailed comments

Wambo Coal Mine Revised Biodiversity Management Plan

1. The colour ramp for the vegetation map includes colours that are difficult to distinguish

Figure 3 'Floristic Communities' of the Biodiversity Management Plant (BMP) has a colour ramp with some colours that are difficult to distinguish on the map. This is so for the two yellow shades in the current map (Coastal Myall Shrubland and Weeping Myall Woodland), the two pale blue shades (Narrow-leaved Ironbark – Grey Box Woodland and Native Quince – Rust Fig Dry Rainforest) and the two pink tones (Forest Red Gum – Rough-barked Apple – River Sheoak Forest (Disturbed) and Spotted Gum – Narrow-leaved Ironbark – Grey Box Woodland).

Recommendation 1

BCD recommends that changes are made to the colour ramp in the vegetation communities map, Figure 3, to make it easier for the reader to identify each vegetation community shown.

2. Inconsistent colours for vegetation communities in Figure 5 are confusing

Figure 9 'RWEA A – E Flora Communities' of the BMP uses different colours to represent the same vegetation communities within the six Remnant Woodland Enhancement Areas (RWEAs).

Recommendation 2

BCD recommends that the same colour scheme from Figure 3 is applied to Figure 9 to allow ready comparison between both figures.

3. A map of threatened species recorded on the Wambo Mine Land will flag areas for different management

Sections 3.6.1 and 3.6.2 of the BMP list threatened flora species and fauna species, that are known or are considered likely to occur on the Wambo Mine lands. However, the report does not include a figure showing the locations of the threatened species. Such a figure would help identify areas of higher biodiversity values that may require different management, as per the *Wambo Coal Threatened Species Management Protocol* given in Appendix L of the BMP.

Recommendation 3

BCD recommends that the revised Biodiversity Management Plan includes a figure showing the location of threatened species recorded on the Wambo Mine land.

4. Species composition and plant structure data add value to Landscape Function Analysis results

Section 3.6.5 of the BMP discusses how Landscape Function Analysis (LFA) is used to measure and monitor rehabilitation success. LFA is an index of surface stability, water infiltration and nutrient cycling but it does not collect or present data on the plant species on a site. Therefore, a positive trend in LFA values may be due to an increase in the cover and abundance of an invasive exotic grass species, or the persistence of annual species, rather than the establishment of perennial species, which may not meet overall rehabilitation objectives. Figure 12 (Floristic and Habitat Monitoring Sites) and Figure 13 (LFA Monitoring

Locations) shows that floristic data is collected near LFA sites near areas of woodland regeneration.

Recommendation 4

BCD recommends that at least two BioMetric plots are established to take a representative sample of areas of riparian rehabilitation, and that floristic data is collected in areas of pasture rehabilitation in order to better understand Landscape Function Analysis results, and to gauge whether rehabilitation goals are likely to be met.

5. Completion Criteria needs to be applied to individual sites rather than an average of sites

Section 5 of the BMP discusses Completion Criteria for rehabilitation areas using averaged values of sites in each plant community type or other management zone. However, using average values can mask problem areas. Including the minimum and maximum values measured in each zone as well as the average value in Table 9 and Table 13 would identify rehabilitation zones that are all performing well, and any zones where there may be some areas that require additional management.

Recommendation 5

BCD recommends that Table 9 and Table 13 include the minimum and maximum values measured in each zone as well as the average value.

6. Background data behind monitoring provides more meaning to monitoring results

Chapter 7 of the BMP describes the biodiversity monitoring program for rehabilitation areas of the Wambo Mine. It includes the collection of data using the BioMetric method. The BioMetric method collects data for ten attributes. The presentation of the background data for the BioMetric method, such as the flora species found and their cover and abundance, enables the BioMetric results to be better understood. This in turn helps identify if rehabilitation issues may be present, and whether rehabilitation outcomes are likely to be met.

Recommendation 6

BCD recommends that all BioMetric field data collected from the rehabilitation areas is provided in the Annual Review.

Subject:

FW: Wambo Coal Mine Revised Biodiversity Management Plan

ATTN – Mr STEVEN COX Senior Team Leader Planning

Dear Mr Cox,

The South Bates Extension Underground Mine is a component of the approved Wambo Coal Mine. The South Bates Extension Underground Mine was approved in December 2017 and involves extraction of coal by longwall mining methods from the Whybrow Seam. The approved South Bates Extension Underground Mine comprises Longwalls 17 to 25.

Wambo Coal Pty Limited (WCPL) is preparing an Extraction Plan for Longwalls 21 to 24 at the South Bates Extension Underground Mine. The Extraction Plan has been prepared in accordance with Condition B7(f), Schedule 2 of Development Consent (DA 305-7-2003) granted for the Wambo Development Project.

Following approval of the United Wambo Joint Venture Project (Modification 16) in August 2019, the Department of Planning, Industry and Environment updated the entirety of the Development Consent (DA 305-7-2003). To avoid administrative complications, WCPL has prepared a new iteration of the Biodiversity Management Plan (Version 0) (BioMP) and undertaken a full review and update. This iteration of the BioMP builds upon the content in, and consultation undertaken for, the previous iteration of the BioMP.

In accordance with Conditions B75 and B7(f), Schedule 2 of DA305-7-2003, WCPL is required to prepare the BioMP in consultation with relevant agencies. Please see below a sharefile link to download the following documents:

- a complete copy of the BioMP (including all appendices); and
- a tracked change version of the BioMP, identifying the updates made in this iteration.

Link to download the revised Biodiversity Management Plan: <u>https://resourcestrategies.sharefile.com/d-s731b5f4e98b453ba</u>

Please provide any comments on the enclosed documentation to the undersigned at your earliest convenience.

Kind regards,

Nicole Dobbins Senior Environmental Advisor Contract Peabody Australia PMB 1, Singleton NSW 2330 Office: +61 (02) 6570 2209 ndobbins@peabodyenergy.com



Subject:

FW: Wambo Coal Mine - Longwalls 21 to 24 Water Management Plan

From: Dobbins, Nicole <NDobbins@peabodyenergy.com>
Sent: Friday, 20 March 2020 3:54 PM
To: NRAR ServiceDesk <nrar.servicedesk@industry.nsw.gov.au>; water.enquiries@dpi.nsw.gov.au; EPA RSD Hunter
Region Mailbox <hunter.region@epa.nsw.gov.au>
Cc: Ellie Randall <ellie.randall@dpi.nsw.gov.au>; 'Natasha Ryan' <Natasha.Ryan@epa.nsw.gov.au>
Subject: Wambo Coal Mine - Longwalls 21 to 24 Water Management Plan

Good afternoon,

The South Bates Extension Underground Mine is a component of the approved Wambo Coal Mine. The South Bates Extension Underground Mine was approved in December 2017 and involves extraction of coal by longwall mining methods from the Whybrow Seam. The approved South Bates Extension Underground Mine comprises Longwalls 17 to 25.

Wambo Coal Pty Limited (WCPL) is preparing an Extraction Plan for Longwalls 21 to 24 at the South Bates Extension Underground Mine. The Extraction Plan has been prepared in accordance with Condition B7(f), Schedule 2 of Development Consent (DA 305-7-2003) granted for the Wambo Development Project.

In accordance with Condition B7(f), Schedule 2 of DA305-7-2003, WCPL is required to prepare a Water Management Plan for the Longwalls 21 to 24 Extraction Plan in consultation with relevant agencies. Please see below a sharefile link to download the following documents:

- a complete copy of the Longwalls 21 to 24 Water Management Plan (including all appendices); and
- a tracked change version of the Longwalls 21 to 24 Water Management Plan, identifying the updates made from the preceding Longwalls 17 to 20 Water Management Plan.

Link to download Longwalls 21 to 24 Water Management Plan: <u>https://aresourcestrategies.sharefile.com/d-s2e4ddc10b90428fa</u>

Please provide any comments on the enclosed documentation to the undersigned at your earliest convenience.

Kind regards,

Nicole Dobbins Senior Environmental Advisor Contract Peabody Australia PMB 1, Singleton NSW 2330 Office: +61 (02) 6570 2209 ndobbins@peabodyenergy.com





11 November 2019

Peter Jaeger Wambo Coal Pty Limited PMB 1 Singleton NSW 2330 Our ref: RR19/249680

By email: pjaeger@peabody.com

Dear Peter

CL 365 (1973), CL 374 (1973), CL 397 (1973), CCL 743 (1973), ML 1402 (1992), ML 1572 (1992), and ML 1594 (1992), Wambo Coal Pty Limited, Approval of Mining Operations Plan

NOTICE OF APPROVAL

Pursuant to Condition 2 of ML1572 and ML1594 and Condition 3 of CL365, CL374, CL397 and CCL743, the Mining Operations Plan (MOP) that was submitted to the Resources Regulator within the Department of Planning, Industry & Environment (Resources Regulator) on 23 October 2020 (Department Reference: RR19/948702) is approved for the period from the date of this approval until 31 December 2020.

It is the responsibility of the Authorisation Holder to ensure that all mining and mining related operations described in this MOP are as approved within the relevant Project Approval or Development Consent and all necessary approvals, consents or permits required under the relevant NSW or Commonwealth regulations have been obtained prior to carrying out the operations.

It is the responsibility of the Authorisation Holder to fulfil their obligations and commitments to the rehabilitation outcomes and performance standards as approved by the relevant consent authority to ensure the rehabilitation outcomes identified are achieved.

ASSESSED DEPOSIT

Approval of this MOP has triggered a review of the assessment of the security deposit required to secure funding for the fulfilment of rehabilitation obligations under **Coal Lease 365** (*Mining Act 1973*), Coal Lease **374** (*Mining Act 1973*), Coal Lease **397** (*Mining Act 1973*), Coal Lease **397** (*Mining Act 1973*), Consolidated Coal Lease **743** (*Mining Act 1973*), Mining Lease **1402** (*Mining Act 1992*), Mining Lease **1572** (*Mining Act 1992*), and Mining Lease **1594** (*Mining Act 1992*).

Notice of the change in the security deposit condition related to this MOP approval will be provided separately.

DEFINITIONS

In this letter, words have the meaning given to those terms in the *Mining Act 1992*, unless otherwise specified below.

Authorisation Holder means the holder of the relevant authorisation(s).

Mining Operations Plan means the project, mining and mining related operations described in the "Wambo Coal Mining Operations Plan Name September 2019 – 31 December 2020 prepared by Wambo Coal Pty Limited, dated 23 September 2020, and submitted 23 October 2019 (RR19/948702).

If you have any questions about this Notice, please contact the Resources Regulator by email: <u>nswresourcesregulator@service-now.com</u>, referencing MAAG0004471 in the subject line.

Yours sincerely,

MONIQUE MEYER Manager Environmental Operations Mining Act Inspectorate Resources Regulator NSW Department of Planning, Industry & Environment Signed under delegation from the Minister for Resources. Signed under delegation from the Secretary of the NSW Department of Planning, Industry & Environment.

WAMBO COAL PTY LIMITED



SOUTH BATES EXTENSION UNDERGROUND MINE

EXTRACTION PLAN LONGWALLS 21 TO 24

ATTACHMENT 3 PROGRAM TO COLLECT BASELINE DATA FOR FUTURE EXTRACTION PLANS



Attachment 3 Program to Collect Baseline Data for Future Extraction Plans

The following underground mines at the Wambo Coal Mine are approved:

- North Wambo Underground Mine (Wambo Seam) (now completed);
- South Bates Underground Mine (Whybrow and Wambo Seams) (now completed);
- South Bates Extension Underground Mine (Whybrow Seam) (current mining area); and
- South Wambo Underground Mine (Woodlands Hill and Arrowfield Seams) (not yet commenced).

The development of the South Bates Extension Underground Mine (Longwalls 17 to 25) was approved in December 2017 via a modification to the Development Consent (DA 305-7-2003 MOD 17).

This Extraction Plan covers Longwalls 21 to 24 at the South Bates Extension Underground Mine.

Future Extraction Plans at the Wambo Coal Mine will include:

- Extraction Plan(s) for the remaining longwalls at the South Bates Extension Underground Mine (Longwall 25); and
- Extraction Plan(s) for the South Wambo Underground Mine.

The monitoring proposed to be undertaken to collect baseline data for future Extraction Plans is summarised in **Table A3-1**. WCPL considers that the current monitoring with the augmentations described below is adequate to collect sufficient baseline data for use in future Extraction Plans.

Table A3-1
Program to Collect Baseline Data for Future Extraction Plans

Aspect of Future Extraction Plan	Proposed Monitoring
Subsidence	Subsidence monitoring undertaken in accordance with the Subsidence Monitoring Program.
	 The subsidence monitoring data collected during extraction of Longwalls 17 to 24 will be used to validate revised single-seam subsidence predictions for future Extraction Plans.
	It is considered that the proposed subsidence monitoring is adequate to collect sufficient subsidence data for use in future Extraction Plans.
Groundwater	 Groundwater monitoring (groundwater level and quality) undertaken in accordance with the GWMP (Figure 12 of the Extraction Plan), including nine additional groundwater monitoring sites (GW27 to GW35) installed along North Wambo Creek.
	• The groundwater monitoring data collected will be used to validate predicted environmental consequences on groundwater resources for future Extraction Plans. If this validation finds environmental consequences have exceeded those predicted, the groundwater monitoring data will be used to provide revised predictions of environmental consequences.
	• The Extraction Plan that covers Longwall 25 will take into account the findings of the Groundwater Dependent Ecosystem Study required under Condition B64, Schedule 2 of the Development Consent and not less than 2 years of monitoring results obtained from GW23, GW24, GW25, GW26, P317 and UG139.
	The Groundwater Management Plan will adequately capture and incorporate the above commitments.
Surface Water	• Surface water monitoring (flow, quality and bed and bank stability) undertaken in accordance with the SWMP (Figure 12 of the Extraction Plan) along North Wambo Creek, Wambo Creek and Stony Creek, including six additional subsidence and diversion monitoring points to be implemented along North Wambo Creek.
	• The surface water monitoring data collected will be used to validate predicted environmental consequences on surface water resources for future Extraction Plans. If this validation finds environmental consequences have exceeded those predicted, the surface water monitoring data will be used to provide revised predictions of environmental consequences.
	It is considered that the proposed surface water monitoring is adequate to collect sufficient baseline surface water data for use in future Extraction Plans.
	The Surface Water Management Plan in preparation will adequately capture and incorporate the above commitments.

EP	LW21-24	Rev D	February 2022	Page A3-2

Aspect of Future Extraction Plan	Proposed Monitoring
Land	Monitoring of impacts to land in general in accordance with the Longwalls 21 to 24 Land Management Plan, including high resolution photographic recording of cliffs.
	The monitoring conducted in accordance with the Longwalls 21 to 24 Land Management Plan will be used in the review of observed subsidence impacts for future Extraction Plans.
Biodiversity	Monitoring of biodiversity in accordance with the Biodiversity Management Plan (Figure 13 of the Extraction Plan), including:
	 annual vegetation monitoring in the Remnant Woodland Enhancement Program areas;
	 annual riparian monitoring (including transects along the North Wambo Creek Diversion, North Wambo Creek, Wambo Creek and Stony Creek); and
	 annual bird surveys including specific surveys for Swift Parrot and Regent Honeyeater.
	Biodiversity monitoring data collected will be used to validate predicted environmental consequences on biodiversity for future Extraction Plans. If this validation finds environmental consequences have exceeded those predicted, the monitoring data would be used to provide revised predictions of environmental consequences.
Aboriginal Heritage	Maintenance of an Aboriginal heritage sites database.
Non-Aboriginal Heritage	• In accordance with Condition 62A, Schedule 4 of the Development Consent (now removed from the Development Consent as it has been addressed), an Archival Recording has been completed of the Whynot Homestead and outbuildings.
	• Structural assessment of the Whynot Homestead will be undertaken post-mining to assess if demolition is required.
	 Monitoring data associated with subsidence near the Wambo Homestead Complex has been collected in accordance with previous Extraction Plans. This monitoring data would be used to predict impacts to the Wambo Homestead Complex for future Extraction Plans.

Table A3-1 (Continued)Program to Collect Baseline Data for Future Extraction Plans

Note: GWMP refers to the Wambo Coal Pty Limited Groundwater Monitoring Program. SWMP refers to the Wambo Coal Pty Limited Surface Water Monitoring Program.

EP LW21-24 Rev D February 2022 Page A3-3		

WAMBO COAL PTY LIMITED



SOUTH BATES EXTENSION UNDERGROUND MINE

EXTRACTION PLAN LONGWALLS 21 TO 24

ATTACHMENT 4 KEY CONTACT REGISTER



Attachment 4 Key Contact Register

Contact Details to be Reviewed Annually by the Environment and Community Manager

Table A4-1 Emergency Contacts

Organisation	Phone Number
Emergency Services (Police, Fire, Ambulance)	000
Environment Protection Authority	131 555
State Emergency Services	132 500
SafeWork NSW	13 10 50
Subsidence Advisory NSW (24 Hour Emergency Hotline)	1800 248 083
Singleton Shire Council	(02) 6578 7290

Table A4-2 Internal WCPL Contact Details

Position	Contact Name	Phone Number
Manager: Environment and Community	Peter Jaeger	(02) 6570 2206
Community Hotline	-	(02) 6570 2245
Control Room (24 hours)	-	(02) 6570 2240
Manager: Health Safety and Training	Victoria Hellyer	(02) 6570 2309
General Manager	Jim Middleton	(02) 6570 2330
Technical Services Superintendent	Timothy Chisolm	
Mining Engineering Manager (Underground Mine Manager)	Peter Jandzio	

EP LW21-24	Rev D	February 2022	Page A4-1
			1 4.90 / 11 1

Table A4-3
Stakeholder Contact Details

Organisation	Name/Position	Contact Phone Number/Email	Postal Address
NSW Department of Planning, Industry and Environment	Clay Preshaw, Executive Director, Energy and Resources Assessments	Lodge via Planning Portal	GPO Box 39 Sydney NSW 2001
NSW Mining, Exploration and Geosciences	-	minres.environment@planning.nsw.gov.au	PO Box 344 Hunter Region MC NSW 2310
NSW Resources Regulator	-	nswresourcesregulator@service-now.com 1300 814 609	PO Box 344 Hunter Region MC NSW 2310
Subsidence Advisory NSW	Newcastle District Office	subsidenceadvisory@customerservice.nsw.gov.au District Office – (02) 4908 4300	PO Box 488G Newcastle NSW 2300
NSW Natural Resources Access Regulator	-	nrar.enquiries@nrar.nsw.gov.au 1800 633 362	Locked Bag 5022 Parramatta 2124
Biodiversity and Conservation Division (BCD)	-	info@environment.nsw.gov.au 1300 361 967	Locked Bag 5022 Parramatta 2124
Environment Protection Authority	Hunter Region	hunter.region@epa.nsw.gov.au	PO Box 488G Newcastle NSW 2300
Heritage NSW, Department of Premier and Cabinet	Hunter Region	heritagemailbox@environment.nsw.gov.au	Locked Bag 5020 Parramatta 2124
Singleton Shire Council	-	<u>council@singleton.nsw.gov.au</u> (02) 6578 7290	PO Box 314 Singleton NSW 2330

EP I W/21-24	Rev D	February 2022	Page A4-2
	THE P		
