WAMBO COAL PTY LIMITED



SOUTH BATES EXTENSION UNDERGROUND MINE

EXTRACTION PLAN
LONGWALLS 21 TO 24

REPORT 4
SUBSIDENCE RISK ASSESSMENT





For Peabody Energy – Wambo Coal Pty Ltd (WCPL)

Wambo U/G South Bates Extension – Longwalls 21-24 – Extraction Plan Risk Assessment Report

Report Title: South Bates Extension – Longwalls 21-24

Extraction Plan Risk Assessment Report

Client: Peabody Energy, Wambo Coal Operations

Client Contact: Peter Jaeger, Manager Environment and

Community

By: Peter Standish, Principal Consultant

Team Session: Team session -4/2/2020

Job: RM19042

Revision: V1

Date: 25th February, 2020



DOCUMENT DISTRIBUTION AND CONTROL

Ref No.	RM19042
Title	South Bates Extension – Longwalls 21-24 Extraction Plan Risk Assessment Report
General Description	This report summarises the results and recommends follow up actions from the study conducted into the planned Longwall extraction program at WCPL. It reviews the various aspects and impacts of the potential effects related to the works on the subject area.
Key Supporting Documentation	AS/NZS ISO 31000: 2009 Risk Management – Principles and Guidelines. MDG1010 – Minerals Industry Safety and Health Risk Management Guideline. STANDISH, Peter – South Bates Extension Underground Mine – Longwalls 17 to 20 Subsidence Risk Assessment Report. 1/2/2018 Ref ORMJ1801 NSW Government Dept of Trade & Investment – EDG17 Guideline for Applications for Subsidence Management Approvals. Dec 2003

Versions

Rev	Date	Description	Created By	Checked
Α	12/2/20	Draft report for Internal Review	P Standish	S Ducat
0	13/2/20	Praft report for Resource Strategies review P Standish		M Copeland
1	25/2/20	Draft report for team review P Standish		M Copeland
2	25/05/20	Revised report with updated action status for distribution P Standis		

Distribution List of Latest Version

No	User	Position	
1	Wambo Coal Operations (WCPL)	Peter Jaeger and Nicole Dobbins	
2	Resource Strategies	Matthew Copeland	
3	Risk Mentor	Records	



TABLE OF CONTENTS

1	EXE	CUTIVE SUMMARY	5
	1.1	Action Plan	6
2		INITIONS	
3	INTF	RODUCTION	10
	3.1	Objectives and Deliverables	
	3.2	Client	
	3.3	Scope	10
	3.4	External Facilitation	11
	3.5	The Team	
4	EST.	ABLISH THE CONTEXT	12
	4.1	Project Context	12
	4.1	Risk Management and Organisational Context	
	4.2	Key Assumptions	16
5	MET	THOD	17
	5.1	Key Steps	
6	IDEN	NTIFYING HAZARDS AND ISSUES	18
	6.1	Background Analysis of Documents	18
	6.2	Brain Writing	18
	6.3	Modified HAZOP	18
	6.4	Statute and Guideline Cross Map	18
7		ALYSE RISK	
8	ASS	SESS RISK	
	8.1	Risk Acceptability and Risk Criteria	
	8.2	Risk Ranking	
9	TRE	AT RISKS	
	9.1	Risk Treatment Plan	
10		NITOR AND REVIEW	
	10.1	Nominated Coordinator	22
	10.2	Implementation Review Plan	22
	10.3	Communication and Consultation	23
	10.4	Concluding Remarks	23
11		ERENCES	
12		PENDICES	
	12.1	Risk Treatment Plan	26
	12.2	About Your Report	45

Longwalls 21-24 Extraction Plan Risk Assessment Report



List of Tables

Table 1 – Action Plan	6
Table 2 – Definition of Terms	8
Table 3 – Team Members	
Table 4 – Performance Measures	
Table 5 – Risk Treatment Plan	
List of Figures	
Figure 1 – Wambo Mine Collective General Arrangement	14
Figure 2 – Aerial Photograph of Longwalls 21 to 24	
Figure 3 – Risk Criteria "ALARP"	
Figure 4 – Risk Assessment Matrix	



1 EXECUTIVE SUMMARY

Wambo Coal Mine is an open cut and underground coal mining operation located approximately 15 kilometres (km) west of Singleton, near the village of Warkworth, New South Wales (NSW). The Wambo Coal Mine is owned and operated by Wambo Coal Pty Limited (WCPL), a subsidiary of Peabody Energy Australia Pty Limited. The South Bates Extension Underground Mine is a component of the approved Wambo Coal Mine and comprises extraction of Longwalls 17 to 25 in the Whybrow Seam. Longwall extraction in the Whybrow Seam commenced in 2018.

An Extraction Plan for Longwalls 17 to 20 at the South Bates Underground Mine was approved by the Department of Planning and Environment on 4^{th} September 2018 for Longwall 17 only, with an amended extraction plan approved on the 4^{th} of June 2019 covering Longwalls 18 to 20.

This Risk Assessment has been prepared to support an Extraction Plan for Longwalls 21 to 24 in the Whybrow Seam.

This work follows on from earlier team based risk assessments. The earlier team based risk assessments have highlighted:

- Groundwater issues such as failure of the monitoring program to detect and respond to an impact on the groundwater system;
- Surface water with issues related to the North Wambo Creek diversion and the open cut void;
- Flora and fauna with potential undermining of Remnant Woodland Enhancement Program (RWEP) areas;
- Land impacts due to subsidence of major or minor cliff lines;
- Public safety with potential for step cracking due to subsidence impacts on access tracks;
- Subsidence effects appear to be consistent with predictions made by Mine Subsidence Engineering Consultants (MSEC);
- Experience of subsidence impacts as a result of Longwalls 17 to 20 indicates that the likelihood of some risks may not be as high as previously anticipated; and
- The shortening of the commencing ends of some longwalls since the previous risk assessment workshop results in reduced risks associated with some surface features in the vicinity of these longwalls.

All identified risks have a Risk Treatment Plan (Appendices). These risks have been assessed by the team to be as low as reasonably practicable (ALARP) or tolerable after the effective implementation of the identified controls and actions.

Recommendations made by the team in the risk assessment workshops are included in Table 1 below. The team understood that WCPL will track and review these actions – updating this Risk Assessment Report as required, and confirm the adequacy of the identified controls.

With the application of the identified controls, the team consensus was that subsidence related impacts over Longwalls 21 to 24 could be managed at a tolerable level of risk.



1.1 Action Plan

Table 1 - Action Plan

ID	Process/Issue/Activity	Action	Responsible	Next Due
SBRA17	North Wambo Creek damaged by subsidence (surface cracking directly above Longwall 23 and 24) resulting in inflow to workings and delay to operations.	Confirm if there is a TARP for crack remediation in place.	WCPL Technical Services Manager	Complete
SBRA17	North Wambo Creek damaged by subsidence (surface cracking directly above Longwall 23 and 24) resulting in inflow to workings and delay to operations.	Confirm alignment of ranking of Inrush potential from North Wambo Creek.	WCPL Technical Services Manager	Complete
SBRA38	Boundary faults and Redmanvale fault result in differences between modelled and observed groundwater drawdown (possibly conservative at a distance, but inaccurate locally).	Provide 3D model to SLR.	WCPL Environment and Community Manager	Complete
SBRA48	Potential impacts on scarred tree (located inside the mining area).	Confirm Aboriginal Heritage Impact Permit in place.	WCPL Environment and Community Manager	Complete
SBRA51	Impacts on vegetation and Groundwater Dependent Ecosystems (GDE) (tying in with SB072).	Note - review the potential impacts on trees on the peripheral/sides of the North Wambo Creek (water in weathered Permian - will become unsaturated with subsidence fracturing).	WCPL Environment and Community Manager	Complete
SBRA52	Impacts on trees (that access weathered Permian water sources).	Add logging of impacts on trees to visual inspection requirements during longwall operations/subsidence. Consider trigger points on/for bores in the area.	WCPL Environment and Community Manager	Complete
SBRA53	Impacts on diversion arising from changes in bed-flow impact (similar to a weir effect - that takes up the bed-flow transport - leading to erosion in downstream areas).	Confirm impacts on diversion are included in surface water modelling and management plans.	WCPL Environment and Community Manager	Complete
SBRA56	Potential for cracking enlargement in dispersive subsoils (where there is surface slopes).	Confirm impacts from crack enlargement in dispersive soils are included in surface water modelling and management plans.	WCPL Environment and Community Manager	Complete



ID	Process/Issue/Activity	Action	Responsible	Next Due
SBRA59	Impact on ventilation shaft MG21.	Consider including this issue (shaft and powerline) in subsidence assessment report.	WCPL Technical Services Manager	Complete
IS027	Potential for a change in the location of North Wambo Creek - due to a change in surface topography over LW 24.	Review groundwater predictions - may increase impacts. Investigate the likelihood of the creek line change - and potential to excavate the creek line to maintain current channels. Detailed study required.	WCPL Environment and Community Manager	Complete



2 **DEFINITIONS**

The following table provides guidance on terms used throughout this report.

Table 2 – Definition of Terms

Term	Explanation
ALARP	"As Low As Reasonably Practicable". The level of risk between tolerable and intolerable levels that can be achieved without disproportionate expenditure in relation to the benefit gained.
Aspect	A classification of risk normally applied to environmental matters. "Aspects" are best thought of as mechanisms of harm – or causes of loss. Typical aspects are: surface water contamination or loss; land changes; or fauna/flora changes. Each of these aspects produces a subsequent environmental "impact".
Causal Pathway	A term used to describe the "flow" of events beginning from a root cause and leading to an unwanted outcome. The flow is typically causes prevented from becoming incidents by preventative controls and incidents reduced in severity by mitigating controls which lead to different severity outcomes. A causal pathway is a cause <i>to</i> failed preventative controls <i>to</i> incident <i>to</i> successful mitigating controls <i>to</i> outcome.
GWMP	Abbreviation – Groundwater Monitoring Program – a document defining an approach to monitoring groundwater conditions and potential changes due to potential subsidence impacts.
Hazard	A thing or a situation with potential to cause loss.
HAZOP	Method of analysing mining operations, plant or processes to identify potential causes of incidents and prompt for required controls. Guidance on the method is available in AS/IEC 61882-2003 Hazard and operability studies (HAZOP).
Impact	A result of risk normally used when considering environmental matters. Impacts are the end result of the realisation of an "aspect". For example – surface water changes have an impact that includes loss of habitat for water dwelling fauna and flora.
Incident	A step in the causal pathway which describes the point at which control of pathway is lost. System required preventative controls have failed or been circumvented when an incident occurs. An incident is NOT a risk as it should not be described as a consequence.
Inspection	A regular check of workplace equipment, working environment and practices, to identify hazards and deficiencies.
Instrument	Term used to describe either statute, standards, policies or other legal or corporate document which imposes obligations on the site and the personnel filling roles in the organisation.
Issue	Is used in the document to describe any point raised by the team or in the risk review process generally. An issue can be any of cause, hazard, incident, control, outcome (risk), requirement, background information or general point related to the subject area.
LMP	Abbreviation – Land Management Plan – A document outlining the management of potential environmental consequences due to potential subsidence impacts within the Project area and surrounds.
LW	Abbreviation – Longwall – the key method of secondary extraction considered.
Personnel	Includes all people working in and around the site (e.g. all contractors, subcontractors, visitors, consultants, project managers, etc.).



Term	Explanation
Practicable	The extent to which actions are technically feasible, in view of cost, current knowledge and best practices in existence and under operating circumstances of the time.
Residual Risk	The risk associated with an unwanted event <i>after</i> the existing control measures are considered.
Review	An examination of the effectiveness, suitability and efficiency of a system and its components.
Risk	The combination of the potential consequences arising from a specified hazard together with the likelihood of the hazard resulting in an unwanted event.
Risk Management	The systematic application of management policies, procedures and practices to the tasks of identifying, analysing, assessing, treating and monitoring risk.
SBX	Abbreviation – South Bates Extension Underground Mine.
RWEP	Abbreviation – Remnant Woodland Enhancement Program. Areas being managed by WCPL to help to conserve regional biodiversity, whilst enhancing the habitat available to flora and fauna.
SGWRP	Abbreviation – Surface and Groundwater Response Plan.
SWMP	Abbreviation – Surface Water Monitoring Program.
WCPL	Abbreviation – Wambo Coal Pty Limited.
WMP	Abbreviation – Water Management Plan.



3 Introduction

3.1 Objectives and Deliverables

The primary objectives of this risk assessment were to:

- Use the risk assessment to identify items to be addressed in the Extraction Plan (and related plans);
- Use the risk assessment as input into the preparation of the Extraction Plan for Longwalls 21 to 24 at the South Bates Extension Underground Mine;
- Develop parameters for inclusion in other management plans;
- Involve a cross section of WCPL, subject matter experts, decision makers and key stakeholders in the issue (hazard) identification process;
- Prioritise identified issues;
- Determine the criticality of controls;
- Identify recommended actions for follow up; and
- Document the process and the results.

3.2 Client

The client for the risk assessment is the WCPL Environment and Community Manager.

3.3 Scope

On the 3rd of February 2020, a team consisting of WCPL technical and environmental staff and specialist consultants participated in a facilitated risk assessment workshop on the extraction related issues at the site. The goals for the workshop were:

Aim

- To review the risk assessment previously completed for Longwalls 17-20 of the South Bates
 Extension Underground Mine, with an emphasis on identifying those subsidence impacts with high-risk levels and/or potentially severe consequences.
- To confirm that adequate risk treatment measures are applied such that the residual risk ranking is tolerable.
- To rigorously identify and address all risks that are relevant to the South Bates Extension Underground Mine.

Proponent

• Wambo Coal Pty Limited (WCPL), a subsidiary of Peabody Energy Australia Pty Limited.

Mandate

• The team is to focus on the identification of key subsidence issues to be addressed in the Extraction Plan for Longwalls 21 to 24.

The risk assessment workshop included:

- Establishing the context including review of supporting information and objectives;
- Identifying risks via a number of risk management techniques, including:
 - Brain writing;
 - Modified hazard and operability analysis; and
 - Gap analysis against the subsidence impact performance measures in the Development Consent (DA 305-7-2003) and the features that may be affected by underground coal mining listed in



Appendix B of EDG17 – Guideline for Applications for Subsidence Management Approvals (Department of Mineral Resources, 2003)¹;

- Analysis of identified risks and nomination of key potential environmental issues; and
- Ranking of the risks, including consideration of identified preventative and mitigation measures.

3.4 External Facilitation

The team sessions were facilitated by Dr Peter Standish of Risk Mentor – a company specialising in risk assessment and risk management processes.

3.5 The Team

The team met on 3rd February 2020 at the WCPL site, near Singleton, NSW. A team-based approach was utilised in order to incorporate an appropriate mix of skills and experience to identify the potential loss scenarios/issues relating to Longwalls 21 to 24. Details of the team members and their relevant qualifications and experience are shown in Table 3.

Table 3 – Team Members

Name	Role / Affiliation	Qualifications and Experience
Peter Jaeger	Manager Environment and Community, Acting Manager Health Safety and Training – WCPL	B Env Sc, Grad Cert Agri Business, over 10 years in energy sector.
Nicole Dobbins	Senior Environmental Adviser – WCPL	B Sc (Environment Biology) and over 17 years experience in environmental management and project approvals in the resource industry.
Peter Janzio	Planning & Gas Drainage Superintendent – WCPL	Formal qualifications and over 13 years industrial experience.
Claire Stephenson	Principal Hydrogeologist – SLR Consulting	B Sc (Geology), B Forestry over 13 years hydrogeological experience - covering monitoring and design.
Peter DeBono	Subsidence Engineer – MSEC	B Eng (Civil), 13 years experience as a subsidence engineer.
Rohan Lucas	Surface Water Specialist – Alluvium	Formal qualifications and over 15 years research and design.
Matthew Copeland	Environmental Project Manager – Resource Strategies	BE (Civil and Geotechnical); 5 years experience environmental management and project approvals in resource industry.
Peter Standish	Facilitator / Risk Mentor	Formal mining qualifications (PhD, B.Eng), statutory manager qualifications and over 30 years industrial experience. Facilitator for over 20 environmental risk analyses.

Team member "goals" were gathered at the start of the process and were used to confirm that initial expectations of the team session were met – with the team members reflecting on these goals towards the end of the session. No additional points were raised during the goal review process.

-

¹ It is noted that although this Guideline no longer applies, it still provides a list of features that aid in hazard identification.



4 ESTABLISH THE CONTEXT

4.1 Project Context

Wambo Coal Mine is an open cut and underground coal mining operation located approximately 15 km west of Singleton, near the village of Warkworth, NSW. The Wambo Coal Mine is owned and operated by WCPL, a subsidiary of Peabody Energy Australia Pty Limited.

A range of open cut and underground mine operations have been conducted at the Wambo Coal Mine since mining operations commenced in 1969. Mining under the Development Consent (DA 305-7-2003) commenced in 2004 and currently both open cut and underground operations are conducted.

The SBX Underground Mine is a component of the approved Wambo Coal Mine, located north-west of the South Bates Underground Mine (see **Figure 1**). The SBX Underground Mine is approved for extraction in the Whybrow Seam (Longwalls 17 to 25).

At the time of the February 2020 workshop, extraction of Longwall 18 had been completed, and extraction in Longwall 19 was ongoing. Extraction from Longwalls 21 to 24 is anticipated to commence in late 2020.

This risk assessment report has been prepared to support an updated Extraction Plan for Longwalls 21 to 24 in the Whybrow Seam at the SBX Underground Mine.

More information on the mine and its operation can be found on the company's website: www.peabodyenergy.com.au.

4.1 Risk Management and Organisational Context

The Development Consent (DA 305-7-2003) outlines a range of performance measures regarding the potential consequences of subsidence risks posed by mining. These subsidence impact performance measures are shown in Table 3.

Table 4 - Performance Measures

	Table 4 – Ferrormance Measures
Feature	Subsidence Impact Performance Measure
Wollombi Brook	Negligible subsidence impacts and environmental consequences.
	Release of water from the site only in accordance with EPL requirements.
Low level cliffs within the	Minor environmental consequences (that is occasional rockfalls,
South Bates Extension Area	displacement or dislodgement of boulders or slabs, or fracturing that in total do not impact more than 5% of the total face area of such features).
Wollemi National Park	Negligible subsidence impacts and environmental consequences.
Warkworth Sands Woodland Community	Minor cracking and ponding of the land surface or other subsidence impacts.
Community	Negligible environmental consequences.
White Box, Yellow Box, Blakely's Red Gum,	Minor cracking and ponding of the land surface or other subsidence impacts.
Woodland/Grassy White Box Woodland Community	Negligible environmental consequences.
Central Hunter Valley Eucalypt Forest and	Minor cracking and ponding of the land surface or other subsidence impacts.
Woodland Ecological Community	Negligible environmental consequences.
Conservation Area (including the proposed Wambo offset area under SSD 7142)	Negligible reduction to previously identified biodiversity credits.



Feature	Subsidence Impact Performance Measure
Wambo Homestead Complex	Negligible impact on heritage values, unless approval has been granted by the Heritage Branch and/or the Minister.
All built features (including public infrastructure and all structure on privatelyowned land)	Always safe. Serviceability should be maintained wherever practicable. Loss of serviceability must be fully compensated. Damage must be fully repairable, and must be fully repaired or else replaced or fully compensated.
Public Safety	Negligible additional risk.



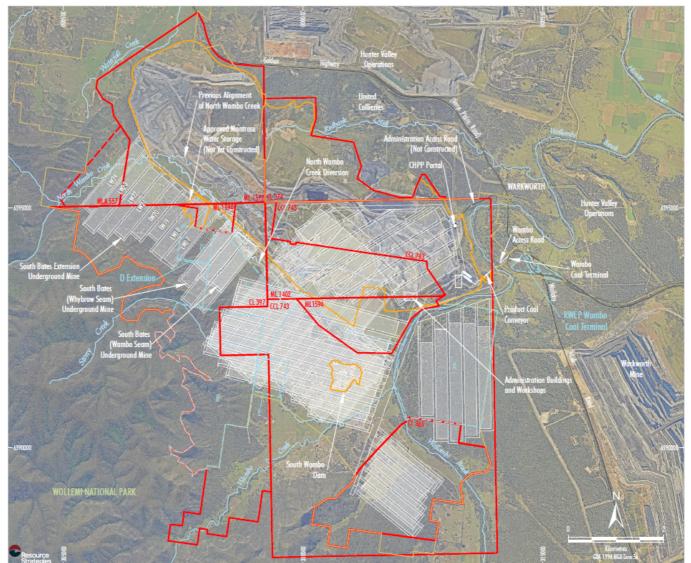


Figure 1 – Wambo Mine Collective General Arrangement



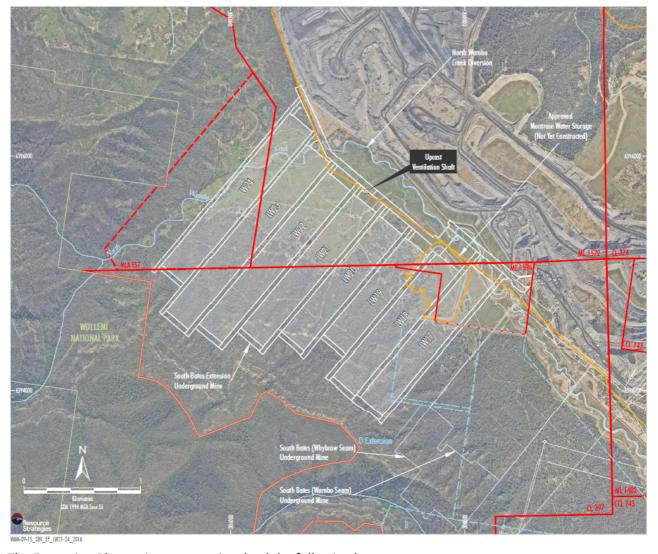


Figure 2 - Aerial Photograph of Longwalls 21 to 24

The Extraction Plan review process involved the following key steps:

- 1. Earlier studies from 2014 to 2019;
- 2. Latest extraction plan approved for Longwalls 17 to 20 approved in September 2018; and
- 3. Prepare Extraction Plan for Longwalls 21 to 24 for lodgement in the second quarter of calendar year 2020.

The assessment of risks has also referred to:

- Relevant criteria defined by statutory requirements;
- Community consultation findings;
- Requirements by local and state government agencies with responsibilities in the area;
- Structural tolerances of man-made surface structures;
- Operational licenses of public utilities which may be affected by subsidence in the proposed mining area;
- Relevant guidelines published by the NSW Government;
- Previous observations/information collected in the area; and
- Other relevant information made available to the team.



4.2 Key Assumptions

The identification of key assumptions is a critical part of the risk assessment process – forming the basis for many engineering/project decisions. It is important that these assumptions are validated and reviewed as part of the risk management process. Key assumptions applied during the risk assessment process were:

- The risk assessment relates to the extraction of Longwalls 21 to 24 inclusive in the Whybrow Seam only;
- All commitments made in approval documentation (e.g. the Wambo Development Project Environmental Impact Statement and South Bates Extension Modification Environmental Assessment) or controls currently allocated to a work stream were taken to be "planned controls"; and
- Risk ranking was undertaken on the basis of consequences being in excess of approved levels and in consideration of remediation.



5 METHOD

5.1 Key Steps

The key steps in the risk assessment process were:

- 1. Background analysis on the subsidence issues and experiences of underground mining at the Wambo Coal Mine;
- 2. Facilitation of a scoping session (developed by Resource Strategies and communicated to Risk Mentor) with decision making personnel to discuss scope material, and to confirm the risk analysis process and key outcomes sought;
- 3. Facilitation of a team-based analysis to evaluate and treat risks, comprising:
 - a. an open discussion with the team on "what do we want to achieve" in relation to the analysis;
 - b. presentation by subject matter experts on the project and the status of detailed studies;
 - c. review of earlier relevant Risk Assessment studies (for Longwalls 17 to 20);
 - d. brain writing process to identify general issues related to the extraction of Longwalls 21 to 24;
 - e. modified HAZOP reviewing an aerial photo view of the mine to identify potential surface features which could contribute to/be affected by subsidence;
 - f. cross mapping to the applicable subsidence impact performance measures in the Development Consent (DA 305-7-2003) and surface and sub-surface features that may be affected by underground coal mining in Appendix B of EDG17 to confirm all items have been addressed;
 - g. risk ranking of the outcomes shown in the confirmed risk and control chart;
 - h. identification of planned (existing) and additional controls to mitigate risk levels to a tolerable state; and
 - i. generation of an action plan to complete the identified additional controls;
- 4. Complete draft report to AS/NZS ISO 31000: 2018 standard for review by personnel; and
- 5. Finalise the report and issue as a controlled copy for ongoing use.



6 IDENTIFYING HAZARDS AND ISSUES

6.1 Background Analysis of Documents

The various documents listed in the References section were reviewed to determine the nature of specific threats and controls identified for the operation.

6.2 Brain Writing

Brain writing is a technique based on the work of de Bono (who built on the work of Alex Faickney Osborne) and is intended to promote creative thought amongst a group of people. As applied by Risk Mentor, the process involves:

- 1. Quiet reflection where individuals write their thoughts on the subject onto paper or card(s);
- 2. Group discussion with each person in the team taking a turn to read out one of their issues and then refinement of each issue based on input from other team members who had similar items on their list; and
- 3. Key word association (where relevant) to identify additional issues for the register based on connection with the subject.

6.3 Modified HAZOP

An aerial photograph of the mine was used to identify potential subsidence impacts – with key word prompts connected with the various aspects of potential harm. The output from this process was added to the over-arching risk register from the team session (shown in Table 5).

6.4 Statute and Guideline Cross Map

The main guidance information considered comprised:

- Subsidence impact performance measures in the Development Consent (DA 305-7-2003); and
- Surface and sub-surface features that may be affected by underground coal mining listed in Appendix B of EDG17 Guideline for Applications for Subsidence Management Approvals².

These documents provided a range of points which were considered by the team and used to generate additional issues (hazards or controls) for consideration.

² It is noted that although this Guideline no longer applies, however, it still provides a list of features that aid in hazard identification.



7 ANALYSE RISK

Analysis of identified issues requires the stakeholders to determine the risk that the identified threat poses to the organisation or the importance of the potential control. Risk is the product of the consequence and the likelihood of the event occurring with and without controls in place.

Risk analysis involves determining the consequences or impact of a potential event occurring in combination with the likelihood of that event occurring. The result is a "level of risk" defined by the following.

Level of Risk = Consequence x Likelihood

The elements of risk level determination are as follows:

- 1. Consider the causal pathway the balance between the intensity and frequency of the cause(s) and the preventative controls in place to prevent them from becoming incidents;
- 2. Identify existing mitigating control strategies and tactics that act to minimise negative outcomes from an incident;
- 3. Determine the consequences of the outcome reached by the causal pathway with a negative impact or an opportunity. Where appropriate, the causal pathway considered should identify the dimension upon which is impacted (e.g. outcome is related to harming people, natural environment, property, process continuity, etc.);
- 4. Determine the likelihood of the outcome being reached giving balance to the cause, preventative and mitigating controls for a negative consequence or positive opportunity occurring. Likelihood is defined as the product of the probability of the event occurring and the overall exposure to the event;
- 5. Estimate the level of risk of an outcome by combining the consequence and likelihood rankings using the risk matrix; and
- 6. Identify and consider any uncertainties in the estimates, validate these where appropriate.

This technique was applied to reach the risk scores shown in Table 5 later in this report. Note that in some instances the risk levels were not scored – which flows from guidance including:

- Uncertainty if the causal pathway cannot be clearly described any estimation of risk levels would be misleading, and the matter should be referred as an action to the Client to more clearly determine the level of risk;
- Being Control Related where an issue such as failing to follow a procedure or a detection system
 not functioning are identified. In this case it is impossible to generate a meaningful risk score, as it
 requires the combination of the probability of the control failing AND the causal pathway being
 "traversed" at the same instant in time which is not assessable; and
- Being Undefined where a causal pathway has no clear outcome and so no meaningful risk score can be assigned.



8 Assess Risk

8.1 Risk Acceptability and Risk Criteria

The 'tolerability' of a risk is the willingness to live with a risk to secure benefits, on the understanding that the risk is being properly controlled (HB 203:2006 – *Environmental Risk Management – Principles and Process*). Legislation and good practice is targeted to reduce risk to "As Low as Reasonably Practicable" (ALARP). ALARP is often interchanged with "As Low as Reasonably Achievable" (ALARA).

The purpose of risk criteria is to allow the organisation to clearly define unacceptable levels of risk, or conversely the level of risk which is acceptable or tolerable. In essence the risk criterion enables the organisation to prioritise actions proposed to control the risk during the risk assessment – leading to the development of the Risk Treatment Plan (Appendices).

The ALARP principle, as represented in the diagram below, was developed to assist in the definition of the acceptability of risk and to demonstrate that an organisation has done all that is considered to be practical in reducing the level of exposure to a risk. More often this is done qualitatively rather than as a quantitative probability as shown on the right-hand side of the diagram presented in Figure 3. A risk may be tolerable in the ALARP zone if the cost of removing the risk is disproportionate to the benefits gained.

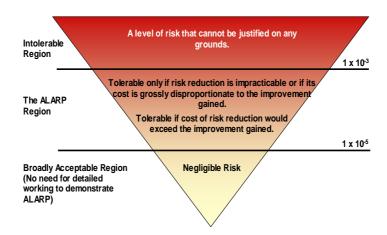


Figure 3 – Risk Criteria "ALARP"

8.2 Risk Ranking

The risk ranking likelihood, consequences and risk matrix considered by the team during the ranking process are outlined in the Appendices. The Risk Treatment Plan given in the Appendices shows the risk ranking results. The teams took into account cumulative impacts throughout all loss scenarios.



Figure 4 – Risk Assessment Matrix

					Conse	quence		
Likelihood	Likelihood description	Probability	Low (1)	Minor (2)	Moderate (5)	Significant (10)	Major (25)	Catastrophic (50)
5 - Very Likely	Likely to occur repeatedly – Expected in the work team	10% - 100%	5	10	25	50	125	250
4 - Likely	Probably will occur several times - Expected at this location	1% - 10%	4	8	20	40	100	200
3 - Possible	Could occur intermittently - Expected within Peabody	0.1% - 1%	3	6	15	30	75	150
2 - Unlikely	Could occur but hardly ever - Expected within the mining industry	0.01% - 0.1%	2	4	10	20	50	100
1 - Rare	Improbable or unrealistic - Not expected in the mining industry but seen in other industries	< 0.01%	1	2	5	10	25	50

			Consequence descriptions										
	Consequence Cat	tegory	Low	Minor	Moderate	Significant	Major	Catastrophic					
Han	rm to People	Р	Near miss, near hit, no medical treatment, report only (RO)	Slightly injured, first aid treatment (FAI)	disabling reversible impairment, restricted work	Serious bodily injury or disabling irreversible impairment, permanent partial disability (PPD)	Single fatality incident. Total and permanent disability (TPD). Major irreversible health effects	Multiple fatality incident. Major injury / disease among multiple employees					
Env	vironmental	E	Negligible or reversible environmental impact Nil to minor remediation (typically a shift) No breach of regulations or requirement to report to regulators	Minor reversible environmental impact, minor remediation (typically < 5 days) Non-compliances and breaches of regulation that may result in a citation (NOV) May require reporting to the regulators	and/or off-site impact causing short term effect. Moderate remediation required (typically a month) Non-compliances and breaches of regulation that may result in prosecution or citation or punitive fine. Requirement or obligation to report to the regulators	term environmental harm Significant remediation required (typically less than 12 months) Significant legal issues, non-compliances and	A major incident resulting in regional environmental impact causing long term environmental harm Major long term environmental harm remediation required (greater than 12 months) Major litigation or prosecution resulting in long term interruption to operations or loss of licence at a site	incident resulting in catastrophic widespread regional environmental harm causing disastrous effect Major long term remediation required (over multiple years) Major litigation or prosecution , Loss of License to operate at Multiple sites					
Finan NPV)	nce (higher of cost or	F	<\$10,000	\$10,000 - \$100,000	\$100,000 - \$1 mil	\$1 mil - \$20 mil	\$ 20 mil-\$100 mil	>\$100 mil					
lmp	pact on reputation	R	Minor impact, no public concern; Market cap impact < \$20 M (< \$0.07 per share)	Local media or public concern; Market cap impact \$20 M - \$30 M (\$0.07 - \$0.12 per share)	concern. Local criticism; Market cap impact \$30 M -	National adverse media or public criticism; Market cap impact \$100 M - \$250 M (\$0.40 - \$1.00 per share)	International adverse media or public criticism. International public concern; Market cap impact \$250 M - \$500 M (\$1.00 - \$1.85 per share)	Significant international public or media criticism or condemnation; Market cap impact > \$500 M (> \$1.85 per share)					
	w / Compliance / gulatory		Minor, one-off violations of law, regulation, permit or policy; minimal fines, penalties or costs	Recurring or systemic minor violations of law, regulation, permit or policy	regulation, permit or policy with moderate fines or penalties, Moderate		Material Litigation. Serious investigation by SEC, DOJ or foreign equivalent. Code of Conduct violations	Criminal investigation or proceedings involving officers or directors. Litigation with allegations of executive fraud or misappropriation					
Stra	rategic risk	SR	Event does not have a meaningful impact to Strategic Outlook	Event does not have meaningful impact to Strategic Outlook, but may require further monitoring	mine		Event causes mines in a region or basin to cease current operations	Event or threat such that BTU would cease to exist as an ongoing concern in coal operations					

Risk Score	Notification	Level	Action (H&S)
<11	Crew / team	Same level	Develop a plan (formal or informal) with crew or continue with and established plan (SOP etc.) that ensures the task can be completed safely. Team should remain aware for changing conditions.
11 to 30	Supervisor	.+1	Develop a formal safe action plan with supervisor and others within the crew (SOP) that identifies all known hazards and details what controls need to be in place and how the task should be performed to ensure it can be completed safely.
31 to 50	Area manager or site GM	.+2	Conduct a formalized risk review of existing work process and controls. Explore additional control options that eliminate, substitute or reduce the risk. Monitor controls for effectiveness during the task.
51 - 100	BU Mgt	.+3	Controls should be reviewed to ensure risk is as low as reasonably practicable (ALARP), critical controls must be identified and monitored for effectiveness. If risk is not at ALARP, additional controls must be identified and a plan developed for implementation.
101 to 199	ELT	.+4	Controls should be added / improved and an additional risk assessment completed for activity to proceed.
200 or greater	CEO	.+5	Controls should be added / improved and an additional risk assessment completed for activity to proceed.



9 TREAT RISKS

A systems approach to the treatment of risks involves consideration of three aspects:

- 1. Areas of Intervention (Prevention, Monitoring, Mitigation, Response/Recovery);
- 2. Wheel of Safe Production (Nertney Wheel); and
- 3. Sequence of Barriers (Hierarchy of Controls).

Additional information is provided in the Appendices.

A selection of controls to reduce the likelihood of the risks associated with the topic under review were made with due regard to their prospective reliability. That is, installing engineering modifications is a superior control to relying on operator training efforts. As part of the process, existing controls are analysed and recommendations for amendments or additions made where these existing controls were deemed unacceptable or inadequate.

Further, the prospective reliability of the controls identified was also reviewed. These controls were qualitatively reviewed by considering their position on the hierarchy of controls, the ability to detect any deterioration in the control and the ability to mitigate this deterioration.

9.1 Risk Treatment Plan

The Risk Treatment Plan given in the Appendices (at Table 5) shows the risk evaluation results.

10 Monitor and Review

10.1 Nominated Coordinator

The nominated coordinator is the WCPL Environment and Community Manager. The coordinator should encourage all parties who attended the risk assessment team session to review this report and the identified hazards/issues – commenting as needed.

The nominated coordinator should also:

- 1. Review the report to confirm the accuracy of the material recorded from the team session;
- 2. Provide feedback to the parties who attended the risk assessment on any decisions which may be different from team expectations/recommendations raised on the day; and
- 3. Monitor the completion of the additional actions to confirm there is close out of each action.

10.2 Implementation Review Plan

It is important to confirm the controls and actions identified are appropriately managed. The expectation of the team was that:

- 1. Appropriate personnel would be allocated for implementation of recommended actions in a timely manner for completion;
- 2. Assumptions are validated; and
- 3. Action items would be appropriately resourced and implemented.

WCPL can make modifications to the recommended actions, but these should be done in light of the risk management framework. Where a change is required, the basis for the change and a desktop review to assess if the risk of the underlying hazard remains tolerable is required. Where the change is significant then implementation of formal analysis and communication process should be triggered by the site's Change Management protocols.



10.3 Communication and Consultation

Communication and consultation form an integral part of the risk management process. It is the Client's responsibility to confirm that this report is shared with all participants involved in the process and other stakeholders as appropriate throughout the life cycle of the study subject area.

10.4 Concluding Remarks

A significant goal of the risk assessment process was to identify and analyse the subsidence related hazards with rigour. The desired outcome was to prevent losses to people, equipment, the environment and consequential business by evaluating the causal pathways and developing recommended controls for inclusion into an action plan.

This outcome was achieved by following the risk assessment process described within this document.

Ongoing review will be needed to manage the additional controls identified, and to ensure that subsequent risk management activities are conducted as required.

Dr Peter Standish would like to thank all personnel – particularly Matthew Copeland and Nicole Dobbins who arranged the sessions and resources provided – and other team members who contributed to the risk assessment.



11 REFERENCES

Department of Mineral Resources (2011) MDG1010 – Minerals Industry Safety and Health Risk Management Guideline.



12 APPENDICES

Page intentionally left blank



12.1 Risk Treatment Plan

The following Risk Treatment Plan was developed by the team during the session on the 29th of January 2020.



Table 5 – Risk Treatment Plan

Longwalls 21-24 Extraction Plan Risk Assessment Report



Ref	Was	Process/Issue/Activity	Aspect Type	Planned Controls	Cat	L	С	R	Actions
SBRA01	SB012/ SB044	Unintended subsidence impacts resulting in rock instability of the Wollemi National Park escarpment and associated environmental consequences.	Land	Implementation of Extraction Plan, Land Management Plan and Public Safety Management Plan. Identification of cliff lines that are associated with the Wollemi National Park with appropriate mine design offsets applied. Ranking basis - Considered the implications of a serious non-compliance should the event occur. All the subsidence models and site experience suggest that this event is improbable and not expected to occur - but the consequence would be significant for both legal and reputation.		1	10	10	Review if some level of additional monitoring would allow for protection against prosecution for an event on the National Park escarpment which occurred but was not a result of mine subsidence. Response - Cliff lines have been flown (with drones) - the idea of installing stations proved impracticable. The cliffs are flown before and after subsidence and no signs of impact have been observed.



Ref	Was	Process/Issue/Activity	Aspect Type	Planned Controls	Cat	L	С	R	Actions
SBRA02	SB071	Controls and remediation that were committed to be implemented were not executed to a standard which meets regulators expectations and significant later works are required.	Business	SLR Process (third party specialist doing a risk based inspection process and providing a register of works required). Ranking basis - Considered a legal compliance dimension. Likelihood is possible as even though its planned there are complications from changing regulator requirements / expectations and organisational changes on site. There are also access challenges with some of the locations that might be disturbed. Consequence level is moderate. Ranking Basis - Based on the expenditures required for remediating neighbouring landowners properties and the current community perceptions of any harm caused by mining operations.	Leg	3	10	30	Consultation with government to get agreement on methodology and approach. Formal inclusion of outputs of environmental studies in site business planning processes. Response - there has been input of Environmental factors into Management/Action Plans - which have been submitted to regulators. More work is ongoing with ongoing liaison with OEH.
SBRA03	SB011	Impacts to downstream water quality.	Surface Water	Implementation of Extraction Plan and Water Management Plan, including bed and bank stability monitoring and remediation. Ranked on the experience with earlier longwalls which showed no ingress of water into the underground. Even with this the likelihood will still remain unlikely (2) and the consequence environmentally would be moderate but the likely financial impacts of remediation would be more significant (10). Ranking Basis - subsidence of LW's 21-24 will be to reduce flow and thus damage to the diversion - and subsequently impacting the measurements at downstream sites.	Fin	2	10	20	

Longwalls 21-24 Extraction Plan Risk Assessment Report



Ref	Was	Process/Issue/Activity	Aspect Type	Planned Controls	Cat	L	. С	R	Actions
				Implementation of Extraction Plan, Land Management Plan and Public Safety Management Plan.					
		Europe de la constanta de la c		Monitoring program against performance criteria (before and after subsidence).					
SBRA04	SB013A	Exceedance of subsidence impact performance measure for the low level cliffs and above longwalls.	Land	Contingency plan. Verified monitoring results from LW's 17 to 20 - which indicate that predictions are accurate.	Leg	1	. 5	5	
				Ranking basis drew on the performance of the subsidence models - which indicate that it would be less likely (i.e. Rare) as the cliffs are small and conglomerate rock. Consequences is related to legal compliance.					
SBRA05	SB016	Subsidence impacts on the RWEP (Remnant Woodland Enhancement Program) and JV Offset areas reducing	Flora/Fauna	Implementation of the Extraction Plan, Biodiversity Management Plan, bed and bank stability monitoring, flora and fauna monitoring program, visual inspections and remediation.	Env	3	2	6	
		biodiversity values.		Ranking considered to be slightly more likely - but with limited impact on biodiversity values (based on site observations).					

Longwalls 21-24 Extraction Plan Risk Assessment Report



Ref	Was	Process/Issue/Activity	Aspect Type	Planned Controls	Cat	L	С	R	Actions
SBRA06	SB068	Potential impacts on rock shelters (three sites located directly above and one outside the extent of the longwalls).	Archaeological	indicated less than 10% for the four areas (so possible) and the consequence would be covered under an approved condition so only minor in nature.	Env	3	2	6	
SBRA07	SB008	Failure of the monitoring program to detect and respond to an impact on the groundwater system.	Groundwater	Documentation and execution of the Water Management Plan (including the Surface Water Management Plan, Groundwater Management Plan, Surface and Groundwater Response Plan and North Wambo Creek Subsidence Response Strategy). Assessment of impacts during development of the Extraction Plan. Clear allocation of roles and responsibilities in the management plans. Ranking basis - considered to be unlikely to occur and if it does occur will be reversible over time as the aquifers recharge. Noted that in 2020 there is a more extensive network of bores - and this may lead to greater financial impacts if any damage occurs.	Env	2	5	10	Update groundwater program and Equis system as part of the Extraction Plan. Response - ongoing part of the process - this was updated following Mod 17 and the idea of doing it automatically was not actioned as there had been limited numbers of required responses (i.e. triggers are currently considered manually).

Longwalls 21-24 Extraction Plan Risk Assessment Report



Ref	Was	Process/Issue/Activity	Aspect Type	Planned Controls	Cat	L	С	R	Actions
SBRA08	SB051	Impacts on access for fire fighting or fire management purposes over Longwalls 21 to 24.	Public Safety	Implementation of Public Safety Management Plan. Subsidence monitoring and remediation. Bush Fire Management Plan (which includes monthly inspections of fire trails during fire season). Ranking discussion indicated that cracks are repaired following identification. Weekly inspections as part of the Subsidence Monitoring programs. With repairs conducted it would be unlikely that a minor impact would occur with injury to a person.	Per	2 2	2	4	
SBRA09	SB045	Induced leakage from North Wambo Creek (natural and diverted) due to subsidence resulting in adverse impact on environmental flow.	Surface Water	Implementation of Water Management Plan and subsidence remediation. Ranking basis - Potential for increased loss upstream of the intercept of the O/C. Could lead to tension cracking in weathered bedrock. Some inputs from base flow - but there was not too much take showing on the river package. LW24 discussed - and draw down has been considered and modelled. Conservatively ranked by considering losses of water and weathering. Impact on licensing is likely to lead to a moderate impact through either fines or the requirement to purchase additional licenses also in the moderate range. Will be more likely than LW17-20	Leg/Fin	3 5	5	15	

Longwalls 21-24 Extraction Plan Risk Assessment Report



Ref	Was	Process/Issue/Activity	Aspect Type	Planned Controls	Cat	L	С	R	Actions
SBRA10	SB064	Ingress of oxygen into mine workings as a result of subsidence cracking and subsequent spontaneous combustion events.	Business	Implementation of Ventilation and Gas Management Plan, Mines Inspection System and Spontaneous Combustion Management Plan. Subsidence modelling and monitoring. Ranked as for earlier studies.	Fin	2	10	20	
SBRA11	SB015	Subsidence impacts resulting in significant cracking and downslope movement of steep slopes and associated environmental consequences.	Land	Implementation of Extraction Plan, Land Management Plan and Public Safety Management Plan. Ranked on the basis of being possible from the subsidence modelling and unlikely if drawing on past experience and a potential for moderate impacts.	Env	3	5	15	
SBRA12	SB046	Creation of subsidence repairs, monitoring or other tracks affects the conservation values of the RWEP (Remnant Woodland Enhancement Program) and JV Offset areas.	Flora/Fauna	Adherence to Surface Disturbance Permit as per Biodiversity Management Plan. Consultation with regulator. Remediation database. Ranking would indicate a requirement for additional offsets and an unlikely potential for it to occur.	Fin	2	5	10	
SBRA14	SB056	Subsidence impacts to WCPL power and communication lines.	Infrastructure	Implementation of Extraction Plan and Built Features Management Plan (WCPL Asset Management Plan), Subsidence Monitoring. All lines are run over the mains (not over the main areas of subsidence). Ranked on the basis of lines being present - but controls having proved effective in other operating areas.	Fin	1	2	2	(See below and cross reference the vent shaft improvements to the subsidence analyses).

Longwalls 21-24 Extraction Plan Risk Assessment Report



Ref	Was	Process/Issue/Activity	Aspect Type	Planned Controls	Cat	L	С	R	Actions
				Implementation of Extraction Plan and Water Management Plan, including monitoring and remediation.					
SBRA15	SB003	Reduced base flow to North Wambo Creek / diversion resulting from a lowering of the water table associated with the extraction of Longwalls 21 to 24.	Surface Water	Ranked on an environmental basis with medium term reversible impacts on aquatic fauna. NOTE - Merge with earlier issue. Modelling indicates the presence of water in alluvium regolith has a greater impact. Groundwater 8-10 metres below surface. Rank/combine with previous.	Env	2	5	10	
SBRA16	SB004	Environmental consequences associated with water flow and quality changes in unnamed minor drainage lines resulting from subsidence impacts associated with the extraction of Longwalls 21 to 24.	Surface Water	Implementation of Extraction Plan and Water Management Plan, including monitoring and remediation. As for SB003. Note that a contribution from the Escarpment to the Western tributaries will need to be considered - rainfall recharge/infiltration in fractured sandstone reports to base of slope. No fracturing of the Narabeen group (in groundwater assessment).	Env	2	5	10	

Longwalls 21-24 Extraction Plan Risk Assessment Report



Ref	Was	Process/Issue/Activity	Aspect Type	Planned Controls	Cat	L	С	R	Actions
SBRA17	SB010	North Wambo Creek damaged by subsidence (surface cracking along diversion directly above Longwall 23 and 24) resulting in inflow to workings and delay to operations.	Infrastructure	Inrush Management Plan. Implementation of the Extraction Plan. Implementation of a TARP for crack remediation. Installation of adequate mine dewatering capacity. Weekly inspections of areas over subsidence. Ranked reflecting the experience of earlier longwalls. (Re-ranked in line with Inrush MP analysis).	Bus	2	10	20	Revise relevant assessment for Clause 33 notification process for Longwalls 17 to 20. Response - Subject to ongoing review. 2020 Confirm if there is a TARP for crack remediation in place. 2020 Confirm alignment of ranking of Inrush potential from NW Creek.
SBRA18	SB013	Subsidence impacts resulting in instability or rock fall of intermediate cliff lines resulting in environmental consequence (i.e. lower level cliff lines and spur).	Land	Implementation of Extraction Plan, Land Management Plan and Public Safety Management Plan. Ranking basis is that the cliffs are not over the longwalls and subsidence prediction is to about 30 mm so likelihood is rare and implications are environmental (minor reversible).	Env	1	2	2	
SBRA19	SB017	Subsidence impacts to unsealed gravel access roads or fire trails.	Infrastructure	Implementation of Extraction Plan and Built Features Management Plan, including monitoring and remediation. Ranked on the basis of accessing pumps, vent shaft and generators etc.	Fin	3	2	6	

Longwalls 21-24 Extraction Plan Risk Assessment Report



Ref	Was	Process/Issue/Activity	Aspect Type	Planned Controls	Ca	t	LC	R	Actions
SBRA20	SB019	Mine subsidence impacts resulting in impacts on vegetation along the North	Flora/Fauna	Implementation of the Extraction Plan, Biodiversity Management Plan, bed and bank stability monitoring, flora and fauna monitoring program, visual inspections and remediation.	Env	2	2 2	4	
		Wambo Creek Diversion.		IDSC annual monitoring program. Ranked considering observed impacts from LW17 to 20.					
SBRA21	SB021	Subsidence impacts and surface disturbance due to extraction of Longwalls 21 to 24 resulting in long-term loss of native vegetation.	Flora/Fauna	Implementation of the Extraction Plan, Biodiversity Management Plan, bed and bank stability monitoring, flora and fauna monitoring program, visual inspections and remediation. Ranking - as being rare and with minor consequences (10 or 15 years of historical mining would suggest this event is very rare (not sighted) so considered as rare).	Env	:	1 2	2	
SBRA22	SB007	A change in land surface slope and preferential pathways for rainfall infiltration resulting from fracturing to the land surface caused by the extraction of Longwalls 21 to 24	Surface Water	Implementation of Extraction Plan and Water Management Plan, including bed and bank stability monitoring and remediation. Alluvium management structures (rock chutes). Annual IDAS monitoring.	Env	:	2 5	10	
SBRA23	SB009	Structural damage to wells and bores close to the mine footprint, in particular monitoring bores and other gas drainage infrastructure.	Infrastructure	Implementation of Extraction Plan and Built Features Management Plan. Noted an increase in likelihood with the increased amount of monitoring sites.	Bus	;	3 5	15	

Longwalls 21-24 Extraction Plan Risk Assessment Report



Ref	Was	Process/Issue/Activity	Aspect Type	Planned Controls	Cat	L	С	R	Actions
SBRA24	SB014	Subsidence impacts resulting in instability of rock pagodas or other rock features and associated environmental consequences.	Land	Implementation of Extraction Plan, Land Management Plan and Public Safety Management Plan. (Probability reduced as no pagodas known in the study area).	Env	1	5	5	
SBRA25	SB020	Subsidence impacts and surface disturbance due to the extraction of Longwalls 21 to 24 resulting in loss of habitat for threatened species.	Flora/Fauna	Implementation of the Extraction Plan, Biodiversity Management Plan, bed and bank stability monitoring, flora and fauna monitoring program, visual inspections and remediation.	Env	1	5	5	
SBRA26	SB022	Mine subsidence impacts to fences on WCPL owned land.	Infrastructure	Implementation of Extraction Plan and Built Features Management Plan, including monitoring and remediation. Ranked considering the cost of the damage.	Bus	3	2	6	
SBRA29	SB025	Exploration activities affected by subsidence.	Infrastructure	Ground Disturbance Permit and Surface Disturbance Permit processes.	Bus	1	2	2	
SBRA30	SB026/ SB038	High wall or end wall instability or collapse of the Montrose pit due to insufficient protection from subsidence impacts.	Infrastructure	Implementation of Built Features Management Plan, Slope Stability Management Plan, high wall inspection program. Execution of geotechnical assessment processes.	Bus	1	1	1	Confirm with Tech Services on the potential for harm arising from subsidence to the open cut. Response - Managed through the Slope Stability Management Plan - inspections on a daily basis etc. have not identified any stability issues. For LW's 21 to 24 impacts will be even less significant.

Longwalls 21-24 Extraction Plan Risk Assessment Report



Ref	Was	Process/Issue/Activity	Aspect Type	Planned Controls	Cat	L	С	R	Actions
SBRA32	SB028	Mine subsidence impacts on known items/open sites of Aboriginal heritage.	Archaeological	Implementation of Heritage Management Plan. AHIP in place for the majority of the Application Area. Due diligence process for surface disturbance (Surface Disturbance Permit process).	Env	2	2	4	Update AHIP Consent details Response - AHIP was updated (PJ confirming)
SBRA33	SB029	Mine subsidence impacts on items of unknown Aboriginal heritage.	Archaeological	Implementation of Heritage Management Plan. Due diligence process for surface disturbance (Surface Disturbance Permit process).	Env	2	2	4	
SBRA34	SB034	Impact on statutory inspections and service provision to open cut (e.g. low voltage and high voltage maintenance activities, access for other operational activities etc.).	Infrastructure	Implementation of Extraction Plan, Built Features Management Plan, Slope Stability Management Plan and high wall inspection program.	Fin	1	2	2	
SBRA35	SB035	Increased ponding along North Wambo Creek and tributaries as a result of subsidence.	Surface Water	Implementation of Extraction Plan and Water Management Plan, including bed and bank stability monitoring and remediation. Ranked considering pondering in isolation.	Env	1	3	3	
SBRA36	SB037	Impact on stability/serviceability of levee bank between North Wambo Creek and the open cut void leading to water flows into the Bates South pit.	Surface Water	Subsidence modelling and assessment prior to extraction. Subsidence monitoring and remediation.	Env	1	5	5	

Longwalls 21-24 Extraction Plan Risk Assessment Report



Ref	Was	Process/Issue/Activity	Aspect Type	Planned Controls	Cat	L	С	R	Actions
SBRA37	SB042	Subsidence impacts on access tracks restrict access for monitoring/remediation.	Infrastructure	Implementation of Extraction Plan and Built Features Management Plan, including monitoring and remediation. Ranked considering consistent failure monitor due to loss of access - with controls in place would be unlikely.	Law	2	2	4	
SBRA38	SB050	Boundary faults and Redmanvale fault result in differences between modelled and observed groundwater drawdown (possibly conservative at a distance, but inaccurate locally).	Groundwater	Documentation and execution of the Water Management Plan (including the Surface Water Management Plan, Groundwater Management Plan and Surface and Groundwater Response Plan). Assessment of impacts during development of the Extraction Plan. Confidence increase in prediction with LW17 to 20 acting as predicted.	Env	2	5	10	Review potential influence of geological features on groundwater predictions. Response - ongoing feature of the process Complete – consideration of these features has been included in the subsidence assessment
SBRA39	SB052	Impacts on public access to areas subject to subsidence.	Public Safety	Security Management Restricted Access for Public. Implementation of Public Safety Management Plan. Subsidence monitoring and remediation. Mine access and RFS/NPWS (during fires). Ranked considering an injury to a person.	Per	2	5	10	

Longwalls 21-24 Extraction Plan Risk Assessment Report



Ref	Was	Process/Issue/Activity	Aspect Type	Planned Controls	Cat	L	С	R	Actions
		A change in flood regimes or		Implementation of Extraction Plan and Water Management Plan, including monitoring and remediation.					
SBRA40	SB054	extent of potential inundation due to subsidence resulting from the extraction of	Surface Water	Alluvium management structures (rock chutes).	Env	3	2	6	
		Longwall 21 to 24.		Ranked considering flooding of vegetation and localised impact - so it could happen but with minor consequence.					
SBRA41	SB057	Subsidence impacts resulting in injury to livestock.	Land	Implementation of Public Safety Management Plan (particularly notification and fencing requirements or termination/suspension of lease). Ranked considering the low potential for having livestock in the area (fencing in place)	Law	1	2	2	
SBRA42	SB058	Injury to animals or riders engaged in horse riding activities over Longwalls 21 to 24.	Public Safety	Security Management Restricted Access for Public. Implementation of Public Safety Management Plan. Subsidence monitoring and remediation.	Per	2	5	10	
SBRA45	SB061	Operational impact associated with mining in proximity to adjacent previous workings in the Whybrow Seam.	Business	Previous workings (including angle of draw) outside expected subsidence zones. Clause 33 notification process (for second workings). Ground and Strata Failure Management Control Plan.	Bus	2	5	10	
SBRA46	SB065	Potential impact on the Whynot Homestead (located inside the mining area).	Archaeological	Archival recording completed and submitted to Singleton Council, Dept of Planning, other Relevant Regulators and stakeholders.	Com	1	1	1	

Longwalls 21-24 Extraction Plan Risk Assessment Report



Ref	Was	Process/Issue/Activity	Aspect Type	Planned Controls	Cat	L	С	R	Actions
SBRA47	SB066	Redmanvale Fault results in localised or increased subsidence inside the Wollemi National Park.	Flora/Fauna	Implementation of the Biodiversity Management Plan and Subsidence Monitoring (which covers the escarpment), visual inspections and remediation. Distance that the longwalls are offset from the fault, escarpment and national park	Leg	1	10	10	
SBRA48	SB069	Potential impacts on scarred tree (located inside the mining area).	Archaeological	Implementation of Heritage Management Plan. Aboriginal Heritage Impact Permit in place for the Application Area. Due diligence process for surface disturbance (Surface Disturbance Permit process).	Env	1	2	2	Confirm AHIP in place (2020)
SBRA49	SB070	Subsidence impacts on farm dams leads to exposure to potential health and safety impacts	Infrastructure	Subsidence monitoring. Inrush Control management plan (potential for dewatering).	Per	1	1	1	
SBRA50	SB072	Position of LW 23 and 24 - fracturing and subsidence issues of North Wambo Creek interception of alluvial ground water and interception of ground water within weathered coal measures	Groundwater	Water Management Plan, Groundwater modelling and monitoring. Ranking basis - considered hydraulic property changes being added and increased frequency of monitoring (and feedback to models). Take is largely from the Permian (not the alluvial) - Environmental impacts would be on GDE's / stygofauna. Water is deep and wouldn't have impacts on GDE's (ecologists report as basis).	Env	4	1	4	
SBRA51	SB073	Impacts on vegetation and Groundwater Dependent Ecosystems (GDE) (tying in with SB072)	Flora/Fauna	GDE Monitoring program (commenced 2019). Controls as for SB072. Ranking basis would be as for SB072	Env	4	1	4	

Longwalls 21-24 Extraction Plan Risk Assessment Report



Ref	Was	Process/Issue/Activity	Aspect Type	Planned Controls	Cat	L	С	R	Actions
SBRA52	SB074	Impacts on trees (that access weathered permian water sources).	Flora/Fauna	Water Management Plan - with ground water modelling and monitoring. GDE Monitoring program (commenced 2019). Ranking basis would be as for SB072	Env	4	1	4	Note - review the potential impacts on trees on the peripheral/sides of the North Wambo Creek (water in weathered Permian - will become unsaturated with subsidence fracturing). Add to visual inspection requirements during longwall operations/subsidence. Consider trigger points on bores in the area.
SBRA53	SB075	Impacts on diversion arising from changes in bed-flow impact (similar to a weir effect - that takes up the bed-flow transport - leading to erosion in downstream areas).	Surface Water	Water Management Plan. Erosion and Sediment Control Plan. Subsidence Monitoring Program. Surface Crack Remediation. North Wambo Creek Diversion Management Plan (with potential to add additional items as needed). Ranked considering predicted impact and with moderate level of consequence.	Env	3	5	15	
SBRA54	SB076	MOP commitment to return vegetation in creek diversion to riparian - impacted by draw downs and losses	Flora/Fauna	MOP. Biodiversity Management Plan. Ranked considering compliance/relinquishment - leading to a moderate financial impact and likely to occur (existing commitment)	Fin	3	5	15	

Longwalls 21-24 Extraction Plan Risk Assessment Report



Ref	Was	Process/Issue/Activity	Aspect Type	Planned Controls	Cat	L	С	R	Actions
SBRA55	SB077	Licensing requirements for base flow water loss and confidence in modelled number to address licensing requirements for the whole complex	Groundwater	Existing licenses based on modelled requirements. Water Management Plan. Groundwater Modelling (confirming consistency with predictions). Ranked considering it is possible and the impacts would also be moderate and potential increased focus on water with the prevailing drought conditions	Fin	3	5	15	
SBRA56	SB078	Potential for cracking enlargement in dispersive subsoils (where there is surface slopes)	Surface Water	Water Management Plan. Erosion and Sediment Control Plan. Subsidence Monitoring Program. Surface Crack Remediation. Ranked considering predicted impact and with moderate level of consequence (considered environmental issues as well - but was ranked higher in Financial so this is shown).	Fin	3	5	15	
SBRA57	SB079	Potential for a change in the location of North Wambo Creek - due to a change in surface topography over LW 24	Surface Water	Water Management Plan. Erosion and Sediment Control Plan. Subsidence Monitoring Program. Surface Crack Remediation. Ranked considering predicted impact and with moderate level of consequence (considered environmental issues as well - but was ranked higher in Financial so this is shown).	Fin	3	5	15	
SBRA58	SB080	Management plan delays cause delays to extraction plan approval	Business	Stakeholder Engagement Plan. Environment Planning Process. Direct consultation with DPE to resolve approval timeframe issues/complexities. Control failure related so not ranked.					

Longwalls 21-24 Extraction Plan Risk Assessment Report



Ref	Was	Process/Issue/Activity	Aspect Type	Planned Controls	Cat	L	С	R	Actions
SBRA59	SB081	Impact on ventilation shaft MG21	Business	Ground and Strata Failure Management Plan. Subsidence Monitoring Program. Vent Shaft design and construction (QA/QC). Ranked on the basis of the shaft being outside the angle of draw (some horizontal movement could occur). Unlikely to occur and moderate to significant.		2	10		Consider including this issue (shaft and powerline) in subsidence assessment report.



12.2 About Your Report

Your report has been developed on the basis of your unique and specific requirements as understood by Risk Mentor and only applies to the subject matter investigated.

We have endeavoured to accurately gather information from observations, document reviews and from site personnel. Analysis has been conducted using the best methods of risk engineering science known to the author(s) and should represent a useful suite of information on which the site can base subsequent actions.

Even with all these efforts made it is possible that due to information reviewed being erroneous or incomplete errors may exist in the document or that the recommendations may not be fully effective in avoiding unwanted risks.

To that end the reader of this report should be careful – and there is no intention by Risk Mentor or their associates to provide any warranty of representation, either expressed or implied with respect to this document, its quality, accuracy, merchantability or fitness for a particular purpose is made.

As a result, this document is provided "as is" and the reader assumes the entire risk as to its quality and accuracy.

In no event will Risk Mentor be liable for direct, indirect, special, incidental or consequential damages resulting from any defect or inaccuracy in the document, even if advised of the possibility of such damages.

The warranty and remedies set forth above are exclusive and in lieu of all others, oral or written or implied. No employee, associate, contractor or other representative of Risk Mentor is authorised to make any modification, extension or addition to this warranty. No part of this publication may be reproduced, stored in a retrieval system or transmitted in any form or by any means, electronic, mechanical, photocopying, recording, or otherwise, without prior written permission of Risk Mentor.

©COPYRIGHT

Risk Mentor Pty. Ltd. ABN 90 113 701 830

Prepared by Risk Mentor

Email – peter.standish@riskmentor.com.au

Phone - +61 417 419 709

Web - https://riskmentor.com.au