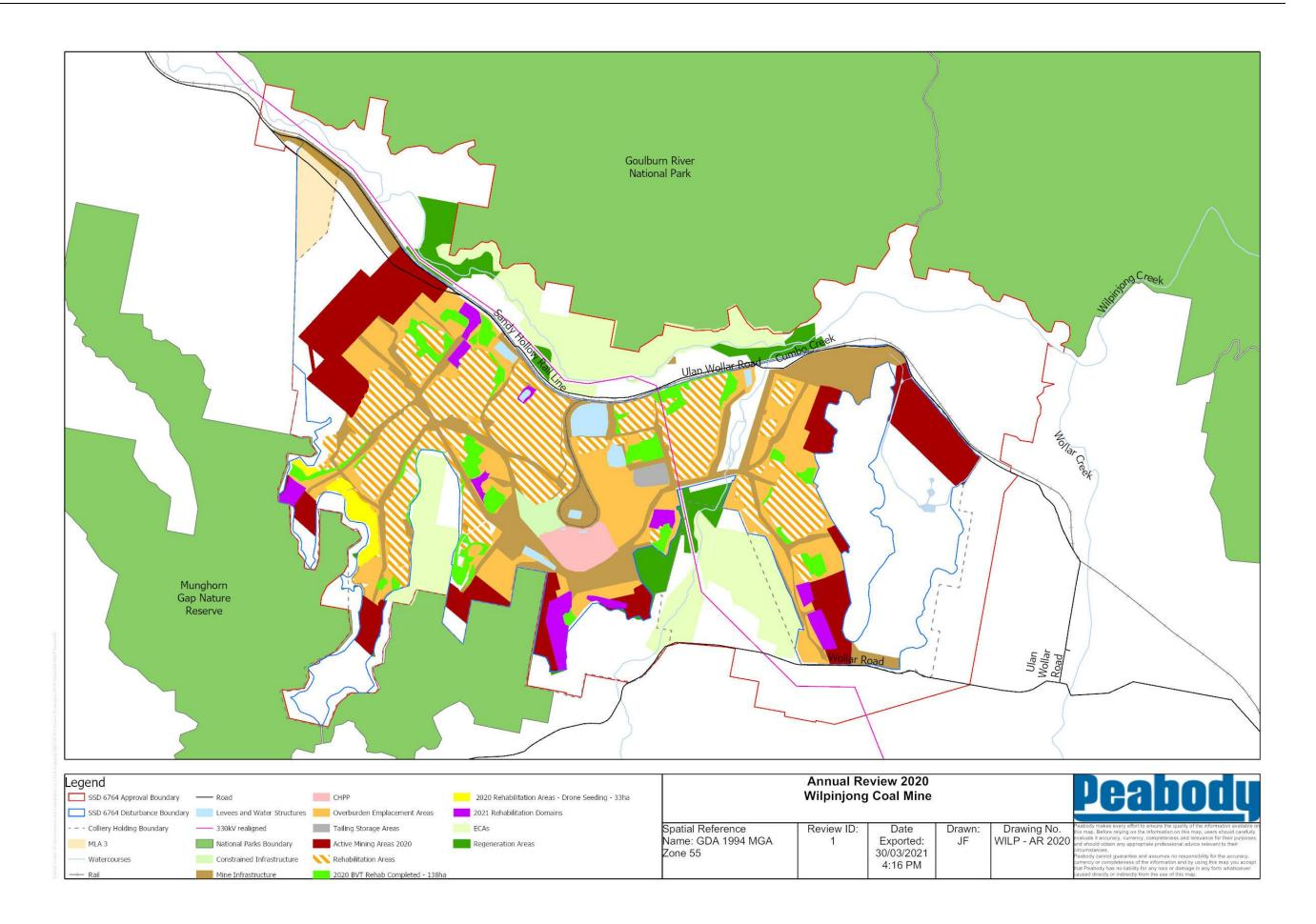
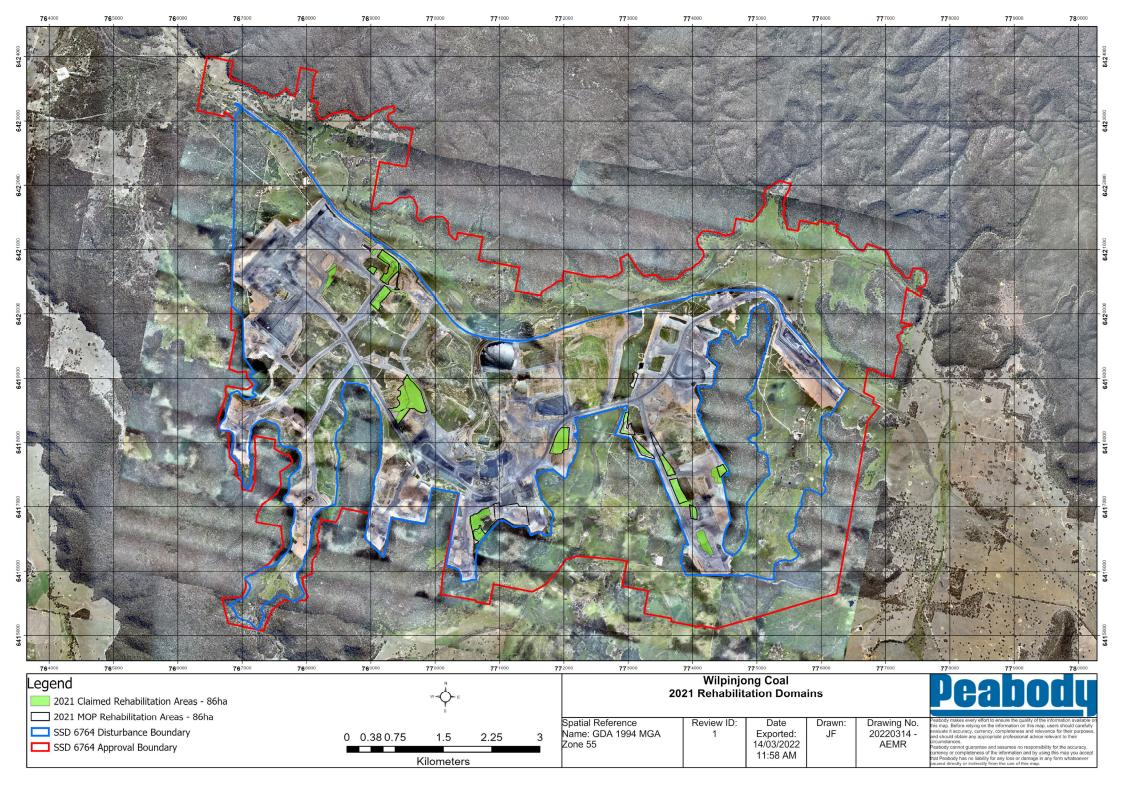

APPENDIX 8 PLANS

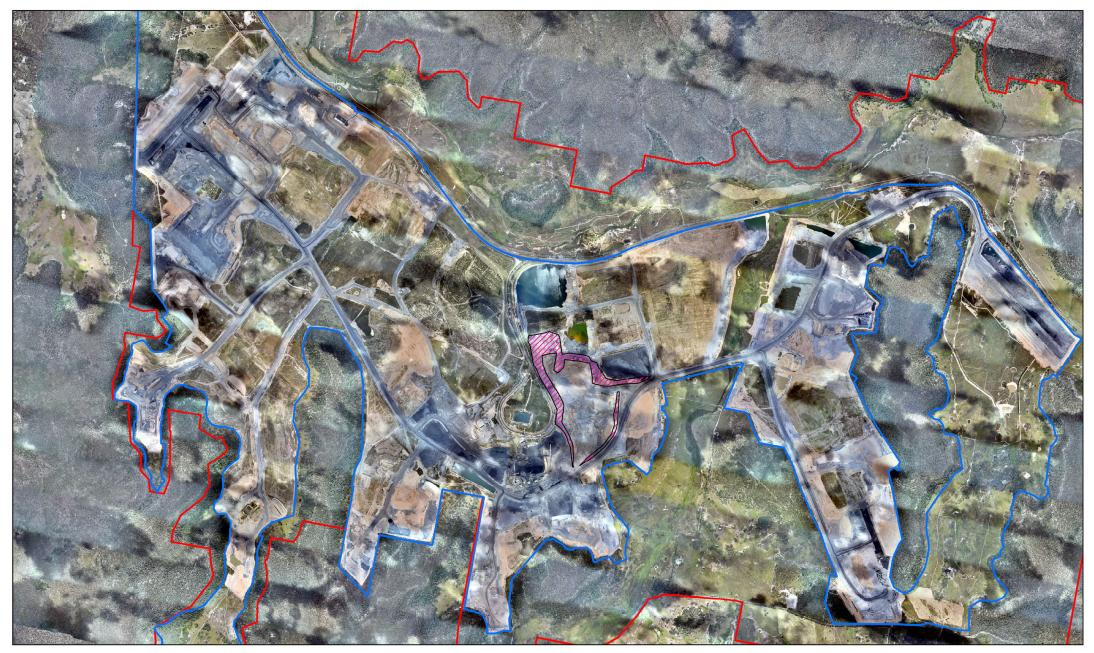
Plans



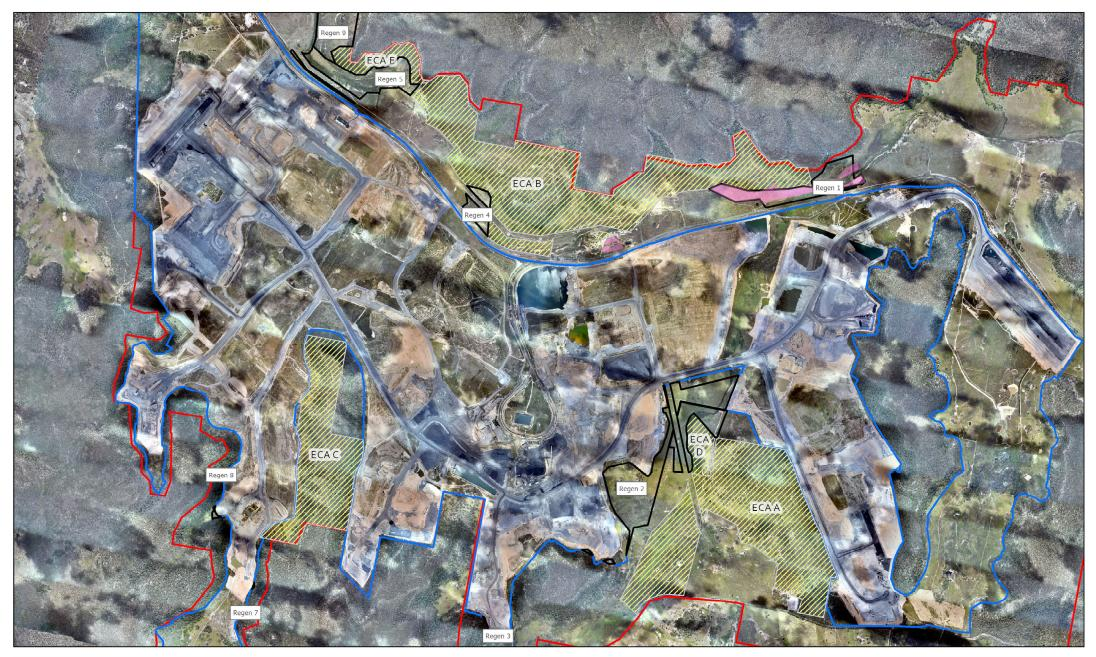




Legend SSD 6764 Approval Boundary 2010 2017 Rehab 2012 2019					Wilpinjong Coal Rehabilitation to Date					<u>Peabody</u>
DateComple 2014 2020 2008 2015 2021 2009 2016 2021	0 0.2 0.4	0.8 Iometers	1.2	1.6	Spatial Reference Name: GDA 1994 MGA Zone 55	Review ID: 1	Date Exported: 14/03/2022 11:47 AM	Drawn: JF	Drawing No. 20220314	Peabody makes every effort to ensure the quality of the information available on this map. Before verying on the information on this may, users should carefully revisule it accuracy, currency, completeness and relevance for their purposes. In the should obtain may supporting to redestinal a shore elevant to their Peabody cannot quarantee and assumes no responsibility for the accuracy, urrency or completeness of the information and by using this may you accept hat Peabody has no liability for any loss or damage in any form whatsoever auxed directly or indirectly from the use of this may.



Legend SSD 6764 Disturbance Boundary	W → S				Wilpinjong Coal Temporary Dump Rehabilitation					Peabody
SSD 6764 Approval Boundary	0 0.25 0.5	1 Kilometers	1.5	2	Spatial Reference Name: GDA 1994 MGA Zone 55	Review ID: 1	Date Exported: 21/03/2022 10:16 AM	Drawn: JF	Drawing No. 20220321 - AEMR	Peabody makes every effort to ensure the quality of the information available on his map. Before enlying on the information on this may, users should carefully evaluate 1 accuracy, curracy, completeness and relevance for their purposes, and should obtain any appropriate professional advoce relevant to their peabody cannot guarantee and assumes no responsibility for the accuracy, peabody cannot guarantee and assumes no responsibility for the accuracy, particular of the accuracy and the accuracy has Peabody has no liability for any loss or damage in any form whistoever aused directly or directly from the use of this may.



Legend Regeneration Areas_WEP	SSD 6764 Approval Bounda	W $\swarrow F$ E			Wilpinjong Coal Tubestock Planting Locations 2021					<u>Peabody</u>	
ECAs	Tubestock Plantings 2021					Spatial Reference	Review ID:	Date	Drawn:	Drawing No.	Peabody makes every effort to ensure the quality of the information available on this map. Before relying on the information on this map, users should carefully
SSD 6764 Disturbance Boundary		0 0.25 0.5	1 Kilometers	1.5	2	Name: GDA 1994 MGA Zone 55	1	Exported: 21/03/2022 8:25 AM	JF	20220321 - AEMR	available it accuracy, corrency, completeness and relevance for their purposes, and should obtain any appropriate professional advice elevant to their circumstructures. Control of the structure of the structure of the structure of the structures currency or completeness of the information and by using their may you accept hat Peabody has no liability for any loss or damage in any form whatsoever caused directly or indirectly may also of the structures of the structure of indirectly form the use of this may.