

# ANNUAL COMMUNITY CONSULTATION REPORT

for

**EXPLORATION LICENCE NO. 9399 (Mining Act, 1992)** 

Project Name	Wilpinjong Coal Mine
Location	1434 Ulan – Wollar Road, Wilpinjong NSW 2850
Operator	Wilpinjong Coal Propriety Limited
EL Grant Date	3 May 2022
EL Expiry Date	3 May 2028
Reporting Period	3 May 2022 - 2 May 2023

Compiled by: Kieren Bennetts

Environment & Community Manager - Wilpinjong Coal Mine

Phone: +61(0)488 103 807

Email: kbennetts@peabodyenergy.com

29 May 2023

# WILPINJONG COAL MINE COMMUNITY CONSULTATION REPORT EL 9399: 3 May 2022 - 2 May 2023

## LIST OF CONTENTS

1.0	IN <sup>1</sup>	TRODUCTION	4
2.0		ONSULTATION UNDERTAKEN	-
_,,	2.1	Agency Consultation	
		1.1 NSW Environment Protection Authority	
	2.	1.2 NSW Department of Planning and Environment	
	2.	1.1 NSW Resources Regulator	
	2.2	Community Consultation Committee (CCC)	
	2.3	Mid-Western Regional Council	
	2.4	Registered Aboriginal Parties Consultative Committee	12
	2.5	Cultural Heritage Liaison Sub-Committee	12
	2.6	Landholder Communication	.13
	2.7	'Have a Chat' - informal meetings	.13
3.0	Οl	UTCOMES OF CONSULTATION	14
	3.1	Proposed Future Consultation	14
4.0	ΕN	NQUIRIES & COMPLAINTS	.15
			_
LI	ST (	OF TABLES	
Tab	le 1:	Exploration Information provided to WCPL CCC	10
1 10	ът с	DE EIGURES	
LIC	) I C	OF FIGURES	
_		: EL 9399 boundaries and land ownership	_
Figu	ıre 2	?: WCPL EL 9399 proposed exploration activities	7

Revision A 29/05/2023 Page 2 of 17

## **EXECUTIVE SUMMARY**

The Wilpinjong Coal Mine (the Mine) is owned by Wilpinjong Coal Pty Limited (WCPL), a wholly-owned subsidiary of Peabody Energy Australia Pty Ltd (Peabody). The Mine is located approximately 40 kilometres north-east of Mudgee, near the Village of Wollar, within the Mid-Western Regional Local Government Area, in central New South Wales.

Exploration Licence (EL) 9399 was originally granted on 3 May 2022 for a term of six years expiring on 3 May 2028

As per the Community Consultation Condition of the licence, an annual report detailing consultation undertaken during the reporting period is to be compiled and published online.

This report provides a summary of the community consultation undertaken as per WCPL's Community Consultation Strategy for EL 9399 and in line with the *Guideline for Exploration code of practice:* Community Consultation Version 2.0 (3 October 2022), for the reporting period 3 May 2022 to 2 May 2023. Key consultation undertaken during the reporting period includes:

- Face to face meeting with the Acting Manager Regulatory Operations and Regional Operations Officer NSW Environment Protection Authority, Wilpinjong NSW, 13 September 2022.
- Wilpinjong Coal Mine Community Consultative Committee (CCC) meeting updates relating to the current and future drilling program.
- Aboriginal consultation via the Registered Aboriginal Parties Consultation Committee (RAPCC) and Cultural Heritage Liaison Sub-Committee (CHLSC).
- Monthly informal 'Have a Chat' community consultation (face to face 'drop-in' sessions).

During the reporting period, key stakeholders and the broader community were informed about current and future exploration activities, including:

- Exploration Applications
- Approval status
- Planned drilling program
- Location of drill rigs
- Timing of works,
- COVID and weather-related impacts
- Rehabilitation works

No issues of concern or complaints relating to exploration and/or drilling activities were received by the Wilpinjong Coal Environment and Community department during the reporting period.

Revision A 29/05/2023 Page 3 of 17

## 1.0 INTRODUCTION

The Wilpinjong Coal Mine (the Mine) is owned by Wilpinjong Coal Pty Limited (WCPL), a wholly-owned subsidiary of Peabody Energy Australia Pty Ltd (Peabody). The Mine is an existing open cut coal mine situated approximately 40 kilometres north-east of Mudgee, near the Village of Wollar, within the Mid-Western Regional Local Government Area, in central New South Wales. The mine produces thermal coal products which are transported by rail to domestic customers for use in electricity generation and to the Port of Newcastle for export. Open cut mining operations and associated mobile equipment movements are undertaken 24 hours per day, seven days a week.

Project Approval (05-0021) was granted by then Minister for Planning under Part 3A of the *NSW Environmental Planning and Assessment Act, 1979* on 1 February 2006, following submission of the Wilpinjong Coal Project Environmental Impact Statement in May 2005. Since the original approval was granted, this Project Approval has been modified six times. Mining Lease (ML) 1573 was subsequently granted by the Minister for Primary Industries, on 8 February 2006.

The then Minister for Mineral for Regional New South Wales granted Exploration Licence (EL) 9399 to WCPL under the NSW Mining Act, on 3 May 2022, with an initial expiry date of 3 May 2028.

On 8 January 2016, Wilpinjong Coal submitted an Environmental Impact Statement (EIS) for the Wilpinjong Extension Project (WEP) to the NSW DPE. The EIS was prepared to accompany a Development Application made for the WEP as a State Significant Development (SSD), in accordance with Part 4 of the NSW Environmental Planning and Assessment Act, 1979. On 24 April 2017, the NSW Planning Assessment Commission, granted approval, subject to the conditions of consent to SSD 6764. PA (05-0021) is currently in the process of being surrendered. WCPL is therefore operating in accordance with SSD 6764. Mining Lease (ML) 1779 was granted by the Minister for Resources, on 20 December 2018 and Mining Lease (ML) 1795 was granted by the Minister Administering the Mining Act 1992, on 27 September 2019.

Condition 3 of EL 9399 states – 'The licence holder must carry out community consultation in relation to the planning and conduct of activities under this licence in accordance with the Exploration Code of Practice: Community Consultation (March 2016)." Therefore, this report details the relevant community consultation undertaken from 3 May 2022 to 2 May 2023. This report has also been prepared as a requirement of the Exploration code of practice: community consultation Version 2.0 (NSW Department of Industry – Resources & Energy, 2016) and in accordance with the Guideline for community consultation requirements for exploration Version 2.1 (10 May 2016).

**Figure 1** illustrates the areas subject to the relevant mining leases, together with land ownership details. More detailed information regarding land ownership in the Village of Wollar is available upon request. Since its acquisition of the Wilpinjong Coal Mine in 2006, Peabody Energy has also acquired a range of adjacent rural properties and lands to the east and south-east of the mine. As shown, the major landowner of the areas subject to this EL is Peabody Energy.

Revision A 29/05/2023 Page 4 of 17

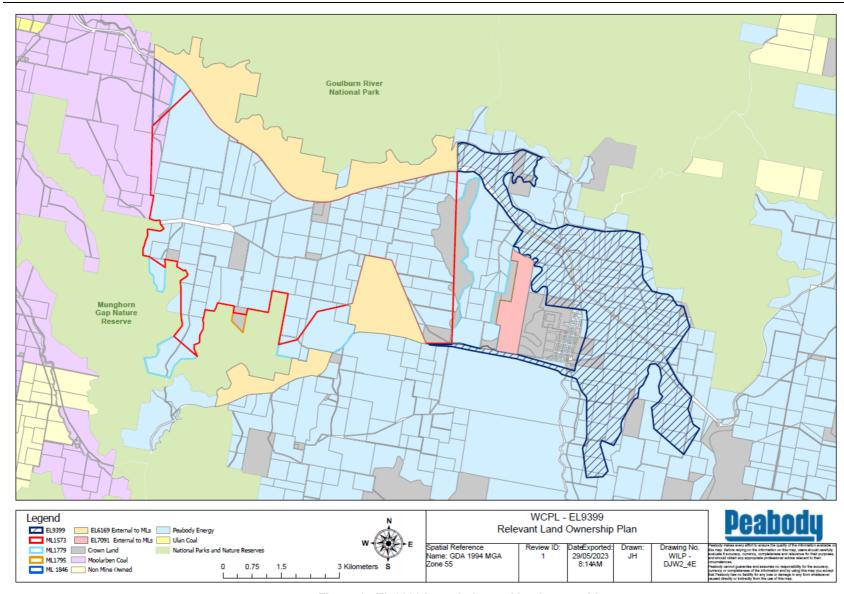


Figure 1: EL 9399 boundaries and land ownership

Revision A 29/05/2023 Page 5 of 17

## 2.0 CONSULTATION UNDERTAKEN

WCPL continues to undertake a targeted approach to stakeholder engagement relating to exploration and operational matters – including exploration activities associated with EL 9399. In general accordance with the WCPL's *Community Consultation Plan for EL 9399*, the following consultation was undertaken with key landholders and community representatives during the reporting period.

#### 2.1 Agency Consultation

#### 2.1.1 NSW Environment Protection Authority

Consultation was undertaken with the Acting Manager Regulatory Operations and the Regional Operations Officer NSW Environment Protection Authority, Wilpinjong NSW, 13 September 2022. Proposed exploration activities within EL 9399 were discussed including:

- EL 9399 tenement approval update
- 253 planned drill sites proposed to be divided into two stages
- Assessable Prospecting Operations (APO) for first stage (89 drilling locations) approved 2 August 2022
- On ground works will commence for first stage once all preparatory conditions and requirements of the APO are met – targeting 19 September 2022.
- Separate APO application to be lodged for second stage 164 drilling locations.

#### 2.1.2 NSW Department of Planning and Environment

Consultation was undertaken with the Director and Team Leader Resource Assessments NSW Department of Planning and Environment, Wilpinjong NSW, 22 March 2023. Proposed exploration activities within EL 9399 were discussed including:

- EL 9399 tenement approval update
- 253 planned drill sites proposed to be divided into two stages
- Assessable Prospecting Operations (APO) for first stage (89 drilling locations) approved 2 August 2022
- On ground works will commence for first stage once all preparatory conditions and requirements of the APO are met – targeting 19 September 2022.
- Separate APO application to be lodged for second stage 164 drilling locations

Revision A 29/05/2023 Page 6 of 17

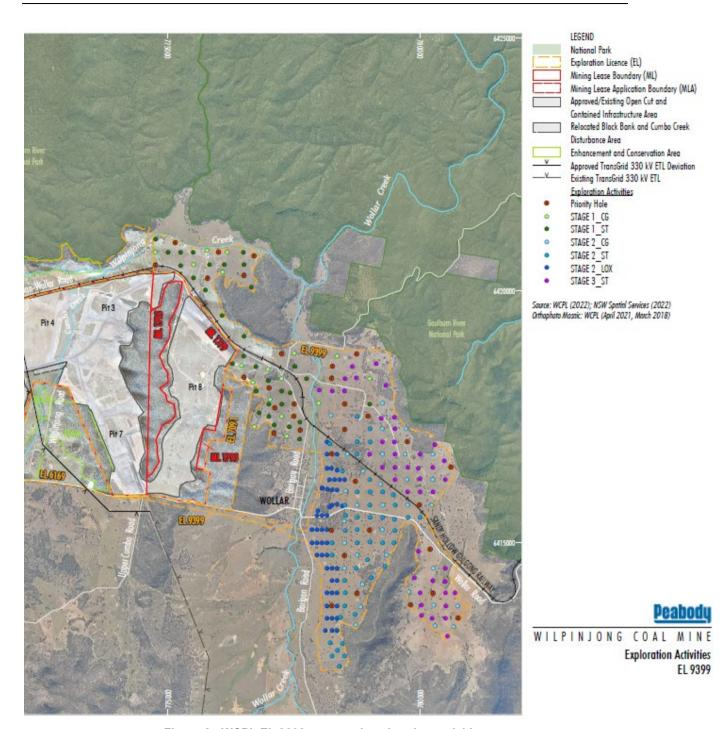


Figure 2: WCPL EL 9399 proposed exploration activities

Revision A 29/05/2023 Page 7 of 17

#### 2.1.1 NSW Resources Regulator

Consultation was undertaken with the NSW Resources Regulator 28 July 2022 with the lodgment of an application to undertake Assessable Prospecting Operations (APO) Stage 1. The Application included details regarding:

- Types of drill hole
- Drill hole site plan
- Duration of drilling program
- Drilling program roster and hours
- Ancillary equipment and
- Rehabilitation Cost Estimate

The Stage 1 APO was approved by the NSW Resources Regulator 2 August 2023.

WCPL's Stage 2 APO (containing similar information as provided in Stage 1) was lodged with the NSW Resources Regulator 19 April 2023. The NSW Resources Regulator approved WCPL's Stage 2 APO 1 May 2023.

Revision A 29/05/2023 Page 8 of 17

#### 2.2 Community Consultation Committee (CCC)

In accordance with Condition 7, Schedule 5 of Development Consent SSD-6764, WCPL established a Community Consultation Committee (CCC) to the satisfaction of the Director-General in 2006. The CCC continues to operate as per the SSD and the recently released Community Consultative Committee Guidelines – State Significant Projects (NSW Department of Planning, November 2016). The WCPL CCC comprises an independent chairperson, representatives of the Mid-Western Regional Council (MWRC) and members of the local community.

#### Current community representatives are:

- Chair approved by Director General of DP&E, funded by Peabody Australia;
- · Community member (resident);
- Community member (former resident);
- Community member (lessee of Peabody pastoral land and former resident);
- Community member and lessee of Wollar General Store;
- National Parks & Wildlife:
- NSW NPS Goulburn River & Munghorn Ranger
- Community member
- · Community member (resident); and
- MWRC Councillor

#### WCPL representatives are:

- General Manager;
- Environment & Community Manager;
- Manager Project Development and Approvals;
- Compliance Manager, Wilpinjong Coal
- Senior Environmental Advisor; and
- Environmental Advisor.

As indicated above, the WCPL CCC consists of a cross-section of the local community.

This committee is the primary mechanism by which exploration information is provided to the local community for awareness, updating and discussion.

The following table provides a summary of information provided to CCC members regarding exploration activities during meetings held throughout the reporting period.

It should be noted that information provided to CCC members during these meetings was related to the entire exploration drilling program across the Mining Leases, EL 6169, EL 7091 and EL 9399, and not specifically to EL 9399.

Revision A 29/05/2023 Page 9 of 17

Table 1: Exploration Information provided to WCPL CCC

CCC Meeting Date	Exploration Summary
6 June 2022	<ul> <li>No Exploration drilling program in 2022 for EL 6169 or EL 7019</li> <li>Map of 2021 exploration holes presented.</li> <li>Cementing of boreholes in Pit 8 has been completed</li> <li>Cementing of boreholes in Pit 6 and drill site rehabilitation are delayed due to wet weather (wet ground conditions)</li> <li>EL 9399</li> <li>Approved 4 May 2022</li> <li>Covers 1670 ha</li> <li>anticipate drilling commencing end of August 2022</li> <li>2 - 3 rigs; 7 days a week</li> <li>~250 holes</li> <li>~3-year program</li> <li>All holes drilled with above ground sumps</li> <li>Map of the exploration licence area presented</li> </ul>
5 September 2022	EL 9399  Assessable Prospecting Operations (APO) Approved 2 August 2022  Covers 89 holes  Up to 3 drill rigs – only 1 rig confirmed at this stage  Drilling 6.30am to 6.30pm – 7 days  Drilling to commence 19 September 2022  Each rig supported by a light vehicle and 2 light trucks  Approx. 12-month program  All holes drilled with above ground sumps  Working on next APO for the remaining holes, approximately 160.

Revision A 29/05/2023 Page 10 of 17

CCC Meeting Date	Exploration Summary
28 November 2022	<ul> <li>Commenced drilling on 19th September 2022</li> <li>Completed 6 drill holes to date</li> <li>Significantly behind on drill schedule         <ul> <li>Wet weather/site access</li> <li>Only 1 rig in operation not 2 as scheduled</li> </ul> </li> <li>Looking at options to commence with 2nd rig early 2023 – pending rig availability</li> <li>Working on next APO for the remaining approx. 160 holes</li> <li>All sites pegged and pre-drill photos captured</li> <li>Baseline studies         <ul> <li>BSAL soil testing commenced</li> <li>Aquatic ecology conducted</li> <li>Biodiversity assessments commenced</li> <li>Assessment process to continue concurrently with exploration</li> </ul> </li> </ul>
6 March 2023	EL 9399  Completed 30 holes to date (1 March) Drill schedule delays;  Labour Only 1 rig in operation not 2 as originally planned  Turrent program plan (based on both 2nd rig and 14/7 roster commencing 23 March); Area 2 – completed early April Area 1 – commence drilling end of March complete early May Tralee – commence with rig 2 (open hole rig) end of April, completed by end of Sept. Working from North to south.  GHG specific cored holes and large diameter holes also required. Some minor rehab tasks – post completion dates Working on next APO application for the remaining approx. 165 holes All sites pegged and pre-drill photos captured Prior timing includes these additional holes Baseline studies Baseline studies Aquatic ecology conducted Biodiversity assessments continue Land contamination assessment commenced Assessment process to continue concurrently with exploration

Revision A 29/05/2023 Page 11 of 17

#### 2.3 Mid-Western Regional Council

Information relating to exploration drilling was provided to the Mid-Western Regional Council during the CCC meetings (See **Table 1**).

#### 2.4 Registered Aboriginal Parties Consultative Committee

In accordance with the project approved Aboriginal Cultural Heritage Management Plan, and site Aboriginal Consultation protocol WCPL continues to hold a Registered Aboriginal Parties Consultation Committee (RAPCC) meeting every six months (or more frequently if necessary). The purpose of the RAPCC meetings is to discuss operational Cultural Heritage issues at WCPL over the preceding year and proposed works that will have cultural heritage implications for the Mine for the upcoming year.

This committee is comprised of one representative from each of the Registered Aboriginal Parties (RAPs) WCPL Environment and Community Manager and the Project Approval Manager. In addition, a WCPL provides administrative support for the purpose of keeping the minutes of the meetings.

RAPCC meetings during the reporting period were held on:

- 20 June 2022
- 19 September 2022
- 5 December 2022
- 20 March 2023

Information relating to exploration provided to RAPCC was identical to the information provided to CCC members. No additional issues of concern relating to exploration activities were raised by members during these meetings.

Representatives from the RAPCC were invited to participate in the Due Diligence surveys (October 2022 & January 2023) associated with EL 9399 Stage 1 & 2 APO's.

## 2.5 Cultural Heritage Liaison Sub-Committee

The Cultural Heritage Liaison Sub Committee (CHLSC) was formed as a means by which WCPL could consult with members of the Aboriginal community who are party to the existing Ancillary Agreement. The CHLSC will continue to operate in order to deal with cultural heritage matters as specified in the terms of the Ancillary Agreement. In accordance with the "Ancillary Agreement", all matters associated with the implementation of the Agreement will remain confidential between the parties to the Ancillary Agreement. The CHLSC will convene in accordance with the Ancillary Agreement to discuss cultural heritage issues at the Mine over the preceding year, and proposed works that will have cultural heritage implications for the Mine for the upcoming year.

Revision A 29/05/2023 Page 12 of 17

#### WILPINJONG COAL MINE COMMUNITY CONSULTATION REPORT EL 9399: 3 May 2022 - 2 May 2023

CHLSC meetings during the reporting period were held on:

- 21 June 2022
- 29 September 2022
- 13 December 2022.
- 21 March 2022

Information relating to exploration provided to CHLSC was identical to the information provided to CCC members. No additional issues of concern relating to exploration activities were raised by members during these meetings.

#### 2.6 Landholder Communication

During the reporting period, landholder consultation was undertaken with following lease holders:

- Leasee 1- 7<sup>th</sup> June 2022, 2<sup>nd</sup> & 6<sup>th</sup> September 2022, 14<sup>th</sup> April 2023; and
- Leasee 2 7th June 2022, 2nd & 6th September 2022, 14th April 2023.

Both lease holders were provided with information regarding:

- Exploration program commencement;
- Site location, access and preparation activities;
- Type of exploration activities;
- Number of drill rigs and operational times; and
- Duration of program

An example of the communication to the lease holder has been provided in Appendix 1.

## 2.7 'Have a Chat' - informal meetings

WCPL provides the local community with an opportunity to discuss operational and exploration (all mining) activities on a monthly basis. These 'Have a Chat' sessions are held on a one-on-one basis at the local Wollar General Store. The community is advised about 'Have a Chat' sessions via the WCPL website, during CCC meetings, and via posters at the Wollar General Store.

Revision A 29/05/2023 Page 13 of 17

### 3.0 OUTCOMES OF CONSULTATION

During the reporting period, stakeholders were consulted about current and future exploration activities in EL9399and included:

- Location of drill rigs
- Timing of works,
- Types of drill holes
- Contractors utilised.
- COVID and weather-related impacts
- Rehabilitation works

No issues of concern or complaints relating to exploration activities were received by WCPL.

During the reporting period no issues of concern or feedback regarding the exploration activities relating to EL 7091 were raised by members of the public or Government Departments.

During community consultation WCPL requested feedback from both community groups and Government Regulators regarding the method of consultation for exploration activities. Neither party had any issues with the current consultation format.

#### 3.1 Proposed Future Consultation

WCPL proposes to continue to inform the local community and landholders/lessees about exploration and operational matters via the current avenues, namely, quarterly CCC meetings, WCPL website and targeted stakeholder communication. Community members are also able to communicate issues or concerns to WCPL staff during the monthly Wollar 'Have a Chat' sessions or via the 1300 community enquiries line at any time.

WCPL proposes to continue providing updated exploration activities on the company website. (http://www.peabodyenergy.com/content/427/Australia-Mining/New-South-Wales/Wilpinjong-Mine/)

Regarding government agency consultation, WCPL will continue to prepare and submit all appropriate documentation to the relevant agencies for approval. This includes the appropriate Activity Approvals for Exploration and notice of intent to undertake exploration drilling.

WCPL will continue to review and update the Community Consultation Strategy and Plan as required during 2023.

Revision A 29/05/2023 Page 14 of 17

## 4.0 ENQUIRIES & COMPLAINTS

A protocol for the management and reporting of complaints has been developed as a component of the Mine Environmental Management System (EMS). In accordance with Condition M6.1 of Environmental Protection Licence (EPL 12425), a dedicated telephone number for the provision of comments or complaints is maintained by WCPL. This number is 1300 606 625.

In accordance with Condition M6.2 of the WCPL's EPL (12425), this telephone number is advertised in local newspapers quarterly, via the Wilpinjong community newsletter and on the Peabody website.

WCPL has developed a Complaint Response Protocol to ensure community concerns – including concerns regarding exploration – are appropriately managed and addressed. The response protocol is outlined below:

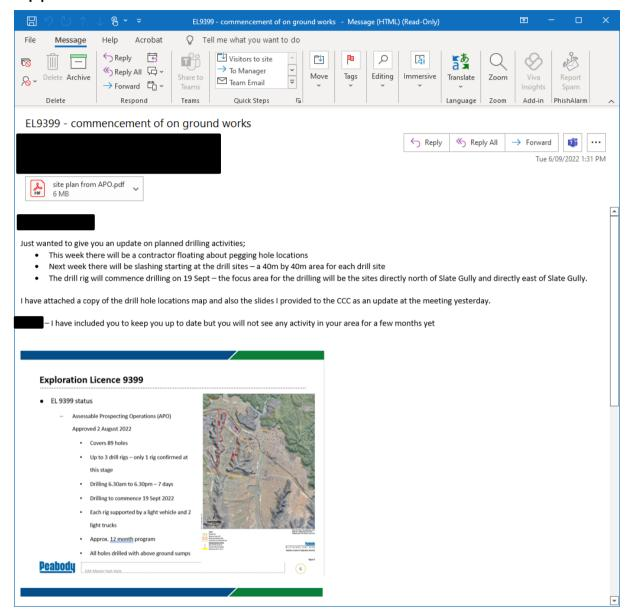
- 1. Accurately recording all relevant details regarding the complaint in a Complaints Register, including:
  - The date and time of the complaint;
  - The method by which the complaint was made; (e.g. phone, email);
  - Any personal details provided by the complainant (e.g. name and address) or, if no such details were provided, a note to that effect;
  - The nature of the complaint;
  - The action taken by the WCPL in relation to the complaint, including any follow-up contact with the complainant; (See also, steps 2-4) and
  - If no action was taken by the licensee, the reasons why no action was taken.
- Undertaking investigations into the likely cause of the complaint using relevant information including meteorological conditions, activities occurring related to exploration and the time of the complaint;
- 3. Assessing and implementing additional control measures, if required; and
- 4. Monitoring and assessing the effectiveness of the additional controls.

WCPL records and responds to all complaints and maintains a complaints register on its website. The complaints are managed in accordance with the WCPL Complaints Management Protocol.

During the reporting period, no complaints or enquires relating to exploration activities relating to EL 7091 were received by WCPL.

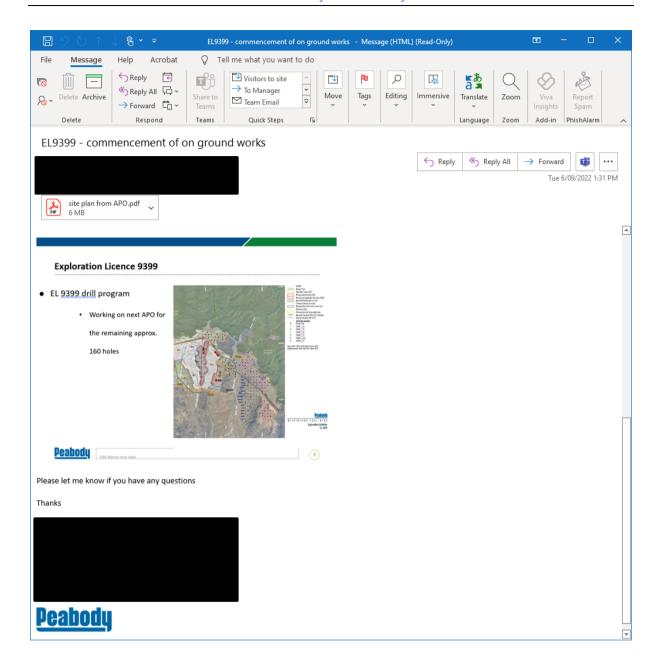
Revision A 29/05/2023 Page 15 of 17

## Appendix 1 – Leaseholder communication.



Revision A 29/05/2023 Page 16 of 17

## WILPINJONG COAL MINE COMMUNITY CONSULTATION REPORT EL 9399: 3 May 2022 - 2 May 2023



Revision A 29/05/2023 Page 17 of 17